THE WORLDWIDE TV-FM DX ASSOCIATION Serving the UHF-VHF Enthusiast

THE VHE-UHF DIGEST IS THE OFFICIAL PUBLICATION OF THE WORLDWIDE TV-FM DX ASSOCIATION DEDICATED TO THE OBSERVATION AND STUDY OF THE PROPAGATION OF LONG DISTANCE TELEVISION AND FM BROADCASTING SIGNALS AT VHF AND UHF. WTFDA IS GOVERNED BY A BOARD OF DIRECTORS: TOM BRYANT, GREG CONIGLIO, BRUCE HALL, DAVE JANOWIAK AND MIKE BUGAJ.

Editor and publisher: Mike Bugaj Treasurer: Dave Janowiak Webmaster: Tim McVey Editorial Staff: Steven Wiseblood, Victor Frank, George W. Jensen, Jeff Kruszka, Keith McGinnis, Fred Nordquist, Matt Sittel, Doug Smith, Thomas J. Yingling, Jr. and John Zondlo, Our website: www.anarc.org/wtfda ANARC Rep: Jim Thomas, Back Issues: Dave Nieman ELECTRONIC EDITION for DECEMBER 2003




Finally! For those of you online with an email address, we now offer a quick, convenient and secure way to join or renew your membership in the WTFDA from our page at: <u>http://fmdx.usclargo.com/join.html</u>

Dues are \$25 if paid to our Paypal account. But of course you can always renew by check or money order for the usual price of just \$24. Either way, it's still a bargain!

The WTFDA TV STATION GUIDE

It's the most comprehensive listing of North American Television stations in print! Just \$23 US will get you one. Mail your check or money order today. Make it payable



to Dave Janowiak and mail it to John Ebeling, 9209 Vincent Avenue S., Bloomington, MN 55431-2157. Get your WTFDA TV Station Guide <u>now</u> before it goes out of print! **ONLY TWELVE LEFT!**

FM ATLAS #19

Bruce Elving's newest listing of FM Stations is just \$23.00. Send your check or money order to FM Atlas, PO Box 336, Esko, MN 55733-9413 and keep it next to your radio or in the glove box of your car!

Sportsradio!

Jim Thomas tells you who's on what station and when...basketball, football, baseball, hockey, racing...just about everything! Send your check for \$12.00 to WTFDA, PO Box 501, Somersville, CT 06072 (checks payable to Dave Janowiak).

CONTENTS

Page Two	2
Mailbox	3
TV News…Doug Smith	5
ATSC Primer Part illDoug Smith	12
Western TV DXVictor Frank	12
Photo NewsJeff Kruszka	16
Vacation or DxPedition??Bill Smith	18
Northern FM DXKeith McGinnis	19
FM NewsSteve Wiseblood	31
CCI SolutionsBob Cooper	33
Southern FM NewsJohn Zondlo	39
Cuban TelevisionJesús Perez	41
Satellite NewsGeorge Jensen	42


It's the Holiday 2003 issue of the VUD! In this issue we have a short article about DXing (or trying to do some DXing) on Cape Cod brought to you by member Bill Smith.

Bob Cooper wraps up part two of his technical paper on minimizing CCI. This part tells you how to stack antennas.

Doug Smith continues with part three of his ATSC-101 course on digital television.

Oh yes, and if you EVER wanted a calendar with pictures of antenna towers, do we have a calendar for *you* just in time for 2004!

Happy holiday reading!







P.O. Box 501, Somersville, CT USA 06072 MIKE BUGAJ MBUGAJ@SNET.NET

DECEMBER 2003

First of all, we wish all of you a very happy and joyous holiday season. We wouldn't want it any other way. And may the year 2004 be good to you all!



Well, what's going on with our sun, eh? The poor thing has been throwing fits lately with sunspots and flares and CMEs being ejected toward our planet. Now we read that the earth's

magnetic field is supposedly in the first stages of a polarity shift. Does this mean more Es, less Es or should we just wait for that ship to land on the Washington Monument mall with Klatuu aboard.

Seriously though, the end of October saw some *serious* aurora on FM radio along with *visible* aurora through much of northern North America. One strange occurance was possible F2 on channel A2 one afternoon by Steven Wiseblood and Danny Oglethorpe. The possibilities were narrowed down to KHON 2 in Honolulu, although no definite ID was possible. But conditions like these just show that strange receptions are possible even in the off-season. And with our sun still acting strangely, more unusual happenings are bound to occur.

MEMBERS AND MORE

Dues received this month from Jim Renfrew(NY), Jeff Kitsko(PA), John Jefferson(WA), John Adams(OR), Chester Jaffee(CA), George Hamer(NY), George Greene(OH). Just a short list this time as opposed to the long lists in the summer, but the quality of these folks more than offsets the quantity on this list. Thank you all for writing one more check!

Here's one interesting letter received from **Steve McGreevy** in Keeler, CA. Try to find Keeler on a map. I dare you. Steve writes: "It's great to at long last be a member of WTFDA! I wonder why I didn't join the past two decades, as I began FM sporatic-E-skip DXing the summer of 1982. Shel Remington, KH6SR, then living in Fairfax, Calif. played me tapes of his FM dx going back several years and I was astounded! I caught my first

opening on a G.E. Super Radio with a cheap twin-lead folded dipole laying on my bed catching an opening to Albuquerque, NM late May 1982, and I was hooked. Seeing CCI bars on TV's channel 2-6 and weird ghosting images behind the strong locals in the S.F. Bay Area was also thrilling, and then also began an era of TV dxing, although I generally partake in casual TV dxing to this day while waiting for the MUF to hit FM or just after an opening died away on FM - FM Es is my first love, and I've had the opportunities to DX FM Es in some far-flung areas, such as southern Georgia in the spring and summer of 1990 - hearing Maine all the way to Colorado and lots of Mexican DX as far as Veracruz an exciting place too for tropo! Tropo is fabulous in Hawaii even though it would take a two-hop opening for any Dx from the mainland to occur, but I did get a chance upon several long stays and a short residency in '86 that tropo between the Islands abounds - Kauai FM signals being surprisingly at times 300 miles away in on the Kona Coast of the Big Island of Hawaii.

In July 1997, I moved to the Owens Valley of eastern California, and now live in the tiny hamlet of Keeler - a town of about 50 people on the eastern edge of dry Owens Lake - the famed lake that Los Angeles drained dry. The FM dial could be considered "empty" by some standards - indeed only two strong signals are on the band here from two 10 watt or less translators 6 miles distant on a mountain top and the rest of the semi-local stations being shadowed by mountains to all 'round. But, while there is almost a total lack of tropo, the main dxing fun besides VERY evident Es openings are aero-scatter and meteor scatter, and finally but a big part mountain or Knife-edge scatter - the high peaks of the Sierra Nevada Mtns. loom 20 -30 miles distant, and I am amazed to find hundreds of "hot spots" in the local area favoring one transmitter site or another up and down the Central Valley on the other side of the mountains - sometimes the stations in Modesto are like having local translators. Airplanes skip in Bay area,, Sacramento, down to Tijuana BCN and Las Vegas stations regularly, and meteor showers are a joy especially the wild Leonids of 2001 - I think I caught 4 station id's on 102.1 that special

E-skip openings are pure fun here, and this past summer was pretty good considering I was away on family visitation and camping trips for three weeks in June and July - I think the opening all across Mexico on July 9th was the most fun. Two years ago - the summer of 2001, it seemed north-east Texas came in time and time again - including one day while I was driving in company Jeep Cherokee on that had a pretty sensitive Owens Lake Christler radio- Dallas Ft. Worth and the entire region of east Texas were in so strongly and steadily that I called my boss on the VHF radio and told him to put his radio on 97.9 Dallas with rock music that he'd like - he totally enjoyed the DX reception, and noticed how jammed up the otherwise generally empty FM dial was. I know of other friends in rural California who have noticed August to be a "bad-reception" time for them to hear 90.9 Klmath Falls 120 miles away because of bursts of other signals - I explained to them what meteors do...

Also in the summer of 2001, while returning from Saskatchewan and Alberta whee I recorded natural VLF radio signals deep in the Canadian Boreal Forest (see: www.spaceweathersounds.com) in а practically empty-dial location, never hearing e-skip, then on July 10th, while driving through Teton National Park, I'd flicked on the FM radio and surfed the dial, wondering why every madly picket-fencing station seemed to have another with it - and what is SPANISH doing on the FM dial in Wyoming? I pulled over to a picnic area out of the trees and recorded a fine opening from Tijuana to San Luis Obispo, Calif. - I think the first time I'd noticed an opening while driving - oh, wait friend Gail West and I tuned in 94.1 WOW in Omaha while driving a remote eastern Oregon desert highway in mid-August 1990, and I'd forgotten e-skip can happen later than July... including October (like in '93).

So it is a really fun hobby and amateur science project, and I'm right now, though rather late, my logs from this past summer's Es openings and will e-mail them to the respective column editors, so other members will be able to compare my Es receptions to their own opening patterns." (Nice letter Steve. I think we all at one time or another have wanted to live in a remote area like Keeler, just for the DXing –mike)

F2 TO HAWAII, OR ???

First, **Mike Cherry** posted this on the WTFDA list on October 30th: "There was a VERY rare out-of-season Es2 opening to Hawaii from 0230UTC/1830PST to 0312UTC/1912PDT on 6 meters & I re-logged KHON "Fox 2" Honolulu @ 0300UTC. This is the first time in 35 years of TV DXing that I've

seen Ch 2 Honolulu outside of the summer Es season. Meanwhile, strong Au on 6 meters to usual eastern B.C., Alberta, eastern Wash. & Montana w/ un-ID Au on clear ch 3 with TV VHF antenna pointed northeast." This note prompted Steve Wiseblood to post: "Based on what DXers saw yesterday, and the strong reception of HAWAII on 6-meters by HAMS throughout the SOUTH-EASTERN U.S. as well as Danny's (Shreveport) log of the "PEOPLE's COURT" at 1715 CST on Channel-2. I reviewed my notes, and on Chanel-2 at 1715 CST I did see large letters on the screen followed by several sets of smaller letters (perhaps on how to apply to be on the show).

I am sure now, that the large letters that I saw did, in fact, say "PEOPLE's COURT". Apparently because of the smearing and multiple phasing caused by the F2 reception, I thought that I had seen something in Spanish or Portuguese, but the letters were too smeared to actually read. I thought that the format looked somewhat like a telenovela. The format of the show I saw did, in fact, fit that of PEOPLE's COURT.

Although only TENTATIVE, looks like Danny and I were both receiving Chanel-2 in HAWAII by F2 between 1700-1730 CST yesterday."

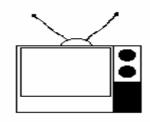
Dan Oglethorpe responded: "The only station that I can find (so far) on channel 2 in the U.S. that airs "The People's Court" at 1700 *CT* is KHON-2 Honolulu. (This is from zap2it; KHON's website is being renovated.) That would be 1 PM there. That would also be about 4,000 miles! I'll watch the other tape and continue to investigate this situation over the weekend. If anybody has any information or suggestions, I would appreciate hearing from them."

So, who knows? Whatever it was, it sure made for an exciting end of October.

A NOTE FROM HAVANA

A short note from Jesús Perez: "I have even received the October issue the other day, so thank you very much, yes I realized on how early it arrived. I have enjoyed VERY MUCH reading the Gordon Simkim's article: MY FIRST TV-DX. I liked it so much. I also recall my first DX's on TV when I was a kid, and it was also channels 2 from New York City and Baltimore as E-Skip. My first tropo experiences were Channel 7 and 10 Miami, and Ch-11 Fort Myers and my father built and put up our first antenna which was one double yagi calculated for chs-7 to 13. I have always enjoyed this hobby."

Well, that makes two of us, or better yet, about 280 of us. See you all next month. Have a great New Year! -Mike





Doug Smith W9WI 1385 Old Clarksville Pike Pleasant View, TN 37146-8098 w9wi@w9wi.com

December 2003

Abbreviations:

ADDIEVIAL						
# I	License to cov	er (for changes or new		channel allotm	ents)	
5	station)		PC	Power (and/or	tower height) change on	
	Applied For (a	new station)		the air `	5 / 5	
		up) transmitter	PG			
		up) transmitter		Power change granted		
	Call Change		PR	Power change		
CL	City-of-license	change	QC	Channel ("freq	uency"?) change on the	
DE	Station deleted	l J		air		
		("format") change	QG	Channel chang	no granted	
		ecute (an application)	QR	Channel chang		
GA (Granted Amen	dment (to table of channel	RA	Returned to the	e air	
ć	allotments)		ROA	Request of app	olicant	
	License to Cov	/er	SI	Off the air ("sile		
	Not on the air	01	STA		prary Authorization	
	New station gr		XC		e change on the air	
NW	New station or	the air	XG	Transmitter site	e change granted	
			XR	Transmitter site	e change requested	
PA I	Dropood Amo	andmont (to table of			0 1	
FA I	Floposed Ame	endment (to table of				
News:			Phoenix Phoenix Phoenix	27KAZT-CA 43K43GV 45KUTP	PR>34kw, 33-20-02/ 112-03-41; already granted & on the air QC from ch. 31; 13kw; DTV? // KPHE-LP 19 AF 2473kw/502m	
Anchorage	41K41DP	PG>34.5kw, 61-20-11/			(aux)	
Fairbanks	26KTVF-DT	149-30-48; already on <i>NW 12kw/-11m</i>	Prescott	35K35HA	NS 3.9kw, 34-29-25/ 112-32-00 (TBN)	
			Prescott	53NEW-LP	AF dismissed	
Homer	9K09XO	NW 3kw,				
		59-27-17/151-40-18	Quartzsite	20NEW-LP	AF dismissed	
		(KYES-5 UPN)	Quartzsite	42NEW-LP	AF dismissed	
Ketchikan	41K41IE	NS 150kw, 55-20-22/	Tecna	56NEW-LP	AF dismissed	
Rotorintari		131-38-12	Tucson		PR>650kw/1122m	
	17111700					
Kodiak	17K17GQ	NS 10.3kw, 57-47-03/	Tusayan	33NEW-LP	AF dismissed	
		152-23-57	Williams	43K43IE	QC from K25DP, 1.62kw	
Alabama:			Williams	53K53GM	QC from K60ED, 1kw,	
Anniston	9WJSU-DT	PA from ch. 58			35-12-01/112-12-15	
Berry	51WSEG-LP	QR from ch. 63,				
Dony		19.4kw	Arkansas:			
<i>Montgomery</i> Montgomery		PR>425kw dismissed CC from W61DH	El Dorado	43KEJB	NW 5000kw/530m, 33-04-41/92-13-41	
	_ 0/((UPN)	
A			Hot Springs	20060520KE	NS 5000kw/345m,	
Arizona:			not opinigs	20300320112		
Camp Verde	47K47IK	QC from K11MI, 80w			34-33-56/93-05-03	
Flagstaff	48K48GI	QC from ch. 26,			(2nd Baptist Church)	
-		1.44kw	Searcy	43K12MY	QR from ch. 12,	
Flagstaff	50K50HU	QC from K64BI,			150kw, 35-22-53/91-	
agotan	301,00110	1.04kw			31-30; CL from	
Globe	57K57BO	FC; sold to KTVK-3			Batesville; QR to ch.	
Green Valley	46KUVE-TV	CC from KXGR			54, 1kw	
Klagetoh	43K43GQ	QC from K68BL, 220w	Sheridan	47KWBF-LP	QC from ch. 5,	
Lake Havasu		CC from K10OS			104.6kw, 34-30-27/92-	
C.					32-48	
		AE diamionad				
Peach Spring	28NEW-LP	AF dismissed	California			
Phoenix	19KPHE-LP	NW 13.8kw,	California:		001	
		33-19-58/112-03-53;	Bakersfield	11K14IK	QC from ch. 14, 3kw,	
		"Bohemian Music			35-26-17/118-44-22;	
		Videos"			CL from Delano	
		¥10000	Bakersfield	25KGFT-DT	NW 135kw/405m	
		I	Dancisticiu	25NALI-DI		

Barstow	28K28IE	AF dismissed but	Pinewood	44K08IV	QC from ch. 8, 700w,
		reinstated & granted, 30kw,	Springs Vail	45NEW-LP	39-45-54/105-32-32 AF dismissed
		34-50-59/117-03-04	Yuma	42K42GI	NS 2.685kw,
Barstow	29NEW-LP	AF dismissed			40-08-35/102-48-51
Big Bear Lake	6K06MU	PC>1kw, 34-14-24/116-54-47	Connecticut:		
Calexico	18K36FO	QR from ch. 36	Hartford	45WEDH-DT	QR from ch. 32,
Chico	57NEW-LP	dismissed			465kw/517m, 41-42-13/72-49-57
Chico	3/INEVV-LP	AF 5kw, 39-43-15/ 122-20-24 dismissed	Norwich	32WEDN-DT	⁻ 41-42-13/72-49-57 ⁻ QR from ch. 45,
		but reinstated			500w/192m
Cloverdale	36KTVJ-LP	PR>50kw, 38-30-31/ 122-39-41;	District of		
		already granted;	Columbia:		
Ossibus		CC from K36GG	Washington	20WDCA	NS 957kw/207m, 38-57-22/77-04-59
Coalinga	42K42DT	PG>150kw, 36-22-08/ 120-38-34			(aux)
Corona	39KVEA-DT	NW 54kw/912m,	Washington	23WKRP-LP	PC<2.2kw, 38-56-09/
Fort Bragg		<i>34-12-48/118-03-41</i> CC from KFWU	Washington		77-04-26 AQC from ch. 48, 10kw
Fresno		NW 185kw/577m	Washington	47 0010100-07	
Fresno	46K56DZ	QR from ch. 56, 10kw	Florida:		
Lancaster	50KTRO-LP	PC>26kw, 34-32-50/118-12-57	Сосоа	52WTGL-TV	PG 2500kw/514m, 28-35-12/81-04-58
Los Angeles	11KTTV	NS 156kw/921m,	Jacksonville	19WTEV-DT	NW 1000kw/291m,
		34-13-27/118-03-45		2014/414/0 0	30-16-51/81-34-12
Monterey	32KION-DT	(aux) <i>NW 46kw/758m</i>	Jacksonville	32WAWS-D	TNW 1000kw/291m, 30-16-51/81-34-12
Porterville	31KKAK-LP	QC from ch. 20,	Jupiter		CC from W53BS
Redding	2K56ID	38.2kw QR from ch. 56, 410w,	Lake City	15W66CQ	QR from ch. 66, 150kw, 30-12-49/82-
neuuling	20000	40-39-19/122-31-22			39-01
Redding	29K29FZ	NS 160w, 40-39-15/	Leesburg	45WLCB-TV	PG>5000kw/472m,
Redding	56K56ID	122-31-12 NS 630w, 40-31-10/	Marathon	24WVFW-I P	28-35-12/81-04-58 CC from W24CA
riodding		122-41-30 see ch. 2	Miami		[•] NW 200kw/282m,
Sacramento	3KCRA-TV 45K45HC	PR>600m, drop DA QR from K69FB,	Noploo	43WWDT-CA	25-59-09/80-11-37
Sacramento	4384300	150kw, 38-15-54/121-	Naples	4300001-07	26-30-18/81-51-14
		29-24;	Rock Harbor	30W64AN	QR from ch. 64
Salinas	13KCBA-DT	already granted 7 NW 19.75kw/720m	Tallahassee	45WVUP-CA	dismissed PG>150kw, 30-34-27/
San Mateo		NW 536kw/428m,	rananaoooo		84-12-09
Conto Clava		37-45-19/122-27-06	West Gate	16W67AP	QC from ch. 67,
Santa Clara Santa Rosa	22KAXT-CA 25K30DO	QC from ch. 30			115kw, 25-59-35/80- 10-26;
Santa Rosa		NW 30kw/928m			CL from Rock Harbor
S. Lake Tahoe	e 12K12PP	NW 50w, 39-04-57/ 120-10-28	W.Palm Beach	55WPTV-DT	NW 900kw/387m
		(KRXI-11 Fox)	Beath		
Vallejo	40NEW	AF dismissed	Georgia:		
Vallejo	66KFSF	XC 37-45-19/122-27- 16	Augusta	49WBPI-LP	XR 33-30-53/81-56-23 (correction to previous
		-			app which specified
Colorado: Basalt	36K36GX	NS 2.104kw,	Perry	32WPG4-D1	91-56-23 in Arkansas) • NW 18kw/185m
Dasan	UNUUUX	39-21-10/107-06-06	Thomasville	46WCTV-DT	
Carbondale	38K38FO	XR 39-25-21/107-22-			84-12-09
Cortez	46K64FF	31 QR from ch. 64,	Hawaii:		
		1.64kw, 37-21-54/108-	Waimanalo	56KMGT	NW 83.2kw/632m,
		08-51; CL from Towaoc			21-19-49/157-45-24
Denver	16KUSA-DT	PG>1000kw/318m,	Idaho:		
D		39-43-51/105-13-54	Arco	39NEW-LP	AF dismissed
Denver	1/KMGH-DI	⁻ PG>1000kw/295m, 39-43-51/105-13-54	Arco Driggs	48NEW-LP 42NEW-LP	AF dismissed AF dismissed
Denver	19KTVD-DT	PG>1000kw/295m,	Driggs	44NEW-LP	AF dismissed
Denver		39-43-51/105-13-54 PG>1000kw/373m,	ldaho Falls Idaho Falls	52NEW-LP 52K52IT	AF dismissed AF 25kw, 43-29-30/
Denver	JJACNC-DI	39-43-51/105-13-54	iuanu ralis	JENJEIT	112-02-53 dismissed,
Denver	66K66FB	PC>47.3kw	De e - 1 - 11	001/51/ 25	reinstated & granted
Fort Collins	39K35EQ	QR from ch. 56; CL from Estes Park	<i>Pocatello</i> Pocatello	<i>38NEW-DT</i> 45NEW-LP	PA by KFXP-31 AF dismissed

D .			_		
Preston	44K44HA	NS 1.8kw, 41-53-00/ 112-04-42; already on	Pocomoke City	17NEW-LP	AF dismissed
Preston	48K48IJ	NS 1.8kw, 41-53-00/ 112-04-42; already on	Salisbury Salisbury	32NEW-LP	AF dismissed NW 130kw/157m
Sandpoint	16K16EN	QC from K64BD	Salisbury	61W61DS	PG>150kw, 38-39-48/
Twin Falls	22KIPT-DT	NW 50kw/182m	,, ,		75-50-09;
Twin Falls	38KTFT-LP	PR>150kw			XR 38-26-02/76-27-00
Twin Falls	58KTID-LP	PC<15kw			
Illinoia			Massachuset		
Illinois: Chicago	23WFBT-CA	PG>51kw	ts: <i>Boston</i>		⁻ NW 500kw/391m
Jacksonville		NW 75kw/295m,	Boston	67WTMU-LP	
		39-36-09/90-02-47	Norwell		TNW 337kw/216m,
Macomb	21WMEC-D1	TNW 75kw/131m,			42-00-45/71-05-39
		40-23-54/90-43-55	Vineyard	58WDPX	PC>1665kw/153m
<i>Moline</i> Quincy	38W38DM	F<i>NW 1000kw/334m</i> PR>49.9kw, 39-48-10/	Haven		
Quinty	CONCODIN	91-15-49	Michigan:		
Rochelle	55W55DF	PG>85kw, 41-52-33/	Battle Creek	20WOTV-DT	NW 270kw/311m
		88-45-16	Bay City	46960710KZ	QR from ch. 61,
Indiana:					281m, 43-26-07/84-26-
	48WTTV-DT	PA from ch. 53	Kalamazoo		12 「 <i>PR<2.5kw, DA</i>
Fort Wayne		NW 335kw/224m	Lansing	27W69BJ	QC from ch. 69, 8.5kw,
Indianapolis	45WXIN-DT		Lanong	21110020	42-43-16/84-33-01
Muncie	52WIPB-DT	PR>140kw/246m,	Lansing	53WLAJ	PC<1410kw
Terre Haute	38WBAK-TV	<i>40-05-37/85-23-32</i> / XC 39-13-55/87-23-41	Pinconning	44W44BO	NW 250w, 43-50-46/
Terre ridute	JOW DAIX-1 V	XC 35-15-35/07-25-41	Sault Ste	awgto-Di	84-05-32 7 PR<24kw/288m
lowa:			Marie	. sware-bi	1 11 ~24 KW/200111
Des Moines	43960508KE	NS 5000kw/525m,	Traverse City	12WLLZ-LP	NW 70w, 44-45-22/
		41-47-47/93-36-39 (IPBB // KDIN)			85-40-42
Des Moines	56960117KE		Traverse City	54W54CR	PC>30.45kw
Ottumwa	21K21EM	PR>150kw	Minnesota:		
Ottumwa	53K53FC	PG>150kw, QG from	Alexandria	18K18DG	FC to KARE (11 NBC)
01		minus offset to zero	Alexandria	21K21GN	Off?
Ottumwa Spencer	65K65GA 65KIAT-LP	PG>150kw CC from K65HI	Alexandria	36K36AA	Off?
Storm Lake		CC from K53HW	Alexandria Alexandria	44K44GH 55K55ID	Off? FC to Great American
Waterloo	22KWWF	NW 500kw/28m,	Alexandria	551(551D	Country
		42-29-51/92-20-07;	Alexandria	60K60EJ	FC to Good Life TV
		PG>3000kw/198m, 42-24-53/92-00-34	Alexandria	62K62AU	Hallmark Channel
		42-24-55/92-00-54	Bemidji Brainerd	18KAWE-DT 48K48IF	<i>NW 80kw/303m</i> QC from K28DF,
Kansas:			Draineru	401(401)	1.14kw
Hays	27NEW-LP	AF dismissed	Crookston	16KCGE-DT	NW 105kw/220m,
Hutchinson		LC DISMISSED			47-58-38/96-36-18
Pittsburg	14KFJX	NW 5000kw/163m, 37-13-15/94-42-22	Duduth		(KBME-3 PBS)
		(Fox)	Duluth Duluth	50NEW-LP 51W51DN	AF dismissed NS 7kw,
			20.001	5	46-47-20/92-07-28
Louisiana:	2414111 4 57	NIM/ 1/200/01	Frost	23K23FY	NW 1.35kw, 43-35-09/
baton Kouge	34VVVLA-DT	[•] NW 1kw/31m, 30-22-40/91-05-49	Ercot		93-55-46 PG<1.35kw
Baton Rouge	45WGMB-D	TNW 1000kw/424m	Frost <i>St. Cloud</i>	23K23FY 40KPXM-DT	NW 1000kw/430m
Lafayette		NW 1kw/67m,	St. James	49K49HE	PR>650w;
		30-13-18/92-03-50			NW, 44-06-28/94-35-
Lafayette	28KA1C-D1	NW 10.8kw/41m, 30-13-25/92-03-20	V Constanting		55
New Orleans	15WGNO-D	TNW 870kw/309m	Virginia	47K47IR	NW 15.6kw, 47-29-18/ 92-31-12 (KQDS-21)
New Orleans		⁻ NW 500kw/312m,	Walker	65K65DT	FC to KMSP-9 (Fox)
		29-58-57/89-56-58			
Maine:			Mississippi:	401111111	
Biddeford	26WMEA-TV	/ PG<133kw/231m	Biloxi	16WMAH-DI	TNW 150kw/477m, 30-45-18/88-56-44
Presque Isle		TNW 3kw/333m	Biloxi	19WMAH-TV	70-45-78/88-56-44 PG<1593kw/476m,
					30-45-18/88-56-44
Maryland:	22/1/14	DC> 072m DA	Bruce	65NEW-LP	AF dismissed
Annapolis <i>Annapolis</i>	22WMPT 42WMPT-D1	PC>273m, DA ⁻ <i>NW 150kw/289m</i>	Clarksdale	21960919KK	NS 759kw/94m, 34-
Baltimore		TNW 14kw/309m,			09-22/90-37-52 (MS ETV)
		39-26-50/76-46-48	Greenwood	33NEW-LP	AF dismissed
Hagerstown	44WWPB-D	TNW 209kw/359m			

Jackson	10WBMS-CA	PC>3kw, QC from +	Valmy	34K34FP	QC fm. K63BH,
Tupelo Vicksburg	49NEW 35WUFX	offset to zero PA from ch. 35 NW 5000kw/253m,	Walker Lake	6K06NQ	1.13kw NW 400w, 38-36-27/118-34-28
vicksburg	JOWOFA	32-19-35/90-37-03; Fox for Jackson	Winnemucca	21K21FO	QC from K55CX, 1.49kw
Missouri:			Winnemucca	23K23FR	QC from K57CO, 1.49kw
Columbia	42K38DA	NS 1kw, 39-04-25/ 92-15-05	New		
Kansas City	41KSHB-TV	PC<306m, 38-58-42/ 94-32-02	Hampshire: Concord	33WPXG-D1	⁻ NW 100kw/344m
Kansas City	42KSHB-DT	NW 450kw/276m, 38-58-42/94-32-02	New Jersey:		
St. Louis	33K18BT	QC from ch. 18, 10kw	Cherry Hill	42NEW-LP	Application for review of dismissal of AF
Montana: Big Arm	3K03DJ	PR>150w			denied.
Bozeman	34K34FI	FC? sold to KECI-13	New Mexico:		
Butte	24KBTZ	NW 330kw/570m,	Albuquerque	36KTVS-LP	QC from ch. 59, 30kw
Deer Lodge	22NEW-LP	46-00-24/112-26-30 AF dismissed	Artesia	34K34HG	NS 15kw, 32-49-47/104-24-20
Elmo	39K11RX	QR from ch. 11, 250w	Aztec	44K61BO	QC from ch. 61 ,
Finley Point	30K06MQ	QR from ch. 6, 250w			1.12kw, 36-48-38/107-
Great Falls Great Falls	28NEW-LP 34NEW-LP	AF dismissed AF dismissed			53-52; CL from
Kalispell	42KTMF-LP	QG from ch. 59	Carlsbad	12KPAG-LP	Bayfield, CO CC from K12PK
Lewistown	8NEW-LP	AF dismissed	Carlsbad	36K36GD	NW 10kw, 32-24-16/
Polson	34K10LP	QR from ch. 10, 250w	0.11		104-11-13; TBN
Poplar	57K57JG	NS 910w, 48-17-28/ 105-15-09	Colfax	30K57AB	QC from ch. 57, 12.7kw
White Sulphur Springs	7K07NU	PR>60w, 46-27-44/ 110-51-22 dismissed	Cuba	34K34HF	NS 2.23kw, 36-00-48/ 106-50-38 (KNME-5
Whitehall	40K40HL	but reinstated AF 374w, 45-55-15/	Lordsburg	40K40HJ	PBS) NS 279w, 32-19-
		112-01-15 dismissed but reinstated &			40/108-43-36 (KASA-2 Fox)
		granted	Tres Piedras	28K53BA	QC from ch. 53, 990w
Nebraska:			New York:		
Blair	24K68AV	QR from ch. 68	Brooklyn	3W38CL	PR<750w, 40-44-
Decatur	34K66AR	QR from ch. 66			46/73-58-52; CL from
<i>McCook</i> McCook	12KSNK-DT 38KPCI-LP	<i>NW 13.6kw/177m</i> CC from K38HI	Garden City	22W/I JW/_DT	Bronx <i>NW 92kw/111m</i>
Neligh	50K65AT	QR from ch. 65, 1.1kw	Kingston		NW 52KW/11111 NW 750kw/378m,
Niobrara	14K69BM	QR from ch. 69	g		41-29-18/73-56-56
Norfolk		NW 200kw/253m	North Pole		PG>650kw/842m, DA
Norfolk Scottsbluff	57KPTP-LP 16KTUW	CC from K57IY NS 2559kw, 41-50-23/	Philadelphia Poughkeensi		AF dismissed NW 800kw/358m,
Cooliobian		103-49-35	e	2/11/01/01	41-29-20/73-56-53
Scottsbluff	4KDUH-TV	PC<446m, 41-50-28/	NI II-		
Wauneta	20K69BN	103-04-27 QR from ch. 69	North Carolina:		
Waanota	Zontoo Din		Asheville	64WAEN-LP	XC 35-27-40/82-21-27
Nevada:			Smithfield	34WARZ-LP	
Deeth	41K41DL 16NEW-LP	PC>920w AF dismissed	Tryon	19W24BA	QC from ch. 24, 1.23kw
Ely Ely	18NEW-LP	AF dismissed AF dismissed	Wilmington	3WWAY	PC<565m
Golconda	26K26GG	QC from K67FU	Wilmington		TNW 800kw/590m
Golconda	31K31FU	QC from K59DS			
Golconda	33K33GB	QC from ch. 64, 1.7kw	North		
Hawthorne	33K33GZ	NW 890w, 38-27-37/	Dakota:		
Las Vegas	17KEEN-LP	0	Devils Lake	33K30FU	QC from ch. 23, 13.2kw
Mina-Luning	18K18GG	organization NW 470w,	<i>Fargo</i> Minot	44KVLY-DT 21K21GQ	<i>PA from ch. 58</i> NW, 10kw, 48-09-48/
-		38-23-40/118-03-00			101-17-55;
Quinn River	40K40FV	QC from K69BJ, 760w	N/1: 1	101/005 55	Church Channel
<i>Reno</i> Stateline	9KOLO-DT 59K59GM	™ 15.6kw/893m PC>8kw	Minot	40KSRE-DT	NW 146kw/249m, 48-03-02/101-23-25
Valmy	27K27GG	QC fm. K69CC,	Minot	45KXMC-DT	48-03-02/101-23-25 NW, 50kw/249m
5		1.13kw			,
Valmy	29K29EV	QC from K65BL, 1.13kw	Ohio: <i>Alliance</i>	46WNEO-D1	⁻ NW 400kw/223m

Cleveland	34WQHS-D1	⁻ NW 525kw/334m, 41-22-58/81-42-07	Knoxville Lebanon		PA NW 10.65kw/161m
Defiance		QC from ch. 19, 7.5kw	Lenoir City		QG from ch. 38,
Kirtland	38W51BI	QR from ch. 51,	Lenon Oity		7.51kw, 35-59-44/83-
		18.8kw			57-23
Lima	16WLMO-LP	QR from ch. 65, 15kw	Memphis	10WKNO	PC<324m
		dismissed, Canadian	Memphis	19WJRJ-LP	-
Talada		objection	Union Oitu		35-08-41/90-02-57
<i>Toledo</i> Toledo	22W22CO	7 NW 735kw/263m QR from ch. 68, 1kw,	Union City	26WUWT-CA	APR>150KW
I DIEGO	22002200	41-39-22/83-26-41	Texas:		
		dismissed, Canadian	Abilene	60NEW-LP	AF dismissed
		objection	Alvin	36KFTH-DT	NW 135kw/579m,
Toledo	29WGTE-DT	NW 49.5kw/313m	.		29-34-15/95-30-37
Oklahoma:			Austin	42KEYE-1V	PC>5000kw/380m, 30-19-19/97-48-12
Lawton	30K30HP	NS 10.91kw,	Baytown	41KAZH-DT	NW 125kw/553m,
		34-35-31/98-32-56			29-34-15/95-30-37
Lawton	38K38GL	QC from ch. 15, 53kw	Beaumont	50KBMT-DT	NW 10.5kw/33m,
Lawton	64K64GJ	NS 21.83kw,	_		30-04-24/94-08-01
		34-35-31/98-32-56	Beaumont	53K53II	NS 100kw, 30-10-17/
Oklanoma City	y I9KUUT-CA	CC from KKCC-LP	Belton	38KNCT-DT	94-12-57 <i>NW 200kw/393m</i> ,
Oregon:			Denon	JOINTO I -D I	30-59-08/97-37-51
Coos Bay	22KMTZ-DT	NW 10kw/179m	Big Spring	44NEW-LP	AF dismissed
Medford		NW 38.9kw/819m	Big Springs	21NEW-LP	AF dismissed
Newberg	51KOXO-CA	PC<118kw, 45-29-24/	Big Wells	35NEW-LP	AF dismissed
Portland	6KOIN	122-41-53 PR<491m	Big Wells Big Wells	36NEW-LP 40NEW-LP	AF dismissed AF dismissed
Redmond	25K25GA	NW 11.8kw, 44-26-07/	Big Wells	42NEW-LP	AF dismissed
ricamona	2011200071	120-57-10; HSN	Big Wells	44NEW-LP	AF dismissed
Salem	33KWBP-DT	NW 750kw/523m,	Big Wells	51NEW-LP	AF dismissed
		45-30-58/122-43-58	Conroe	49KPXB	PR>589m, 29-34-15/
Terrebonne Warm Springs	48K48BL	FC; country videos AF dismissed	Corpus Christi		95-30-37 CC from K61HH
wann Sphings	20INEVV-LF	AF disillissed	Crockett	65K65HK	NS 150kw, 31-14-39/
Pennsylvania	1		Crookott	oontoorint	95-19-53
:			Dallas	14KERA-DT	NW 475kw/500m
: Harrisburg		PG 16.2kw/311m	<i>Dallas</i> Decatur	<i>14KERA-DT</i> 29KMPX	PG>5000kw/544m,
: <i>Harrisburg</i> Jeannette	<i>10WHTM-D1</i> 19WNPA	PC>340m, 40-10-52/			PG>5000kw/544m, 32-35-19/96-58-05;
Jeannette	19WNPA	PC>340m, 40-10-52/ 79-07-46	Decatur	29KMPX	PG>5000kw/544m, 32-35-19/96-58-05; FC to Spanish indep.
	19WNPA	PC>340m, 40-10-52/			PG>5000kw/544m, 32-35-19/96-58-05;
Jeannette <i>Johnstown</i> Rhode	19WNPA	PC>340m, 40-10-52/ 79-07-46	Decatur	29KMPX 2KDTN	PG>5000kw/544m, 32-35-19/96-58-05; FC to Spanish indep. FC; sold to religious organization QC from ch. 31,
Jeannette <i>Johnstown</i> Rhode Island:	19WNPA <i>34WJAC-DT</i>	PC>340m, 40-10-52/ 79-07-46 <i>NW 250kw/383m</i>	Decatur Denton Fort Worth	29KMPX 2KDTN 47KUVN-CA	PG>5000kw/544m, 32-35-19/96-58-05; FC to Spanish indep. FC; sold to religious organization QC from ch. 31, 16.2kw
Jeannette <i>Johnstown</i> Rhode	19WNPA <i>34WJAC-DT</i>	PC>340m, 40-10-52/ 79-07-46 <i>NW 250kw/383m</i> PR 1000kw/228m,	Decatur Denton Fort Worth Gainesville	29KMPX 2KDTN 47KUVN-CA 69KBFW-LP	PG>5000kw/544m, 32-35-19/96-58-05; FC to Spanish indep. FC; sold to religious organization QC from ch. 31, 16.2kw CC from K69IL
Jeannette <i>Johnstown</i> Rhode Island:	19WNPA <i>34WJAC-DT</i>	PC>340m, 40-10-52/ 79-07-46 <i>NW 250kw/383m</i>	Decatur Denton Fort Worth	29KMPX 2KDTN 47KUVN-CA	PG>5000kw/544m, 32-35-19/96-58-05; FC to Spanish indep. FC; sold to religious organization QC from ch. 31, 16.2kw CC from K69IL AF 224kw/526m, 29-
Jeannette <i>Johnstown</i> Rhode Island:	19WNPA <i>34WJAC-DT</i>	PC>340m, 40-10-52/ 79-07-46 <i>NW 250kw/383m</i> PR 1000kw/228m,	Decatur Denton Fort Worth Gainesville	29KMPX 2KDTN 47KUVN-CA 69KBFW-LP 26KRIV	PG>5000kw/544m, 32-35-19/96-58-05; FC to Spanish indep. FC; sold to religious organization QC from ch. 31, 16.2kw CC from K69IL
Jeannette Johnstown Rhode Island: Block Island South Carolina:	19WNPA <i>34WJAC-DT</i> 17WPXQ-DT	PC>340m, 40-10-52/ 79-07-46 <i>NW 250kw/383m</i> <i>PR 1000kw/228m,</i> 41-29-41/71-47-06	Decatur Denton Fort Worth Gainesville Houston	29KMPX 2KDTN 47KUVN-CA 69KBFW-LP 26KRIV 31KHOU-DT	PG>5000kw/544m, 32-35-19/96-58-05; FC to Spanish indep. FC; sold to religious organization QC from ch. 31, 16.2kw CC from K69IL AF 224kw/526m, 29- 34-34/95-30-36 (aux) <i>NW 759kw/551m</i> PC>80.1kw, 29-48-18/
Jeannette Johnstown Rhode Island: Block Island South	19WNPA <i>34WJAC-DT</i>	PC>340m, 40-10-52/ 79-07-46 <i>NW 250kw/383m</i> <i>PR 1000kw/228m,</i> <i>41-29-41/71-47-06</i> QR from ch. 21,	Decatur Denton Fort Worth Gainesville Houston Houston	29KMPX 2KDTN 47KUVN-CA 69KBFW-LP 26KRIV 31KHOU-DT	PG>5000kw/544m, 32-35-19/96-58-05; FC to Spanish indep. FC; sold to religious organization QC from ch. 31, 16.2kw CC from K69IL AF 224kw/526m, 29- 34-34/95-30-36 (aux) <i>NW 759kw/551m</i> PC>80.1kw, 29-48-18/ 95-12-18; FC to
Jeannette Johnstown Rhode Island: Block Island South Carolina: Charleston	19WNPA <i>34WJAC-DT</i> <i>17WPXQ-DT</i> 20W21BX	PC>340m, 40-10-52/ 79-07-46 <i>NW 250kw/383m</i> <i>PR 1000kw/228m,</i> <i>41-29-41/71-47-06</i> QR from ch. 21, 18.7kw	Decatur Denton Fort Worth Gainesville Houston Houston	29KMPX 2KDTN 47KUVN-CA 69KBFW-LP 26KRIV 31KHOU-DT	PG>5000kw/544m, 32-35-19/96-58-05; FC to Spanish indep. FC; sold to religious organization QC from ch. 31, 16.2kw CC from K69IL AF 224kw/526m, 29- 34-34/95-30-36 (aux) <i>NW 759kw/551m</i> PC>80.1kw, 29-48-18/ 95-12-18; FC to Bohemian Music
Jeannette Johnstown Rhode Island: Block Island South Carolina:	19WNPA <i>34WJAC-DT</i> 17WPXQ-DT	PC>340m, 40-10-52/ 79-07-46 <i>NW 250kw/383m</i> <i>PR 1000kw/228m,</i> <i>41-29-41/71-47-06</i> QR from ch. 21, 18.7kw QR from ch. 49, 50kw,	Decatur Denton Fort Worth Gainesville Houston Houston	29KMPX 2KDTN 47KUVN-CA 69KBFW-LP 26KRIV 31KHOU-DT 43KHLM-LP	PG>5000kw/544m, 32-35-19/96-58-05; FC to Spanish indep. FC; sold to religious organization QC from ch. 31, 16.2kw CC from K69IL AF 224kw/526m, 29- 34-34/95-30-36 (aux) <i>NW 759kw/551m</i> PC>80.1kw, 29-48-18/ 95-12-18; FC to
Jeannette Johnstown Rhode Island: Block Island South Carolina: Charleston	19WNPA <i>34WJAC-DT</i> <i>17WPXQ-DT</i> 20W21BX 41W49AN	PC>340m, 40-10-52/ 79-07-46 <i>NW 250kw/383m</i> <i>PR 1000kw/228m,</i> <i>41-29-41/71-47-06</i> QR from ch. 21, 18.7kw	Decatur Denton Fort Worth Gainesville Houston Houston	29KMPX 2KDTN 47KUVN-CA 69KBFW-LP 26KRIV 31KHOU-DT 43KHLM-LP	PG>5000kw/544m, 32-35-19/96-58-05; FC to Spanish indep. FC; sold to religious organization QC from ch. 31, 16.2kw CC from K69IL AF 224kw/526m, 29- 34-34/95-30-36 (aux) <i>NW 759kw/551m</i> PC>80.1kw, 29-48-18/ 95-12-18; FC to Bohemian Music Videos <i>NW 12.5kw/308m</i>
Jeannette Johnstown Rhode Island: Block Island South Carolina: Charleston Myrtle Beach Spartanburg Sumter	19WNPA 34WJAC-DT 17WPXQ-DT 20W21BX 41W49AN 53WSPA-DT 27WRJA-TV	PC>340m, 40-10-52/ 79-07-46 <i>NW 250kw/383m</i> <i>PR 1000kw/228m,</i> <i>41-29-41/71-47-06</i> QR from ch. 21, 18.7kw QR from ch. 49, 50kw, 33-35-28/79-02-55 <i>PC>875kw/657m</i> PR<647kw	Decatur Denton Fort Worth Gainesville Houston Houston Katy Kerrville Longview	29KMPX 2KDTN 47KUVN-CA 69KBFW-LP 26KRIV 31KHOU-DT 43KHLM-LP 52KNWS-DT 15KVHC-LP 38KCEB	PG>5000kw/544m, 32-35-19/96-58-05; FC to Spanish indep. FC; sold to religious organization QC from ch. 31, 16.2kw CC from K69IL AF 224kw/526m, 29- 34-34/95-30-36 (aux) <i>NW 759kw/551m</i> PC>80.1kw, 29-48-18/ 95-12-18; <i>FC to Bohemian Music</i> <i>Videos</i> <i>NW 12.5kw/308m</i> PG<7.71kw GA from ch. 54
Jeannette Johnstown Rhode Island: Block Island South Carolina: Charleston Myrtle Beach Spartanburg	19WNPA 34WJAC-DT 17WPXQ-DT 20W21BX 41W49AN 53WSPA-DT 27WRJA-TV	PC>340m, 40-10-52/ 79-07-46 <i>NW 250kw/383m</i> <i>PR 1000kw/228m,</i> <i>41-29-41/71-47-06</i> QR from ch. 21, 18.7kw QR from ch. 49, 50kw, 33-35-28/79-02-55 <i>PC>875kw/657m</i> PR<647kw <i>PR>98.4kw/364m;</i>	Decatur Denton Fort Worth Gainesville Houston Houston Katy Kerrville	29KMPX 2KDTN 47KUVN-CA 69KBFW-LP 26KRIV 31KHOU-DT 43KHLM-LP 52KNWS-DT 15KVHC-LP	PG>5000kw/544m, 32-35-19/96-58-05; FC to Spanish indep. FC; sold to religious organization QC from ch. 31, 16.2kw CC from K69IL AF 224kw/526m, 29- 34-34/95-30-36 (aux) <i>NW 759kw/551m</i> PC>80.1kw, 29-48-18/ 95-12-18; <i>FC</i> to Bohemian Music Videos <i>NW 12.5kw/308m</i> PG<7.71kw GA from ch. 54 NS 10kw, 31-57-48/
Jeannette Johnstown Rhode Island: Block Island South Carolina: Charleston Myrtle Beach Spartanburg Sumter	19WNPA 34WJAC-DT 17WPXQ-DT 20W21BX 41W49AN 53WSPA-DT 27WRJA-TV	PC>340m, 40-10-52/ 79-07-46 <i>NW 250kw/383m</i> <i>PR 1000kw/228m,</i> <i>41-29-41/71-47-06</i> QR from ch. 21, 18.7kw QR from ch. 49, 50kw, 33-35-28/79-02-55 <i>PC>875kw/657m</i> PR<647kw	Decatur Denton Fort Worth Gainesville Houston Houston Katy Kerrville Longview Midland	29KMPX 2KDTN 47KUVN-CA 69KBFW-LP 26KRIV 31KHOU-DT 43KHLM-LP 52KNWS-DT 15KVHC-LP 38KCEB 21K21GU	PG>5000kw/544m, 32-35-19/96-58-05; FC to Spanish indep. FC; sold to religious organization QC from ch. 31, 16.2kw CC from K69IL AF 224kw/526m, 29- 34-34/95-30-36 (aux) <i>NW 759kw/551m</i> PC>80.1kw, 29-48-18/ 95-12-18; <i>FC to Bohemian Music</i> <i>Videos</i> <i>NW 12.5kw/308m</i> PG<7.71kw GA from ch. 54 NS 10kw, 31-57-48/ 102-02-17
Jeannette Johnstown Rhode Island: Block Island South Carolina: Charleston Myrtle Beach Spartanburg Sumter Sumter	19WNPA 34WJAC-DT 17WPXQ-DT 20W21BX 41W49AN 53WSPA-DT 27WRJA-TV	PC>340m, 40-10-52/ 79-07-46 <i>NW 250kw/383m</i> <i>PR 1000kw/228m,</i> <i>41-29-41/71-47-06</i> QR from ch. 21, 18.7kw QR from ch. 49, 50kw, 33-35-28/79-02-55 <i>PC>875kw/657m</i> PR<647kw <i>PR>98.4kw/364m;</i>	Decatur Denton Fort Worth Gainesville Houston Houston Katy Kerrville Longview	29KMPX 2KDTN 47KUVN-CA 69KBFW-LP 26KRIV 31KHOU-DT 43KHLM-LP 52KNWS-DT 15KVHC-LP 38KCEB	PG>5000kw/544m, 32-35-19/96-58-05; FC to Spanish indep. FC; sold to religious organization QC from ch. 31, 16.2kw CC from K69IL AF 224kw/526m, 29- 34-34/95-30-36 (aux) NW 759kw/551m PC>80.1kw, 29-48-18/ 95-12-18; FC to Bohemian Music Videos NW 12.5kw/308m PG<7.71kw GA from ch. 54 NS 10kw, 31-57-48/ 102-02-17 NS 50kw, 32-08-47/
Jeannette Johnstown Rhode Island: Block Island South Carolina: Charleston Myrtle Beach Spartanburg Sumter	19WNPA 34WJAC-DT 17WPXQ-DT 20W21BX 41W49AN 53WSPA-DT 27WRJA-TV	PC>340m, 40-10-52/ 79-07-46 <i>NW 250kw/383m</i> <i>PR 1000kw/228m,</i> <i>41-29-41/71-47-06</i> QR from ch. 21, 18.7kw QR from ch. 49, 50kw, 33-35-28/79-02-55 <i>PC>875kw/657m</i> PR<647kw <i>PR>98.4kw/364m;</i>	Decatur Denton Fort Worth Gainesville Houston Houston Katy Kerrville Longview Midland	29KMPX 2KDTN 47KUVN-CA 69KBFW-LP 26KRIV 31KHOU-DT 43KHLM-LP 52KNWS-DT 15KVHC-LP 38KCEB 21K21GU	PG>5000kw/544m, 32-35-19/96-58-05; FC to Spanish indep. FC; sold to religious organization QC from ch. 31, 16.2kw CC from K69IL AF 224kw/526m, 29- 34-34/95-30-36 (aux) <i>NW 759kw/551m</i> PC>80.1kw, 29-48-18/ 95-12-18; <i>FC to Bohemian Music</i> <i>Videos</i> <i>NW 12.5kw/308m</i> PG<7.71kw GA from ch. 54 NS 10kw, 31-57-48/ 102-02-17
Jeannette Johnstown Rhode Island: Block Island South Carolina: Charleston Myrtle Beach Spartanburg Sumter Sumter Sumter	19WNPA 34WJAC-DT 17WPXQ-DT 20W21BX 41W49AN 53WSPA-DT 27WRJA-TV	PC>340m, 40-10-52/ 79-07-46 <i>NW 250kw/383m</i> <i>PR 1000kw/228m,</i> <i>41-29-41/71-47-06</i> QR from ch. 21, 18.7kw QR from ch. 49, 50kw, 33-35-28/79-02-55 <i>PC>875kw/657m</i> <i>PR<647kw</i> <i>PR>98.4kw/364m;</i> <i>already granted</i> NW 11.6kw, 44-18-42/	Decatur Denton Fort Worth Gainesville Houston Houston Katy Kerrville Longview Midland Midland	29KMPX 2KDTN 47KUVN-CA 69KBFW-LP 26KRIV 31KHOU-DT 43KHLM-LP 52KNWS-DT 15KVHC-LP 38KCEB 21K21GU 34K34HH 4K04PU	PG>5000kw/544m, 32-35-19/96-58-05; FC to Spanish indep. FC; sold to religious organization QC from ch. 31, 16.2kw CC from K69IL AF 224kw/526m, 29- 34-34/95-30-36 (aux) <i>NW 759kw/551m</i> PC>80.1kw, 29-48-18/ 95-12-18; <i>FC to Bohemian Music</i> <i>Videos</i> <i>NW 12.5kw/308m</i> PG<7.71kw GA from ch. 54 NS 10kw, 31-57-48/ 102-02-17 NS 50kw, 32-08-47/ 102-04-23 NS 900w, 31-55-06/ 102-22-06
Jeannette Johnstown Rhode Island: Block Island South Carolina: Charleston Myrtle Beach Spartanburg Sumter Sumter South Dakota:	19WNPA 34WJAC-DT 17WPXQ-DT 20W21BX 41W49AN 53WSPA-DT 27WRJA-TV 28WRJA-DT	PC>340m, 40-10-52/ 79-07-46 <i>NW 250kw/383m</i> <i>PR 1000kw/228m,</i> <i>41-29-41/71-47-06</i> QR from ch. 21, 18.7kw QR from ch. 49, 50kw, 33-35-28/79-02-55 <i>PC>875kw/657m</i> <i>PR<647kw</i> <i>PR>98.4kw/364m;</i> <i>already granted</i> NW 11.6kw, 44-18-42/ 100-21-09 (KDLV-5	Decatur Denton Fort Worth Gainesville Houston Houston Katy Kerrville Longview Midland	29KMPX 2KDTN 47KUVN-CA 69KBFW-LP 26KRIV 31KHOU-DT 43KHLM-LP 52KNWS-DT 15KVHC-LP 38KCEB 21K21GU 34K34HH 4K04PU	PG>5000kw/544m, 32-35-19/96-58-05; FC to Spanish indep. FC; sold to religious organization QC from ch. 31, 16.2kw CC from K69IL AF 224kw/526m, 29- 34-34/95-30-36 (aux) <i>NW 759kw/551m</i> PC>80.1kw, 29-48-18/ 95-12-18; <i>FC to Bohemian Music</i> <i>Videos</i> <i>NW 12.5kw/308m</i> PG<7.71kw GA from ch. 54 NS 10kw, 31-57-48/ 102-02-17 NS 50kw, 32-08-47/ 102-04-23 NS 900w, 31-55-06/ 102-22-06 PR>391m, 31-59-17/
Jeannette Johnstown Rhode Island: Block Island South Carolina: Charleston Myrtle Beach Spartanburg Sumter Sumter South Dakota: Pierre	19WNPA 34WJAC-DT 17WPXQ-DT 20W21BX 41W49AN 53WSPA-DT 27WRJA-TV 28WRJA-DT 27K27HJ	PC>340m, 40-10-52/ 79-07-46 <i>NW 250kw/383m</i> <i>PR 1000kw/228m,</i> 41-29-41/71-47-06 QR from ch. 21, 18.7kw QR from ch. 49, 50kw, 33-35-28/79-02-55 <i>PC>875kw/657m</i> PR<647kw <i>PR>98.4kw/364m;</i> <i>already granted</i> NW 11.6kw, 44-18-42/ 100-21-09 (KDLV-5 NBC)	Decatur Denton Fort Worth Gainesville Houston Houston Houston Katy Kerrville Longview Midland Midland Odessa Odessa	29KMPX 2KDTN 47KUVN-CA 69KBFW-LP 26KRIV 31KHOU-DT 43KHLM-LP 52KNWS-DT 15KVHC-LP 38KCEB 21K21GU 34K34HH 4K04PU 9KWES-TV	PG>5000kw/544m, 32-35-19/96-58-05; FC to Spanish indep. FC; sold to religious organization QC from ch. 31, 16.2kw CC from K69IL AF 224kw/526m, 29- 34-34/95-30-36 (aux) <i>NW 759kw/551m</i> PC>80.1kw, 29-48-18/ 95-12-18; <i>FC to Bohemian Music</i> <i>Videos</i> <i>NW 12.5kw/308m</i> PG<7.71kw GA from ch. 54 NS 10kw, 31-57-48/ 102-02-17 NS 50kw, 32-08-47/ 102-04-23 NS 900w, 31-55-06/ 102-22-06 PR>391m, 31-59-17/ 102-52-41; drop DA
Jeannette Johnstown Rhode Island: Block Island South Carolina: Charleston Myrtle Beach Spartanburg Sumter Sumter South Dakota:	19WNPA 34WJAC-DT 17WPXQ-DT 20W21BX 41W49AN 53WSPA-DT 27WRJA-TV 28WRJA-DT 27K27HJ	PC>340m, 40-10-52/ 79-07-46 <i>NW 250kw/383m</i> <i>PR 1000kw/228m,</i> <i>41-29-41/71-47-06</i> QR from ch. 21, 18.7kw QR from ch. 49, 50kw, 33-35-28/79-02-55 <i>PC>875kw/657m</i> <i>PR<647kw</i> <i>PR>98.4kw/364m;</i> <i>already granted</i> NW 11.6kw, 44-18-42/ 100-21-09 (KDLV-5	Decatur Denton Fort Worth Gainesville Houston Houston Katy Kerrville Longview Midland Midland	29KMPX 2KDTN 47KUVN-CA 69KBFW-LP 26KRIV 31KHOU-DT 43KHLM-LP 52KNWS-DT 15KVHC-LP 38KCEB 21K21GU 34K34HH 4K04PU 9KWES-TV	PG>5000kw/544m, 32-35-19/96-58-05; FC to Spanish indep. FC; sold to religious organization QC from ch. 31, 16.2kw CC from K69IL AF 224kw/526m, 29- 34-34/95-30-36 (aux) <i>NW 759kw/551m</i> PC>80.1kw, 29-48-18/ 95-12-18; <i>FC to Bohemian Music</i> <i>Videos</i> <i>NW 12.5kw/308m</i> PG<7.71kw GA from ch. 54 NS 10kw, 31-57-48/ 102-02-17 NS 50kw, 32-08-47/ 102-04-23 NS 900w, 31-55-06/ 102-22-06 PR>391m, 31-59-17/
Jeannette Johnstown Rhode Island: Block Island South Carolina: Charleston Myrtle Beach Spartanburg Sumter Sumter South Dakota: Pierre Rapid City Sioux Falls Sioux Falls	19WNPA <i>34WJAC-DT</i> <i>34WJAC-DT</i> <i>17WPXQ-DT</i> 20W21BX 41W49AN <i>53WSPA-DT</i> <i>27WRJA-TV</i> <i>28WRJA-DT</i> 27K27HJ 27K27HJ 27KWBH-LP 36KWSD 42KAUN-LP	PC>340m, 40-10-52/ 79-07-46 <i>NW 250kw/383m</i> <i>PR 1000kw/228m,</i> <i>41-29-41/71-47-06</i> QR from ch. 21, 18.7kw QR from ch. 49, 50kw, 33-35-28/79-02-55 <i>PC>875kw/657m</i> PR<647kw <i>PR>98.4kw/364m;</i> <i>already granted</i> NW 11.6kw, 44-18-42/ 100-21-09 (KDLV-5 NBC) CC from KZWB-LP CC from KAUN CC from KXWB-LP	Decatur Denton Fort Worth Gainesville Houston Houston Houston Katy Kerrville Longview Midland Midland Odessa Odessa	29KMPX 2KDTN 47KUVN-CA 69KBFW-LP 26KRIV 31KHOU-DT 43KHLM-LP 52KNWS-DT 15KVHC-LP 38KCEB 21K21GU 34K34HH 4K04PU 9KWES-TV 38KOCV-DT	PG>5000kw/544m, 32-35-19/96-58-05; FC to Spanish indep. FC; sold to religious organization QC from ch. 31, 16.2kw CC from K69IL AF 224kw/526m, 29- 34-34/95-30-36 (aux) <i>NW 759kw/551m</i> PC>80.1kw, 29-48-18/ 95-12-18; <i>FC to Bohemian Music</i> <i>Videos</i> <i>NW 12.5kw/308m</i> PG<7.71kw GA from ch. 54 NS 10kw, 31-57-48/ 102-02-17 NS 50kw, 32-08-47/ 102-04-23 NS 900w, 31-55-06/ 102-22-06 PR>391m, 31-59-17/ 102-52-41; drop DA <i>NW 500kw/80m</i> NS 50kw, 31-53-28/ 102-15-45
Jeannette Johnstown Rhode Island: Block Island South Carolina: Charleston Myrtle Beach Spartanburg Sumter Sumter South Dakota: Pierre Rapid City Sioux Falls	19WNPA 34WJAC-DT 17WPXQ-DT 20W21BX 41W49AN 53WSPA-DT 27WRJA-TV 28WRJA-DT 27K27HJ 27KWBH-LP 36KWSD	PC>340m, 40-10-52/ 79-07-46 <i>NW 250kw/383m</i> <i>PR 1000kw/228m,</i> <i>41-29-41/71-47-06</i> QR from ch. 21, 18.7kw QR from ch. 49, 50kw, 33-35-28/79-02-55 <i>PC>875kw/657m</i> PR<647kw <i>PR>98.4kw/364m;</i> <i>already granted</i> NW 11.6kw, 44-18-42/ 100-21-09 (KDLV-5 NBC) CC from KZWB-LP CC from KAUN CC from KXWB-LP	Decatur Denton Fort Worth Gainesville Houston Houston Katy Kerrville Longview Midland Odessa Odessa Odessa Odessa	29KMPX 2KDTN 47KUVN-CA 69KBFW-LP 26KRIV 31KHOU-DT 43KHLM-LP 52KNWS-DT 15KVHC-LP 38KCEB 21K21GU 34K34HH 4K04PU 9KWES-TV 38KOCV-DT 46K46HN 54NEW-LP	PG>5000kw/544m, 32-35-19/96-58-05; FC to Spanish indep. FC; sold to religious organization QC from ch. 31, 16.2kw CC from K69IL AF 224kw/526m, 29- 34-34/95-30-36 (aux) <i>NW 759kw/551m</i> PC>80.1kw, 29-48-18/ 95-12-18; <i>FC to Bohemian Music</i> <i>Videos</i> <i>NW 12.5kw/308m</i> PG<7.71kw GA from ch. 54 NS 10kw, 31-57-48/ 102-02-17 NS 50kw, 32-08-47/ 102-04-23 NS 900w, 31-55-06/ 102-22-06 PR>391m, 31-59-17/ 102-52-41; drop DA <i>NW 500kw/80m</i> NS 50kw, 31-53-28/ 102-15-45 AF dismissed
Jeannette Johnstown Rhode Island: Block Island South Carolina: Charleston Myrtle Beach Spartanburg Sumter Sumter South Dakota: Pierre Rapid City Sioux Falls Sioux Falls Sioux Falls Sioux Falls	19WNPA <i>34WJAC-DT</i> <i>34WJAC-DT</i> <i>17WPXQ-DT</i> 20W21BX 41W49AN <i>53WSPA-DT</i> <i>27WRJA-TV</i> <i>28WRJA-DT</i> 27K27HJ 27K27HJ 27KWBH-LP 36KWSD 42KAUN-LP	PC>340m, 40-10-52/ 79-07-46 <i>NW 250kw/383m</i> <i>PR 1000kw/228m,</i> <i>41-29-41/71-47-06</i> QR from ch. 21, 18.7kw QR from ch. 49, 50kw, 33-35-28/79-02-55 <i>PC>875kw/657m</i> PR<647kw <i>PR>98.4kw/364m;</i> <i>already granted</i> NW 11.6kw, 44-18-42/ 100-21-09 (KDLV-5 NBC) CC from KZWB-LP CC from KAUN CC from KXWB-LP	Decatur Denton Fort Worth Gainesville Houston Houston Katy Kerrville Longview Midland Odessa Odessa Odessa Odessa	29KMPX 2KDTN 47KUVN-CA 69KBFW-LP 26KRIV 31KHOU-DT 43KHLM-LP 52KNWS-DT 15KVHC-LP 38KCEB 21K21GU 34K34HH 4K04PU 9KWES-TV 38KOCV-DT 46K46HN 54NEW-LP 44NEW-LP	PG>5000kw/544m, 32-35-19/96-58-05; FC to Spanish indep. FC; sold to religious organization QC from ch. 31, 16.2kw CC from K69IL AF 224kw/526m, 29- 34-34/95-30-36 (aux) <i>NW 759kw/551m</i> PC>80.1kw, 29-48-18/ 95-12-18; <i>FC to Bohemian Music</i> <i>Videos</i> <i>NW 12.5kw/308m</i> PG<7.71kw GA from ch. 54 NS 10kw, 31-57-48/ 102-02-17 NS 50kw, 32-08-47/ 102-04-23 NS 900w, 31-55-06/ 102-22-06 PR>391m, 31-59-17/ 102-52-41; drop DA <i>NW 500kw/80m</i> NS 50kw, 31-53-28/ 102-15-45 AF dismissed AF dismissed
Jeannette Johnstown Rhode Island: Block Island South Carolina: Charleston Myrtle Beach Spartanburg Sumter Sumter South Dakota: Pierre Rapid City Sioux Falls Sioux Falls Sioux Falls	19WNPA 34WJAC-DT 34WJAC-DT 17WPXQ-DT 20W21BX 41W49AN 53WSPA-DT 27WRJA-TV 28WRJA-DT 27K27HJ 27K27HJ 27KWBH-LP 36KWSD 42KAUN-LP 34KUSD-DT	PC>340m, 40-10-52/ 79-07-46 <i>NW 250kw/383m</i> <i>PR 1000kw/228m,</i> 41-29-41/71-47-06 QR from ch. 21, 18.7kw QR from ch. 49, 50kw, 33-35-28/79-02-55 <i>PC>875kw/657m</i> PR<647kw <i>PR>98.4kw/364m;</i> <i>already granted</i> NW 11.6kw, 44-18-42/ 100-21-09 (KDLV-5 NBC) CC from KZWB-LP CC from KAUN CC from KXWB-LP granted DA	Decatur Denton Fort Worth Gainesville Houston Houston Katy Kerrville Longview Midland Odessa Odessa Odessa Odessa Pecos Ranger San Angelo	29KMPX 2KDTN 47KUVN-CA 69KBFW-LP 26KRIV 31KHOU-DT 43KHLM-LP 52KNWS-DT 15KVHC-LP 38KCEB 21K21GU 34K34HH 4K04PU 9KWES-TV 38KOCV-DT 46K46HN 54NEW-LP 3KSAN-TV	PG>5000kw/544m, 32-35-19/96-58-05; FC to Spanish indep. FC; sold to religious organization QC from ch. 31, 16.2kw CC from K69IL AF 224kw/526m, 29- 34-34/95-30-36 (aux) <i>NW 759kw/551m</i> PC>80.1kw, 29-48-18/ 95-12-18; <i>FC to Bohemian Music</i> <i>Videos</i> <i>NW 12.5kw/308m</i> PG<7.71kw GA from ch. 54 NS 10kw, 31-57-48/ 102-02-17 NS 50kw, 32-08-47/ 102-02-17 NS 50kw, 32-08-47/ 102-04-23 NS 900w, 31-55-06/ 102-22-06 PR>391m, 31-59-17/ 102-52-41; drop DA <i>NW 500kw/80m</i> NS 50kw, 31-53-28/ 102-15-45 AF dismissed AF dismissed AF dismissed CC from KACB-TV
Jeannette Johnstown Rhode Island: Block Island South Carolina: Charleston Myrtle Beach Spartanburg Sumter Sumter South Dakota: Pierre Rapid City Sioux Falls Sioux Falls Sioux Falls Sioux Falls	19WNPA <i>34WJAC-DT</i> <i>34WJAC-DT</i> <i>17WPXQ-DT</i> 20W21BX 41W49AN <i>53WSPA-DT</i> <i>27WRJA-TV</i> <i>28WRJA-DT</i> 27K27HJ 27K27HJ 27KWBH-LP 36KWSD 42KAUN-LP	PC>340m, 40-10-52/ 79-07-46 <i>NW 250kw/383m</i> <i>PR 1000kw/228m,</i> <i>41-29-41/71-47-06</i> QR from ch. 21, 18.7kw QR from ch. 49, 50kw, 33-35-28/79-02-55 <i>PC>875kw/657m</i> PR<647kw <i>PR>98.4kw/364m;</i> <i>already granted</i> NW 11.6kw, 44-18-42/ 100-21-09 (KDLV-5 NBC) CC from KZWB-LP CC from KAUN CC from KXWB-LP	Decatur Denton Fort Worth Gainesville Houston Houston Katy Kerrville Longview Midland Odessa Odessa Odessa Odessa	29KMPX 2KDTN 47KUVN-CA 69KBFW-LP 26KRIV 31KHOU-DT 43KHLM-LP 52KNWS-DT 15KVHC-LP 38KCEB 21K21GU 34K34HH 4K04PU 9KWES-TV 38KOCV-DT 46K46HN 54NEW-LP 44NEW-LP	PG>5000kw/544m, 32-35-19/96-58-05; FC to Spanish indep. FC; sold to religious organization QC from ch. 31, 16.2kw CC from K69IL AF 224kw/526m, 29- 34-34/95-30-36 (aux) <i>NW 759kw/551m</i> PC>80.1kw, 29-48-18/ 95-12-18; <i>FC to Bohemian Music</i> <i>Videos</i> <i>NW 12.5kw/308m</i> PG<7.71kw GA from ch. 54 NS 10kw, 31-57-48/ 102-02-17 NS 50kw, 32-08-47/ 102-04-23 NS 900w, 31-55-06/ 102-22-06 PR>391m, 31-59-17/ 102-52-41; drop DA <i>NW 500kw/80m</i> NS 50kw, 31-53-28/ 102-15-45 AF dismissed AF dismissed
Jeannette Johnstown Rhode Island: Block Island South Carolina: Charleston Myrtle Beach Spartanburg Sumter Sumter South Dakota: Pierre Rapid City Sioux Falls Sioux Falls Vermillion Tennessee: Acton Jackson Jackson	19WNPA 34WJAC-DT 34WJAC-DT 17WPXQ-DT 20W21BX 41W49AN 53WSPA-DT 27WRJA-TV 28WRJA-DT 27K27HJ 27KWBH-LP 36KWSD 42KAUN-LP 34KUSD-DT 66W66CG 38W38BY 52W52CZ	PC>340m, 40-10-52/ 79-07-46 <i>NW 250kw/383m</i> <i>PR 1000kw/228m,</i> 41-29-41/71-47-06 QR from ch. 21, 18.7kw QR from ch. 49, 50kw, 33-35-28/79-02-55 <i>PC>875kw/657m</i> PR<647kw <i>PR>98.4kw/364m;</i> <i>already granted</i> NW 11.6kw, 44-18-42/ 100-21-09 (KDLV-5 NBC) CC from KZWB-LP CC from KZWB-LP <i>CC</i> from KZWB-LP <i>granted DA</i> PG>150kw PG>150kw PG>150kw	Decatur Denton Fort Worth Gainesville Houston Houston Katy Kerrville Longview Midland Odessa Odessa Odessa Odessa Pecos Ranger San Angelo	29KMPX 2KDTN 47KUVN-CA 69KBFW-LP 26KRIV 31KHOU-DT 43KHLM-LP 52KNWS-DT 15KVHC-LP 38KCEB 21K21GU 34K34HH 4K04PU 9KWES-TV 38KOCV-DT 46K46HN 54NEW-LP 3KSAN-TV	PG>5000kw/544m, 32-35-19/96-58-05; FC to Spanish indep. FC; sold to religious organization QC from ch. 31, 16.2kw CC from K69IL AF 224kw/526m, 29- 34-34/95-30-36 (aux) <i>NW 759kw/551m</i> PC>80.1kw, 29-48-18/ 95-12-18; <i>FC to Bohemian Music</i> <i>Videos</i> <i>NW 12.5kw/308m</i> PG<7.71kw GA from ch. 54 NS 10kw, 31-57-48/ 102-02-17 NS 50kw, 31-57-48/ 102-04-23 NS 900w, 31-55-06/ 102-22-06 PR>391m, 31-59-17/ 102-52-41; drop DA <i>NW 500kw/80m</i> NS 50kw, 31-53-28/ 102-15-45 AF dismissed AF dismissed AF dismissed CC from KACB-TV NS 30kw, 31-35-21/ 100-31-00; one competing app
Jeannette Johnstown Rhode Island: Block Island South Carolina: Charleston Myrtle Beach Spartanburg Sumter Sumter Sumter Sumter Simter Sioux Falls Sioux Falls Sioux Falls Vermillion Tennessee: Acton Jackson Jackson Jackson	19WNPA 34WJAC-DT 34WJAC-DT 17WPXQ-DT 20W21BX 41W49AN 53WSPA-DT 27WRJA-TV 28WRJA-DT 27K27HJ 27KWBH-LP 36KWSD 42KAUN-LP 34KUSD-DT 66W66CG 38W38BY 52W52CZ 54W54BU	PC>340m, 40-10-52/ 79-07-46 <i>NW 250kw/383m</i> <i>PR 1000kw/228m,</i> <i>41-29-41/71-47-06</i> QR from ch. 21, 18.7kw QR from ch. 49, 50kw, 33-35-28/79-02-55 <i>PC>875kw/657m</i> PR<647kw <i>PR>98.4kw/364m;</i> <i>already granted</i> NW 11.6kw, 44-18-42/ 100-21-09 (KDLV-5 NBC) CC from KZWB-LP <i>CC</i> from KZWB-LP <i>CC</i> from KZWB-LP <i>granted DA</i> PG>150kw PG>150kw PG>150kw PG>150kw	Decatur Denton Fort Worth Gainesville Houston Houston Katy Kerrville Longview Midland Odessa Odessa Odessa Odessa Pecos Ranger San Angelo	29KMPX 2KDTN 47KUVN-CA 69KBFW-LP 26KRIV 31KHOU-DT 43KHLM-LP 52KNWS-DT 15KVHC-LP 38KCEB 21K21GU 34K34HH 4K04PU 9KWES-TV 38KOCV-DT 46K46HN 54NEW-LP 3KSAN-TV	PG>5000kw/544m, 32-35-19/96-58-05; FC to Spanish indep. FC; sold to religious organization QC from ch. 31, 16.2kw CC from K69IL AF 224kw/526m, 29- 34-34/95-30-36 (aux) <i>NW 759kw/551m</i> PC>80.1kw, 29-48-18/ 95-12-18; <i>FC to Bohemian Music</i> <i>Videos</i> <i>NW 12.5kw/308m</i> PG<7.71kw GA from ch. 54 NS 10kw, 31-57-48/ 102-02-17 NS 50kw, 32-08-47/ 102-04-23 NS 900w, 31-55-06/ 102-22-06 PR>391m, 31-59-17/ 102-52-41; drop DA <i>NW 500kw/80m</i> NS 50kw, 31-53-28/ 102-15-45 AF dismissed AF dismissed AF dismissed AF dismissed AF dismissed AF dismissed CC from KACB-TV NS 30kw, 31-35-21/ 100-31-00; one
Jeannette Johnstown Rhode Island: Block Island South Carolina: Charleston Myrtle Beach Spartanburg Sumter Sumter South Dakota: Pierre Rapid City Sioux Falls Sioux Falls Vermillion Tennessee: Acton Jackson Jackson	19WNPA 34WJAC-DT 34WJAC-DT 17WPXQ-DT 20W21BX 41W49AN 53WSPA-DT 27WRJA-TV 28WRJA-DT 27K27HJ 27KWBH-LP 36KWSD 42KAUN-LP 34KUSD-DT 66W66CG 38W38BY 52W52CZ	PC>340m, 40-10-52/ 79-07-46 <i>NW 250kw/383m</i> <i>PR 1000kw/228m,</i> 41-29-41/71-47-06 QR from ch. 21, 18.7kw QR from ch. 49, 50kw, 33-35-28/79-02-55 <i>PC>875kw/657m</i> PR<647kw <i>PR>98.4kw/364m;</i> <i>already granted</i> NW 11.6kw, 44-18-42/ 100-21-09 (KDLV-5 NBC) CC from KZWB-LP CC from KZWB-LP <i>CC</i> from KZWB-LP <i>granted DA</i> PG>150kw PG>150kw PG>150kw	Decatur Denton Fort Worth Gainesville Houston Houston Katy Kerrville Longview Midland Odessa Odessa Odessa Odessa Pecos Ranger San Angelo	29KMPX 2KDTN 47KUVN-CA 69KBFW-LP 26KRIV 31KHOU-DT 43KHLM-LP 52KNWS-DT 15KVHC-LP 38KCEB 21K21GU 34K34HH 4K04PU 9KWES-TV 38KOCV-DT 46K46HN 54NEW-LP 3KSAN-TV	PG>5000kw/544m, 32-35-19/96-58-05; FC to Spanish indep. FC; sold to religious organization QC from ch. 31, 16.2kw CC from K69IL AF 224kw/526m, 29- 34-34/95-30-36 (aux) <i>NW 759kw/551m</i> PC>80.1kw, 29-48-18/ 95-12-18; <i>FC to Bohemian Music</i> <i>Videos</i> <i>NW 12.5kw/308m</i> PG<7.71kw GA from ch. 54 NS 10kw, 31-57-48/ 102-02-17 NS 50kw, 31-57-48/ 102-04-23 NS 900w, 31-55-06/ 102-22-06 PR>391m, 31-59-17/ 102-52-41; drop DA <i>NW 500kw/80m</i> NS 50kw, 31-53-28/ 102-15-45 AF dismissed AF dismissed AF dismissed CC from KACB-TV NS 30kw, 31-35-21/ 100-31-00; one competing app

San Antonio	23KHCE	PC>2032kw/327m, 29-17-24/98-15-20	Randolph	36K36FS	QC from K51AP, 1.2kw
San Antonio	14K57GO	PC>53.1kw, 29-26-29/ 98-30-22	Randolph	40K40FY	QC from K53AX, 1.2kw
Sweetwater Sweetwater	27NEW-LP 41NEW-LP	AF dismissed AF dismissed	Randolph Co. Rockville	35K35GI 40K40FU	QC from K66FC, 840w QC from K60BI, 3.54kw
Utah: Antimony	42K42FB	QC from K54CO, 720w, 38-10-57/112- 02-25	Salina Salina Salina	15K15FF 17K17FC 23K23FK	QC from K64BC, 160w QC from K68DI, 160w QC from K60FD, 160w
Antimony	44K44GA	QC from K56AZ, 720w, 38-10-57/112-	Salt Lake City		<i>NW 476kw/1256m,</i> <i>40-39-33/112-12-07</i> PR>38kw, 40-39-35/
Beaver	24K24FE	02-25 QC from K69EW, 960w, 38-31-05/113-	St. George	67K67HK	112-12-02; already granted NW 1.3kw,
Blanding	43K43IN	17-03 NS 300w, 37-50-22/ 109-27-41	Toquerville	23K23FQ	37-03-50/113-34-23 QC from K66BP, 2.57kw
Bloomington Brian Head	22KUWB-LP 43K43IO	QC from ch. 65, 790w NS 75w,	Virgin	25K25HB	QC from K62BR, 540w
Cedar City	2K02NU	37-41-25/112-49-45 PC>1.78kw	Virginia: Charlottesville	50W50CM	QG from ch. 19;
Cedar City Cedar City Delta	39K39FQ 41K41GE 41K41GH	QC from K22EK QC from K24DC QC from K40DR, 2.63kw	Richmond Tazewell	23WCVE-TV 21W21CG	already on PC 2300kw/346m NS 1kw, 37-11-27/81-31-49
Delta	43K43GN	QC from K66EH, 2.6kw	Vermont:		07 11 2/01 01 40
Fish Lake	13K13YL	NS 4w, 38-31-13/ 111-43-29	Windsor	22W22CS	PR>2.6kw; PC<130w
Garfield Co.	16K16EQ	QC from K59AK, 1.38kw	Washington: Ellensburg	49KWWA-LP	PC<8kw
Garfield Co.	18K18FT	QC from K61AH, 1.36kw	Yakima	27KAZW-LP	QG from ch. 14, 44kw, 46-31-57/120-30-37
Garfield Co.	20K20GE	QC from K63AG, 1.36kw	Yakima	41KCYU-LP	PG>25.4kw, 46-31-57/120-30-37
Garfield Co. Garfield Co.	22K22FT 24K24FD	QC from K65AL, 1.3kw QC from K25OC, 1.3kw	West Virginia:		
Garfield Co.	26K26GD	QC from K27CE, 1.36kw	Huntington Weirton	45WBWV-LP 18W18DD	QG from W57BH,
Garfield Co.	28K28GM	QC from K67BT, 1.38kw, 38-32-10/112- 04-19 (old ch. 67 coords 112-41-19	Weston	6WDTV-DT	150kw QG from ch. 58, 10kw/248m
		probably a typo)	Wisconsin:		
Garfield Co. Laketown Laketown	30K30GA 48K48GV 50K50GA	QC from K23EJ QC from K38AL, 1.2kw QC from K36DZ,	Ashland	31K31HF	NS 7.6kw, 46-41- 30/90-59-27 (WDIO-10 ABC)
Logan	41K41GQ	1.2kw QC from K53AP,	Kenosha Madison		PG 830kw/358m NW 124kw/408m
Logan	43K43GR	2.6kw QC from K55BM, 2.8kw	Wausau	24WHRM-D1	(aux) [⊂] NW 90kw/387m
Logan	47K47HW	QC from K59BC, 2.8kw	Wyoming: <i>Casper</i>	15KGWC-DI	⁻ PR<11.5kw/572m,
Marysvale Marysvale	46K46FX 48K48GS	QC from K32AL, 570w QC from K30CW, 570w	Casper	33K33GI 13K08NK	42-44-37/106-18-31 FC, sold to TBN
Milford	20K20GH	QC from K63BY, 960w, 38-31-05/113- 17-03	Cheyenne	IJKUONK	QR from ch. 8, 41-07-01/104-40-07
Mount	46K46HO	NS 1.8kw,	0.5. Possessions:		
Pleasant Mount Pleasant	48K48IL	39-32-21/111-23-17 NS 1.8kw, 39-32-21/111-23-17			
New Harmony	49K49GA	QC from K52DW	American	•	
New Harmony	[,] 51K51GI	QC from K54DS	Samoa:		
Park City	57K57JB	NW 730w, 40-51-15/ 111-28-51	Pago Pago	11K11UU	NW 3kw, 14-21-14/ 170-44-18
Randolph Randolph	26K26GH 34K34FR	QC from K47AI, 1.2kw QC from K49AP,	Pago Pago	30K30HO	NS 2kw, 14-16-12/ 170-41-10 (TBN)
		1.2kw	Pago Pago	32K32GL	NS 2kw, 14-16-12/ 170-41-10 (TBN)

Pago Pago Pago Pago Pago Pago	34K34HI 36K36GY 38K38HX	NS 2kw, 14-16-12/ 170-41-10 (TBN) NS 2kw, 14-16-12/ 170-41-10 (TBN) NS 2kw, 14-16-12/ 170-41-10 (TBN)
Guam: Tamuning	14KTGM	PG 6.8kw/74m, 13-29-15/144-49-05
Puerto Rico: Ponce	7WSTE	PR<100kw/64m,

Notes:

Thanks to Jeff Kruszka, Dave Williams, Mike Bugaj, Kevin Redding, and Fred McCormack for information appearing elsewhere in this column.

18-02-52/66-39-16

Nothing happened in Canada this month. The CRTC did propose a must-carry regimen for digital TV on Canadian cable systems. Cable systems in the U.S. must carry <u>either</u> a qualified station's digital signal <u>or</u> its analog signal. Under the CRTC proposal, Canadian cable systems will be required to carry <u>both</u> on any "priority" signal.

Remember that WSTE-7 in Puerto Rico recently applied for a special "multiple main transmitters" license. They proposed to operate full-power transmitters on channel 7 in three locations on the island, each location shielded from the others by Puerto Rico's mountainous terrain.

My educated guess is that the WSTE application above is for just one of these transmitters. In other words, it doesn't reflect the major decrease in overall coverage that the numbers suggest.

Yes, TBN won <u>five</u> new permits in American Samoa. My educated guess is they won't build all five. However...

Note the new "Church Channel" station in Minot, North Dakota. This new network is operated by TBN. Their website indicates the network carries church services. This is the third network operated by TBN, the other two being their main network most DXers are familiar with, and a Spanish-language service. It's interesting to note there is no station on the "regular" TBN network in Minot. (I wonder if K21GQ's carraige of the Church Channel is a mistake – if the satellite receiver is on the wrong channel?)

The new stations in Des Moines, Hot Springs, and Clarksdale are the first to be awarded under the new policy for resolving mutuallynon-commercial exclusive applications. receive points for being an Applicants established local organization; for diversity of ownership (not owning any other stations); for operating a state-wide network; and for offering better coverage. (higher power/antenna)

(the whole process has been appealed to the D.C. Circuit Court by the American Family Association – presumably this appeal has to do with the process' application to <u>radio</u> applications but the results will be binding on TV as well.)

A special public notice was released on October 23rd detailing the progress of the DTV conversion. As of the beginning of October, 563 DTV stations are on the air with full licensed facilities and 695 with special temporary authority. This adds up to 1,258 stations or roughly 75% of all TV stations.

141 stations have sought a third six-month extension of their DTV construction permits. Of these, 104 provided evidence of good delays, for reason and were granted extensions. Another 30 are "satellite" high-The Commission is power relay facilities. considering excusing these stations from gradual transition to digital and allowing them to instantly switch from analog to digital at the 2006 deadline.

Some of the reasons given for granting extensions included the 9/11 attacks; transmitter manufacturers filing for bankruptcy; and two typhoons (KUAM-DT, Guam) The Commission itself is at fault for delays at fifty Twenty are awaiting action on stations. applications to change their DTV channel assignment; 21 more are waiting for action on other modification requests or have received approval too late to complete construction by November 1st. KXGR-DT and WBAK-DT are awaiting action on applications to transfer their licenses to new owners.

Twenty-two stations convinced the Commission they can't afford to complete DTV construction on time. It may not surprise one to learn KYUS-DT Miles City, Montana (widely regarded as the smallest full-license station in the USA) is one of them.

Seven stations' extension requests were denied. (WSJU, WDWL, WVUE, KMVU, WKBW, WICZ, and WJAR) These stations are officially admonished and required to (Continued on page 15)

ATSC Primer Part III

Doug Smith

PSIP

We've already discussed two types of PES data packets: video, and audio. We've also already discussed the fact that you can transmit more than one TV program on a single ATSC DTV station at the same time. This means there must be at least two video streams, and at least two audio streams. How does your TV set know which one to display?

That, among many other things, is the purpose of the Program and System Information Protocol, or *PSIP*, packets. The PSIP describes eight different *tables*, of which five are necessary for reception of an ATSC signal. Those tables are:

©STT – System Time Table
©MGT – Master Guide Table
©VCT – Virtual Channel Table
©RRT – Ratings Region Table
©EIT – Event Information Table
©#ETT – Extended Text Table
©#DCCT – Directed Channel Change Table
©#DCCST – Directed Channel Change Selection Code Table

these tables are optional.

STT – the system time table is simple. It contains the transmitter's opinion of the correct time, sent once every second.

MGT - this table tells the ATSC receiver where to look for the other tables.

VCT – this table tells the receiver where to look for the audio and video streams associated with a given program. It also tells the receiver what to call that program. Some of the fields in the VCT include the:

• Major channel number – generally same as the station's analog channel, this is displayed to the user.

- Minor channel number this distinguishes between different programs on the same ATSC station. Zero is
 reserved for the station's analog signal. Generally, 1 is used for the first digital program, and additional
 minor channel numbers counting up from there.
- Transport Stream Identification this tells the receivers which audio and video streams go with a given major and minor channel number.
- Short Name this is the name of the program, something like "KXYZ-HD". It's the "text ID" commonly mentioned in the VUD.

RRT – The RRT is the implementation of the "V-chip" for digital TV. It defines which program acceptability ratings are possible for a given region or country. The actual rating is in the EIT and/or PMT.

EIT – At least four EITs are (theoretically) required. (EIT-0, EIT-1, EIT-2, EIT-3) Additional EITs through EIT-127 are permitted, and 24 recommended¹. Each EIT is the guide to 3 hours worth of programming. With a maximum of 128 EITs, 16 days of program guide material can be transmitted. If a station has more than one virtual channel, it may have more than one EIT with the same number. One EIT-0 may apply to WTVF-HD, virtual channel 5-1, while another EIT-0 would apply to WTVF-5+, virtual channel 5-2.

The Extended Text Table (ETT) allows the transmission of more descriptive information about virtual channels or program events. I've never seen it used. Likewise for the DCCT and associated DCCST. These tables are intended to allow the station to cause your receiver to change channels on cue – for example, to carry a special regional commercial, or local weather.

ATSC recommends minimum repetition rates for these tables. The most frequent is the MGT, which is to be transmitted every 150 milliseconds. The VCT is to be sent every 400ms. (this means the "text ID" is sent 2½ times a second, far more frequently than any other identifying information in the DTV signal.) As mentioned above, the STT clock information is to be sent every second. The frequency of the EITs depends on which EIT: EIT-0 is sent twice a second; EIT-1 every three seconds; and EITs 2 and 3 every minute. There appears to be no standard for EITs 4-127.

All of these tables are assembled into 188-byte packets. They are then *multiplexed* with video and other data, and sent to the 8VSB modulator for transmission. More on all of that later... (I'll bet this paragraph was familiar... again...)

¹¹ have never seen a station with more than four EITs. I have also never seen a station put anything <u>in</u> their EITs except "Regular Schedule". Two Nashville stations have <u>no</u> EITs, but seem to decode just fine.

WESTERN TV DX

VICTOR FRANK 12450 SKYLINE BLVD. WOODSIDE, CA 94062-4554 Victor.frank@sri.com



Dennis Park Smith, 3605 San Remo Drive, Santa Barbara, CA 93105-2523 (805)687-7803

This report is for October 2003. The southern-California coastal tropo continued to exist, as it has been, in its "summer" pattern, and continued through Oct. 25, averaging fair to good during that time, with quite a high inversion layer boundary with its associated stable and quiet conditions, and on Oct. 26 approaching very good because the boundary was lower. There was no tropo Oct. 27-28, and this was when our southern-California fires flared up with windy conditions. The tropo returned with a low boundary (very good) on Oct. 29, but then disappeared with changing cooler weather and eventual rain (the start of the "winter" pattern) on Oct. 31 (rain went on further south into fire areas somewhat, on Nov. 1).

Wasco Report

I was in Wasco on Oct. 15-17, and observed another new regular on the air: K11VA 11 Bakersfield (Telemundo, Spanish), very good, at 45 miles. Very weak occasional offset CCI may have been from KNTV 11 San Jose at 175 miles. Also noted under new KFAZ-CA 8 Visalia (Azteca America, Spanish) at approx. 50 miles was weak but consistent offset CCI, which may have been K08MM Bakersfield (new tentative).

Best of DX to All.

Dennis

William Eckberg, 1032 Sterling Rd., Dixon, IL 61021-9355

October 2003 CDT						
10 tr	0005	W46DM	46 IL Arbury Hills	64		
19 tr	0430	WOCK-CA	13 IL Chicago	88		
24 tr	0545	WCFT	33 AL	593		
	0605	WAFF	48 AL	503		
	0620	WIAT	42 AL	582		
	0640	WFIQ	36 AL	483		
	0700	WTTO	21 AL	582		
	0850	WJSU	40 AL	585		
	0855	WTJP	60 AL	551		
	0935	WHNT	19 AL	503		
	1020	WZDX	54 AL	503		
	1030	WUXP	30 TN	408		
25 Es	2215	KMID	2 TX	967		
	2240	XEFB	2 NL	1162		

Late AM on October 24 I saw 600 mile tropo to Alabama. Birmingham-42 and Anniston-40 were snowfree late. Local enhancement was below average, creating ideal conditions. It was strictly a super Alabama opening with a poor Nashville-30.

I'm convinced tropo went down to Montgomery and Selma. These stations escaped identification. A stationary front went across northern LA, southern MS, AL, and GA. A cold front was in western IA.

I saw C/B and ID from Arbury Hills-46 on one night only. The town has 1,300 population and is east of Batavia.

I saw my first hi-VHF LP tropo on ch. 13. I also saw Es on Oct. 25 to the SW and on Oct. 29 to PQ at 2100 CST. No ID on the latter.

Eric Bueneman (N0UIH), 631 Coachway Lane, Hazelwood, MO 63042-1347 E-mail: NOUIHEric@aol.com Web site: http://www.qsl.net/n0uih/

Equipment: Alaron 12-inch black and white TV, Samsung 19-inch color TV, Radio Shack VU-210XR with RS Archerotor at 35 feet (10.6 meters) above ground level

All times CDT, all distances in miles/kilometers

August 19, 2003 (trop)

0248 WXYZ 7 MI Detroit 460/740 0252 WDRB 41 KY Louisville 250/402 0254 WLKY 32 KY Louisville 250/402 0255 WFYI 20 IN Indianapolis 240/386 0303 WBKI 34 KY Campbellsville 290/467 0323 WTTK 29 IN Kokomo "Indiana's WB 4" 255/410 0324 WANE 15 IN Fort Wayne 320/515 0327 WSBT 22 IN South Bend 300/483 0330 WISE 33 IN Fort Wayne (ex-WKJG) 320/515 0332 WSJV 28 IN Elkhart 305/491 0338 WNDY 23 IN Marion "UPN Indiana" 285/459 0353 WCLJ 42 IN Bloomington 210/338

August 20, 2003 (trop)

0345 WOTV 41 MI Battle Creek 365/587 0350 WCPX 38 IL Chicago 255/410 0352 WNDU 16 IN South Bend 300/483 0353 WLS 7 IL Chicago "ABC 7" 255/410 0357 WDRB 41 KY Louisville 250/402 0359 WFYI 20 IN Indianapolis 240/386 0402 WHIO 7 OH Dayton 340/547 0405 WLFI 18 IN Lafayette (thru K18BT) 225/362

August 21, 2003 (trop)

0234 KOLR 10 MO Springfield 190/306 0236 KMBC 9 MO Kansas City 225/362 0241 KSPR 33 MO Springfield "Springfield 33" 190/306 0242 KOZK 21 MO Springfield 190/306 0243 KYTV 3 MO Springfield 190/306 0246 KCWE 29 MO Kansas City 225/362

August 24, 2003 (trop)

2230 WRTV 6 IN Indianapolis "RTV 6" 240/386 2231 Indianapolis 8, 13, 20, 40 (Grade B), 59 (Grade A) 240/386 2232 WSNS 44 IL Chicago 255/410 2245 WSJV 28 IN Elkhart 305/491 2247 WHIO 7 OH Dayton 340/547 2248 WISE 33 IN Fort Wayne 320/515 2249 WWHO 53 OH Chillicothe "UPN Columbus" 2249 WWHO 53 OH Chillicothe "UPN Columbus" 400/644 2253 WANE 15 IN Fort Wayne 320/515 2258 WKPC 15 KY Louisville (KET-1) 250/402

2300 <u>WKPI</u> 22 KY Pikeville (KET-1) 435/700 2307 WKON 52 KY Owenton (KET-1) 305/491 2312 WBXX 20 TN Crossville (under WFYI) 355/571

2315 WCVN 54 KY Covington (KET-1) 325/523 2319 WSTR 64 OH Cincinnati "WB 64" 320/515 2322 WYMT 57 KY Hazard 410/660 2341 WKGB 53 KY Bowling Green (KET-1) 220/354

2346 WKZT 23 KY Elizabethtown (KET-1) 265/426 2352 WKPD 29 KY Paducah (KET-1) 155/249 2353 WKMU 21 KY Murray (KET-1) 190/306

August 25, 2003 (trop)

0000 WXIX 19 KY Newport 325/523 0018 WRGT 45 OH Dayton "Fox 45" 340/547 0019 WKEF 22 OH Dayton "NBC 22" 340/547 0030 WTTE 28 OH Columbus "Fox 28" 405/652 0045 WIPB 49 IN Muncie 255/410 0055 WNWO 24 OH Toledo (under KNLC) 415/668 0100 KMCI 38 KS Lawrence "38 The Spot" 255/410 0105 Springfield, MO 3, 10, 21, 33 190/306 0110 WKMJ 68 KY Louisville (KET-2) 250/402 0742 WCET 48 OH Cincinnati 320/515 2219 WDKA 49 KY Paducah "WB 49" (K49FC nulled) 155/249 2241 WKMR 38 KY Morehead (KET-1) 380/612 2242 WKLE 46 KY Lexington (KET-1) (through WRBU) 330/531 2246 WUPX 67 KY Morehead 380/612 2247 WLFG 68 VA Grundy (WKMJ nulled) 460/740 2250 K45CA 45 MO Cape Girardeau (WTCT-27) 115/184 2256 WBKI-CA 28 KY Louisville 250/402 2300 WLEX 18 KY Lexington (K18BT nulled) 330/531 2301 WKYT 27 KY Lexington 330/531 2302 WHAS 11 KY Louisville (KPLR nulled) 250/402 2324 WAVE 3 KY Louisville (through WSIL) 250/402 2335 WIPX 63 IN Bloomington 210/338

August 26, 2003 (trop)

0029 W29CS 29 IN Shelburn (3ABN) 160/258 0114 WTWO 2 IN Terre Haute (KTVI nulled) 170/274 0211 WIPB 49 IN Muncie 255/410 0301 WPXK 54 TN Jellico (ID w/WPXK-DT 23) 375/604 0308 WBXX 20 TN Crossville 355/571 0405 WNPX 28 TN Cookeville 325/523 0406 WBNA 21 KY Louisville 250/402

September 15, 2003 (trop)

0805 Cincinnati, OH 48, 64 320/515 0806 Louisville, KY 32, 41 250/402 <u>September 17, 2003</u> (trop)

0730 Peoria, IL 25, 47, 59 140/225

October 20, 2003 (trop)

0734 Chicago, IL 32, 38 255/410 0725 Urbana, IL 12, 27 155/249 0736 Champaign, IL 3, 15 150/240 0737 WVUT 22 IN Vincennes 135/217 0740 WAZE 19 KY Madisonville 190/306

The trop opening of August 19 was mostly an Indiana and Kentucky opening; WXYZ 7 was noted carrying a commercial for a car dealer's postblackout sale. Detroit was hit hard by the blackout in the northeastern United States a week earlier. Did note a call letter change for WISE 33 (last logged as WKJG). August 20 brought in WOTV 41 as the only Michigan station that morning; it was a Chicago-Louisville opening. The opening on August 21 was an all-Missouri opening.

The VHF and UHF bands were wide open between August 24 and 26. Chicago was noted on 44, along with several Indiana and Ohio stations before 2300 on the 24th. After 2300, the action moved into Kentucky; noting WKPI 22 for another KET-1 station in the logbook. After midnight on the 25th, it was mostly Indiana, Kentucky and Ohio in; the only station noted from west of Missouri was KMCI 38. Springfield was the only other MO market in besides St. Louis and Cape Girardeau. It's not common to note two stations in at once on UHF Channel 68 (unless you live in Nashville or Lexington), but it happened in St. Louis! WKMJ was in with KET-2 programming (it's KET-2's only analog affiliate, as far as I know); separate program from KET-1 on WKPC 15. The other station in was my first trop catch from Virginia; WLFG Grundy with Christian programming. Also pulled in WUPX 67, albeit with a weaker signal than WKMR 38. Finally pulled in long sought-after WAVE 3 with Jay Leno through WSIL for station #450 from this QTH. WHAS 11 was also noted with Nightline through KPLR. Toward the end of the opening in the wee hours of August 26, I noted WTWO 2 tearing up KTVI. Some trops were also noted on September 15 with Cincinnati and Louisville in, and two mornings later with Peoria in on 47 (through WRBU-DT) and 59 (noted with a fair signal). Minor trop also made it in on October 20, with Chicago (with the exception of WSNS 44) and Champaign/Urbana making it in, along with WAZE 19 and WVUT 22.

As of September 1, 2003, 450 stations have been logged at this QTH.

73, Eric (NOUIH)

Kevin Redding, Mesa Arizona The url for the new Channel 19 in Mesa, AZ is: http://www.bohemiaafterdark.com. **Jeff Kruszka**, 5024 S. Braxton Ave., Baton Rouge, LA 70817

September 2003 CT						
5	tr	1817	KLRT	16	AR	
			KTHV	11	AR	
9	tr	0659	KALB-DT	35	LA	
			LA station	#100	95	
15	GW	2056	WGNO-DT	15	LA	
20	tr	1014	KTBS-DTt	28	LAsyr	nc lock toNW
29	tr	2254	<u>WUFX</u>	35	MS	"Fox 35,"
		per tip	o from Chris	Carte	ər	120

9 GW	1737	<u>WGMB-DT</u> 45 LA				
16 GW	2129	WNOL-DT 40 LA				
22 tr	0644	KEYE 42 TX				
		<u>KATC-DT</u> 28 LA				
	0650	<u>KAZH-DT</u> 41 TX				
	0704	KXLN-DTt 46 TXsync lock to W.				
23 tr	0654	WAWD 58 FL				
	2217	3X0+5AB 7 TA				
	2311	305 d sync lock to E. on ch. 24 & 29				
24 tr	0700	WFSU 11 FL				
25 Es	2125	unids 3-5				
	75					
See Matt Sittel's website for PSIP information on						
the DTV's. That's a great database he's						

establishing; I hope more of us will contribute.

October 2003

TV NEWS CONTINUES FROM PAGE 11

submit additional reports on their progress.

Kevin says the KPHE-LP (ch. 19, Phoenix) ID also specifies "DT 43". Presumably this means



K43GV is operating as a DTV station, simulcasting analog KPHE? This would make it the second regularly-licensed digital LPTV I'm aware of. KPHE "Bohemian is carrying Music Videos"; their website says KHLM-LP in Houston is to soon begin

carrying the same network. Maybe there will be a digital LPTV in Houston too? (there's no mention of DT 43 in Phoenix on the website)

Fred has noticed there's a long delay in the audio between the TBN in Minneapolis

(K58BS) and the one in Rochester. (K56HW) It's "like a whole word". Apparently some TBNs are fed via a different satellite feed than others?

Fred also provided programming the information that appears for the above Alexandria, MN translators. He notes that he's listed K62AU as the Hallmark Channel before, while I was still listing it as Odyssey, and wonders if they might be the same thing? It seems Odyssey changed its name (three years ago!) and I managed to miss the change. K62AU is the only over-the-air station carrying this network, so I'm not too embarrassed over it<grin>!

Tropo's been rather flat around here. My best success in November was on a car radio in lowa when I caught three Des Moines FM stations off the air due to high winds! Here's hoping things are better where you are.

VACATION OR DXPEDITION CONTINUES FROM PAGE 18

to visit the Marconi site as soon as the car returns. Car returns. Wife wants to shop in Provincetown. I postpone the Marconi until the morning. Shopping is uneventful. Evening is spent sitting out on the veranda and utilizing the heated pool.

Monday – Sept 15th – I arrive at the Marconi site where the trans-Atlantic transmissions took place. Setting up, I log a new Cape Cod Station WDVT 93.5 in Harwichport and then I log the only DX of the trip...WMSJ 89.3, Freeport, ME, shades of Marconi! Nothing else of consequence heard.

After a bicycle excursion through the Cape Cod National Seashore Park, we decide to head home. At 2:30pm we head down Route 6, over the Sagamore Bridge and up 495 towards home. I listen a bit to WBOT 97.7 in Brockton before tuning to the oldies station, 101.5, WWBB in Providence. Wife re-re-claims the radio as we exit 495. She tunes to 96.1 WSRS in Worcester, MA which accompanies us through Bellingham, Mendon, Uxbridge and back into Douglas.

The house is still standing and the kids are hungry. Vacation (DXpedition?) is over.





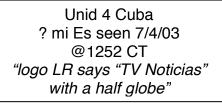
Jeff Kruszka, Editor 5024 S. Braxton Ave. Baton Rouge, LA 70817 jkruszka@bellsouth.net

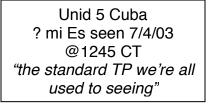
December 2003

It's time to see some stuff yours truly picked up this summer, as well as some "alternate shots" from the Super tropo event back in May:











KCTV-5 Kansas City, MO 625 mi Es seen 7/9/03 @2235 CT



KDBC-4 El Paso, TX 910 mi Es seen 6/13/03 @1844 CT



XHGV-4 Las Lajas, VE 850 mi Es seen 7/2/03 @1753 CT *"RTV (Radiotelevisión de Veracruz) logo lower right"*





WCSC-5 Charleston, SC 680 mi Es seen 6/24/03 @1658 CT

KHWB-DT-38 Houston, TX 255 mi Tr seen 8/5/03 @2204 CT





WCBI-DT-35 Columbus, MS 425 mi Tr seen 8/14/03 @0700 CT "Notice the '35.2' indicating program 2" WUNC-DT-59 Chapel Hill, NC 795 mi Tr seen 5/11/03 @2126 CT *"program 4, UNC-KD (kids channel)"*



WRJM-67 Troy, AL 320 mi Tr seen 5/11/03 @2141 CT



WCBI-DT-35 Columbus, MS seen 5/11/03 @0136 CT *"Program 3"*

VACATION OR DXPEDITION?

Sometimes It's Hard to Tell BILL SMITH, WA1NYV

For the first time in twenty years, our annual mini-September vacation to Provincetown on the top of Cape Cod would be taken without the benefit of children. This would mean that I could possibly do some FM DXing as I used to do in those dimly remembered pre-married times. My wife assured me that this was to be a "restful" vacation – no whale watches, sunset cruises or shopping expeditions. I could even be in charge of the car radio.

(DXPedition?) plans Pre-vacation commenced. The main FM receiver at home is an ancient Hallicrafters SX-62A which is not exactly portable, weighing about 40 pounds. However, my parents had a Radio Shack Patrolman SW60, which although not exactly "state-of-the-art", was battery powerable, had provisions for headphones and also tuned various other frequencies. I also borrowed a pair of binoculars, avoiding the adage "neither a borrower or lender be." An order was placed for the 19th edition of the FM Atlas. It arrived promptly. I advised my wife that a 2:30pm departure of Friday, Sept 12, would allow us to avoid the infamous Cape Cod traffic.

Thursday, Sept 11, I am packed and ready. My wife assures me everything will be a "go" at 2:30 the following day.

Friday, Sept 12, 2:30pm. My wife has yet to begin packing. Several testy moments follow. Departure reset for 4:30. We depart Douglas, MA at 4pm. Wife tells me "We are leaving one half hour early." It is a beautiful late summer day. I turn on the car radio to sounds of WBRU 95.5, remnants of the kids...heavy metal from Providence, RI (20 miles south). I retune from bottom up, for bandscan, and get WGAO 88.3 Franklin, MA. We head east on Route 16 through Uxbridge and Mendon, then to Route 140 into Bellingham and then Franklin.

At Franklin, we take I-495 south, a straight 40 mile shot to the Cape Cod Canal. At this point, wife reclaims the radio and I miss trying for several low power stations en route. She tunes WPRO 92.3 in Providence; WPLM 99.1 Plymouth, MA and finally settles on WCTK 98.1 New Bedford, MA which is twenty miles down the road and has the benefit of being both country and western.

Five pm - traffic jam – I- 495 drops a line just past route 24, an infamous MA bottleneck. We crawl along. Wife announces she is going to take a nap. I reclaim the radio and get "the Wave" 101.1, WTWV in Mashpee on the other side of the canal. I find out it's just a 20 minute slowdown and that the Bourne and Sagamore rotaries are "slightly" clogged.

Finally, I-495 adds two lanes and I zip into Bourne. I drive parallel to the Cape Cod Canal before hitting a 10 minute snag at the Sagamore rotary. A rotary is a traffic device that occurs when engineers can think of nothing else to do. It is a phenomenon which occurs often in Massachusetts.

I cross the canal via the Sagamore Bridge. Wife still sleeping. I tune to WPXC "Pixie 103" (102.9) in Hyannis and then to WQRC 99.9 in Barnstable. Route 6 turns into 2 lanes for 13 miles and then into a rotary. I get Chatham at 107.5. Wife awakens and announces she is near starvation. We sup at Arnold's Clam Bar, "best clams on Cape Cod."

After a brief stop at the Wellfleet Country Store, we arrive at the Tides Motel in Provincetown. Our rooms are about 100 feet from Cape Cod Bay with a view of Provincetown Harbor and the Pilgrim Monument. Radio-wise, there is a large dune to the south, but it's a clear shot in all other directions with nothing between me and Europe to the northeast. WOMR 92.1 Provincetown is overwhelming on several locations on the dial. Only thing unusual is the presence of two Coast Guard cutters anchored offshore to get out of the way of Hurricane Isabel.

Saturday morning – Sept. 13th. Today is beautiful. No sign of a hurricane although one of the cutters has left. We journey a few miles to the Cape Race to check the surf on the ocean side. Nothing unusual and Cape Race Lighthouse gleams in the sunlight.

We decide to go into Provincetown for lunch at the Lobster Pot. After lunch, wife returns to the motel. I grab the radio and walk out on the breakwater and past Wood End Lighthouse built in 1822. Nothing between me and Europe. All the Boston stations are loud. I log WXTK 95.1 West Yarmouth, WCIB 101.9 Falmouth "Cool Classics", WKPE 104.7 Orleans, WOCN 102.9 S. Yarmouth, WCOD 106.1 Hyannis – all of these on Cape Cod. Best logging is WRZE "the Rose", 96.3 on Nantucket Island.

I hike back and take wife to supper at Montagnos, and Italian eatery with good Veal Parmigan. Evening is spent watching the surf and engaging in activities totally unrelated to DXing.

Sunday – Sept 14th – Morning is spent sunbathing and wading at the motel. Wife leaves to have lunch and visit relatives. I watch the Patriots game and make decision

(Continued on page 15)





Keith McGinnis 387 Shirley Street, Winthrop, MA 02152 longwave@attbi.com 617-846-5760

For Dxers in the following states: CT IA ID IL IN MA ME MI MN MT ND NE NH NJ NY OH OR PA RI SD VT WA WI WY and all of Canada. Please submit by the 10th of each month. If possible please submit in the formats shown Below.

EDITORS NOTE: PLEASE NOTE THAT ANY TYPEWRITTEN OR HANDWRITTEN REPORTS MIGHT BE DELAYED TILL A LATER ISSUE AS TIME PERMITS. ALSO PLEASE KEEP REPORTS AS RECENT AS POSSIBLE (THE LAST 3 MONTHS SHOULD WORK FINE). THANK YOU.

Frank W. Merrill Box 669 Macomb IL 61455 Equipment: McIntosh MR-78 and Tandberg 3001-A

Antennas: For all 2003 E skip a CM Probe 9 at 8 feet and for all 2003 Tropo one or two CM Probe 9's at 45 feet (when using both antennas a Bolin Phase Box was also used). Mileage is last number.

<u>May 13 Es</u>

1447	noted MUF to at least 102.9 with Monterrey NL				1161
<u>May 14</u>					
1142	Z???	100.3			"Drive around the streets of Nassau
<u>May 25 E</u>	<u>Es</u>				
1513 1524 1531 1537 1541 1544	WMGM WGCO WACL WXVA WJXN WFXH	103.7 98.3 98.5 98.3 105.9 106.1	Atlantic City Midway Elkton Charlestown Lewes Hilton Head	NJ GA VA WV DE SC	Steel Pier and Woodbine Ads 864 761 Harrisonburg Ad 657 local promo "Extra Country 98-3" 684 "97.5 and 105.9 Cat Country" 835 793
1547	WRCQ	103.5	Dunn	NC	Steve Jones Chevy ad plus a promo for summer school at UNC Pembroke (with CCI from WGMS) 747
1549 1558 1602 1611 1616	WZXS WQMG WWWV WRDU WNCT	103.9 97.1 97.5 106.1 107.9	Topsail Beach Greensboro Charlottesviile Wilson Greenville	NC NC VA NC NC	826 664 Legal ID 673 673 796
1620	WNC1 WCCA	107.9	Shallotte	NC	"some folks like to call us BubbaClassic Country 106.3 WCCA" 811
1621 1625 1630 1632 1633	WSFL <u>WRSF</u> <u>WBRW</u> WSVY Unid	106.5 105.7 105.3 105.3 106.3	New Bern Columbia Blacksburg Norfolk	NC NC VA VA	830 "Dixie 105.7" jingle 843 New River Nissan in Christianburg ad 595 822 on top of local w/ relig teaching
1635	<u>WTTX</u>	107.1	Appomattox	VA	State Police PSA into bluegrass got phone confirmation 671
1651 1654 1658 1700 1701 1702 1702	WAFX WJJZ WARM WBLS <u>WBYN</u> WEBE WPRB	106.9 106.1 103.3 107.5 107.5 107.9 103.3	Suffolk Philadelphia York New York Boyertown Westport Princeton	VA PA PA NY PA CT NJ	Virginia Beach Izuzu 800 "WJJZ 106.1" Jingle 821 736 874 Legal ID (included several cities) 791 906 842
1711 1714	WXKS <u>WMRV</u>	107.9 105.7	Medford Endicott	MA NY	1022 "The Southern Tier's #1 Hit Music x StationStar 105.7" 768

1715	<u>WPZX</u>	105.9	Pocono Pines	PA	Scranton Ad "Rock 107NE PA's all time favorite" 790
1728	<u>Z???</u>	96.1	Freeport	BH	Prgmng in Creole with EE ad for "Internatl Bazaar" 1370
<u>May 27 (</u>	<u>GW</u>				
0851	KCSW-lp	97.1	Canton	MO	"KCSW, Culver-Stockton Radio" 51
<u>May 30 E</u>	<u>Es</u>				
0001 0018 0021 0027 0033 0049 0101 0520	WUSF WRLR WCKT WDRR WBZE WSJJ WWRZ WGBH	89.7 100.1 107.1 98.5 98.9 94.1 98.3 89.7	Tampa Port Charlotte Lehigh Acres San Carlos Park Tallahassee Lakeland Fort Meade Boston	FL FL FL FL FL FL	with local xltr off 983 with another local off the air 1053 "Cat Country 107.1" 1089 Ft Myers Ad 1110 781 991 rosefm.com 1045 1024
0523 0525	WHJY WPLM	94.1 99.1	Providence Plymouth	RI MA	1006 1044
0527 0531	CIOO <u>WWFX</u>	100.1 100.1	Halifax Southbridge	NS MA	"C100" plus Halifax mentions 1408 "Chris Engle", "Fox Morning News", "Worcester's Rock Station"also got phone confirmation 974
0600 0608 0632	<u>WHOU</u> <u>CBAL</u> <u>CBAL1</u>	100.1 98.3 101.9	Houlton Mocton Neguac	ME NB NB	"100.1 Houlton-Woodstock" as CIOO faded CBC Stereo FF Atlantic feed 1359 Same as 98.3 1359
0636	CKRO	97.1	Pokemouche	NB	FFmentions of Caraquet 1375
<u>May 30 </u>	<u>Fr</u>				
0600 0701	WGLC <u>WKNB</u>	100.1 102.9	Mendota Earlville	IL IL	Legal ID Legal ID (multi cities included) 120
<u>June 2 T</u>	<u>r</u>				
1300	<u>WRLJ</u>	88.3	Whitehall	IL	No legal ID but did give WLUJ (88.1) in the x TOH ID 85
<u>June 4 E</u>	<u>s</u>				
0955	noted MUF	to 93.1 to	Mexico		
<u>June 6 E</u>	<u>s</u>				
1952	XHRYS XHAAA 20.1.1.1.1 Unid	95.1	Reynosa Reynosa buth Florida to the top of t		weak Latino/Carib music no talkpirate?
1955 2010	WKZM(t) <u>WTLQ</u>	104.3 97.7	Sarasota Punta Rassa	FL FL	religion (tentative) "la Latina Tropical" 1088
<u>June 6 T</u>	<u>r</u>				
1058 1101	WRLJ KTTK	88.3 90.7	Whitehall Lebanon	IL MO	Finally a full legal ID including xltrs "All God's music is on Powre 90.7" 219
<u>June 9 E</u>		••••	Lobarion	NIC	All God S music is off Fowle 90.7 219
	<u>s</u>	•••		WIC	
1906 1909 1911 1919 1927 1930	<u>KUAZ</u> Unid KLPX Unid XHPX <u>XHECS</u>	89.1 97.7 96.1 96.5 98.3 97.3	Tucson Tucson Cd Juarez Neuvo Sacrmnto	AZ AZ CI CI	Tuscon wx 1265 bank ad, country music ad for Aerosmith tixklpx.com 1265 ssbriefly "Exa FM" 1197 Legal IDslogan 1240
1906 1909 1911 1919 1927	<u>KUAZ</u> Unid <u>KLPX</u> Unid XHPX	89.1 97.7 96.1 96.5 98.3	Tucson Tucson Cd Juarez	AZ AZ CI	Tuscon wx 1265 bank ad, country music ad for Aerosmith tixklpx.com 1265 ssbriefly "Exa FM" 1197
1906 1909 1911 1919 1927 1930 2001 2003 2032 2059 2111	KUAZ Unid KLPX Unid XHPX XHECS XHCTC KFMA XHSAP XET XHPE Unid	89.1 97.7 96.1 96.5 98.3 97.3 99.9 101.3 98.5 94.1 97.1	Tucson Tucson Cd Juarez Neuvo Sacrmnto Cd Cuauhtemoc Green Valley Agua Prieta Monterrey	AZ AZ CI CI CI AZ SO NL	Tuscon wx 1265 bank ad, country music ad for Aerosmith tixklpx.com 1265 ssbriefly "Exa FM" 1197 Legal IDslogan 1240 Legal ID "101.3 KFMA" 1291 ad with local mentions 1230 1161 1270
1906 1909 1911 1919 1927 1930 2001 2003 2032 2059 2111 2148	KUAZ Unid KLPX Unid XHPX XHECS XHCTC KFMA XHSAP XET XHPE Unid	89.1 97.7 96.1 96.5 98.3 97.3 99.9 101.3 98.5 94.1 97.1	Tucson Tucson Cd Juarez Neuvo Sacrmnto Cd Cuauhtemoc Green Valley Agua Prieta Monterrey	AZ AZ CI CI CI AZ SO NL	Tuscon wx 1265 bank ad, country music ad for Aerosmith tixklpx.com 1265 ssbriefly "Exa FM" 1197 Legal IDslogan 1240 Legal ID "101.3 KFMA" 1291 ad with local mentions 1230 1161 1270

June 10 Es

1155 1900	WEAS Unid	93.1 94.7	Savannah	GA	788 FFthis was the MUF in the evening
June 11	<u>Es</u>				
0832 0843 0852	<u>XHSOC</u> XHEC XHCTO	89.7 91.9 93.1	Saltillo Sabinas Gomez Palacio	CU CU DU	partial ID 1199 1056 1280
<u>June 12</u>	<u>Es</u>				
1314 2037 2048	WJIS KQOL KHYZ(t)	88.1 93.1 99.7	Bradenton Las Vegas Mountain Pass	FL NV CA	1009 1359 1395
<u>June 14</u>	<u>Es</u>				
1957	XHAAA	93.1	Reynosa	TA	Sole fm noted 1084
<u>June 16</u>	<u>Tr</u>				
0629	<u>W278AE</u>	103.5	Peoria	IL	with WGLT breakweather 59
<u>June 19</u>	<u>Es</u>				
2009 2015 2029	<u>CJKR</u> KRWG <u>CFRY</u>	97.5 90.7 93.1	Winnipeg Las Cruces Portage la Prarie Family on CFRY"	MB NM MB 736	"Winnipeg's PowerPower 97" 1041 "You've been listening to Focus on the
2038 2100 2102 2108 2112 2124	<u>WDAY</u> KMPR <u>CBWV</u> <u>KCAD</u> <u>CKSB1</u> KZIN	93.7 88.9 97.9 99.1 88.9 96.7	Fargo Minot Brandon Dickinson Regina Shelby	ND ND MB ND SK MT	Y94 TrafficSaturn of Fargo (Prior Tr) 539 Legal ID for station of NDPR 752 Mono CBC news then SW MB weather 791 "Rough Rider Country" "KCAD 99.1" 751 CBC FF in stereo 966 jewelry store adbest selection in North Central Montana "K96" 1183
June 20	<u>Es</u>				
1030 1033 1037 1050 1054 1057	WFCC <u>WAAF</u> <u>WROR</u> WTSA WTRY WOKQ	107.5 107.3 105.7 96.7 98.3 97.5	Chatham Worcester Framingham Brattleboro Rotterdam Dover	MA MA MA VT NY NH	Presumed "WAAF" when I tuned in 986 "105.7 WRO" 1006 949 892 1034
June 21	<u>Tr</u>				
0200 1850 2226	<u>WDLJ</u> <u>KLDE</u> WYMX	97.5 103.5 99.1	Bresse Poplar Bluff Greenwood	IL MO MS	Legal ID with WBBA phased 150 Legal ID 256 484
<u>June 22</u>	<u>Tr</u>				
0004	<u>KSMD</u>	99.1	Pangburn	AR	"Smooth jazz favoritesDiamond 99.1" with KFUO phased 375
<u>June 22</u>	<u>Es</u>				KFOO pilased 375
1417 1429 1438 1500 1502 1507 1512	<u>KAZF</u> KROM KXTN <u>KQQT</u> <u>XHCER</u> XHCHL KGSR	91.9 92.9 107.5 106.3 100.7 99.1 107.1	Hebbronville San Antonio San Antonio Gonzales Cerralvo China Bastrop	TX TX TX TX NL NL TX	talk about relig events in area 1020 "estero Latino 92.9" 879 879 Legal ID for this and KQJZ Multiple station ID 1118 gave XECT calls 1130 Legal ID 806
1515 1517 1519 1520 1526 1537 1543 1549 1601	KBAW KODA KMJQ KPAC Unid KQUR KHOY XHCAO KPUS(t)	93.5 99.1 102.1 88.3 91.7 94.9 88.1 89.1 104.5	Zapata Houston Houston San Antonio Laredo Laredo Reynosa Gregory	TX TX TX TX TX TX TX TX TX	Nueva Laredo Phone number 1050 sunny99.com 784 784 "PAC 88.3" at tune in 879 2 nd SS fighting Monterrey's 91X 1027 1027 local ads 1084 NASCAR with local sponsors but still could
					be another Texan Es just about gone.

<u>June 24 Tr</u>

0244 0247 0251 0258	WKSF WGWG(t) WNCW WGGC	99.9 88.3 88.7 95.1	Asheville Boiling Springs Spindale Bowling Green	NC NC NC KY	ashevillehelpwanted.com "99 Kiss Country" tentativesmooth jazz and then faded out 592 350
June 24	Es				
1116	<u>Cuba</u>	93.3	CUBA		Slogan may be "La Voz de Continental" or may just be a program name
1140	<u>Cuba</u>	98.3	Havana	CU	La Habana. This one is listed! Similar history on 93.3 at 1128 1292
1202	<u>XHCUN</u>	105.9	Cancun	QR	"XHCUN Radio Popularla voz de Caribe x Mexicano" 1355
1203	<u>XHNUC</u>	105.1	Cancun	QR	Cancun ad 1355
1219 1222	<u>XGCAQ</u> <u>XHYI</u>	92.3 93.1	Cancun Cancun	QR QR	ad for Internet Cancun 1355 Mix 9.1 also heard same ad that was heard x on 105.9 and 105.1 1355
1228	<u>XHCCQ</u>	91.5	Cancun	QR	Cancun ad legal ID heard at 1404 1355
1317	<u>XHQOO</u>	90.7	Cancun	QR	talk about Cancun and "Radio Pirata" slogan
1324	XHCBJ	106.7	Cancun	QR	more Cancun ads "106.7" jingle 1355
1332 1335	XHGL XHCAN	97.7 107.5	Merida Cancun	YU QR	1348
1350	Unid	107.5	Cancun	Qn	Very weak SS tentative XHRTO
1435	XHVG	94.5	Merida	YU	Merida mentionspre election coverage 1348
1440	<u>XHRB</u>	89.9	Cozumel	QR	more election infolocal ad 1400
<u>June 25</u>	<u>Tr</u>				
0102	<u>WFCB</u>	93.3	Chillicothe Chillcothe" 415	OH	with WPBG phased "New Mix 93.3 WFCB
0259 0423	WTUE WWWW	104.7 102.9	Dayton Ann Arbor	OH MI	with local WLMD off 343 381
1100	<u>KULH</u>	105.9	Wheeling	MO	"The Wave KULHWheeling, Breckenridge, Rockville" 152
<u>June 25</u>	<u>Es</u>				
0924	XHAAA	93.1	Reynosa	ТА	1084
1003	KRFM	96.5	Show Low	AZ	1147
1006	<u>KWKM</u>	95.7	Saint John	AZ	Power 95.7 kwkm.com 1105
1020 1037	<u>KAUM</u> KZII	107.1 102.5	Colorado City Lubbock	TX TX	kvmckaum.com KAUM jingle 794 1070
June 26	<u>Es</u>				
1130	KDCD	92.9	San Angelo	ΤХ	"947-KDCD for Las Vegas trip" 827
1136	KACT	105.5	Andrews	ТХ	"the heart of the CountryKACT" 868
1145	Unid	96.5			"393-2163 event center concert (suspect
			Sterling City TX)		
1148 1222	KCSW <u>KSEL</u>	96.5 95.3	Rock Springs Portales	WY NM	970 "Here's the K-Sel wx forecast" 820
1222	KRZA	95.3 88.7	Alamosa	CO	Alamosa live music association 842
1232	KWES	93.5	Ruidoso	NM	964
1233	KEND	106.5	Roswell	NM	908
1241	<u>KBKL</u>	107.9	Grand Junction	CO	local ads "Cool 107.9" 954
1243	KZKS	105.3	Rifle	CO	Rifle mentions & ads "Kicks Country 105.3"
1252	KATP	101.9	Amarillo	TX	712
1257 1342	KUPI <u>KWRR</u>	99.1 89.5	Idaho Falls Ethete	ID WY	1118 950
1349	KADQ	94.3	Rexburg	ID	1107
1350	KGTM	98.1	Rexburg	ID	Pocatello, Idaho Falls and Rexburg ads "Good times music KGTM 98.1" 1107
1359	KBYI	100.5	Rexburg	ID	1107
1406	KUER	90.1	Salt Lake City	UT	1113
1408	KKLX	96.1	Worland	WY	918
<u>June 27</u>	Es				
1128	<u>KKMJ</u>	95.5	Austin	ТΧ	809
<u>July 3 E</u>	<u>S</u>				
0859	WGOR	93.9	Martinez	GA	"WGORMartinez-AugustaGood Time Oldies 93.9" 677
0919	WAIA	107.1	Melbourne	FL	1029
0932	WWRZ	98.3	Fort Meade	FL	1045 "The all new Planin 400.0
0935	Unid	102.3			"The all new Blazin 102.3102 Blazin days of summer" Ad for Proctor Accura
0950	WBAM	98.9	Montgomery	AL	Montgomery Adformer TR catch 608

0957 1011 1016	Unid WHTQ <u>WLTS</u>	104.3 96.5 105.3	Orlando Kenner	FL LA	"Jim Lawson show tomorrow at 6" "96.5 WHTQ" 978 Kirschman's NissanNO mention (how far did this move? Is it considered new from
1021	KFTE	96.5	Slidell?) Breaux Bridge	LA	725 "Planet Radio 96.5" 707
<u>July 4 T</u> i	<u>r</u>				
0501	<u>KZPL</u>	97.3	Lee's Summit	MO	"KZPL Lee's SummitThe Planet's Best Music 97.3" 224
0511 0527	<u>KRLI</u> KPOW	103.9 97.7	Malta Bend La Monte	MO MO	KRLI Community Calendar 167 "100,000 watts of Power 97"
<u>July 9 E</u>	<u>s</u>				
2131 2139 2159	<u>WFCT</u> <u>WKXK</u> WMAU	105.5 96.7 88.9	Apalachicola Pine Hill Bude	FL AL MS	Port St Joe ad"Coast weather" 807 Montgomery ad 608 Legal ID 621
<u>July 12 I</u>	<u>=s</u>				
1023	<u>KWNM</u>	105.5	Hurley	NM	SW NM wx "from the KWNM news and x information center" 1105
1030 1031 1044 1058 1110 1123 1136 1140 1150 1157 1216 1222 1230 1239 1738 1906 1916	XHNGS XHEM KFMM KWFM Unid XHNRI XHCPH XHHPR XHHAC XHONG XHCRG XHCRG XHCRA XHCRA XHCRA XHCRA XHCRA XHCRA XHCRA XHCRA XHCCS WSYR KQOL KQMR	96.7 103.5 99.1 97.1 96.9 93.7 96.9 101.7 90.9 102.9 102.9 102.5 102.1 104.5 97.3 94.7 93.1 99.3	Nogales Cd Juarez Thatcher Green Valley Merida Hildalgo del Parral Hildalgo del Parral Chihuahua Ojinaga Cd Camargo Ojinaga Gardendale Chihuahua Nuevo SacramentoCI Gifford Las Vegas Indian Springs	SO CI AZ CI CI CI CI CI CI TX TX 1197 FL NV NV	Information center" 1105 Nogales AZ ad "En la FM Globo" 1298 1070 1182 This 330 watter in well nothing on 96.1 brief strong Mexican (nothing near see 1123) 1348 Parral ads 1275 "Radio Parral" jingle 1275 1199 local mentions 1060 "Super FM" sloganCamargo mentions 1084 Local ad "102.1 FZX" 1060 1199 1059 1359 "Amor 99.3" Mexican Lite Rock format 1378
1923 <u>July 15 ⁻</u>	KXTE <u>Fr</u>	107.5	Pahrump	NV	1404
0729 0740 0754 0820 0906 0925	<u>KJCK</u> KLNE <u>KKTR</u> KJHK KACZ KKQY	97.5 88.7 90.7 96.3 101.9	Junction City Lexington Kirksville Lawrence Riley Hill City	KS NE MO KS KS KS	Junction City ad 342 477 w / W209AL phased 102 w / KHGN phasedcalls 263 w / KRNQ phasedLegal ID 350 First Natl Bank of Brighton 492
<u>July 16</u>	<u>Fr</u>				
1601 1644 1650 1708 1732 1815 1852	<u>KJYL</u> WJMC WXYM KRDS <u>KJCY</u> KIHK WYTE	100.7 96.1 95.5 95.5 106.9 96.7	Eagle Grove Rice Lake Tomah New Prague St. Ansgar Rock Valley Whiting	IA WI MN IA IA WI	w / KKRQ phased "we are Kinship Christian Radio" then Legal ID 227 353 w / KMXG phased on this and above catch 318 local wx including Mason City mention 245 316 284
1900 2026 2100 2200 2228 2250 2300	<u>WMMA</u> KIOW KQQL KGGN KARL <u>KRRW</u>	93.9 107.3 107.1 107.9 101.5 105.1 101.5	Nekosa Forest City Coon Rapids Anoka Ortonville Tracy St James	WI IA MN MN MN MN	w / KIAI phasedLegal ID270w / KGRS phased248Legal ID350over KFMW with no phasing355446364w / KCCQ phased364w/ KKSI phased "Country 101.5 is KRRW StJames 11:00"317
2356	<u>WDRK</u>	99.1	Cornell	WI	w / KAUS phased "WDRK Cronell-Eau Claire" 325
July 19	<u>Fr</u>				
0116 0115	<u>KRPR</u> KPSD(t)	89.9 97.1	Rochester Faith	MN SD	"a service of Rochester Public Radio" 264 never in at ID time 658

0126 0206 0300 0638	<u>Koly</u> <u>Kzng</u> Kini Kgim	99.5 99.1 96.1 103.7	Mobridge Huron Crookston Redfield	SD SD NE SD	w / KKMA phasedlocal ads "Star 99 wx" "we-fest Tickets" "Kissin Country Forecast" Religion 586 very strong 503
0644 0713	KEXL KNBZ	106.7 97.7	Norfolk Redfield	NE SD	367 w / WMOI phased "the station for today's
0716 0844	<u>kmlo</u> Wibw	100.7 94.5	Lowry Topeka	SD KS	best hits Z97KNBZ FM" 503 w / KKRZ phased Slogan 573 w / KRXL phasedlocal adsslogan
1301 1311	KQLS <u>KHOK</u>	100.3 100.7	Colby Hoisington	KS KS	Legal IDthey are Q100 no LS Radio 555 w / KMZU phased "Eagle Country 101 and local weather and ads 453
1334 1335 1339	KRGY <u>KDGS</u> KBGL	97.3 93.9 106.9	Aurora Andover Larned	NE KS KS	385 w / WCEZ phasedPower 93.9 395 Alltel (Great Bend, Hayes) 477
1400	<u>KPRD</u>	88.9	Hays	KS	w / KRNW phased"thank you for your x support of KPRD"473
1433	KINZ	95.3	Humboldt	KS	w / KOKX phased "KINZ" 318
1503 1600	KIWR KRNW	89.7 88.9	Council Bluffs Chillicothe	IA MO	through local 278 159
2054	KQNS	95.5	Lindsbourg	KS	Salina and other local ads TOH ID 395
2120	KZBZ	104.9	Salina	KS	Salina ads "The Buzz 104.9" 386
2300	KCVW	94.3	Kingman	KS	w / WRMS phasedLegal ID Witchita wx 444
2327	<u>KQMA</u>	92.5	Phillipsburg	KS	w / WKXQ phased "92.5 KKAN-KQMA you're listening to keeping the 70s alive" 460
2359 <u>July 19 E</u>	<u>KAKA</u> Es	88.5	Salina	KS	w / WGCA phasedLegal IDweak 386
<u>••••</u>					
1347 1347	WXTK WFCC	95.1 107.5	West Yarmouth Chatham	MA MA	1067 1082
<u>July 20 T</u>	<u>r</u>				
0111	<u>KANR</u>	92.7	Belle Plaine	KS	"this is Jesse James and you're listening to the Deadhead Rockout" confirmed by
			phone	413	
<u>July 25 E</u>	<u>Es</u>				
1734 1735	CBKS <u>KZZY</u>	105.5 103.5	Saskatoon Devils Lake	SK ND	classicalpresumed 1110 "keep it right here for the beston Double Z Country 662
1742	KYYX	97.1	Minot	ND	"on 97 Kicks FM" 752
1748	KLCE	97.3	Blackfoot	ID	1132
1753	KGTM	98.1	Rexburg	ID	1107 White is ODO Dedie 0 is Ocelesteen et 00 0 is
1800 1912	<u>CHSK</u> CHHK	95.7 93.3	Swift Current Taber	SK AB	"this is CBC Radio 2 in Saskatoon at 96.9 in Regina, 105.5 in Saskatoon" 1075 "Classic Rock 93.3 The Hawk" 1250
2016	CKUA3	97.3	Medicine Hat	AB	1177
	CBRM	98.3	Medicine Hat	AB	presumed
2037	CJCQ	97.9	North Battleford	SK	
2100 2106	<u>KLMP</u> KLGT	97.9 92.9	Rapid City Buffalo	SD WY	Black Hills, Rapid City mentions "KLMP The Light" into Focus on the Family 690 861
2116	KZZS	98.3	Story	ŴŶ	"98.3 The Peak" confirmed by phone 878
2117	WRTO	98.3	Goulds	FL	1189
2131	KMMS	95.1	Bozeman	MT	1090
2149	Unid	95.5			Colorado Rockies baseball
<u>July 28 E</u>	<u>15</u>				
0950	Unid	95.7			MUF at the timefaded fast
1000	XHRYS	90.1	Reynosa	ТА	Legal ID 1084
1103	XHPAG	105.3	Monterrey	NL	Legal ID 1161
August 1	Es				
1132	<u>XHITE</u>	94.9	Monterrey	NL	Caribbean music prgrmmatches website other Monterrey's to 103.7 1161
1150 1150	KZSP KKPS	95.3 99.5	South Padre Isld Brownsville	TX TX	1067 1080
August 5	<u>Es</u>				
1941	XHAAA	93.1	Reynosa	TA	1084
1945	KTEX	100.3	Brownsville	ТΧ	1080

August 20 Tr

0208 0251 0300 0353 0440	CJQM WBDK <u>WVXA</u> <u>WHAK</u> WCCW	104.3 96.7 96.7 99.9 107.5	Sault Ste Marie Algoma Rogers City Rogers City Traverse City	ON WI MI MI MI	"Soo Weather" 526 "50 years of favorites WBDK" 330 Legal ID 488 w / WIXO phased multi station Legal ID 488 w / WGCI phased local mentions & ads 394
August 2	<u>1 Tr</u>				
1930 2056 2200 2205 2251	KXNP KAMI <u>KBBN</u> KNCY	103.5 104.5 98.3 103.1	North Platte Cozad Broken Bow Nebraska City	NE NE NE NE	Lexington NE 88.7 and 93.1 530 Legal ID 489 w / KRKQ phased local weather Legal ID 473 "you won't find a better radio station KNCY"
August 2	<u>2 Tr</u>				
0034 0043 0113 0312 0353 2059 2130 2144 <u>August 2</u>	KMCX KJJC <u>KNDY</u> WDAF <u>KKYY</u> KJIA KOKS <u>KXOQ</u>	106.5 107.1 95.5 106.5 101.3 88.9 89.5 104.3	Ogallala Osceola Marysville Liberty Whiting Spirit Lake Poplar Bluff Kennett	NE IA KS MO IA IA MO MO	"KMCX" inserted in C&W format prev Es New format w / WGLO phased KNDY between songs New Format Y-101.3 local mentions 345 3 Station Legal ID 307 Legal ID (antenna toward Ft Dodge) 256 Promo for Cardinal BB on 97.5 then promo for "104.3 The Quake" 293
0059 0101 0200 0315 1633 1651 2104 2158	KRBI KIOW <u>KQPR</u> WJMC WTGR WDFM WIOK <u>WYSO</u>	105.5 107.3 96.1 97.5 98.1 107.5 91.3	St Peter Forest City Albert Lea Rice Lake Union City Defiance Falmouth Yellow Springs	MN IA MN WI OH KY OH	w / KILJ phased Legal ID 313 w / KGRS phased Legal ID 248 w / KMXG phased Legal ID 261 w / KMXG phased w / WHMS Strong! 310 on top without any phasing 334 Legal ID 359 w/ WILM phased Legal IDwyso.org 361
August 2	<u>86 Tr</u>				
0003 0049 0118 0450 0505 0508 0533 0600	WGFX <u>WRQQ</u> WBDC <u>WGUC</u> WDGG WGGC <u>WRYV</u> <u>WXCH</u>	104.5 97.1 100.9 90.9 93.7 95.1 101.5 103.1	Gallatin Goodlettsville Huntingburg Cincinnati Ashland Glasgow Gallipolis Versailles	TN TN OH KY OH IN	w / WFMB phased 361 w / KFTK phased "Nashville's New Star 97" w / WZUS phased 248 w / WILL 2 Program promos and Legal ID last heard as WRVC in the 80s 450 w / WDZQ phased local mentions "101.5 The River" 464 Legal ID for this and WSCH 303

Bob Seybold 1865 W. Main Rd Silver Creek, NY 14136

June 10 Es	between 1000-1230

WFIT89.5WMCU89.7WLPT88.3WMGB95.1WUWF88.1KXKZ107.5WAVV101.1	Orlando Miami Jessup Montezuma Pensacola Ruston Marco Island	FL GA GA FL LA FL
--	--	----------------------------------

<u>June 20 Es</u>

KRNA	94.1	Iowa City	IA
CHIQ	94.3	Winnipeg	MB

July 19 Es

25 stations from GA, FL, MS and AL but many were difficult to $\ensuremath{\mathsf{ID}}$

WBAM	98.9	Montgomery	AL
WACR	103.9	Columbus	MS
WLZA	96.1	Europa	MS
WYOY	101.7	Gluckstadt	MS

Canadians to the Northwest

July 30 Es

WLRH	89.3	Huntsville	AL
WUAL	91.5	Tuscaloosa	AL
WNLE	91.7	Fernandina	FL
WSJT	94.1	Lakeland	FL

<u>August 21 Tr</u>

To the NW...Ottawa, Montreal, Plattsburg and Watertown

August 24 Tr

To the WNW...Chicago, South Bend, Milwaukee, Grand Rapids and Indianapolis

September 7 Tr

To the WSW....TN, KY and southern OH

November 4 – 6 Tr

Great Tr opening starting in MN to WI and MIending on east coast.

KESD	88.3	Brookings	SD
WYZY	106.3	Saranac Lake	NY
WZMX	93.7	Hartford	СТ
WVPS	107.9	Burlington	VT
WPNE	89.3	Green Bay	WI

Steve Solomon Yarmouthport, MA mail@stevemcvie.com

Equipment: Yamaha T-85 & Kenwood KR-6400 modified, APS-13 at 28

<u>July 19 Es</u>

1215 1220 1225 1250 1255 1302 1303 1320 1345 1345 1350 1355 1356 1409 1418 1420 1440 1457 1200-14	WKSJ WZYP WQLD WXRR WSLY WMAX WBPT WQLT KLAL WMGI KMZU KLAZ KKRQ KBCN KKDY KTXR KGGO KNIM 40 rolled un KFIN WCVQ WFCA KEZK KIXQ KSTZ	94.9 104.3 104.3 104.5 104.9 105.3 106.9 107.3 107.7 100.7 100.7 100.7 100.7 104.3 102.5 101.3 94.9 97.1 attended: 107.9 107.9 107.9 107.9 102.5 102.5 102.5 102.5	AL AL AL AL GA AL AL AL AL AL AL AL AL AL AL AL AL AL	 A Q107-Paul Harvey A Q107-Paul Harvey A 1280 Mix-FM A Fox A 1310 A 1310 A K-Fine A K-Fine A Kix 102.5 Star 102.5
	WEZB WOKK	97.1 97.1	LA	
<u>July 20 E</u>	<u>Es</u>			
945 949	WTYX WKOR	94.7 94.9	MS MS	
<u>July 21</u>	<u>Fr</u>			
0635 1900	WGNY CBAF	103.1 102.3	NY NE	

1910	WKSQ	94.5	ME	over lo	cal
July 21 E	s				
2100 2105 2106 2109 2112 2114 2117 2130 2132 2138 2140 2141 2200 2200 2210 2213 2213 2220	KUND unid CHMT CHIQ unid unid unid unid CFNO unid unid KYYX KYCK CKLF KSRQ CJSD unid KZZY	89.3 92.7 93.1 94.3 97.1 98.3 98.7 89.9 93.1 89.3 100.9 97.1 97.1 97.1 94.7 90.1 94.3 88.3 103.5	ND ON MB ON MD MN MN ON ND	1379 classic 715 1407 FF CLASS mono t mono t FF mono-1 1576 Kick 1530 1350 1350 1150 talk-mo 1464	SICAL alk alk talk ads-local #s Star matched internet
July 23 E	s				
1043 1044 1050 1100 1101 1102 1105 1106 1109 1112 1114 1124 1124 1125 1127 1129 1130 1140 1204 1227 1237	KKLV WHRK WSIE WNKJ WMKR unid KKAC unid WYFX WDEK WKIO KZLE WLIE WLIE KDAB KICK unid KDEZ WAAG WXRT KIAI WOLX	94.7 97.1 88.7 89.3 94.3 94.9 104.3 104.9 106.7 92.5 92.5 93.1 94.3 94.7 94.9 97.9 100.5 100.5 100.5 94.9 93.1 93.9 94.9	AR TN IL KY IL MO IL IL IL AR IL KAR MO AR IL IL AW	K-Love Fox Cou "RDS ""F SS Oldies 9 Max-FM //94.7 95 The N Kick-FM WYNT Z100 Rc	=ox""" 2-5 Max
August 2	Es				
1000 <u>August 2</u>	WDJR <u>0 Tr</u>	96.9	AL		
2330	CFCA	105.3	ON	530	
August 2	<u>1 Tr</u>				
0721 0722 0808 0820 0830 0832 0836 0846 1903 1912 1913 1937 1937 1937 1954 2008 2025 2037 2040 2042 2048	CFMX CJMX WOMC WWFY WMUZ CIMX WKRK CICX CKBY CIDC CFMX WCVR CIME2 CJMJ CJEZ CJAY CKQB WYRK CICX CHUM	103.1 105.3 104.3 100.9 103.5 88.7 97.1 105.9 105.3 103.5 103.1 102.1 101.3 100.3 97.3 93.1 106.9 106.5 105.9 104.5	ON ON MI VT MI ON ON ON VT PQ ON ON ON ON ON ON	470 630 660 250 660 650 660 500 360 480 410 200 480 360 480 510 360 480 510 360 480	EZ Rock 89X Stern Now & then Y105 Z103.5 very strong! Champ FF A/C Magic 100 Delilah-over local Chay The Bear Lite FM over local!!!!!!!

2105 2114 2117 2126 2131 2135 2146 2151 2200 <u>Septemb</u>	CFNY CKKL CHEY CIMF CHVR CHLX WBFO WNSA WVPR	102.1 93.9 94.7 94.9 96.7 97.1 88.7 107.7 89.5	ON PQ ON ON PQ NY NY VT	480 360 350 450 450 450 430 150	The Edge Bob FF FF Star Country FF
0930 0950 0954 1047 1048	CJLM WDME CITE1 CIOK CBAF5	103.5 103.1 102.7 100.5 92.3	PQ ME PQ NB NS	350 FF K100 FF	FF
<u>Septemt</u> 2207	<u>per 18 Tr</u> WVAY	100.7	VT	The Fo	ox'

Bob Smolarek - 31 Mark Drive - High Bridge NJ 08829 McIntosh MR 78 Channel Master Stereo Probe 9 Conrad RDS manager

<u>June 20 E</u>	<u>-s</u>					
2040 2042	WHSA WSCD	89.9 92.9	Brule Duluth	WI MN	classical classical	
<u>Jul y 3 Es</u>	<u>i</u>					
2018 2020 2025 2032	KTFW KVRE KDOK KLRK	92.1 92.9 92.1 92.9	Glen Rose Hot Springs Village AR Tyler Marlin	TX adult	standards TX	gue BB game RDS log as LITEROCK
<u>July 7 Es</u>						
2000 2008 2037 2039 2056	kuhf Khst Klrk Kkbq Kqid	88.7 92.1 92.9 92.9 93.1	Houston Lamar Marlin Rockdale Alexandria	TX MO TX TX LA		as LITEROCK d Leah show
July 9 Es						
2131 2152 2154 2156 2200 2207 2211	Kans Knin Klty Kmgz Koli Knid Kfxi	92.9 92.9 94.9 95.3 94.9 99.7 92.1	Osage City Wichita Falls Arlington Lawton Electra Alva Marlow	KS TX TX OK TX OK OK	CHR	as KS RADIO prary Christian music
<u>July 19 E</u>	<u>S</u>					
1128 1129 1132 1133 1139 1141 1143 1146 1147 1148 1150 1151 1151	WWUF WYZK WSKY WHHZ	92.1 98.1 92.9 92.9 88.3 94.3 95.3 97.9 100.1 97.7 96.7 97.3 100.5	Macclenny Live Oak Charlotte Harbor Ocala Jessup Lake City Homosassa Sprg Clearwater Statesboro Waycross Valdosta Micanopy Newberry	FL FL FL FL FL FL FL GA FL FL	Mix 94.3 rock Big Wolf news/talk The Buzz	
1155 1156 1200 1200 1202	WIFO WXMK WOCY	104.7 105.5 105.9 106.5 106.7	Tampa Jessup Dock Junction Carrabelle Douglas	FL GA GA FL GA	oldies Big Dog 0 Magic 109 Oyster Co Dixie Cou	5.9 Duntry

1208	WBGA	107.7	Darien	GA	The Beach
1211 1213	WTUF WLOW	106.3 107.9	Boston Hilton Head Island SC	GA	standards
1213	WVKX	107.9	Irwinton	GA	standards
1224	WWLD	102.3	Cairo	GA	Blazin' 102.3
1228	WFSY	98.5	Panama City	FL	RDS log as Sunny
1230	WFXF	97.3	Bainbridge	GA	RDS log as Real Rock
1230 1234		96.9 93.7	Enterprise	AL AL	RDS log as CNTRY969 last heard in 1986 on 93.5!
1234	WRJM WIOL	93.7 92.7	Geneva Eufaula	AL	The River
1238	WKSM	99.5	Fort Walton Beach FL	rock	
1240	WOOF	99.7	Dothan	AL	
1245	WAVH	106.5	Daphne	AL	oldies
1248	WHTA	107.9	Hampton	GA	urban
1253 1255	WKGQ KBZE	107.3 105.9	Columbus Berwick	GA LA	urban
1259	WRAX	105.5	Birmingham	AL	The X
1300	WLMG	101.9	New Orleans	LA	Magic
1302	WJDQ	101.3	Meridian	MS	Q 101
1306	WBEI	101.7	Reform	AL	The New B 101.7
1311	KNEK	104.7	Washington	LA	adult R&B
1312 1318	WSTZ WFCA	106.7 107.9	Vicksburg Ackerman	MS MS	classic rock
1330	WTCD	96.9	Indianola	MS	talk
1335	WOXD	95.5	Oxford	MS	
1338	KPCH	97.7	Dubach	LA	RDS log as KPCH-FM
1340	WJMI	99.7	Jackson	MS	Jams
1341	WBLE	100.5	Batesville	MS	KO 400 0
1342 1346	KQEW KCXY	102.3 95.3	Fordyce East Camden	AR AR	KQ 102.3 RDS log as KCXY-Y95
1349	KMSX	94.9	Maumelle	AR	RDS log as MIX949
1350	KVRE	92.9	Hot Springs Village AR		
1353	KURB	98.5	Little Rock	AR	Hot AC
1357	WGKY	95.9	Wickcliffe	KY	reading obituraries
1400	KTTG	96.3	Mena	AR	sports
1401 1405	KKBD KKEG	95.9 92.1	Sallisaw Fayetteville	OK AR	The Big Dog The Zone
1403	KTJJ	92.1 98.5	Farmington	MO	J-98 Kickin' Country
1423	KJMK	93.9	Webb City	MO	AC
1424	KSD	93.7	St. Louis	MO	The Bull
1425	KLOZ	92.7	Eldon	MO	
1425	WNNS	98.7 06 7	Springfield	IL MO	
1426 1432	KCMQ KCHI	96.7 98.5	Columbia Chillicothe	MO MO	RDS log
1433	KPOW	97.7	La Monte	MO	
1434	KTGL	92.9	Beatrice	NE	The Eagle
					-
<u>July 23 E</u>	S				
2020	WHSA	89.9	Brule	WI	classical
2027	WSCD	92.9	Duluth	MN	classical
2100	WPGP	88.3	Tafton	PA	religious
2122	KDJS	95.3	Willmar	MN	"RDS, P.I.=18E8"
2143	KQDS	94.9	Duluth	MN	Mix 04.0
2158	KMXK	94.9	Cold Spring	MN	Mix 94.9
<u>Septemb</u>	<u>er 6 Tr</u>				
2225	WHBR	103.1	Parkersburg	WV	
2327	WJAN	100.9	McConnelsville	ОН	
<u>Septemb</u>	<u>er 7 Tr</u>				
		00 7	Kannanslis		Carolina Dauthards DDD
1838 1840	WRFX WLNK	99.7 107.9	Kannapolis Charlotte	NC NC	Carolina Panther's PBP The Link
1925	WWRT	107.9	Strasburg	VA	
2104	WKEE	104.5	Huntington	ŴV	
2235	WSSL	100.5	Gray Court	SC	Foxworthy Countdown

Jason Koralja Surf City, NJ Sony ICF-SW7600GR w/ built in whip antenna

November 3 Tr

WERQ	92.3	Baltimore	MD	135mi
------	------	-----------	----	-------

WPOC WKYS WRDX WRBS WKDB WVKL WFLB WWDC WXPZ	93.1 93.9 94.7 95.1 95.3 95.7 96.5 101.1 101.3	Baltimore Washington Dover Baltimore Laurel Norfolk Laurinburg Washington Milford	MD DC MD DE VA NC DC DE	140mi 163mi (over normal reception of W230AA) 81mi (usually get WFME) 136mi (over local 50,000 watt WAYV!) 113mi 233mi 431mi 161mi (over normal reception of WBEB) 90mi	
November 18 Tr					
WMJC WDAC WVKL WCTK	94.3 94.5 95.7 98.1	Smithtown Lancaster Norfolk New Bedford	NY PA VA MA	91mi 111mi 233mi 218 mi	



"TOWER SITE 2004 CALENDAR" GOES ON SALE Third Edition Follows Two Consecutive Sold Out Editions

CONTACT: Scott Fybush, 585-442-5411 (scott@fybush.com)

ROCHESTER, N.Y. – Fans of radio and television transmitter sites will once again have something to hang on their walls in 2004, thanks to the creator of "Tower Site of the Week" (www.fybush.com/featuredsite.html) and "NorthEast Radio Watch" (www.fybush.com/nerw.html).

Now in its third year, the full-color monthly calendar has become a tradition for many radio engineers and a curiosity for those who think all radio towers look alike.

Even after more than tripling the press run from the inaugural 2002 edition, the 2003 edition sold out within months.

"Fans of broadcast towers have never had a calendar like this," Fybush said. "There's an untapped market out there that was just waiting for it, apparently."

Like the 2002 and 2003 editions, each month of the 2004 calendar will feature an 8"x11" color photograph of a broadcast transmitter site, taken by Fybush during his travels around the U.S., Canada and beyond. Sites to be pictured on the 2004 calendar include:

- WCBS/WFAN, New York, the only tower in America that radiates 100,000 watts on AM, not to mention both the Yankees and the Mets
- CKLW, Windsor, Ontario, the legendary top-40 station of the Midwest in the 60s and 70s
- KHJ, Los Angeles, the iconic Southern California top-40 AM outlet
- WTEM (formerly WRC), Washington D.C.
- Cedar Hill, Texas, home to Dallas-Fort Worth's FM and TV signals and one of the biggest tower clusters in America
- WBT, Charlotte, N.C., the only site in the world with three diamond-shaped Blaw-Knox guyed radio towers
- A tribute to the broadcast facilities destroyed in a fire on Mount Washington, N.H. in early 2003
- In addition to tower photos, the calendar's monthly pages include significant dates in radio and television history as well as civil and religious holidays and major industry trade shows and events.
- The high-quality, professionally printed calendar will ship in early December, but orders are being taken immediately.

Like the 2003 edition, the 2004 calendars cost \$16 each, postpaid (\$17.28 including sales tax for New York State residents), and can be purchased by check (payable to "Scott Fybush") or money order to 92 Bonnie Brae Avenue, Rochester NY 14618. Orders can also be placed with major credit cards at www.fybush.com.

"It's been exciting to travel around the country and see the calendar hanging in radio stations from coast to coast," says Fybush, who also edits the radio directory site 100000watts.com and is a regular contributor to the trade publication *Radio World*.

EDITORS: High-resolution digital images of calendar pages and photos are available on request.



Steven C. Wiseblood 28 LBJ Blvd. Brownsville, TX 78521 stevenwisebl@hotmail.com

ABBREVIATIONS: AFA: American Family Association CC: call letter change CL: city of license change CX: a construction permit has been cancelled C1, C2, etc.: a change in status to that FM license class DA: directional antenna DE: station has been deleted FC: format change GA: granted amendment to the table of FM allocations GE: granted extension of construction permit GX: granted replacement of expired permit LC: license to cover filed (ready to come on the air) MC: multiple-city ID NC: no change or permit

- NC: no change yet on a reported change or permit
- ND: non directional antenna



ALABAMA:

Selma: WBFZ 105.3 ,FC "hip-hop", SC "Z-105.3", RA

ARKANSAS:

Prairie Grove: KYNF 94.9, CC (ex KFVY) .

CALIFORNIA:

Escondido: KFSD 92.1, FC to country, //KSON-FM 97.3 Grass Valley: KCEE 103.3 NW (Sacramento) Placerville: KZSA 92.1 FC to country, RA (Sacramento) Rosedale: KOGR 88.9 NW San Jacinto: KWRP 96.1. FC to rhythmic top-40, SC as "Wild 96, (San Bernardino/Riverside) Williams: KARA 99.1, NW, "Air 1", Christian rock Yermo: KRSX 105.3, CC (ex KJAT), FC to oldies, SC as "Cruisin' 105.3" (Barstow)

COLORADO:

Carbondale: KNTE 88.9, NW Dolores: KKDC 93.3, NW

FLORIDA:

Clearwater: WBTP 95.7, CC (ex WSSR), FC to R&B, SC to "The Beat" (Tampa-St. Petersburg)

GEORGIA:

Hinesville: WSSJ 92.3, CC (ex WSKX)

ILLINOIS:

Arlington Heights: WCLR 88.3, "Air 1", Christian rock, NW

Clinton: WHOW 95.9, country, RA



NO: not on the air NS: new station granted NW: new station signs on OSA: one step application granted for change PA: proposed amendment change to FM allocation table PC: power change on the air (> = increase, < = decrease) PG: power change granted (> = increase, < = decrease) QC: frequency changed occurred QG: frequency change granted RA: silent stations returns to the air RE: station requests an extension on permit RX: station requests replacement of expired permit SC: slogan change or update SI: station is silent XA: dismissed amendment to FM allocations XC: transmitter site change occurred XG: transmitter site change granted

INDIANA:

Fort Wayne: WYLT 103.9, hot AC, SC as "My 103.9." Roanoke: WCKZ 94.1, FC to classic rock, SC as "Z-94.1 (Fort Wayne) Shelbyville: WENS 97.1, hot AC, SC as "Real 97.1."(Indianapolis)



IOWA:

Ankeny: KDRB 106.3, CC (ex KVJZ), FC to R&B, SC as "The Beat" (Des Moines) Boone: KRKQ 98.3, FC to talk, (Des Moines) Hosts include Sean Hannity & Michael Savage

KENTUCKY:

Glasgow: WLYE 94.1 CC (ex WGBV) SC as "Willie 94.1"

LOUISIANA:

Erath: KRKA 107.9, FC to R&B, SC as "Hot 107.9" (Lafayette) Jonesville: KTGV 105.1, CC (ex KTYX), FC to R&B, SC as "105.1 the Groove" (Natchez MS) Laplace : WCKW 92.3, FC to AC, SC as "Lite" Morgan City : KBZZ 96.7, FC to AC, SC to "Soft Rock 96.7" Tallulah: KBYO 104.5, FC to classic rock.

MASSACHUSETTS:

Athol: WAHL 99.9, FC to classic rock, SC as "The Eagle" Lowell : WUML 91.5, CC (ex WJUL)

MISSOURI:

Ash Grove: KSGF 104.1, (ex KZRQ) Cuba: KNLQ 91.9, NW Mount Vernon:KZRQ 106.7, CC (ex KHTO), FC to rock

MONTANA:

Big Sky: KBFN 104.5 MT changes calls to KBZM.

NEVADA:

Las Vegas : KNPR 88.9, QG (ex 89.5), FC to news and talk Las Vegas: KCNV 89.7, Classical music, LC

NEW JERSEY:

Wildwood Crest: WDTH 93.1, CC (ex WBNJ) , // WTTH 96.1 Margate City NJ, SC as "Touch" .

NEW MEXICO:

Pecos: KLBU 102.9, CC (ex KENC)



NEW YORK:

Monticello: WJUX 99.7, FC to religion, // WRDR 89.7 Freehold Township NJ

NORTH CAROLINA:

Bayboro: WRUP 97.9, country oldies, "97.9 the Bear", NW

OHIO:

Bellevue: WOHF 92.1, CC (ex WNRR) Dayton: WUDR 98.1, NW

OKLAHOMA:

Enid: KQBL 96.9, FC to classic hits, SC to "Bob" Seminole: KXTH 89.1, CC (ex KZXV), FC to contemporary Christian

OREGON:

Cottage Grove: KEUG 105.5, SC to "World Class Rock, G-105.5" (Eugene)

PENNSYLVANIA:

Philadelphia: WPTP 96.5, FC to R&B, SC to "Wild 96.5" Wyomissing: WYTL 91.7, NW

SOUTH CAROLINA:

Orangeburg : WQKI 102.9, CC (ex WIGL), FC R&B, SC as "Quickie" St. Matthews: WIGL 93.9, CC (ex WQKI), FC to AC, SC as "Mix 93.9"

TENNESSEE:

Clarksville: WAYQ 88.3, FC to contemporary Christian, SC as "The Way" Crossville: WXVL 99.3, FC to AC Tullahoma: WHRP 93.3, CC (ex WUSX), FC to R&B, SC as "Power" (Huntsville AL)



TEXAS:

Flower Mound: KTYS 96.7, CC (ex KMEO), FC to country, SC as "The Twister" (Dallas/Fort Worth) Jefferson: KHCJ 91.9, religion (Longview), NW Pittsburg: KKXI 91.7, LC San Antonio: KTFM 102.7, FC to active rock, SC as "102.7 K-Rock" Terrell Hills: KELZ 106.7, CC (ex KCJZ), FC to top 40, SC as "Z-106-7" (San Antonio)

UTAH:

Oakley: KEGA 101.5, country, "Eagle 101.5", NW (Salt Lake City)



VERMONT:

Killington : WEBK 105.3, FC to modern AC, SC as "The Peak"

VIRGINIA:

Crozet: WSUH 102.3, CC (ex WFFX), SC to "Super Hits" (Charlottesville)

WEST VIRGINIA:

South Charleston : WMXE 100.9, CC (ex WJYP), FC to hot AC, SC as "Mix 100.9"



WISCONSIN:

Denmark: WPCK 104.9, "Kicks 104.9." (Green Bay), NW Goodman: WMVM 91.3, religious, RA, // WRVM 102.7 Suring WI Marathon: WKQH 104.9, FC to active rock, SC as "Rock 104.9" (Wausau)

Tomah: WTMB 94.5, CC (ex WBOG), FC to country, SC as "B-94-5"



MANITOBA Winnipeg: CJWV 107.9 LC.

ONTARIO: Kitchener: CKBT 91.5, R&B/top 40, "91.5 the Beat"



JOHN EBELING'S SP9 - DX LODGE AT ALBORN, MN

Co-Channel Interference Solution-Part II of II

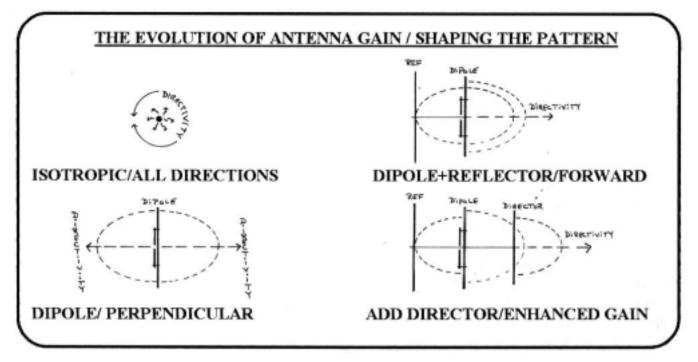
BOB COOPER

ANTENNA PATTERN

Remember our mythical modeling antenna, the isotropic source./point? And the more practical reference antenna, the resonant dipole? The dipole obtains its 'gain' over the isotropic point source by eliminating the isotropic's "radiates equally all directions", replacing that with "radiates equally well in directions perpendicular to its element". Think of an isotropic point as a three dimensional pool of water with a pebble dropped into the water. The splash goes up and down, left and right; in fact it goes outward away from the point of pebble impact equally in all directions; similar to a sky rocket exploding high in the air. Now think of the dipole as a twodimensional antenna. You drop it onto a pool of water, flat side down, and small ripples /waves radiate outward from the point where the dipole strikes the water but primarily perpendicular to the axis of the dipole metal element; there is almost no ripple nor wave created by the end tips of the dipole. The dipole has gain over an isotropic point source because it eliminates any radiation from the ends of the antenna, redirecting the radiation pattern in two directions; each perpendicular to the plane of the element. Now add a new element to the antenna, parallel to the dipole and slightly longer (physically) than the dipole. This longer element acts as a reflector to block antenna gain (sensitivity) in the direction/plane of the dipole + reflector. With a reflector in place, the dipole now receives 'equally well in one direction'; squirting away from the dipole in the direction not blocked by the reflector.

Next add one or more elements away from the dipole/reflector, each shorter than the dipole and progressively shorter the further they are placed from the dipole. 'These are called directors and the combination of a reflector and (multiple) directors cause the signal beam to become thinner and thinner; more directive, more focused in the desired (front) direction. As the antenna designer adds more elements (assuming they have been added with some knowledge of where they go and how they interact with one another), the pattern of the antenna becomes more sensitive to signals arriving from the frontal (favored) direction and more importantly, less responsive to signals arriving from the sides or perhaps the rear of the antenna. ALAS - this additional forward gain comes with a price. Think of a latex balloon filled with water to the point of being over filled. Take the balloon in your hand and squeeze the latex; the water shifts inside the balloon and moves to a portion where your hand is not exerting pressure. This portion of the balloon grows larger while the portion you are squeezing becomes smaller. The increase in balloon size in one direction is like your antenna as you add additional directors(elements). Each newly placed director reduces the gain to the rear and sides, while increasing the gain towards the 'front'. With proper skills the antenna designer can maximize the forward gain and cause the directional antenna to have less and less 'response' to the sides and rear. This is the basis for controlling CCI; 'shaping' the antenna pattern so as to reduce to a minimum the antenna's ability in the direction of the UT while maximizing its gain towards the desired station; at the front of the antenna.

And the 'price'? Each director element increases the physical size of the antenna and can reduce the bandwidth of the antenna (remember our TV channels are 7 MHz broad at VHF 8 at UHF). It is possible to add too many directors and defeat the entire purpose of the antenna system!



STACKING ANTENNAS /MORE GAIN

If the antenna designer can add too many gain-enhancing director elements and overshoot his performance target (see Tech Bulletin 9302), but you need additional gain for a system, how is it done? The answer is stacking or, as it is also known, phasing two or more antennas together. The concept of stacking/phasing antennas together into a single antenna array is basic to antennas. If a single antenna of certain physical size and characteristics will create 10 dB of gain in the favored (front) direction, a second antenna electrically phased to the first will produce almost (but not quite) twice as much received signal voltage. In theory, you will gain 3 dB more with a second antenna but in practice some of that gain is lost in the phasing system (see Tech Bulletin 9302 for a discussion of how this works). The rules for 'stacking' gain follows:

1) Both antennas must be identical in physical shape and size;

2) The 'distance' from the transmitter to each antenna must be as close to identical as possible;3) The antennas must be electrically connected together in such a manner that the signal voltage from one adds to the signal voltage picked up by the second antenna (that's where 3dB comes from; a doubling of the signal voltage as presented to the transmission line going to the TV set).

NOW - let's consider a unique situation where the two antennas are not the same physical distance from the transmitter. If you erect a metal pipe vertically and place one antenna at the top of the pipe, and the second antenna down say 1 free-space wavelength below the top antenna, because the pipe support is common to both and is straight up and down. The two identical antennas will have their respective directors, dipole elements and reflectors dead-in-line with one another if viewed from below (or above). This is a common way to stack two antennas for the additional (2.53.0 db stacking gain. And, both antennas are the same distance from the transmitter. To connect the two antennas together (i.e., to phase as in adding the output voltage of one antenna to the output voltage of the other antenna), we can use parallel rods of tubing or wire (called stacking lines/phasing bars), or, we can use two identical lengths of the same coaxial cable (called phasing lines connecting each antenna into a two-way signal splitter (using the splitter as a signal combiner). We'll elect to use two identical lengths of foam type RG-6U here. If the antennas are 300 ohm, we install a 300 ohm / 75 ohm outdoor matching transformer at the antenna connection point for both antennas. Then we cut two identical lengths of RG-6U long enough in each case to reach from the 75 ohm output of the matching transformer to the two-way splitter/combiner which is attached to the antenna mast precisely half way between the two antennas. With weatherproof F fittings on both ends of the cable, we now have the two antennas electrically connected together through the combiner. Each antenna captures signal sending it through the matching transformer to the two-way combiner (understand that an outdoor two-way splitter connected up backwards, becomes a two-way combiner in this application), and then the combiner outputs the two signals in phase with one another through its one remaining (output in this case) port. The performance of the antenna system could be as shown at the top of page 11.

Now the CCI challenge. We wish to deepen the antenna system rejection for a CCI UT arriving from approximately the rear of the antenna. The antennas alone offer but 20 dB of front-toback ratio; i.e., signals arriving at the dipole element from the rear of the antenna are attenuated by only 20 dB reference the same signal coming to the antenna from the front. Phase is the answer.

Remember that when we stack two identical antennas great care is taken to insure the signal captured by the dipole on one antenna gets to the combiner in phase with the signal captured by the second antenna. This means the desired transmitter signal from the front of the antenna array, and, whether we like it or not, also the undesired transmitter signal approaching from the rear of the antenna. Suppose we installed the two antennas in such a way the undesired transmitter signal arrives at the combiner box out of phase with itself? What then? The two antennas cancel one another; the undesired signal is simply phase-cancelled at the antennas! Here is how that is done.

1) The top antenna is mounted in the standard way.

2) The bottom antenna has new holes drilled in the boom so the boom to mast clamp sits in a position that causes the bottom antenna to mount on the mast 1.14 wavelength behind the top antenna. If we connect the two antennas together using identical lengths of RG-6/U, the desired signal and the undesired signal will arrive at the combiner 90 degrees (one-quarter of a phase cycle; there being 360 degrees in a complete phase cycle) out of phase with each other. And now we are approaching a solution.

4) The phasing lines are now length-adjusted. Rather than making both lines exactly the same length, we cut the two lines so that one is electrically 1/4th wavelength longer than the other. in the accompanying diagram (page 11) we show this as 'X' 'X' and 'X \pm 1/4 wave'.

5) The longer line goes from the top (normally mounted) antenna to the combiner. The shorter line goes from the bottom antenna (which is physically 1/4 wavelength behind the top

Array	Gain	Beamwidth/Hor.	Beamwidth/Vert.	Front-to-Back
10 cl. Yagi	10 dBd	65 degrees	60 degrees	20 dB
10 el. X 2	12.5 dBd	65 degrees	40 degrees	20 dB

antenna) to the combiner. Think about it. A signal from the front of the antenna array goes into the top antenna 1/4th wavelength (90 degrees) before it goes into the bottom antenna. Then the signal from the top antenna goes through a length of coaxial cable that is an additional 1./4 wavelength (90 degrees) longer (electrically) before it gets to the combiner. ⁸y being 114th wavelength in front, it is out of phase by 90 degrees with the bottom antenna. But, by going through an additional 1.4th wavelength of RG-6/U, it arrives at the combiner phase adjusted with the DT signal coming from the bottom antenna (i.e., 90 degrees faster at the top antenna, 90 degrees slower at the top antenna + coax; net result 0 degrees change). The two antennas still add signal together because they are still in phase for a forward direction signal.


And the rear arriving signal? It arrives at the bottom antenna first because the bottom antenna is 1/4th wavelength closer to the signal source. 90 degrees in time later it arrives at the top antenna where it must go through an additional 1/4 wavelength (i.e., 90 degrees in phase) delay on the way to the combiner. Now the top antenna UT is 180 degrees out of phase with the bottom antenna UT and the two signals cancel; electrically, cleanly. This technique works very nicely with the following caveats:

1) The UT signal should fall someplace between 165 and 195 compass degrees of the DT (i.e., point your antenna at the DT and call this <u>0 degrees</u>. Now use a compass and map to determine whether the UT will approach the antenna array at an angle [reference the DT] of between 165 and 195 degrees; essentially off the back of the antenna. If it will, this will work for you, eliminating the *CCI* source by as much as 20[+] dB.)

2) You can also use this technique for eliminating a non-desired adjacent channel signal (say you want a channel 7 signal and there is a stronger channel 6 [and/or 8] signal off the back side of the antenna); with a 3 dB penalty for off-channel use. Arrange the antennas exactly as you would for same-channel configuration, except as follows:

a) Offset-mount the bottom antenna by 1/4 wavelength on the adjacent (non-desired) channel_(not the desired channel), and,

b) Cut the cable length 1/4 wavelength longer on the non-desired channel, not the desired



channel.

A signal from the front of the antenna array goes into the top antenna 1/4th wavelength (90 degrees) before it goes into the bottom antenna. Then the signal from the top antenna goes through a length of coaxial cable that is an additional 1/4 wavelength (90 degrees) longer (electrically) before it gets to the combiner. By being 1/4th wavelength in front, it is out of phase by 90 degrees with the bottom antenna. But, by going through an additional 1/4th wavelength of RG-6/U, it arrives at the combiner phase adjusted with the DT signal coming from the bottom antenna (i.e., 90 degrees faster at the top antenna, 90 degrees slower at the top antenna + coax net result 0 degrees change). The two antennas still add signal together because they are still in phase for a forward direction signal.

And the rear arriving signal? It arrives at the bottom antenna first because the bottom antenna is 1/4th wavelength loser to the signal source. 90 degrees in lime later it arrives at the top antenna where it must go through an additional 1/4 wavelength (i.e., 90 degrees in phase) delay on the way to the combiner. Now the top antenna UT is 180 degrees out of phase with the bottom antenna UT and the two signals cancel; electrically, cleanly. This technique works very nicely with

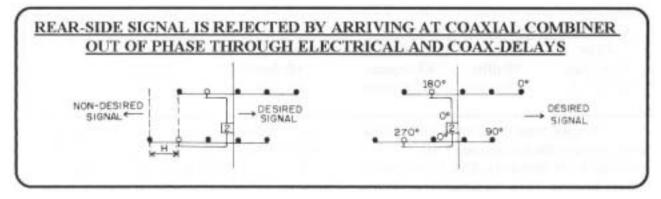
the following caveats:

1) The UF signal should fall someplace between 165 and 195 compass degrees of the DT (i.e., point your antenna at the DT and call this 0 degrees. Now use a compass and map to determine whether the UT will approach the antenna array at an angle [reference the DT] of between 165 and 195 degrees; essentially off the back of the antenna. If it will, this will work for you, eliminating the CCI source by as much as 20[+) dB.)

2) You can also use this technique for eliminating a non-desired adjacent channel signal (say you want a channel 7 signal and there is a stronger channel 6 [and/or 8] signal off the back side of the antenna); with a 3 dB penalty for off-channel use. Arrange the antennas exactly as you would for same-channel configuration, except as follows:

a) Offset-mount the bottom antenna by 1/4 wavelength on the adjacent (non-desired) channel_(not the desired channel), and,

b) Cut the cable length 1/4 wavelength longer than the non-desired channel, not the desired channel.



NON-REAR OF ANTENNA / PHASING

Of course not all UT signals arrive at the receiving site from the rear (i.e., +/- 15 degrees of straight off the back of the boom). The solution for such angles of arrival is still phasing but the technique is different. The antennas are not stacked one above the other (i.e., vertically) since it would be difficult to achieve any type of phase difference in this configuration. Rather, the identicalin-design antennas are placed side-by-side in a horizontal stacking format. if you followed the rear L¹T phase cancellation, you'll have no difficulty with the horizontal two-stack. The key is to fmd a horizontal distance, along a common antenna mounting boom (a piece of horizontal pipe mounted against a tower face; or, a flat roof line where you can mount antennas in a horizontal line at will), where the distance equals 180 degrees of phase cancellation for the UT source. The magic distance in free space is 1/2 wavelength. adjusted to the actual difference in angle-of-arrival between the two signals. We call this distance 'H' (see diagram page 13). Here's how it is calculated:

1) Use a map and determine the beam heading from your receive site to the desired transmitter. Let's say it is + 10 degrees with 0 degrees true-north.

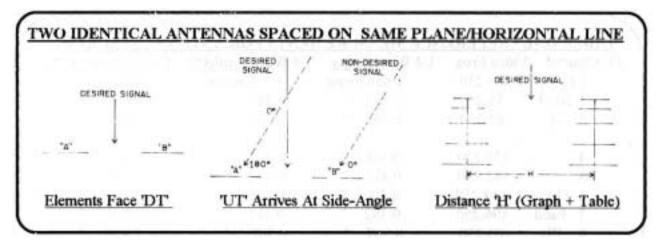
2) Now calculate the beam heading to the undesired transmitter. In this example it is 35 degrees true.

3) The difference between the two is 35 minus 10 or 25 degrees of angle.

4) Go to Graph 1 here which reveals a 25 degree angle difference requires a horizontal spacing between the two identical antennas of 1.22 wavelengths.

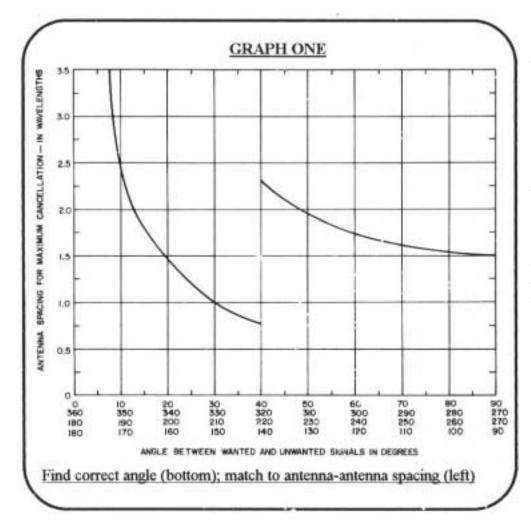
5) Now, in our example the channel of interest is 4 where one wavelength in free space (see Table 1) equals 1.717 metres (65.7"). The two identical antennas would then be mounted on a horizontal cross-arm, both pointing directly at the DT. spaced apart 1.717 metres times 1.22 (distance; Graph 1) or 2.095 metres boom centre to boom centre (distance H). The antennas would be phased with two identical lengths of RG-6/U to a two-way outdoor weather protected hybrid combiner (splitter used backwards).

NOTE: With this technique, no difference should exist in the lengths of coaxial cable connecting each individual antenna to the combiner. What does change with each channel change or each angular difference change is the spacing (distance H) between the two antennas. Also observe in Graph 1 that as the spacing between antennas reduces down to 0.75 wavelength, the Graph jumps to a greater physical spacing of nearly 2.25 wavelengths to insure adequate physical separation (i.e., so two antennas do not touch each other).



CHALLENGES

When your antenna receive site requires more forward gain than can be provided with two (identical) antennas (stacked), you are headed for four or even eight antennas in a more complex array. It It is not uncommon in North America and Europe to stack four identical antennas horizontally; that is, all in a line on perhaps quite long boom. This is a perfectly adequate approach for increasing forward gain but not when you are also attempting to eliminate or reduce a co-channel signal source with precise horizontal (antenna boom-to-boom) spacing. Because any individual yagi (or log) antenna exhibits a complicated antenna pattern (i.e., small lobes of



signal response that 'squirt' out of the antenna at unpredictable angles), when four or more antennas end up in a horizontal line, these essentially unpredictable minor lobes oflen end up 'combining' towards a cochannel source; in spite of your efforts to select a precision spacing between antennas to create a null. If you find vourself in a CCI situation that requires more gain than two yagis will provide, consider upgrading to larger yagis. Where five elements (reflector, dipole and three directors) may produce as much as 7 dB of gain (reference a dipole), a properly designed ten element will usually produce 10 dB of gain. That says a pair of well designed ten elements

can offer the same gain as 5-element yagis in a phased array. And should you still be short of gain, the co-channel problem must be tackled with a so-called 'box' or 'H Frame' array slack as shown on page 15. Four antennas are stacked. two side by side and two more above the first two. For H i antennas, contact us.

Note: You cannot combine antennas in this array using a single tour-way combiner a trio of 2 way combiners with all RG-6/U lines of the same length must be used. The vertical (up/down) stacking distance should he no less than .75 wavelength in tiee space for antennas of up to 5 elements; 1 wavelength in free space. or the length of the boom (whichever is greater) for antennas of more than 5 elements. Selecting and stacking multiple yagi or log arrays for maximum gain, as well as matching them with appropriate masthead amplifiers is carefully studied in Tech Bulletin 9302.

GAIN NUMBERS

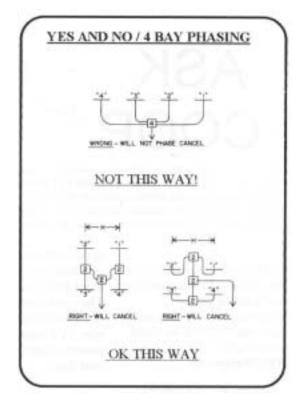
V Channel	Video Freq.	1/4 Wave/Sp	ace	1/4 Wave/C	able(*)	1 Wave/Space (**)	
1 [TV	45.250	1.656 n	netre	1.358 1	netre	6.624 m	ietre
2 band	55.250	1.357		1.112		5.428	
3 1]	62.250	1.204	•	0.987		4.816	
4	175.250	0.428		0.351		1.717	-
5	182.250	0.411	*	0.337	H.:	1.644	
6 [TV	189.250	0.396	*	0.325		1.584	
7 band	196.250	0.382	-	0.313	-	1.528	-
8 III]	203.250	0.369		0.302		1.476	-
9	210.250	0.357	*	0.292		1.428	*
10	217.250	0.345	٠	0.283		1.380	
11	224.250	0.334	"	0.274		1.336	
27	519.250	0.144		0.116		0.576	
45	679.250	0.110	*	0.091		0.440	
62	799.250	0.094	*	0.077		0.376	
		alculated for 0					-

**/ 1 wavelength in space utilized when calculating H or horizontal spacing between antennas for CCI nulling; per dimension H (diagram, page 13). Multiply 1 wavelength in space distance (this table) times the antenna spacing for maximum nulling number from Graph 1 to determine physical distance of H.

Let's summarize the dual-challenge problems of a typical fringe area receiving site with cochannel interference.

First - the site suffers from low signal levels arriving from the desired transmitter (DT). Minus co-channel as a degradation factor we should have no less than 250

microvolts (uV) or -12 dBmV to produce a TASO Passable Grade picture (28 dB signal noise to noise ratio; see Tech Bulletin 9302.) Second with co-channel interference, the additional degradation can reduce the apparent TASO grade picture by some amount. The degree of degradation depends upon (a) the signal ratio between the DT and the UT when the antenna is pointed at the DT, and, (b) the frequency difference (i.e., tone) of the offset. Keep in mind that with a constant ratio in amplitude (signal levels) between DT and UT, the degradation of the co-channel can be reduced or increased as much as 24 dB simply by tweeking on the transmitter oscillator to move the offset frequency by as little as 260 hertz (!). if you suspect the offset could be improved,

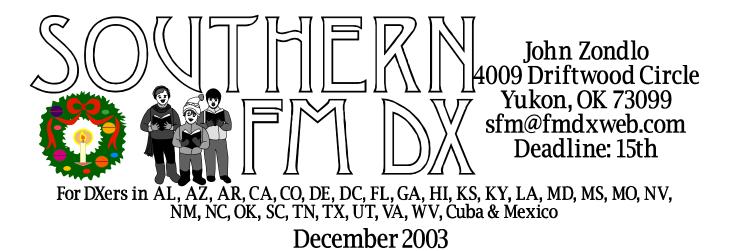


talk with your regional RFS office.

The low signal level from the DT can be enhanced by increasing the capture area of the receiving antenna; two properly designed *5* element yagis, for example, produce 2.5 dB more signal than a single yagi. Or, a properly designed ten element yagi can produce from 2 to 3.0 dB more gain than a single five element yagi. There is a caveat; properly designed. Merely adding more (director) elements is no guarantee the larger antenna will outperform (or even perform as well as) a smaller antenna. Your success as an installer depends upon the quality of the antennas you select.

The low signal level can also be enhanced with a masthead amplifier. To be effective, the masthead unit should have a noise figure that is appreciably better than the noise figure of the TV set tuner; and, no less than 20 dB of gain (see Tech Bulletin 9302).

Unfortunately, a masthead amplifier and/or a larger capture area antenna will increase the amplitude (level) of the UT co-channel source as well as the desired transmitter unless the antenna is configured to reduce (phase out) the UT source.



Eric Bueneman – NOUIH – 631 Coachway Lane – Hazelwood, MO 63042-1347 – NOUIHEric@aol.com - http://www.qsl.net/n0uih

Realistic STA-90 AM/FM/FM stereo receiver for FM DX, Radio Shack PRO-79 handheld scanner for NOAA weather radio DX, Radio Shack VU-210XR with Radio Shack Archerotor at 35' (10.6m) AGL, all times CDT, all distances in miles/kilometers, all NOAA frequencies start with 162

<u>6/24 Tr</u>				
0109	<u>KIH43</u> .475	5 KY	Louis	ville, EDT TC, forecast for north central KY and south central IN, cx for Louisville 250/402
<u>7/19 Tr</u>				
0822	<u>KXI71</u>	.525	SD	Brookings, wx forecast/conditions for the Brookings area
505/813				
0917		.475	IA	Sioux City, legal ID, wx forecast for NW IA, SW MN & SE SE
0925		.500	MN	Russell, wx forecast for SW MN 480/772
0933		.500	MO	Trenton, wx forecast for NW MO and southern IA 195/314
1755	<u>WXK91</u>	.475	KS	Topeka, conditions for Topeka, forecast for KS/MO/NE 285/459
2038	<u>KIH61</u>	.400	NE	Omaha, CDT TC, legal ID, forecast for NE/IA, severe wx outlook 335/539
2227	KZZ52	.525	IA	Hancock, legal ID, wx forecast for IA/NE 320/515
2230		.500	OK	Grove, legal ID, wx forecast for NE OK/NW AR 285/459
2241		.425	KS	Halls Summit, legal ID, severe wx outlook for northern KS, local conditions 290/467
2354	<u>WNG534</u>	.500	KS	Belvidere, legal ID, cx for Medicine Lodge and Great Bend, wx for south central KS 485/781
2357	WXL71	.525	KS	Abilene, legal ID, wx cx for Salina 370/595
2359		.475	KS	Dodge City, legal ID, wx cx for central KS 530/853
7/20 Tr				
0005	WXK95	.400	KS	Chanute, wx summary, forecast and cx for SE KS 290/467
0223		.475	MO	Summersville, legal ID, summary for south central MO 130/209
0225	<u>WXL46</u>	.400	MO	Springfield, SW MO forecast, cx for Springfield 190/306
<u>8/24 Tr</u>				
0255	KWRT	93.1	MO	Booneville, "Casino 93," adult standards, legal ID, AP nx 125/201
0307	KSRC	102.1	MO	Kansas City, "Star 102," AC, \$ 225/362
0315		.500	MO	Clinton, wx forecast for Sedalia/Whiteman AFB 185/298
2310		.500	IN	Georgia, forecast for IN/SE IL, //WXM78 Bloomington 205/330
2338	WKRQ	101.9	ОН	Cincinnati, "Q-102," CHR 320/515
2344		.525	KY	Madisonville, wx cx for western KY 190/306
<u>8/25 TR</u>				
0024	WNOU	93.1	IN	Indianapolis, "Radio Now 93.1," rap mx (x-WNAP) 240/386
0026	unID 92.9) ??	??, no	ted with ESPN and ABC promos, talk on the NFL from ESPN



8/26 Tr				
0102	<u>KXI47</u>	.525	IL	Paris, forecast and cx for Paris, Charleston and Mattoon 145/233
0106	WXJ76	.550	IL	Champaign, forecast for east central IL, Champaign-Urbana cx, local KDO89 nulled 150/240
0122	WRAN	98.3	IL	Tower Hill, calls, o 85/137
0327	WWG83	.425	IN	Edwardsport, legal ID and wx forecast 170/274
0336	WKDQ	99.5	KY	Henderson, promo, calls, k 170/274

This logbook includes NOAA weather radio logs that were sent to Matt Sittel, but never saw print. The events of August 24-26 were mainly TV events, but did manage to catch WNOU 93.1 for a call letter change. The conditions were good enough to allow me to null the local NOAA weather radio station (KDO89 St. Louis MO) on 162.550 MHz to pull in Champaign with a clear signal. The only time I caught WXJ76 was through the local. Also noted KWRT 93.1 is no longer simulcasting the AM on 1370 kHz. Finally heard one of my closest unheards in WRAN 98.3; I only live about 50 miles from KDJR 100.1 and haven't hear the station at this location due to locals on 99.9 and 100.3. Makes me want to have my next receiver modified with the proper filters for adjacent channel DX! 73, Eric (NOUIH)

Doug Smith – W9WI – 1385 Old Clarksville Pike - Pleasant View, TN 37146-8098 - w9wi@w9wi.com - www.w9wi.com

<u>9/7 Tr</u>				
1834	WFBQ	94.7	IN	Indianapolis, "Q95 weather" 246
1928	WILL	90.9	IL	Urbana, legal ID 265
1930	<u>WTCJ</u>	105.7	IN	Tell City, "Owensboro's Party Station" 107
<u>9/8 Tr</u>				
0650	WMOJ	94.9	OH	Fairfield, "Mojo" 238
0705	<u>WCBK</u>	102.3	IN	Martinsville, local news and sports 212
0710	WTTS	92.3	IN	Bloomington, "92-3 WTTS" 213
<u>11/9 Gw</u>				
1954	<u>W214BC</u>	<u>90.7</u>	ΤN	Brentwood, mention of KAWZ and IDs for translators in AK,
				TX and CA 28



John 3:16 "For God so loved the world that he gave his one and only Son, that whoever believes in him shall not perish but have eternal life.

Merry Christmas from the Zondlo family John, Carol , Christy & Joel



ALL OFF-AIR PHOTOS SUPPLIED BY JESÚS PEREZ, HAVANA, CUBA



CHTV (Local) Havana City

Chs 2 & 10



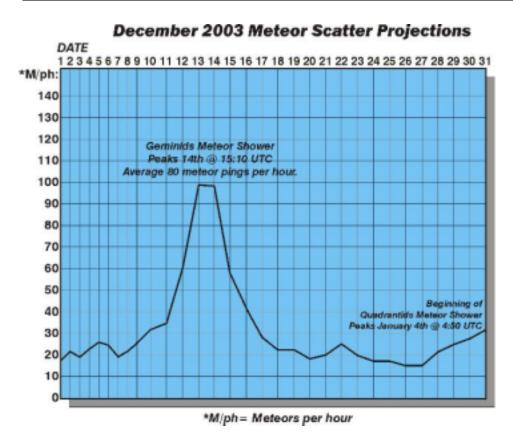
PERLAVISION (Local) Cienfuegos City Ch-5



TV YUMURI (Local) Matanzas City Ch-13



TVA Ciego de Avila City



METEOR SHOWER GUIDE FOR DECEMBER 2003 (chart courtesy of Jm Thomas)

All we need to say about the December chart isthis The Geminids The Geminids peak on the 13-14 of the month. THISISA SATURDAY-SUNDAY peak!

After a short lull, things begin to pick up right after Christmas





GEORGE W. JENSEN 4604 ANTANNA AVE, Baltimore, MD 21206-4220 SCISATMAN@AOL.COM

Another slow month with more deletes than new services. - Here are the deletes:-**Satcom/AMC4** - transponder 20 - Sundance Channel VC2 now only on Digicipher (4DTV) **Satcom C3** - Lifetime West VC2 - gone to ????

Galaxy 10 - ESPNews VC2 now on 4DTV only - (see later) On the Ku side - MPEG2 -TARBS International Channels several unused except for color bars channels are no longer operating with minor changes to others. More details in a later column on this On **AMC1** a possible error on my part - XPDR 6 is WNBC

Telstar 5 Ku Band International clusters continue to change almost daily, this

also will be looked at in a later column. **Galaxy 11** - delete the following - 400 - NBA Television, 601 Bloomberg **AMC 3** - ADD - 640 - Georgia Public Television here from the failed T4. Lastly - TheDMX channels on **PanAmSat 9** continue to be in a state of flux, Most are various forms of US pop music. 835 is unique in that it all Tango.

That's all for this month. May you all have a Merry Christmas, Happy 2004 New Year and Kwanza and Happy Chanukah. Have some great DX and see you in 30. 73"s.



This Month's Cover

A WONDERLAND OF DX GOODIES



This month belongs to Rich Wertman (Lockport,NY). The picture on the left is a 72 foot Triax tower with a VHF Ringer Ranger, a UHF ringo and ten element GMRS beam, a 7 foot dish with an AC-4990 pre-amp, and a HD73 rotor about one-fourth of the way up. On the garage is a CM Stereo Probe-9 on a ten foot tripod. There's also a Phase2 DirecTV dish.

On the front cover you will find on the top shelf moving from left to right: CB and VHF Walkie-Talkies, a Yamaha T-1020 tuner, Standard GX-3000 GMRS radio, a Radio Shack pro-2004 scanner, a RS TRC-458 11-meter radio, a 13" Zenith monitor. On the center shelf, moving left to right: CM rotor controller, Pioneer TX-6500 tuner, HD-73 rotor controller, MFJ antenna tuner, GE extension speaker, Uniden HR-2510 10 meter set, Kenwood TMV-7A dual band radio, HD-73 rotor controller. On the bottom shelf: Technics SA-310 receiver, Yeasu FT-890 HF, RS rotor controller, RS DX-302 shortwave radio, CM 9512 rotor controller, 13" 1984 Zenith TV, Sony beta VCR and a homebrew PC.

SIGN UP/Renewal form	
Name	
Address	Apt #
City State/Prov	Zip
Country Interests: TV () FM () 30-5	50() Weather()
email address	
Sign me up/renew me for: 1 year () 2 years () More()
Yearly dues \$24 to US addresses, \$26 to Canada and Mexico \$38 to the rest of the world (payable in U.S. Funds) Mail your dues to: WTFDA, P.O. Box 501, Somersville, CT USA 06072 Make your checks/money orders payable to: DAVE JANOWIAK And thanks for your support of the WTFDA! Return this form with your dues or make a copy of it and return that.	
WTFDA BOARD OF DIRECTORS Mike Bugaj, use the WTFDA Mailing address listed below Tom Bryant, 849 Todd Preis Dr., Nashville, TN 37221-2607 Greg Coniglio, 11825 Genesee St., Alden, NY 14004 Bruce Hall, 5 Stirton Ave., Brantford, ON N3T 1E2 Dave Janowiak, 5023 S. 65 th St., Greenfield, WI 53220	mbugaj@snet.net tjbdx@comcast.net <u>wgrc@rochester.rr.com</u> dbruceaa@hotmail.com tvdxer@hotmail.com
THE MAIL BOX and all general club correspondence.	
<u>THE MAILBOX</u> and all general club correspondence: Mike Bugaj at WTFDA, PO Box 501, Somersville, CT 06072 SATELLITE NEWS	mbugaj@snet.net
George Jensen, 4604 Antana Ave., Baltimore, MD 20206-4220 TV NEWS	scisatman@aol.com
Doug Smith, 1385 Old Clarksville Pike, Pleasant View, TN 37146-8098 FM NEWS	3 w9wi@w9wi.com
	stevenwisebl@hotmail.com
Jeff Kruszka, 5024 S. Braxton Ave., Baton Rouge, LA 70817 EASTERN TV DX	jkruszka@bellsouth.net
Matt Sittel, 15013 Eureux Circle, Bellevue, NE 68123 WESTERN TV DX	mcsittel@cox.net
Victor Frank, 12450 Skyline Blvd., Woodside, CA 94062-4554 SOUTHERN FM	victor.frank@sri.com
John Zondlo, 4009 Driftwood Cir., Yukon, OK 73099 NORTHERN FM	sfm@fmdxweb.com
Keith McGinnis, 387 Shirley Street, Winthrop, MA 02152 VERIFICATIONS AND QSL SIGNERS	longwave@comcast.net
Tom Yingling, 221 Pinewood Road, Baltimore, MD 21222-2345 TV and FM STATISTICS	ka3tcc@erols.com
Fred Nordquist, 7945 Boxford Road, Clay, NY 13041	nordquis@twcny.rr.com
BACK ISSUES Dave Nieman, PO Box 17, Clarence, NY 14031-0017 We have a large selection available for \$1.00 each. Email or writ	
<u>WEBSITE</u> Tim McVey Webmaster http://www.anarc.org/wtfda/ tkmcvey@erols.com Please Remember to make your renewal checks payable to Daye Janowiak	

Please Remember to make your renewal checks payable to Dave Janowiak Checks made payable to WTFDA may be returned and your renewal may be delayed.