
557 IL6of 1982-1 Ged Survey

SURVEY LIBRARY

Chance





Bibliography and Index

of Illinois Geology

1982

Selected from Publications Indexed in GeoRef in 1982

Open File Series 1982-1

Illinois State Geological Survey 615 East Peabody Drive Champaign, IL 61820

SURVEY LIBRARY

GeoRef Information System

American Geological Institute 4220 King Street Alexandria, VA 22302

BIBLIOGRAPHY AND INDEX OF ILLINOIS GEOLOGY

SERIALS LIST

- A. I. P. Conference Proceedings. New York, NY: American Institute of Physics.
- AAPG Bulletin. [Tulsa, OK: American Association of Petroleum Geologists].
- ANL/ES Argonne National Laboratory. Argonne, IL: Argonne National Laboratory.
- Annual Meeting Association of Engineering Geologists. [s.l.]: Association of Engineering Geologists.
- Annual Remote Sensing of Earth Resources
 Conference. [Tullahoma, TN: The University of Tennessee, Space Institute].
- Arch. Sci. (Soc. Phys. Hist. Nat. Geneve).
 Archives des Sciences (Societe de Physique et d'Histoire Naturelle de Geneve). Geneva.
- ASTM Special Technical Publication = American Society for Testing and Materials Special Technical Publication. Philadelphia, PA: American Society for Testing and Materials, 1911~.
- Bulletin of the Southern California
 Paleontological Society, Long Beach, CA:
 Southern California Paleontological Society,
- Circular Illinois State Geological Survey.
 Urbana, IL: Illinois State Geological Survey,
 1906-.
- Circular Illinois State Water Survey, Urbana, IL: Illinois State Water Survey, 1928-.
- Coal Age. New York, NY: McGraw-Hill Book Co., 1911-.
- Congres International Association
 International de Geologie de l'Ingenieur =
 International Congress International
 Association of Engineering Geology. [s. l.: s. n.].
- Congress of the International Union for Quaternary Research. [s.].: International Union for Quaternary Research].
- Cooperative Groundwater Report, Illinois, State Water Survey, Urbana, IL: Illinois State Water Survey, 1959-

- Document Illinois Institute of Natural Resources. Chicago, IL: Institute of Natural Resources.
- Earth Science. Colorado Springs, CO: Richard M. Pearl.
- Earthquake Information Bulletin, Reston, VA: U. S. Geological Survey, 1973-.
- Economic Geology and the Bulletin of the Society of Economic Geologists. Lancaster, PA: Economic Geology Publishing Company.
- Eng. Geol. Engineering Geology, Elsevier Sci.
 Publ. Co., Amsterdam.
- Environmental Geology Notes. Urbana, IL: Illinois State Geological Survey, 1965-.
- Fieldiana: Geology. Chicago, IL: Field Museum of Natural History, 1945-.
- Financial Times. London: Financial Times Ltd., 1888-.
- Geologica et Palaeontologica. Marburg: Elwert,
 1967-.
- Geological Society of America Bulletin. Boulder, CO: Geological Society of America, 1890-.
- Geological Survey Circular, Reston, VA: U. S. Geological Survey, 1950-.
- Geological Survey Professional Paper.
 Washington, DC: U.S. Government Printing
 Office, 1902-.
- Geological Survey Professional Paper (Washington), Washington, DC: U.S. Government Printing Office, 1902-.
- Geophysical Monograph. Washington, DC: American Geophysical Union, 1956-.
- Geophysical Research Letters. Washington, DC: American Geophysical Union, 1974-.
- Geoscience and Man. Baton Rouge, LA: Louisiana State University, School of Geoscience.
- Ground Water. Urbana, IL: National Water Well Association, Ground-Water Technology Division.

- Guide Leaflet Illinois State Geological Survey. Champaign, IL: Illinois, Department of Energy and Natural Resources, State Geological Survey Division.
- I. A. E. A., Proc. Ser. International Atomic Energy Agency, Proceedings Series. Vienna.
- IIHR Report. Iowa City, IA: Iowa Institute of Hydraulic Research.
- Illinois Mineral Note. Urbana, IL: Illinois State Geological Survey Division, Illinois Institute of Natural Resources, 1972-.
- Illinois Petroleum. Urbana, IL: Illinois State Geological Survey, 1926-.
- Int. Assoc. Eng. Geol., Bull. International
 Association of Engineering Geology,
 Bulletin--Association Internationale de
 Geologie de l'Ingenieur, Bulletin. Paris.
- Int. Geol. Congr. Abstr.--Congr. Geol. Int.,
 Resumes. International Geological Congress,
 Abstracts--Congres Geologique Internationale,
 Resumes.
- Int. Peat Congr., Proc. International Peat
 Congress, Proceedings.
- Iowa Geology, [Iowa City]: Iowa Geological Survey, 1979-.
- ISWS Miscellaneous Publication. Champaign, IL: Illinois Department of Energy and Natural Resources.
- Journal of Environmental Quality, Madison, WI: Published cooperatively by the American Society of Agronomy, Crop Science Society of America, and Soil Science Society of America, 1972-.
- Journal of Paleontology. Tulsa, OK: Society of Economic Paleontologists and Mineralogists, 1927-.
- Journal of Sedimentary Petrology. Tulsa, OK: Society of Economic Paleontologists and Mineralogists, 1931-.
- Journal of Soil and Water Conservation. Ankeny, IA: Soil Conservation Society of America.
- Journal of the Geotechnical Engineering
 Division. New York. NY: American Society of
 Civil Engineers, Geotechnical Engineering
 Division, 1974-.
- Journal of the Hydraulics Division. New York, NY: American Society of Civil Engineers, Hydraulics Division, 1956-.
- Journal of the Institution of Engineers. India. Environmental Engineering Division. Calcutta: Institution of Engineers.


- Journal of the Water Resources Planning and Management Division. New York, NY: American Society of Civil Engineers, Water Resources Planning and Management Division, 1976-.
- Land Use Land Cover Maps, L-Ser. Land Use and Land Cover Maps, L-Series. U. S. Geological Survey, Reston, Virginia.
- Lapidary Journal, San Diego, CA: Lapidary Journal, Inc., 1947-.
- Marine Mining, New York, NY: Crane, Russak and Company, 1977-.
- Mining Engineering, Littleton, CO: Society of Mining Engineers of AIME, 1949-.
- Miscellaneous Series Publication Botanical Society of America. [s. 1.]: Botanical Society of America.
- Open-File Report (United States Geological Survey, 1978). Reston, VA: U. S. Geological Survey.
- Proceedings Soil Science Society of America.

 Madison, WI: Soil Science Society of America,
 1936-.
- Proceedings Symposium on Rock Mechanics. New York, NY: American Institute of Mining, Metallurgical and Petroleum Engineers.
- Proceedings of the Annual Highway Geology Symposium. Atlanta, GA: Highway Geology Symposium.
- Proceedings of the Annual William T. Pecora Memorial Symposium on Remote Sensing. [s. l.: s. n.], 1975-.
- Proceedings of the Indiana Academy of Science. Indianapolis, IN: Indiana Academy of Science, 1891-
- Quaternary Research (New York). New York, NY: Academic Press, 1970-.
- Radiocarbon, New Haven, CT: The American Journal of Science.
- Report California Water Resources Center.

 Davis, CA: Dffice of the Director, California
 Water Resources Center, University of
 California, 1975-.
- Report of Investigation Illinois State Water Survey. Urbana, IL: Illinois State Water Survey.
- Reports of Investigations Illinois State Museum, Springfield, IL: Illinois State Museum, 1948-.
- Rock & Gem. Encino, CA: Behn-Miller Publishers, Inc., 1974-.

- Rocks and Minerals. Washington, DC: Heldref Publications.
- Soil Science: Baltimore, MD: The Williams & Wilkins Company, 1916-.
- Soil Science Society of America Journal.

 Madison, WI: Soil Science Society of America,
 1976-
- Special Publication Kentucky Geological Survey. Lexington, KY: Kentucky Geological Survey, 1953-.
- Special Report Water Resources Center, University of Illinois at Urbana-Champaign. Urbana, IL: Water Resources Center, University of Illinois at Urbana-Champaign.
- SPEJ. Society of Petroleum Engineers Journal.
 Dallas, TX: Society of Petroleum Engineers,
 1961-.
- Systematics Association Special Volume. London New York: Academic Press for the Systematics Association. 1968-.
- Tectonics. Washington, DC: American Geophysical Union, 1982-.
- Trace Substances in Environmental Health.
 Columbia, MO: University of Missouri-Columbia, 1968-.
- Transactions of the American Institute of Mining, Metallurgical, and Petroleum Engineers Incorporated. New York, NY: American Institute of Mining, Metallurgical, and Petroleum Engineers.
- Transactions of the Illinois State Academy of Science. Springfield, IL: Illinois State Academy of Science.
- Transactions of the Kansas Academy of Science.
 Lawrence, KS: Kansas Academy of Science,
 1903-.
- U. S. Geol. Surv., Misc. Field Stud. Map. U. S. Geological Survey, Miscellaneous Field Studies Map. Reston, Virginia.
- University of Louisville Studies in Paleontology and Stratigraphy. Louisville, KY: University of Louisville.
- Water-Resources Investigations. [Reston, VA]: U. S. Geological Survey, 1972-.
- Water Resources Research, Washington, DC: American Geophysical Union, 1965-.
- Water Science and Technology. Oxford-New York: Pergamon Press.



BIBLIOGRAPHY AND INDEX OF ILLINOIS GEOLOGY

BIBLIOGRAPHY

- Alexander, John D. see Krishnan, P.
- Algermissen, S. T. see Stover, C. W.
- Anderson, Raymond R. Tri-State field
 conference: Iowa Geology, No. 4, p. 20-21,
 illus., January 1979.
- Anderson, T. C.; and Lukas, R. G.
 Preconsolidation pressure predicted using S/u_/- rho ratio: *in* Laboratory shear strength of soil (Yong, R. N., editor; et al.), ASTM Special Technical Publication = American Society for Testing and Materials Special Technical Publication, No. 740, p. 502-515, illus. (incl. 3 tables), 12 ref., 1981.
- Anonymous. Physiographic divisions of Illinois: Ill. State Geol. Surv., Urbana, IL, United States, 1 sheet, physiogr. map 1:2,534,400, 1970.
- Anonymous. Index of surface-water records to September 30, 1970; Part 5, Hudson Bay and upper Mississippi River basins: Geological Survey Circular, No. 655, 65 p., 1 table, sketch map, 1971.
- Anonymous. Index of surface-water records to September 30, 1970; Part 3, Ohio River basin: Geological Survey Circular, No. 653, 71 p., 1 table, sketch map, 1971.
- Anonymous. Urban geology of America; Peoria, Illinois: Earth Science, Vol. 28, No. 5, p. 240, October 1975.
- Anonymous. Illinois [abstr.]: in Geological Survey research 1981, Geological Survey Professional Paper, No. 1275, p. 94, 1981 [1982].
- Anonymous. Sediment transport and water quality during urban development in Illinois [abstr.]: Geological Survey Professional Paper, No. 1275, p. 175, 1981 [1982].
- Anonymous. Sobio in new U.S. Steel coal deal: Financial Times, No. 28443, p. 1, 1981.
- Arihood, L. D. see Lapham, W. W.
- Artiola, J.; and Fuller, W. H. Limestone liner for landfill leachates containing beryllium,

- cadmium, iron, nickel, and zinc: Soil Science, Vol. 129, No. 3, p. 167-179, illus. (incl. 5 tables), 33 ref., March 1980.
- Ault, Curtis H. see Sullivan, Dan M.
- Avila, John. Regional setting of the Cambro-Ordovician in the Illinois Basin: in Proceedings of the technical sessions, Kentucky Oil and Gas Association thirty-eighth annual meeting (Luther, Margaret K., editor), Special Publication Kentucky Geological Survey, No. 3, p. 60-76, sects., sketch maps, 7 ref., 1981.
- Baker, Clyde N. Jr. see Bushell, Ted D.
- Barcelona, Michael J. Chemical characteristics of lake sediments: in Proceedings of a round table on reclaiming and managing lakes in Illinois (Keasler, Linda, editor), Special Report Water Resources Center, University of Illinois at Urbana-Champaign, No. 12, p. 10-20, illus. (incl. 1 table, sect., sketch map), February 1981.
- Barcelona, Michael J. see also Naymik, Thomas G
- Bardack, David; and Richardson, Eugene S., Jr.
 New agnathous fishes from the Pennsylvanian of
 Illinois: Fieldiana: Geology, Vol. 33, No.
 26, p. 489-510, 1 table, 8 ref., June 23,
 1977. Pipiscius zangerli, Gilpichthys greeni.
- Barrows, Mary H.; Cluff, Robert M.; and Harvey, Richard D. Petrology and maturation of dispersed organic matter in the New Albany Shale Group of the Illinois Basin [abstr.]: in Energy for the eighties; a joint DOE/EGSP-ES/AAPG symposium (Woodfork, Larry O., chairperson; et al.), U. S. Dep. Energy, Washington, DC, United States, Am. Assoc. Pet. Geol., Tulsa, OK, United States, p. 9, 218 anals., 1979.
- Batra, R. C. see Keith, H. D.
- Bauer, Robert A.; and DeMaris, Philip J.
 Geologic investigation of roof and floor
 strata; longwall demonstration, Old Ben Mine
 No. 24; final technical report; Part 1: 49
 p., illus (incl. 2 tables), 26 ref., April
 1982. (Rep. No. FE/9007-1) available from:
 Ill. State Geol. Surv., Champaign, IL, United
 States.

- Bauer, Robert A. see also DuMontelle, Paul B.
- Baxter, James W.; and Bradbury, J. C.
 Bertrandite at Hicks Dome, Hardin County,
 Illinois: Transactions of the Illinois State
 Academy of Science, Vol. 73, No. 1, p. 1-13,
 illus. (incl. 5 anals., 5 tables, 1 plates,
 geol. sketch maps), 20 ref., 1980.
- Baxter, James W. see also Goodwin, Jonathan H.
- Beard, J. G. see Kepferle, R. C.
- Bengal, Lawrence E. see Jacobson, Russell J.
- Benson, Curtis R. see Sasman, Robert T.
- Berg, R. C. Use of stepwise discriminant analysis to assess soil genesis in a youthful sandy environment: Soil Science, Vol. 129, No. 6, p. 353-365, 8 tables, sketch maps, 20 ref., June 1980.
- Bhagwat, Subhash; and Collias, Theodore J. The future competitive position of coal from the Illinois Basin: Illinois Mineral Note, No. 81, 25 p., illus. (incl. 20 tables, sketch maps), 13 ref., July 1981.
- Bhowmik, Nani G. Hydraulics of flow in the Kaskaskia River, Illinois: Report of Investigation - Illinois State Water Survey, No. 91, 116 p., illus. (incl. 13 tables, sects., sketch maps), 38 ref., 1979.
- Bhowmik, Nani G.; and Bonini, Allen P. An historical review of the Kankakee River basin development: Transactions of the Illinois State Academy of Science, Vol. 74, No. 1-2, p. 203-216, sketch maps, 19 ref., 1981.
- Bhowmik, Nani G. see also Ivens, J. Loreena
- Blacic, J. D.; Halleck, P. H.; D'Onfro, P.; et al. Thermomechanical properties of Galesville Sandstone: In Mechanical behavior of crustal rocks; the Handin volume (Carter, Neville L., editor; et al.), Geophysical Monograph, No. 24. p. 153-159, illus. (incl. 2 tables), 10 ref., 1981.
- Boast, Charles W. see Indorante, Sam J.
- Boes, R. see Weaver, L.
- Bogan, Arthur E. see Parmalee, Paul W.
- Boland, D. H. P. see Schaeffer, David J.
- Bonini, Allen P. see Bhowmik, Nani G.
- Brabets, T. P. (investigator). Surface-mine
 hydrology, Illinois [abstr.]: Geological
 Survey Professional Paper, No. 1275, p. 226,
 1981.
- Bradbury, J. C. see Baxter, James W
- Bradford, Susan C. see DuMontelle, Paul E.

- Braile, L. W.; Keller, G. R.; Hinze, W. J.; et al. An ancient rift complex and its relation to contemporary seismicity in the New Madrid seismic zone: Tectonics, Vol. 1, No. 2, p. 225-237, illus. (incl. sketch maps), 45 ref., April 1982,
- Brigham, Allison R. see Ivens, J. Loreena
- Brill, E. Downey, Jr. see Hopkins, Lewis D.
- Bristol, Hubert M. see Nelson, W. John
- Brown, F. W. see Hatcher, P. G.
- Brugam, Richard B.; and Carlson, Mark A.
 Lead-210 analyses of sediment accumulation rates in five southern Illinois surface mine lakes: in Proceedings, 1981 symposium on surface mining hydrology, sedimentology, and reclamation (Graves, D. H., chairperson), p. 195-199, illus. (incl. 3 tables), 11 ref., December 1981. (Rep. No. UKY BU126) available from: Univ. Ky., Coll. Eng., Lexington, KY, United States.
- Bucek, Milena F. Sedimentation ponds and their impact on water quality: in Proceedings, 1981 symposium on surface mining hydrology, sedimentology, and reclamation (Graves, D. H., chairperson), p. 345-354, illus. (incl. 7 tables), December 1981. (Rep. No. UKY BU126) available from: Univ. Ky., Coll. Eng., Lexington, KY, United States.
- Burris, Charles B.; Morse, Walter J.; and Naymik, Thomas G. Assessment of a regional aquifer in central Illinois: Cooperative Groundwater Report. Illinois, State Water Survey, Vol. 6, 79 p., illus. (incl. 8 tables, sects., geol. sketch map), 32 ref., 1981.
- Buschbach, T. C. New Madrid seismotectonic study; activities during fiscal year 1979: 143 p., illus. (incl. tables, sketch maps), 11 ref., March 1980. (Rep. No. NUREG/CR-0977) available from: NTIS, Springfield, VA, United States. Individual papers are cited separately.
- Bushell, Ted D.; Baker, Clyde N. Jr.; Horvath, R. G.; et al. Caissons socketed in sound mica schist; discussions and closure: Journal of the Geotecnnical Engineering Division, Vol. 108, No. GT7, p. 988-994, illus., 7 ref., July 1982. For reg. to orig. artic. by Koutsoftas, D. C., see J. Geotech. Eng. Div., Proc. Am. Soc. Civ. Eng., Vol. 107, No. GT6, June 1981.
- Butler, B. J. see Krishnan, P.
- Carlson, Mark A. see Brugam, Richard B.
- Carnaghi, Gary Louis. The Kankakee Flood and the origin of the Parkland Sand, northeastern Illinois: Master's, 1979, Univ. of Iowa, Iowa City, IA.
- Carozzi, A. V. see Rich, D. W.

- Carpenter, G. L. see Lindau, Robert D.
- -- see van den Berg, Jacob
- Carr, C. see Leith, C. J.
- Cartwright, Keros see Kempton, John P.
- Catt, Paul E. see Siefker, Joseph R.
- Chou, S. F. J. see Griffin, R. A.
- Chugh, Y. P.; Okunola, A.; and Hall, M.
 Moisture absorption and swelling behavior of
 the Dykersburg Shale: Transactions of the
 American Institute of Mining, Metallurgical,
 and Petroleum Engineers Incorporated, Vol.
 268, p. 1808-1812, illus. (incl. 2 tables), 11
 ref., 1980 [1981]. AIME annual meeting, Las
 Vegas, Nev., Feb. 1980.
- Chugh, Yoginder P.; and Missavage, Roger A.
 Effects of moisture on strata control in coal
 mines: Eng. Geol., Vol. 17, No. 4, p.
 241-255, illus. (incl. 5 tables), 27 ref.,
 November 1981.
- Clarke, Robert P. see Schaeffer, David J.
- Clemence, S. P.; and Pool, J. M. Model studies of induced slope failures for strip mine reclamation: Congres International Association International de Geologie de l'Ingenieur = International Congress International Association of Engineering Geology, No. 3, Special sessions, p. 43-53, illus. (incl. 5 tables), 12 ref., 1978.
- Clemence, S. P.; and Westphal, J. A. The response of the Middle Mississippi to human presence; 1821-1974: Congres International Association International de Geologie de l'Ingenieur = International Congress International Association of Engineering Geology, No. 3, Seccion 1, Volumen 2, p. 201-211, illus. (incl. 1 table, sketch maps), 7 ref., 1978.
- Cluff, R. M. see Stevenson, D. L.
- Cluff, Robert M.; and Dickerson, Donald R. Natural gas potential of the New Albany Shale Group (Devonian-Mississippian) in southeastern Illinois: SPEJ. Society of Petroleum Engineers Journal, Vol. 22, No. 2, p. 291-300, illus. (incl. 1 table, sketch maps), 16 ref., April 1982.
- Cluff, Robert M. (organizer); Lineback, Jerry A. (organizer); Lloyd, R. Michael; et al. Middle Mississippian carbonates of the Illinois Basin; a seminar and core workshop: Apr. 23-24, 1981, Mount Vernon, IL, United States. Ill. Geol. Surv., Mount Vernon, IL, United States, 88 p., illus. (incl. sects., strat. cols., block diags., sketch maps), 31 ref., April 1981.
- Cluff, Robert M. see also Barrows, Mary H

- -- see also Nuhfer, Edward B.
- Cobb, James C.; and Fraser, Gordon S.

 Application of sedimentology to development of sand and gravel resources in McHenry and Kane counties, northeastern Illinois: Illinois Mineral Note, No. 82, 17 p., illus. (incl. sketch maps), 8 ref., December 1981.
- Cobb, James C. see also Fraser, Gordon S.
- Cobb, James Collins. Geology and geochemistry of sphalerite in coal: 220 p., Doctoral, 1981, Univ. of Illinois, Urbana, IL. available from: Univ. Microfilms.
- Coleman, Dennis D. Illinois State Geological Survey radiocarbon dates V: Radiocarbon, Vol. 16, No. 1, p. 105-117, 7 ref., 1974.
- Coleman, Dennis D.; and Liu, Chao Li. Illinois State Geological Survey radiocarbon dates VI: Radiocarbon, Vol. 17, No. 2, p. 160-173, 7 ref., 1975.
- Coleman, Dennis D. see also Liu, Chao Li
- Collias, Theodore J. see Bhagwat, Subhash
- Collinson, Charles. Devonian-Mississippian biostratigraphy of northeastern Missouri and western Illinois: Ill. State Geol. Surv., Ill., United States, Vol. 3, 23 p., illus. (incl. sects.), August 1969. Field trip No. 3 of the North Am. Paleontol. Conv. held on Sept. 3-4, 1969.
- Combs, S. M.; Dowdy, R. H.; Gupta, S. C.; et al. Chemical properties and mineralogical characteristics of selected dredged material: Journal of Environmental Quality, Vol. 11, No. 2, p. 255-261, illus., 41 ref., June 1982.
- Conkin, Barbara M. see Conkin, James E.
- Conkin, James E.; and Conkin, Barbara M. Early Mississippian (Kinderhookian) smaller foraminifera from the McCraney Limestone of Missouri and Illinois: University of Louisville Studies in Paleontology and Stratigraphy, No. 15, 39 p., illus. (incl. 33 tables, 3 plates, sketch map), 24 ref., 1981.
- Conroy, P. J. see Keith, H. D.
- Cook, James R. see Sargent, Kenneth A.
- Cronauer, D. C.; Ruberto, R. G.; and Young, D. C. Liquefaction of Kentucky and Illinois coals in a batch microreactor [abstr.]: in Chemistry and physics of coal utilization, 1980 (Copper, Bernard R., editor; et al.), A. I. P. Conference Proceedings, No. 70, p. 468, 1981. Topical conference of the American Physical Society.
- Dancer, W. S. see McSweeney, K.
- Daniels, J. J.; Scott, J. H.; and Olhoeft, G. R. Geophysical well logs for drill hole UPH-3.

Stephenson County, Illinois: Dpen-File Report (United States Geological Survey. 1978), No. 81-0237, 7 p., 1981. available from: U. S. Geol. Surv., Dpen-File Serv. Sect., West. Distrib. Branch, Denver, CD, United States.

Davis, Anthony M. see Whittecar, G. Richard

Debuchananne, G. D. see Stevens, P. R.

DeMaris, Philip J. see Bauer, Robert A.

Dickerson, Donald R. see Cluff, Robert M.

Dimichele, William A.; and Phillips, Tom L.
Stratigraphic-geographic patterns of change in Pennsylvanian coal-swamp vegetation [abstr.]:
in Abstracts of papers to be presented at the meetings of the Botanical Society of America and affiliated groups at Indiana University (Heimsch, Charles, leader), Miscellaneous Series Publication - Botanical Society of America, No. 160, p. 44, 1981.

DiMichele, William A. see also Phillips, Tom L.

D'Onfro, P. see Blacic, J. D.

Dowdy, R. H. see Combs. S. M.

DuMontelle, Paul B.; Bradford, Susan C.; Bauer, Robert A.; et al. Mine subsidence in Illinois; facts for the homeowner considering insurance: Environmental Geology Notes, Vol. 99, 24 p., illus. (incl. sect., strat. col., sketch map), 7 ref., August 1981.

Dyhouse, Gary R. Sediment analyses for urbanizing watersheds: Journal of the Hydraulics Division, Vol. 108, No. HY3, p. 399-418, illus. (incl. sketch map), 9 ref., March 1982.

Edkins, John E. see Krothe, Noel C.

Eisel, Leo M. The national ground water picture: in Proceedings of the Thirteenth biennial conference on ground water (Anonymous), Report - California Water Resources Center, No. 53, p. 33-38, November 1981.

Elyn, Jaclyn Rendall see van den Berg, Jacob

Erickson, J. R. see Dlimpio, J. C.

Fay, William M. see Sargent, Kenneth A.

Fehrenbacher, J. B. see Hassett, J. J.

-- see Sharma, A. K.

-- see Snarski, R. R.

Fitzgerald, K. K. see Zuehls, E. E.

Flemal, Ronald C. see Springer, James Warren

Foster, J. B. see Olimpio, J. C.

Foster, James B. Sheffield, Illinois: in U.S. Geological Survey research in radioactive waste disposal; fiscal year 1979 (Schneider, Robert; et al.), Geological Survey Circular, No. 847, p. 60-61, 1982.

Francis, Carl A. Fluorite and associated minerals from South Illinois; the Rex and Julie Bannister Collection: Rocks and Minerals, Vol. 57, No. 2, p. 63-71, illus. (incl. 4 plates, sketch maps), 12 ref., April 1982.

Frank, Thomas D. A comprehensive inventory of Illinois stream characteristics: in Remote sensing; an input to geographic information systems in the 1980's (Richason, Benjamin F., Jr., editor), Proceedings of the Annual William T. Pecora Memorial Symposium on Remote Sensing, No. 6, p. 393-401, illus. (incl. 2 tables), 9 ref., 1981.

Fraser, Gordon S.; and Cobb, James C. Late Wisconsinan proglacial sedimentation along the West Chicago Moraine in northeastern Illinois: Journal of Sedimentary Petrology, Vol. 52, No. 2, p. 473-491, illus. (incl. 1 table, sketch maps), 51 ref., June 1982.

Fraser, Gordon S. see also Cobb, James C.

Fraser, H. L.; Hsieh, K. C.; and Twigg, M. E. Analytical transmission electron microscopy in minerals processing: in Process mineralogy; extractive metallurgy, mineral exploration, energy resources (Hausen, Donald M., editor; et al.), Am. Inst. Min. and Metall., New York, NY, United States, p. 89-105. 1 table. 30 ref., 1981. 110th AIME annual meeting, TMS-AIME Process Mineralogy Committee.

Fraunfelter, George H. Megafossil zonation of the Lingle and St. Laurent limestones (Middle Devonian) of southern Illinois and southeastern Missouri: Transactions of the Illinois State Academy of Science, Vol. 73, No. 3, p. 74-83, illus. (incl. strat. col., sketch maps), 48 ref., 1980.

Frest, T. J.; and Strimple, Harrell L. New Manicrinidae (Crinoidea, Inadunata, Dendrocrinina) from the Silurian of Illinois and Indiana: Journal of Paleontology, Vol. 56, No. 3, p. 720-728, 1 table, 1 plate, 22 ref., May 1982.

Frost, R. R.; and Griffin, R. A. Effect of pH on adsorption of arsenic and selenium from landfill leachate by clay minerals: in Proceedings of the 41st annual meeting, Soil Science Society of America (Stewart, B. A., editor), Soil Science Society of America Journal, Vol. 41, No. 1, p. 53-57, illus. (incl. 1 table), 18 ref., February 1977.

Frye, J. C. see Willman, H. B.

Frye, John C. see Runge, E. C. A.

- Fuller, W. H. see Artiola, J.
- Galloway, D. L. (investigator). Ground-water
 flow effects from strip mining in Illinois
 [abstr.]: Geological Survey Professional
 Paper, No. 1275, p. 226, 1981.
- Garklavs, George see Graf, J. B.
- Gast, R. G. see Combs, S. M.
- Geodata International. Aerial radiometric and magnetic survey, Quincy National Topographic Map, Illinois/Missouri; New York-Illinois Project: variously paginated, 7 tables, geol. map 1:500,000, geophys. surv. maps 1:500,000, 1981. (Rep. No. GJBX-27-82) available from: U. S. Dep. Energy, Grand Junction Off., Grand Junction, CO, United States. National Uranium Resource Evaluation Program; includes microfiche.
- Geodata International. Aerial radiometric and magnetic survey, St. Louis National Topographic Map, Illinois/Missouri; New York-Illinois Project: variously paginated, illus. (incl. 7 tables; geol. map 1:500,000; geophys. surv. maps 1:500,000), 1981. (Rep. No. GJBX-26-82) available from: U. S. Dep. Energy, Grand Junction Off., Grand Junction, CO, United States. National Uranium Resource Evaluation Program; includes microfiche.
- Geodata International. Aerial radiometric and magnetic survey, Burlington National Topographic Map, Illinois/Iowa/Missouri; New York-Illinois Project: unpaginated, illus. (incl. tables, geol. sketch maps), 18 ref., 1981. (Rep. No. GuBX-2882) available from: Geodata Int., Dallas, TX, United States. Final report; prep. for U. S. Dep. Energy.
- Gibb, James P.; Schuller, Rudolph M.; and Griffin, Robert A. Procedures for the collection of representative water quality data from monitoring wells: Cooperative Groundwater Report. Illinois, State Water Survey, No. 7, 61 p., illus. (incl. 10 tables), 27 ref., 1981.
- Gibb, James P. see also Sasman, Robert T.
- Gilkeson, Robert H.; and Holtzman, Richard B. 226Ra and 228Ra in ground water of the Cambrian-Ordovician aquifer system in northern Illinois [abstr.]: In Proceedings of University of Missouri's 15th annual conference on trace substances in environmental health (Hemphill, Delbert D., editor), Trace Substances in Environmental Health, No. 15, p. 86, June 1981.
- Gilmore, A. R.; and Matis, D. S. Effects of past agricultural practices on the soil-phosphorus system and growth of planted pines: Soil Science, Vol. 131, No. 5, p. 313-319, 3 tables, 24 ref., May 1981.
- Goldman, Barbara Ellen. The extent of stream disequilibrium in northern Illinois:

- Master's, 1981, Northern Illinois Univ., De Kalb, IL.
- Goodwin; Jonathan H.; and Baxter, James W.
 High-calcium, high-reflectance limestone
 resources of Illinois: in Symposium on
 industrial minerals of the upper Midwest
 (Carr, Donald D., editor; et al.), Geological
 Society of America Bulletin, Vol. 92, No. 9,
 p. I 621-I 628, illus. (incl. 1 table, geol.
 sketch map), 21 ref., September 1981.
- Graf, J. B.; Garklavs, George; and Oberg, K. A. A technique for estimating time of concentration and storage coefficient values for Illinois streams: Water-Resources Investigations, WRI 82-22, 16 p., 1982. (Rep. No. PB-82 218 793) available from: NTIS, Springfield, VA, United States.
- Graf, J. B. (investigator). Longitudinal
 stream-dispersion measurements [abstr.]:
 Geological Survey Professional Paper, No.
 1275, p. 193, 1981 [1982].
- Grandt, Alten F. Problems in reclaiming farmland in Illinois: Mining Engineering, Vol. 33, No. 9, p. 1347-1351, illus. (incl. 4 tables), 11 ref., September 1981.
- Grant, N. K. see Kessen, K. M.
- Grant, Ulyses Simpson, III. The effect of the National Environmental Education Act on secondary and elementary schools in two mid-western states: 204 p., Doctoral, 1981, Univ. of Michigan, Ann Arbor, MI. available from: Univ. Microfilms.
- Gregg, D. W. see Hassett, J. J.
- Griffin, R. A.; and Chou, S. F. J. Attenuation of polybrominated biphenyls and hexachlorobenzene by earth materials: Environmental Geology Notes, No. 87, 53 p., illus. (incl. 22 anals., 2 tables), 68 ref., July 1980.
- Griffin, R. A. see also Frost, R. R.
- Griffin, Robert A. see Gibb, James P.
- -- see Schuller, Rudolph M.
- Grimes, Walter W. Geotechnical investigation for the Des Plaines River system tunnels and shafts: in Proceedings, 28th annual highway geology symposium (Anonymous), Proceedings of the Annual Highway Geology Symposium, No. 28, p. 83-95, illus. (incl. sketch map, strat. col.), 12 ref., 1977.
- Gross, David L. Governmental responses to the problem of sedimentation [abstr.]: Int. Geol. Congr. Abstr.--Congr. Geol. Int., Resumes, No. 26, Vol. 3, p. 1287, 1980.
- Gross, David L. see also Ivens, J. Loreena

Grundl, Timothy J. A stable-isotopic view of the Cambro-Ordovician aquifer system in northern Illinois: Master's, 1980, Northern Illinois Univ., De Kalb, IL.

Gruner, Dennis B.; and Hood, William C.
Geochemistry of drainage from a coal refuse pile, Pyramid Mine, Perry County, Illinois: in Proceedings, 1981 symposium on surface mining hydrology, sedimentology, and reclamation (Graves, D. H., chairperson), p. 355-357, 3 tables, 4 ref., Oecember 1981. (Rep. No. UKY BU126) available from: Univ. Ky., Coll. Eng., Lexington, KY, United States.

Gum, Cecil see Cluff, Robert M.

Gupta, S. C. see Combs, S. M.

Habermann, Gail M.; and Hole, Francis D.
Soilscape analysis in terms of pedogeomorphic fabric; an explanatory study: in Proceedings of the 44th annual meeting, Soil Science Society of America (Larson, W. E., president), Soil Science Society of America Journal, Vol. 44, No. 2, p. 336-340, illus. (incl. 2 tables, sketch map), 23 ref., April 1980. Dep. Geogr., Univ. Wis.; Contrib.

Hagerty, D. J.; Spoor, M. F.; and Ullrich, C. R. Bank failure and erosion of the Ohio River: Eng. Geol., Vol. 17, No. 3, p. 141-158, illus. (incl. 3 tables), 6 ref., October 1981.

Hall, M. see Chugh, Y. P.

Halleck, P. H. see Blacic, J. O.

Hamilton, Robert M.; and Russ, David P.
Seismotectonics of the New Madrid region: in
Proceedings of Conference XIII; Evaluation of
regional seismic hazards and risk (Hays,
Walter W., editor), Open-File Report (United
States Geological Survey. 1978), No. 81-0437,
p. 55-73, illus. (incl. sketch maps), 24 ref.,
1981. available from: U. S. Geol. Surv.,
Open-File Serv. Sect., West. Distrib. Branch,
Denver, CO, United States.

Hansel, Ardith K. see Reinertsen, David L.

Harrison, Wyman; and Van Luik, Abraham.
Suitability of dredged material for
reclamation of surface-mined land; the Ottawa,
Illinois, Demonstration Project: ANL/ES Argonne National Laboratory, No. 73, 126 p.,
illus. (incl. tables), 48 ref., December 1979.
available from: NTIS, Springfield, VA, United
States. Final report.

Harvey, Richard D. see Barrows, Mary H.

Hassett, J. J.; Gregg, D. W.; and Fehrenbacher, J. B. Formation of calcium carbonate concretions in natric horizons of Illinois soils: Soil Science, Vol. 122, No. 4, p. 202-205, illus. (incl. 2 tables), 9 ref., October 1976.

Hatcher, P. G.; Lyons, P. C.; Brown, F. W. (investigators); et al. Coalification of tissues in a coal ball from the Illinois basin [abstr.]: Geological Survey Professional Paper (Washington), No. 1275, p. 31, 1981 [1982].

Healy, R. W. see Olimpio, J. C.

Heigold, Paul C. see Kempton, John P.

Hempen, G. L.; Kloisterman, M. J.; Moore, B. H.; et al. Zonation of central U.S. earthquake sources: in International conference on recent advances in geotechnical earthquake engineering and soil dynamics; Vol. I (Prakash, Shamsher, editor), Univ. Mo. at Rolla, Rolla, MO, United States, p. 541-544, sketch map, 5 ref., 1981.

Hempen, Gregory L.; and Navin, Michael J.
Explorations for the pile founded Lock & Dam
No. 26 replacement [abstr.]: in AEG 25th
annual meeting (Crepeau, P. M., chairperson;
et al.), Annual Meeting - Association of
Engineering Geologists, No. 25, p. 45, 1982.

Herrmann, Robert B. Preliminary results of microearthquake studies in the central Mississippi Valley: in Proceedings of Conference XIII; Evaluation of regional seismic hazards and risk (Hays, Walter W., editor), Open-File Report (United States Geological Survey, 1978), No. 81-0437, p. 30-54, illus. (incl. sketch maps), 2 ref., 1981, available from: U. S. Geol. Surv., Open-File Serv. Sect., West. Distrib. Branch, Denver. CO. United States.

High Life Helicopters; and QEB. Airborne gamma-ray spectrometer and magnetometer survey; Peoria, Oecater, Belleville quadrangles (IL.); final report: variously paginated, illus., 1981. (Rep. No. GJBX-241-81) available from: U. S. Dep. Energy, Grand Junction Off., Grand Junction, CO, United States. National Uranium Resource Evaluation Program; includes microfiche; in several volumes.

Hill, James J.; and Tuchman, Robert J. The mineral industry of Illinois: U. S. Bur. Mines, United States, 12 p., illus., 198?. Preprint from Minerals yearbook, 1980, U. S. Bur. Mines.

Hinze, W. J. see Braile, L. W.

Hole, Francis D. see Habermann, Gail M.

Holtzman, Richard B. see Gilkeson, Robert H.

Hood, William C. see Gruner, Dennis B.

Hopkins, Lewis D.; Brill, E. Downey, Jr.; Kurtz, Kenneth B.; et al. Analyzing floodplain policies using an interdependent land use allocation model: Water Resources Research, Vol. 17, No. 3, p. 469-477, 2 tables, sketch maps, 22 ref., June 1981.

Horvath, R. G. see Bushell, Ted D.

Hsieh, K. C. see Fraser, H. L.

Huang, Scott Lin. Swelling behavior of Illinois coal shales: 209 p., Doctoral, 1981, Univ. of Missouri, Rolla, MO. available from: Univ. Microfilms.

Hummel, John W. see Krishnan, P.

- Illinois Institute of Natural Resources, Environmental Management Division. Illinois Institute of Natural Resources project list, January 1, 1981: Document - Illinois Institute of Natural Resources, No. 81/O1, 91 p., 91 ref., January 1981. Project abstracts for fiscal years 1978, 1979 and 1980.
- Indiana University, School of Public and
 Environmental Affairs. Permit requirements
 for energy and other natural resources for the
 State of Illinois: Open-File Report (United
 States Geological Survey, 1978), No. 81-1257,
 72 p., 1981. available from: U. S. Geol.
 Survey, Open-File Serv. Sect., West. Distrib.
 Branch, Denver, CO, United States.
- Indorante, S. J.; and Jansen, I. J. Soil
 variability on surface-mined and undisturbed
 land in southern Illinois: in Proceedings of
 the 45th annual meeting, Soil Science Society
 of America (Stewart, B. A., president), Soil
 Science Society of America Journal, Vol. 45,
 No. 3, p. 564-568, 4 tables, 9 ref., 1981.
 Univ. Ill., Dep. Agron.; Contrib.
- Indorante, Sam J.; Jansen, Ivan J.; and Boast,
 Charles W. Surface mining and reclamation;
 initial changes in soil character: Journal of
 Soil and Water Conservation, Vol. 36, No. 6,
 p. 347-350, 1 anal., 1 table, 12 ref.,
 December 1981.
- Ivens, J. Loreena; Bhowmik, Nani G.; Brigham, Allison R.; et al. The Kankakee River yesterday and today: ISWS Miscellaneous Publication, Vol. 60, 24 p., illus. (incl. geol. sketch map), 1981.
- Jacobson, Russell J.; and Bengal, Lawrence E.
 Strippable coal resources of Illinois; Part 7,
 Vermilion and Edgar counties: Circular Illinois State Geological Survey, Vol. 521, 24
 p., 7 tables, strat. cols., sketch maps, econ.
 geol. maps 1:133,333, 1981.

Jansen, I. J. see Indorante, S. J.

-- see McSweeney, K.

-- see Snarski, R. R.

Jansen, Ivan J. see Indorante, Sam J.

Johnson, Ralph G. see Thompson, Ida

Johnston, Arch C. On the use of the frequency-magnitude relation in earthquake risk assessment: *in* Proceedings of

Earthquakes and earthquake engineering; the eastern United States; two volumes (Beavers, James E., chairperson; et al.), Ann Arbor Sci. Publ., Ann Arbor, MI, United States, p. 161-181, illus. (incl. 1 table, sketch maps), 44 ref., 1981. Assessing the hazard; evaluating the risk.

Jollie, Malcolm see Kolata, Dennis R.

Jones, B. A., Jr. see Sharma, A. K.

Jones, Bob. Aragonite; for a common mineral, it's amazingly scarce: Rock & Gem, Vol. 11, No. 10, p. 40-41, 44-46, 77-79, illus., October 1981.

Jones, Robert L. see Omueti, J. A. I.

- Kahle, R.; and Rowlands, J. Evaluation of trench subsidence and stabilization at Sheffield low-level radioactive waste disposal facility, Sheffield, Illinois; final report; October 15, 1980 March 30, 1981: 177 p., illus. (incl. 14 tables, sketch maps), May 1981. (Rep. No. NUREG/CR-2101) available from: NTIS, Springfield, VA, United States. Includes 6 sheets charting subsidence.
- Kean, William F. Paleomagnetism of the Late Ordovician Neda iron ore from Wisconsin, Iowa and Illinois: Geophysical Research Letters, Vol. 8, No. 8, p. 880-882, illus. (incl. 1 table, sketch map), 8 ref., August 1981.
- Kearney, Michael S. Photometric detection of soil moisture using color and color infrared films: in Remote sensing of earth resources (Shahrokhi, F., editor), Annual Remote Sensing of Earth Resources Conference, No. 5, Vol. 5, p. 435-451, illus., 12 ref., 1977.
- Keifer, Clint J. The Chicago region's valuable water resources; closure: Journal of the Water Resources Planning and Management Division, Vol. 108, No. WR1, p. 161-162, March 1982. For reference to original article by Keifer, C. J. see J. Water Resour, Plann. Manage, Div., Proc. Am. Soc. Civ. Eng., Vol. 107, July 1980.
- Keith, H. D.; Batra, R. C.; and Conroy, P. J. Finite element analysis of a longwall mine: in The state of the art in rock mechanics (Summers, David A., chairperson), Proceedings Symposium on Rock Mechanics, No. 21, p. 9-15, illus. (incl. 1 table), 3 ref., September 1980.

Keller, G. R. see Braile, L. W.

- Kempton, John P. Three-dimensional geologic mapping for environmental studies in Illinois: Environmental Geology Notes, No. 100, 43 p., illus. (incl. geol. sketch maps), 50 ref., October 1981.
- Kempton, John P.; Ringler, Robert W.; Heigold, Paul C.; et al. Ground-water resources of northern Vermilion County, Illinois:

- Environmental Geology Notes, No. 101, 36 p., illus. (incl. 3 tables, sects., chart, strat. col., geol. sketch map), 16 ref., October 1981.
- Kenney, T. C. see Bushell, Ted D.
- Kepferle, R. C.; and Beard, J. G. (investigators). Distribution of Devonian algae, Foerstia, in the Appalachian and Illinois basins [abstr.]: Geological Survey Professional Paper, No. 1275, p. 59, 1981 [1982].
- Kessen, K. M.; Woodruff, M. S.; and Grant, N. K. Gangue mineral /87_Sr//86_Sr ratios and the origin of mississippi valley-type mineralization: Economic Geology and the Bulletin of the Society of Economic Geologists, Vol. 76, No. 4, p. 913-920, illus. (incl. 90 anals., 1 table, sketch map), 31 ref., July 1981.
- Kettles, Inez M. Till stratigraphy of the Vandalia-Effingham-Marshall region, East-central Illinois: Master's, 1980, Univ. of Illinois, Urbana, IL.
- Killey, Myrna M. Ancient dust storms in Illinois: Bulletin of the Southern California Paleontological Society, Vol. 14, No. 3-4, p. 31-32, sketch map, April 1982.
- Killey, Myrna M. The Dwight mineralogical zone of the Yorkville Till Member, northeastern Illinois: Circular Illinois State Geological Survey, No. 526, 25 p., illus. (incl. 2 tables, sketch maps), 13 ref., 1982.
- Killey, Myrna M. see also DuMontelle, Paul B.
- Kim, K. W. see Visocky, A. P.
- Klasner, J. S. Geologic map of the Lusk Creek Roadless Area, Pope County, Illinois: U. S. Geol. Surv., Misc. Field Stud. Map, No. MF-1405-A, 1 sheet, geol. map, 1982.
- Kloisterman, M. J. see Hempen, G. L
- Kolata, Dennis R. Structural framework of the Mississippi Embayment of southern Illinois; annual progress report; fiscal year 1979: In New Madrid seismotectonic study; activities during fiscal year 1979 (Buschbach, T. C.), p. 91-98, illus. (Incl. sketch maps), 6 ref., March 1980. (Rep. No. NUREG/CR-0977) available from: NTIS, Springfield, VA, United States.
- Kolata, Dennis R.; and Jollie, Malcolm.

 Anomalocystitid mitrates
 (Stylophora-Echinodermata) from the
 Champlainian (Middle Ordovician) Guttenberg
 Formation of the Upper Mississippi Valley
 region: Journal of Paleontology, Vol. 56, No.
 3, p. 631-653, illus. (incl. 1 table, 2
 plates, sketch maps), 43 ref., May 1982.
- Kolata, Dennis R.; Treworgy, Janis D.; and Masters, John M. Structural framework of the

- Mississippi Embayment of southern Illinois: Circular - Illinois State Geological Survey, No. 516, 38 p., illus. (incl. 1 table, sect., chart, strat. cols., geol. sketch map), 56 ref., 1981.
- Korbus, Janet M.; and Sipiera, Paul P. A record of life in rock: Earth Science, Vol. 29, No. 3, p. 117-120, illus. (incl. sketch map), 4 ref., June 1976.
- Koutsoftas, Demetrious C. see Bushell, Ted D.
- Kovar, J. A.; and Riecken, F. F. Relation of nonexchangeable potassium and magnesium to development in some midwestern soils: in Proceedings of the 40th annual meeting, Soil Science Society of America (Stewart, B. A., editor), Soil Science Society of America Journal, Vol. 40, No. 4, p. 547-553, illus. (incl. 2 tables, sketch map), 23 ref., August 1976. Iowa Agric. and Home Econ. Exp. Stn., Ames, IA, Proj. No. 1992.
- Krapac, Ivan G. see Schuller, Rudolph M.
- Krausse, H. F. see Nelson, W. John
- Krishnan, P.; Alexander, John D.; Butler, B. J.; et al. Reflectance technique for predicting soil organic matter: in Proceedings of the 44th annual meeting, Soil Science of America (Larson, W. E., president), Soil Science Society of America Journal, Vol. 44, No. 6, p. 1282-1285, illus. (incl. 4 tables), 9 ref., December 1980. Univ. Ill., Agric. Eng. Dep.; Contrib.
- Krothe, Noel C.; Edkins, John E.; and Schubert, Jeffrey P. Leaching of metals and trace elements from sulfide-bearing coal waste in southwestern Illinois: in Proceedings, 1980 Symposium on surface mining hydrology, sedimentology, and reclamation (Graves, Donald H., editor; et al.), p. 455-463, illus. (incl. 7 tables, sketch maps), 14 ref., December 1980. (Rep. No. UKY BU123).
- Kurtz, Kenneth B. see Hopkins, Lewis D.
- Lane, H. Richard. The Burlington Shelf (Mississippian, North-central United States): Geologica et Palaeontologica, No. 12, p. 165-176 (incl. German sum.), illus. (incl. sketch map), 60 ref., 1978.
- Lapham, W. W.; and Arihood, L. D. (investigators). Large yields from glacial drift and bedrock formations [abstr.]: in Geological Survey research 1981, Geological Survey Professional Paper, No. 1275, p. 94, 1981 [1982].
- Larson, Curtis L. Effects of wetland drainage on surface runoff: in Selected proceedings of the Midwest conference on wetland values and management (Richardson, Brandt, editor), Minn. Water Plann. Board, St. Paul, MN, United States, p. 117-120, 2 ref., 1981.

Larson, W. E. see Combs, S. M.

Lazaro, T. R. (investigator). Seasonal relations between streamflow and suspended-sediment discharge [abstr.]: Geological Survey Professional Paper, No 1275, p. 175, 1981 [1982].

Leary, Richard L. Early Pennsylvanian geology and paleobotany of the Rock Island County, Illinois, area; Part 1, Geology: Reports of Investigations - Illinois State Museum, No. 37, 88 p., illus. (incl. 3 tables, 7 plates, sects., strat. cols., geol. sketch maps), 178 ref., 1981. This paper is based on a Doctoral thesis submitted to the University of Illinois (no date given); one of the appendices contains a computer program for plotting data points.

Leary, Richard L. see also Sipiera, Paul P.

Leisman, G. A. The fossil lycopod cone, Achlamydocarpon varius, from Carboniferous coal balls of the Illinois Basin [abstr.]: i Karisas Academy of Science, 109th annual meeting; abstracts of contributed papers (Anonymous), Transactions of the Kansas Academy of Science, Vol. 81, p. 159, 1978.

Leith, C. J.; Schneider, K. A.; and Carr, C. Geophysical investigation of archeological sites: in Section 13; The contribution of geology towards management of the environment (Jacobson, G., convener), Int. Assoc. Eng. Geol., Bull., No. 14, p. 123-128 (incl. French, English sum.), illus. (incl. sketch maps), 10 ref., December 1976. 25th international geological congress.

Lidiak, E. G. see Braile, L. W.

Lindau, Robert D.; Van Den Berg, Jacob; Carpenter, G. L.; et al. East-Central states: in World energy developments, 1980 (Anonymous), AAPG Bulletin, Vol. 65, No. 10, p. 1814-1827, 10 tables, sketch maps, Dctober 1981.

Lindorff, David E. Hydrogeology of surface coal mines in Illinois: *in* Proceedings, 1980 Symposium on surface mining hydrology, sedimentology, and reclamation (Graves, Donald H., editor; *et al.*), p. 33-40, illus. (incl. 21 anals., 3 tables, sketch maps), 13 ref., December 1980. (Rep. No. UKY BU123).

Lineback, Jerry A. The eastern margin of the Burlington-Keokuk (Valmeyeran) carbonate bank in Illinois: Circular - Illinois State Geological Survey, No. 520, 24 p., illus. (incl. strat. cols., sketch maps), 7 ref., 1981.

Lineback, Jerry A. see also Cluff, Robert M.

Liu, Chao Li; and Coleman, Dennis D. Illinois State Geological Survey radiocarbon dates VII: Radiocarbon, Vol. 23, No. 3, p. 352-383, 25 ref., 1981. Liu, Chao Li see also Coleman, Dennis D.

Lloyd, R. Michael see Cluff, Robert M.

Ludwigs, R. Scott see Sasman, Robert T.

Lukas, R. G. see Anderson, T. C.

Lyons, P. C. see Hatcher, P. G.

Mades, D. M. Stage-discharge relations at dams on the Illinois and Des Plaines rivers in Illinois: Dpen-File Report (United States Geological Survey. 1978), No. 81-1009, 62 p., illus. (incl. 23 tables, sketch maps; index map), 11 ref., 1981. available from: U. S. Geol. Surv., Dpen-File Serv. Sect., West. Distrib. Branch, Denver, CD, United States.

Masters, John M. see Kolata, Dennis R.

Matis, D. S. see Gilmore, A. R.

McSweeney, K.; Jansen, I. J.; and Dancer, W. S. Subsurface horizon blending; an alternative strategy to B horizon replacement for the construction of post-mined soils: in Proceedings of the 45th annual meeting, Soil Science Society of America (Stewart, B. A., president), Soil Science Society of America Journal, Vol. 45, No. 1-6, p. 794-799, illus. (incl. 5 tables), 13 ref., 1981. Univ. Ill., Dep. Agron.; Contrib.

Meents, Wayne F. Analyses of natural gas in Illinois: Illinois Petroleum, No. 122, 64 p., 1 table, strat. col., sketch maps, 16 ref., 1981.

Meyer, Michael. Major problems of lake water quality in Illinois: in Proceedings of a round table on reclaiming and managing lakes in Illinois (Keasler, Linda, editor), Special Report - Water Resources Center, University of Illinois at Urbana-Champaign, No. 12, p. 4-9, 1 anal., 2 tables, 2 ref., February 1981.

Meyer, Robert P. see Welkie, Carol J.

Mickle, James E.; and Rothwell, Gar W.
Permineralized Alethopteris from the Upper
Pennsylvanian of Ohio and Illinois: Journal
of Paleontology, Vol. 56, No. 2, Part 1, p.
392-402, 1 table, 2 plates, 33 ref., March
1982.

Milhous, H. C. see van den Berg, Jacob

Missavage, Roger A. see Chugh, Yoginder P.

Mont, H. R. Soil survey of Champaign County, Illinois: U. S. Dep. Agric., Soil Conserv. Serv., Washington, DC, United States, 178 p., illus. (incl. 18 tables; soils maps 1:15.840; colored soils map 1:253,440), 13 ref., March 1982. (Publ. in coop. with Ill. Agric. Exp. Stn.).

Moore, B. H. see Hempen, G. L.

Moore, David Warren. Stratigraphy of till and lake beds of late Wisconsinan age in Iroquois and neighboring counties, Illinois: 211 p., Doctoral, 1981, Univ. of Illinois, Urbana, IL. available from: Univ. Microfilms.

Moore, G. see Weaver, L.

- Moore, Herbert. Chicago region's valuable water resources; discussion: Journal of the Water Resources Planning and Management Division, Vol. 107, No. WR2, p. 587-588, October 1981. For reference to original article by Keifer, C. J., see J. Water Resour. Plann. Manage. Div., Am. Soc. Civ. Eng. Proc., Vol. 106, July 1980.
- Moore, J. S. Illinois groundwater problems and needs: in Proceedings and recommendations of the Workshop on groundwater problems in the Ohio River basin (Ramachandra, Rao A., chairperson; et al.), Purdue Univ. Water Resour. Res. Cent., West Lafayette, OH, United States, p. 13-14, 1981.
- Morse, Walter J. see Burris, Charles B.
- Mortimer, Clifford H. The Lake Michigan pollution case; a review and commentary on the limnological and other issues: Univ. Wis., Cent. Great Lakes Stud., Milwaukee, WI, United States, 156 p., illus. (incl. tables, sketch maps), 57 ref., 1981.
- Murray, H. H. Clay resources of the Midwest states: Mining Engineering, Vol. 34, No. 1, p. 68-71, 5 anals., 2 tables, sketch map, 23 ref., January 1982. SME preprint 80-346, SME-AIME fall meeting, Minneapolis, Minn., Oct. 1980.
- Nakato, Tatsuaki. Sediment-budget study for the upper Mississippi River, GREAT-II reach: IIHR Report, No. 227, 111 p., illus. (incl. 6 tables, sketch maps), 13 ref., April 1981.
- Nance, Roger B.; and Treworgy, Colin G.
 Strippable coal resources of Illinois; Part 8,
 Central and southeastern counties: Circular Illinois State Geological Survey, No. 515, 32
 p., illus. (incl. 1 anal., 11 tables, strat.
 cols., chart, sketch maps; econ. geol. map
 1:126,720), 1981. new names.
- Navin, Michael J. see Hempen, Gregory L.
- Naymik, Thomas G.; and Barcelona, Michael J. Characterization of a contaminant plume in ground water, Meredosia, Illinois: Ground Water, Vol. 19, No. 5, p. 517-526, illus. (incl. 2 tables, sketch maps), 14 ref., October 1981.
- Naymik, Thomas G. see also Burris, Charles B.
- Neitzel, Robert S. A suggested technique for measuring landscape changes through archaeology: in Traces of prehistory; papers in honor of William G. Haag (West, Frederick Hadleigh, editor; et al.), Geoscience and Man,

- Vol. 22, p. 57-70, illus. (incl. sketch maps), 26 ref., 1981.
- Nelson, W. John. Faults and their effect on coal mining in Illinois: Circular Illinois State Geological Survey, Vol. 523, 38 p., illus. (incl. 1 table, sects., strat. col., block diags., sketch maps), 26 ref., 1981.
- Nelson, W. John; Krausse, H. F.; and Bristol, Hubert M. The Cottage Grove fault system in southern Illinois: Circular - Illinois State Geological Survey, No. 522, 65 p., illus. (incl. sects., strat. cols., sketch maps; struc. contour. map 1:99,400), 1981.
- Niccum, Dwight A. Prevention of shoreline erosion by physical and structural methods: in Proceedings of a round table on reclaiming and managing lakes in Illinois (Keasler, Linda, editor), Special Report Water Resources Center, University of Illinois at Urbana-Champaign, No. 12, p. 106-109, illus. (incl. sect.), February 1981.
- Norby, Rodney D. see Reinertsen, David L.
- Norman, R. J.; and Stucki, J. W. The determination of nitrate and nitrite in soil extracts by ultraviolet spectrophotometry: in Proceedings of the 45th annual meeting, Soil Science Society of America (Stewart, B. A., president), Soil Science Society of America Journal, Vol. 45, No. 1-6, p. 347-353, illus. (incl. 8 tables), 20 ref., 1981.
- Noscow, Edmund see van den Berg, Jacob
- Nosow, Edmund see Lindau, Robert D.
- Nuhfer, Edward B.; and Cluff, Robert M. Mudrock fabrics and their significance; discussion and reply: Journal of Sedimentary Petrology, Vol. 51, No. 3, p. 1027-1031, illus. (incl. sketch map), 41 ref., 1981. Discussion of two papers; for reference to Cluff, Robert M., see J. Sediment. Petrol., Vol. 50, p. 767, 1980; for reference to Lundegard, Paul D., and Samuels, Neil D., see Vol. 50, p. 781.
- Oberg, K. A. see Graf, J. B.
- O'Hearn, Michael see Sasman, Robert T.
- Ohio River Valley Sanitation Commission.
 Registry of wells for use in underground injection of wastewater, 1972-1975; a summary of operational characteristics of injection wells in the Ohio Valley region: Ohio River Valley Sanit. Comm., Columbus, OH, United States, 57 p., tables, 8 ref., July 1976.
- Okunola, A. see Chugh, Y. P.
- Olhoeft, G. R. see Daniels, J. J.
- Olimpio, J. C. Argonne National Laboratory site, Illinois: in U. S. Geological Survey research in radioactive waste disposal; fiscal year 1979 (Schneider, Robert; et al.),

- Geological Survey Circular, No. 847, p. 65-66, 3 ref., 1982.
- Olimpio, J. C.; Foster, J. B.; Erickson, J. R. (investigators); et al. Radioactive waste-burial sites in Illinois [abstr.]: Geological Survey Professional Paper, No. 1275, p. 236-237, 1981.
- Omueti, J. A. I.; and Jones, Robert L. Regional distribution of fluorine in Illinois soils: in Proceedings of the 41st annual meeting, Soil Science Society of America (Stewart, B. A., editor), Soil Science Society of America Journal, Vol. 41, No. 4, p. 771-774, illus. (incl. 1 table, sketch maps), 22 ref., August 1977.
- Omueti, J. A. I.; and Jones, Robert L. Fluorine distribution with depth in relation to profile development in Illinois: in Proceedings of the 44th annual meeting, Soil Science Society of America (Larson, W. E., president), Soil Science Society of America Journal, Vol. 44, No. 2, p. 247-249, illus. (incl. 2 tables, sketch map), 16 ref., April 1980. Dep. Agron., Univ. Ill.; Contrib.
- Parmalee, Paul W.; and Bogan, Arthur E.
 Vertebrate remains from early European and
 historic Indian occupations at the Waterman
 site, Randolph County, Illinois: Transactions
 of the Illinois State Academy of Science, Vol.
 73, No. 3, p. 49-51, 2 ref., 1980.
- Parmalee, Paul W.; and Speth, Janet M. A prehistoric archaeological record of the Pomarine Jaeger. Stercorarius Pomarinus (Temminck), from central Illinois: Transactions of the Illinois State Academy of Science, Vol. 74, No. 1-2, p. 29-32, illus., 13 ref., 1981.
- Patterson, G. L. (investigator). Sludge-storage basins recharge ground water in Illinois [abstr.]: Geological Survey Professional Paper, No. 1275, p. 226, 1981.
- Peart, D. B. see Zuenis, E. E.
- Perkins, H. F. see Reddy, M. R.
- Person, Waverly J. Earthquakes, May-June 1981: Earthquake Information Bulletin, Vol. 13, No. 6, p. 225-227, 2 tables, December 1981.
- Phillips, Tom L.; and DiMichele, William A.
 Paleoecology of Middle Pennsylvanian age coal
 swamps in southern Illinois; Herrin Coal
 Member at Sahara Mine No. 6: in Paleobotany,
 paleoecology, and evolution; Volume 1 (Niklas,
 Karl J., editor), Praeger Publ., New York, NY,
 United States, p. 231-284, illus. (incl. 8
 tables, geol. sketch maps), 102 ref., 1981.
 Symposium in honor of Dr. Harlan P. Banks.
- Phillips, Tom L. see also Dimichele, William A.
- Pool, J. M. see Clemence, S. P.

- Poole, Vickie L. see Kempton, John P.
- QEB see High Life Helicopters
- Rabchevsky, George A. Detecting buried river channels by satellite: Earth Science, Vol. 28, No. 4, p. 184-186, August 1975.
- Reagor, B. G. see Stover, C. W.
- Reddy, M. R.; and Perkins, H. F. Fixation of zinc by clay minerals: Proceedings Soil Science Society of America, Vol. 38, No. 2, p. 229-231, 3 tables, 15 ref., April 1974.
- Reinertsen, David L. A guide to the geology of the Waterloo-Valmeyer area: Guide Leaflet -Illinois State Geological Survey, No. 1981D, 33 p., illus. (incl. geol. sketch maps), 29 ref., October 1981.
- Reinertsen, David L. A guide to the geology of the Danville area: Guide Leaflet - Illinois State Geological Survey, No. 1981B, 44 p., illus. (incl. strat. cols., geol. sketch maps), 14 ref., May 16, 1981.
- Reinertsen, David L.; Hansel, Ardith K.; and Norby, Rodney D. A guide to the geology of the Zion-Lake Bluff area: Guide Leaflet -Illinois State Geological Survey, No. 1981C, 42 p., illus. (incl. geol. sketch maps), 18 ref., October 3, 1981.
- Rich, D. W.; and Carozzi, A. V. Experimental development of porosity in carbonate rocks under simulated deep burial conditions; I, Domoldic porosity in Mississippian oblitic limestone: Arch. Sci. (Soc. Phys. Hist. Nat. Geneve), Vol. 34, No. 1, p. 5-28 (incl. French sum.), illus. (incl. plate), 11 ref., 1981.
- Richardson, Eugene S., Jr. see Bardack, David
- Riecken, F. F. see Kovar, J. A
- Riecker, R. E. see Blacic, J. D.
- Ringler, Robert W. see Kempton, John P.
- Robertson, John B. Shallow land burial of low-level radioactive wastes in the USA: in Underground disposal of radioactive wastes; Vol. 2 (Barbreau, A., chairperson; et al.), I A. E. A., Proc. Ser., No. STI/PUB/S28, p. 253-269, illus. (incl. 3 tables, sketch map), 18 ref., 1980.
- Rockaway, J. D. see Hempen, G. L.
- Rockaway, John D. see Stephenson, Richard W
- Rolfe, W. D. Ian. Early invertebrate terrestrial faunas: in The terrestrial environment and the origin of land vertebrates (Panchen, A. L., editor), Systematics Association Special Volume, No. 15, p. 117-157, illus. (incl. 2 plates), 118 ref., 1980.

Rothwell, Gar W. see Mickle, James E.

Rowlands, J. see Kahle, R.

Ruberto, R. G. see Cronauer, D. C.

Runge, E. C. A.; and Frye, John C. Comparison of glacial events in Canterbury, New Zealand, and Illinois, U.S.A., during the last 75,000 years: *in* Ninth congress of the International Union for Quaternary Research; abstracts (Anonymous), Congress of the International Union for Quaternary Research, No. 9, p. 307-308, illus., 1973.

Rupert, G. B. see Hempen, G. L.

Russ, David P. see Hamilton, Robert M.

Ryan, G. L. see Zuehls, E. E.

Sale, Michael John. Optimization techniques for instream flow allocations: 175 p., Doctoral, 1981, Univ. of Illinois, Urbana, IL. available from: Univ. Microfilms.

Sargent, Kenneth A.; Cook, James R.; and Fay, William M. Data report; Illinois, Indiana, Kentucky, Tennessee, and Ohio; hydrogeochemical and stream sediment reconnaissance: 41 p., 15 tables, sketch maps, 4 ref., February 1982. (Rep. No. GJBX-105-82) (Rep. No. DPST-81-146-25) available from: U. S. Dep. Energy, Grand Junction Off., Grand Junction, CO, United States. National Uranium Resource Evaluation Program; includes microfiche.

Sasman, Robert T.; Schicht, Richard J.; Gibb, James P.; et al. Verification of the potential yield and chemical quality of the shallow dolomite aquifer in DuPage County, Illinois: Circular - Illinois State Water Survey, No. 149, 46 p., illus. (incl. 1 table, sketch maps), 10 ref., 1981.

Schaeffer, David J.; Clarke, Robert P.; Sefton, Donna F.; et al. Assessment and classification of selected Illinois lakes through the application of space technology: in Satellite hydrology (Deutch, Morris, editor: et al.), Proceedings of the Annual William T. Pecora Memorial Symposium on Remote Sensing, No. 5, p. 641-648, illus. (incl. 5 tables), 8 ref., 1981. (Tech. Publ. No. TPS81-1 of Am. Water Resour. Assoc.).

Schicht, Richard J. see Sasman, Robert T.

Schneider, K. A. see Leith, C. J.

Schubert, Jeffrey P. see Krothe, Noel C.

Schuller, Rudolph M.; Krapac, Ivan G.; and Griffin, Robert A. Evaluation of laboratory-produced leachates used for environmental assessment of coal refuse: in Proceedings, 1981 symposium on surface mining hydrology, sedimentology, and reclamation (Graves, D. H., Chairperson), p. 123-128, 2

tables, 6 ref., December 1981. (Rep. No. UKY BU126) available from: Univ. Ky., Coll. Eng., Lexington, KY, United States.

Schuller, Rudolph M. see also Gibb, James P.

Schultze, Hans-Peter. Megapleuron zangerli, a new dipnoan from the Pennsylvanian, Illinois: Fieldiana: Geology, Vol. 33, No. 21, p. 375-396, illus. (incl. 1 table), 29 ref., January 28, 1977. Megapleuron zangerli.

Schwalb, H. R. Paleozoic geology of the New Madrid area; annual progress report; fiscal year 1979: in New Madrid seismotectonic study; activities during fiscal year 1979 (Buschbach, T. C.), p. 77-79, illus. (incl. sketch map), March 1980. (Rep. No. NUREG/CR-0977) available from: NTIS, Springfield, VA, United States.

Scott, J. H. see Daniels, J. J.

Sefton, Donna F. see Schaeffer, David J.

Shabica, Charles W. Sedimentary structures from the Carbondale Formation (Middle Pennsylvanian) of northern Illinois: Fieldiana: Geology, Vol. 33, No. 29, 27 p., illus., 25 ref., February 27, 1978.

Sharma, A. K.; Fehrenbacher, J. B.; and Jones, B. A., Jr. Effect of gypsum, soil disturbance and tile spacing on the amelioration of Huey silt loam, a natric soil in Illinois: Proceedings - Soil Science Society of America, Vol. 38, No. 4, p. 628-632, illus. (incl. 5 tables), 10 ref., August 1974.

Sherrill, M. G. (investigator). Deep test well [abstr.]: in Geological Survey research 1981, Geological Survey Professional Paper, No. 1275, p. 94, 1981 [1982].

Siefker, Joseph R.; and Catt, Paul E. Gas chromatographic determination of organic compounds in river water: in Proceedings of the Indiana Academy of Science (Moulton, B., editor), Proceedings of the Indiana Academy of Science, Vol. 89, p. 133-135, 9 anal., 1 table, 12 ref., 1979 [1980].

Siegal, Sherman M. Subsurface geology of the upper Tradewater and lower Carbondale groups in South-central Saline County, Illinois: Master's, 1979, Wright State Univ., Dayton, OH.

Singh, V. P. Comparing urban runoff models: Journal of the Institution of Engineers. India. Environmental Engineering Division, Vol. 61, No. 2, p. 53-59, illus. (incl. 6 tables), 32 ref., 1981.

Singleton, R. H. Peat in the United States: in Proceedings of the 6th international peat congress; The role of peatlands in a world of limited resources; energy, food, fiber and natural areas (Grubich, Donald M., chairperson), Int. Peat Congr., Proc., No. 6,


- p, 96-102, illus. (incl. 8 tables, sketch map), 1980.
- Sipiera, Paul P.; and Leary, Richard L.
 Illinois meteorites: Earth Science, Vol. 29,
 No. 5, p. 253-260, illus. (incl. sketch map),
 6 ref., October 1976.
 - Sipiera, Paul P. see also Korbus, Janet M.
 - Snarski, R. R.; Fehrenbacher, J. B.; and Jansen, I. J. Physical and chemical characteristics of pre-mine soils and post-mine soil mixtures in Illinois: in Proceedings of the 45th annual meeting, Soil Science Society of America (Stewart, B. A., president), Soil Science Society of America Journal, Vol. 45, No. 1-6, p. 806-812, 5 tables, 16 ref., 1981. Univ. Ill., Dep. Agron.; Contrib.
 - Speck, R. C. The influence of certain geologic and geotechnical factors on coal mine floor stability; a case study: in Proceedings of the 1st conference on ground control in mining (Peng, S. S., editor), W. Va. Univ., Morgantown, WV. United States, p. 44-49, illus. (incl. 1 table), 6 ref., July 1981.
 - Speth, Janet M. see Parmalee, Paul W.
 - Spoor, M. F. see Hagerty, D. J.
 - Springer, James Warren; and Flemal, Ronald C. Paleontological and geological results from two fossil proboscidean finds in northern Illinois: Transactions of the Illinois State Academy of Science, Vol. 74, No. 3-4, p. 87-99, illus. (incl. sketch maps), 74 ref., 1981.
 - Stall, John B. Estimating reservoir sedimentation rates in the Midwest: in Proceedings of the Symposium on surface water impoundments (Stefan, H. G., editor), Am. Soc. Civ. Eng., New York, NY, United States, p. 1290-1297, illus. (incl. 2 tables, sketch maps), 7 ref., 1981.
 - Stephenson, Richard W.; and Rockaway, John D.
 Seismic response mapping of Saint Louis
 County: Univ. Mo., Rolla, MO, United States,
 127 p., illus. (incl. 1 table), 92 ref.,
 November 1980.
 - Stevens, P. R.; and Debuchananne, G. D.
 Problems in shallow land disposal of solid low-level radioactive waste in the United States: in Section 13; The contribution of geology towards management of the environment (Jacobson, G., convener), Int. Assoc. Eng. Geol., Bull., No. 14, p. 161-171 (incl. French, English sum.), illus. (incl. 2 tables, sect., geol. sketch maps), 11 ref., December 1976. 25th international geological congress.
 - Stevenson, D. L.; Whiting, L. L.; and Cluff, R. M. Geologic structure of the base of the New Albany Shale Group in Illinois: Illinois Petroleum, No. 121, 2 p., struc. contour map, 14 ref., 1981. Reprinted from ISGS Circ. No.

- 518, the New Albany Shale Group of Illinois, 83 p., 1981.
- Stover, C. W.; Reagor, B. G.; and Algermissen, S. T. Seismicity map of the State of Illinois: U. S. Geol. Surv., Misc. Field Stud. Map, No. MF-1143, 1 sheet, seism. map 1:1,000,000, 1979. Reprint.
- Striegl, R. G. (investigator). Quality of urban storm runoff in Illinois [abstr.]: in Geological Survey research 1981, Geological Survey Professional Paper, No. 1275, p. 115, 1981 [1982].
- Strimple, Harrell L. see Frest, T. J.
- Strunk, Kevin L. Relationships between the Roger and Porter cave systems and Glacial Lake Quincy, Indiana, USA [abstr.]: in Proceedings of the Indiana Academy of Science (Moulton, B., editor), Proceedings of the Indiana Academy of Science, Vol. 89, p. 273, 1979 [1980].
- Stucki, J. W. see Norman, R. J.
- Sullivan, Dan M.; and Ault, Curtis H. A study of Indiana fault locations, displacements, attitudes and ages within a 200-mile radius of New Madrid, Missouri; annual progress; fiscal year 1979: in New Madrid seismotectonic study; activities during fiscal year 1979 (Buschbach, T. C.), p. 81-86, illus. (incl. sect., sketch maps), 1 ref., March 1980. (Rep. No. NUREG/CR-0977) available from: NTIS, Springfield, VA. United States.
- Sundmacker, Harvey. Controlling sediment by watershed management techniques: in Proceedings of a round table on reclaiming and managing lakes in Illinois (Keasler, Linda, editor), Special Report Water Resources Center, University of Illinois at Urbana-Champaign, No. 12, p. 77-80, February 1981.
- Swann, D. H. see van den Berg, Jacob
- Swingen, Regina Anne. Evaluation of the St. Peter Sandstone and Joachim Dolomite for compressed air energy storage, with emphasis on thermal properties: 154 p., illus. (incl. 30 tables), Master's, 1981, Univ. of Wisconsin, Milwaukee, WI.
- Thompson, C. L. see Hatcher, P. G.
- Thompson, Ida; and Johnson, Ralph G. New fossil polychaete from Essex, Illinois: Fieldiana: Geology, Vol. 33, No. 25, 18 p., 1977.
- Treworgy, Colin G. Only minable coal is salable coal: Coal Age, Vol. 87, No. 4, p. 74-75, 77, illus., 1 ref., April 1982.
- Treworgy, Colin G. see also Nance, Roger B.
- Treworgy, Janis D. Structural features in Illinois; a compendium: Circular Illinois

- State Geological Survey, No. 519, 22 p., struc. contour map 1:750,000, 275 ref., 1981.
- Treworgy, Janis D. see also Kolata, Dennis R.
- Tripp, Angela M. Lower Mississippian Fort Payne Formation of southern Illinois: Master's, 1981, Northern Illinois Univ., De Kalb, IL.
- Tuchman, Robert J. see Hill, James J.
- Twigg, M. E. see Fraser, H. L.
- U. S. Army Corps of Engineers, Assistant Secretary of the Army (Civil Works). Locks and dam No. 26, Mississippi River, Alton, Ill.: U. S. Gov. Print. Off., Washington, DC, United States, 723 p., illus. (incl. geol. sketch maps), 1976. Ninety-fourth congress, second session; House document No. 94-584.
- U. S. Geological Survey. Land use and land cover and associated maps for Vincennes, Indiana, Illinois, Kentucky: Open-File Report (United States Geological Survey. 1978), No. 81-0009, 4 sheets, land use maps 1:250,000, 1981. available from: U. S. Geol. Surv., East. Mapp. Cent., Reston, VA, United States.
- U. S. Geological Survey. Aeromagnetic map of northwestern Illinois: Open-File Report (United States Geological Survey. 1978), No. 82-0190, 1 sheet, aeromagn. map 1:250,000, 1982. available from: U. S. Geol. Surv., Open-File Serv. Sect., West. Distrib. Branch, Denver, CO, United States.
- U. S. Geological Survey. Land use and land cover, 1972-76, St. Louis, Missouri; Illinois: Land Use Land Cover Maps, L-Ser., No. L-0101, 1 sheet, colored land use map 1:250,000, 1982.
- Ullrich, C. R. see Hagerty, D. J.
- van den Berg, Jacob; and Elyn, Jaclyn Rendall.
 Petroleum industry in Illinois, 1980; Part 1,
 Oil and gas developments; Part 2, Waterflood
 operations: Illinois Petroleum, No. 123, 134
 p., illus. (incl. 14 tables), 1982.
- van den Berg, Jacob; Swann, D. H.; Carpenter, G.
 L.; et al. Developments in East central
 states in 1967: AAPG Bulletin, Vol. 52, No.
 6, p. 965-975, illus. (incl. 8 talbes), 1
 ref., June 1968.
- Van Den Berg, Jacob see also Lindau, Robert D.
- Van Luik, Abraham see Harrison, Wyman
- Visocky, A. P.; Wehrmann, H. A.; and Kim, K. W. Assessment of public groundwater supplies in Illinois: Circular Illinois State Water Survey, No. 144, 74 p., 2 tables, sketch maps, 2 ref., 1980.
- Walker, Robert D. A major water quality problem in Illinois; soil movement from the watershed and channel: *in* Proceedings of a round table on reclaiming and managing lakes in Illinois

- (Keasler, Linda, editor), Special Report Water Resources Center, University of Illinois at Urbana-Champaign, No. 12, p. 1-3, February 1981.
- Wallace, Debbie L. Regionalizing water quality; the Province model: Master's, 1980, Northern Illinois Univ., De Kalb, IL.
- Watts, Alice Marie. Glacial legacy: Lapidary Journal, Vol. 35, No. 10, p. 2056-2063, illus., January 1982.
- Weaver, L.; Boes, R.; and Moore, G. An organics detection system for the Ohio River: in New developments in river basin management; proceedings of specialised conference (Jenkins, S. H.), Water Science and Technology, Vol. 13, No. 3, p. 227-236, illus. (incl. 2 tables, sketch map), 1981.
- Wehrmann, H. A. see Visocky, A. P.
- Welkie, Carol J.; and Meyer, Robert P.
 Exploration and assessment of offshore sand and gravel, western Lake Michigan: Marine Mining, Vol. 3, No. 3-4, p. 315-378, illus. (incl. 4 tables, sketch maps), 89 ref., 1982.
- Wenzel, Harry G., Jr. see Hopkins, Lewis D.
- Wescott, William A. Depositional setting and history of the Tar Springs Sandstone (Upper Mississippian), southern Illinois: Journal of Sedimentary Petrology, Vol. 52, No. 2, p. 353-366, illus. (incl. 1 table, strat. col., sketch maps), 45 ref., June 1982.
- Westphal, J. A. see Clemence, S. P.
- Whiting, L. L. see Stevenson, D. L.
- Whittecar, G. Richard; and Davis, Anthony M. Sedimentology and palynology of middle Wisconsinan deposits in the Pecatonica River valley, Wisconsin and Illinois: Quaternary Research (New York), Vol. 17, No. 2, p. 228-240, illus. (incl. 1 table, sketch map), 46 ref., March 1982.
- Wildanger, Edward George. Sinkhole-type subsidence over abandoned coal mines in St. David, Illinois: Master's, 1980, Univ. of Illinois, Urbana, IL.
- Willman, H. B.; and Frye, J. C. Glacial map of Illinois: Ill. State Geol. Surv., Urbana, IL. United States, 1 sheet, geomorphol. map 1:2,534,400, 1970.
- Willman, H. B.; and Frye, J. C. Loess thickness in Illinois: Ill. State Geol. Surv., Urbana, IL, United States, 1 sheet, geomorphol. map 1:2,534,400, 1970.
- Winkle, Candace J. The paleoenvironment of the Cedar Valley Limestone (Middle Devonian) in northwestern Illinois: 61 p., Master's, 1980, Univ. of Wisconsin, Milwaukee, WI.

- Woodruff, M. S. see Kessen, K. M.
- Woodruff, Michael S. Strontium isotope compositions of mississippi valley-type deposits enclosed in Cambrian, Ordovician and Mississippian host carbonates: 69 p., Master's, 1980, Miami Univ., Oxford, OH.
- Young, D. C. see Cronauer, D. C.
- Zuehls, E. E.; Ryan, G. L.; Peart, D. B.; et al. Hydrology of area 35, Eastern region, Interior coal province, Illinois and Kentucky: Open-File Report (United States Geological Survey, 1978), No. 81-0403, 82 p., 1981. available from: U. S. Geol. Surv., Water Resour. Div., Urbana, IL, United States. Water-resources investigations.
- Zuehls, E. E.; and Ryan, G. L. (investigators). Water quality in the coal areas of Illinois [abstr.]: Geological Survey Professional Paper, No. 1275, p. 226, 1981.



BIBLIOGRAPHY AND INDEX OF ILLINOIS GEOLOGY

SUBJECT INDEX

```
absolute age see also
                                    maps: Geologic map of the
                                                                     Aves--Neorni thes
  geochronology; isotopes
                                      Lusk Creek Roadless Area,
                                                                       Quaternary: A prehistoric
absolute age--dates
                                       Pope County, Illinois
                                                                         archaeological record of
  peat: Sedimentology and
                                       (Klasner, J. S.)
                                                                          the Pomarine Jaeger,
   palynology of middle
                                    Monroe County: A guide to
                                                                         Stercorarius Pomarinus
    Wisconsinan deposits in
                                       the geology of the
                                                                          (Temminck), from central
                                       Waterloo-Valmeyer area
    the Pecatonica River
                                                                         Illinois (Parmalee, Paul
    valley, Wisconsin and
                                       (Reinertsen, David L.)
                                                                         W.)
   Illinois (Whittecar, G.
                                    New Madrid region: New
                                                                     beryllium--abundance
   Richard)
                                      Madrid seismotectonic
                                                                       breccia pipes: Bertrandite
  sediments:
             Lead-210
                                       study; activities during
                                                                         at Hicks Dome, Hardin
   analyses of sediment
                                       fiscal year 1979
                                                                         County, Illinois (Baxter,
                                       (Buschbach, T. C.)
   accumulation rates in five
                                                                         James W.)
                                    Peoria: Urban geology of
   southern Illinois surface
                                                                     beryllium--geochemistry
   mine lakes (Brugam,
                                       America; Peoria, Illinois
                                                                        soils: Limestone liner for
   Richard B.)
                                                                          landfill leachates
                                       (Anonymous)
  wood: Illinois State
                                  arsenic--geochemistry
                                                                         containing beryllium,
                                    soils: Effect of pH on
                                                                         cadmium, iron, nickel, and
   Geological Survey
    radiocarbon dates V
                                       adsorption of arsenic and
                                                                         zinc (Artiola, J.)
   (Coleman, Dennis D.)
                                       selenium from landfill
                                                                     birds see also Aves
     Illinois State
                                       leachate by clay minerals
                                                                      boreholes see under
   Geological Survey
                                       (Frost, R. R.)
                                                                        interpretation under
                                                                        well-logging
    radiocarbon dates VI
                                  Arthropoda--faunal studies
                                    Devonian: Early
    (Coleman, Dennis D.)
                                                                     burrows see ichnofossils
     Illinois State
                                       invertebrate terrestrial
                                                                      cadmium--geochemistry
                                       faunas (Rolfe, W. D. Ian)
                                                                        soils: Limestone liner for
   Geological Survey
    radiocarbon dates VII
                                   artifacts see archaeology
                                                                          landfill leachates
    (Liu, Chao Li)
                                    under stratigraphy
                                                                         containing beryllium,
aeromagnetic surveys see
                                   associations see also museums;
                                                                          cadmium, iron, nickel, and
  magnetic surveys under
                                     survey organizations
                                                                          zinc (Artiola, J.)
  geophysical surveys
                                   automatic data
                                                                      Canada see also Great Lakes;
Agnatha--miscellanea
                                    processing--economic geology
                                                                        Great Lakes region
                                     natural gas: Analyses of
                                                                      carbon--abundance
  Pennsylvanian: New
    agnathous fishes from the
                                       natural gas in Illinois
                                                                        sediments: Chemical
    Pennsylvanian of Illinois
                                                                          characteristics of lake
                                       (Meents, Wayne F.)
    (Bardack, David)
                                   automatic data
                                                                          sediments (Barcelona,
                                                                          Michael J.)
algal flora--biostratigraphy
                                    processing--engineering
  Devonian: Distribution of
                                                                      carbonate rocks see under
                                    geology
                                     geologic hazards: Seismic
                                                                        sedimentary rocks
    Devonian algae, Foerstia,
    in the Appalachian and
                                       response mapping of Saint
                                                                      carbonates see under minerals
                                                                      cartography see under maps
    Illinois basins (Kepferle,
                                       Louis County (Stephenson,
                                                                      catalogs--economic geology
    R. C.)
                                       Richard W.)
archaeology see also under
                                   automatic data
                                                                        natural gas: Analyses of
  stratigraphy
                                    processing--hydrogeology
                                                                          natural gas in Illinois
archeology see archaeology
                                     hydrology: A comprehensive
                                                                          (Meents, Wayne F.)
  under stratigraphy
                                                                      catalogs -- structural geology
                                       inventory of Illinois
areal geology
                                       stream characteristics
                                                                        tectonics: Structural
                                                                          features in Illinois; a
  Danville: A guide to the
                                       (Frank, Thomas D.)
    geology of the Danville
                                                                          compendium (Treworgy,
                                        Assessment and
    area (Reinertsen, David
                                       classification of selected
                                                                          Janis D.)
                                       Illinois lakes through the
                                                                      caves see under solution
    L.)
                                                                        features under geomorphology
  Lake County: A guide to the
                                       application of space
    geology of the Zion-Lake
                                       technology (Schaeffer,
                                                                      cement materials see
    Bluff area (Reinertsen,
                                       David J.)
                                                                        construction materials under
```

ĺ

David L.)

economic geology

chemical analysis see also electron microscopy; spectroscopy clastic rocks see under sedimentary rocks clastic sediments see under sediments clay mineralogy--areal studies Attenuation of polybrominated biphenyls and hexachlorobenzene by earth materials (Griffin, R. A.) -- The Dwight mineralogical zone of the Yorkville Till Member, northeastern Illinois (Killey, Myrna M.) clays see also under economic geology; see also under economic geology under Midwest climate, ancient see paleoclimatology coal see also under economic geology; see also under economic geology under Utah; see also under organic residues under sedimentary coal--production production control: Effects of moisture on strata control in coal mines (Chugh, Yoginder P.) concretions see under secondary structures under sedimentary structures congresses see symposia conservation see also under soils construction materials see also under economic geology Crinoidea see under Echinodermata crystal chemistry see also crystal structure; minerals crystal growth see also crystal structure; minerals crystal structure see also minerals crystal structure--ring silicates bertrandite: Bertrandite at Hicks Dome, Hardin County, Illinois (Baxter, James W.) crystallography see also mineralogy dams see also under engineering geology deformation--experimental studies yield strenoth:

Thermomechanical

deposition see under

sedimentation

properties of Galesville

Sandstone (Blacic, J. D.)

deposition of ores see mineral deposits, genesis deuterium see also hydrogen deuterium--isotopes D/H: A stable-isotopic view of the Cambro-Ordovician aquifer system in northern Illinois (Grundl, Timothy J.) Devonian see also under stratigraphy; see also under stratigraphy under Kentucy diagenesis see also sedimentation diagenesis--processes pressure: Experimental development of porosity in carbonate rocks under simulated deep burial conditions; I, Oomoldic porosity in Mississippian oolitic limestone (Rich, D. W.) diagenesis--sedimentation processes: Lower Mississippian Fort Payne Formation of southern Illinois (Tripp, Angela M.) earthquakes see under geologic hazards; seismology; see also engineering geology; seismology; see also under engineering geology under Midwest; see also under seismology under Mississippi Vallev earthquakes--effects occurrence: Earthquakes, May-June 1981 (Person. Waverly J.) Eastern Hemisphere see also Europe

Echinodermata--Crinoidea Silurian: New Manicrinidae (Crinoidea, Inadunata, Dendrocrinina) from the Silurian of Illinois and Indiana (Frest, T. J.) Echinodermata -- Stylophora Ordovician: Anomalocystitid mitrates (Stylophora-Echinodermata) from the Champlainian (Middle Ordovician) Guttenberg Formation of the Upper Mississippi Valley region (Kolata, Dennis R.) echinoderms see also Echinodermata economic geology clays: Clay resources of the Midwest states (Murray, H. H.) coal: Coalification of tissues in a coal ball from the Illinois basin (Hatcher, P. G.)

-- Faults and their effect on coal mining in Illinois (Nelson, W. John) Geology and geochemistry of sphalerite in coal (Cobb, James Collins) -- Liquefaction of Kentucky and Illinois coals in a batch microreactor (Cronauer, D. C.) -- Only minable coal is salable coal (Treworgy, Colin G.) -- Sonio in new U.S. Steel coal deal (Anonymous) -- Strippable coal resources of Illinois; Part 7, Vermilion and Edgar counties (Jacobson, Russell J.) Strippable coal resources of Illinois; Part 8, Central and southeastern counties (Nance, Roger B.) -- The future competitive position of coal from the Illinois Basin (Bhagwat, Subhash) construction materials: Glacial legacy (Watts, Alice Marie) energy sources: Permit requirements for energy and other natural resources for the State of Illinois (Indiana University, School of Public and Environmental Affairs) -- The Cottage Grove fault system in southern Illinois (Nelson, W. John) fuel resources: Developments in East central states in 1967 (van den Berg, Jacob)
 East-Central states (Lindau, Robert O.) Petroleum industry in Illinois, 1980; Part 1, Oil and gas developments; Part 2, Waterflood operations (van den Berg, Jacob) Regional setting of the Cambro-Ordovician in the Illinois Basin (Avila, John) gravel deposits: Application of sedimentology to

- Lake Michigan (Welkie, Carol J.)
- lead-zinc deposits: Gangue
 mineral /87_Sr//86_Sr
 ratios and the origin of
 mississippi valley-type
 mineralization (Kessen, K.
 M.)
- -- Strontium isotope compositions of mississippi valley-type deposits enclosed in Cambrian, Drdovician and Mississippian host carbonates (Woodruff, Michael S.)
- limestone deposits:
 High-calcium,
 high-reflectance limestone
 resources of Illinois
 (Goodwin, Jonathan H.)
- mineral resources: Illinois Institute of Natural Resources project list, January 1, 1981 (Illinois Institute of Natural Resources, Environmental Management Division)
- -- The mineral industry of Illinois (Hill, James J.) natural gas: Analyses of natural gas in Illinois
- (Meents, Wayne F.)
 -- Natural gas potential of
 the New Albany Shale Group
 (Devonian-Mississippian)
 in southeastern Illinois
 (Cluff, Robert M.)
- nonmetal deposits: A guide to the geology of the Danville area (Reinertsen, David L.)
- -- A guide to the geology of the Waterloo-Valmeyer area (Reinertsen, David L.)
- peat: Peat in the United
 States (Singleton, R. H.)
- petroleum: Geologic
 structure of the base of
 the New Albany Shale Group
 in Illinois (Stevenson, D.
 L.)
- sands: Application of
 sedimentology to
 development of sand and
 gravel resources in
 McHenry and Kane counties,
 northeastern Illinois
 (Cobb, James C.)
- -- Exploration and assessment of offshore sand and gravel, western Lake Michigan (Welkie, Carol J.)
- uranium ores: Aerial radiometric and magnetic survey, Burlington National Topographic Map, Illinois/Iowa/Missouri;

- New York-Illinois Project (Geodata International)
- -- Aerial radiometric and magnetic survey, Quincy National Topographic Map, Illinois/Missouri; New York-Illinois Project (Geodata International)
- -- Aerial radiometric and magnetic survey, St. Louis National Topographic Map, Illinois/Missouri; New York-Illinois Project (Geodata International)
- -- Airborne gamma-ray spectrometer and magnetometer survey; Peoria, Decater, Belleville quadrangles (IL.); final report (High Life Helicopters)
- -- Data report; Illinois, Indiana, Kentucky, Tennessee, and Dhio; hydrogeochemical and stream sediment reconnaissance (Sargent, Kenneth A.)
- water resources: Assessment
 of public groundwater
 supplies in Illinois
 (Visocky, A. P.)
- -- Chicago region's valuable water resources; discussion (Moore, Herbert)
- -- Ground-water resources of northern Vermilion County, Illinois (Kempton, John P.)
- -- Illinois (Anonymous)
- -- Regionalizing water quality; the Province model (Wallace, Debbie L.)
- -- The Chicago region's valuable water resources; closure (Keifer, Clint J.)
- -- The national ground water picture (Eisel, Leo M.)
- education--environmental geology.
 - objectives: The effect of the National Environmental Education Act on secondary and elementary schools in two mid-western states (Grant, Ulyses Simpson, III)
- electrical surveys see under geophysical surveys
- electron microscopy see also spectroscopy
- electron microscopy--methods transmission method: Analytical transmission electron microscopy in minerals processing (Fraser, H. L.)

- energy sources see also under economic geology
- engineering geology see also
 deformation; environmental
 geology; ground water;
 mining geology; rock
 mechanics; soil mechanics
- engineering geology

 dams: Explorations for the
 pile founded Lock & Dam
 No. 26 replacement
 (Hempen, Gregory L.)
 - earthquakes: Dn the use of
 the frequency-magnitude
 relation in earthquake
 risk assessment (Johnston,
 Arch C.)
 - geologic hazards: Seismic
 response mapping of Saint
 Louis County (Stephenson,
 Richard W.)
 - land subsidence: Mine subsidence in Illinois; facts for the homeowner considering insurance (DuMontelle, Paul B.)
 - Sinkhole-type subsidence over abandoned coal mines in St. David, Illinois (Wildanger, Edward George)
 - -- The influence of certain geologic and geotechnical factors on coal mine floor stability; a case study (Speck, R. C.)
 - mining geology: Geologic investigation of roof and floor strata; longwall demonstration, Dld Ben Mine No. 24; final technical report; Part 1 (Bauer, Robert A.)
 - reservoirs: Prevention of
 shoreline erosion by
 physical and structural
 methods (Niccum, Dwight
 A.)
 - rock mechanics: Caissons socketed in sound mica schist; discussions and closure (Bushell, Ted D.)
 - Moisture absorption and swelling behavior of the Dykersburg Shale (Chugh, Y. P.)
 - -- Thermomechanical properties of Galesville Sandstone (Blacic, J. D.)
 - slope stability: Model
 studies of induced slope
 failures for strip mine
 reclamation (Clemence, S.
 p.)
 - soil mechanics:
 Preconsolidation pressure
 predicted using S/u_/- rho
 ratio (Anderson, T. C.)
 - tunnels: Geotechnical investigation for the Des Plaines River system

tunnels and shafts (Grimes, Walter W.) underground installations: Evaluation of the St. Peter Sandstone and Joachim Dolomite for compressed air energy

storage, with emphasis on thermal properties (Swingen, Regina Anne) Swelling behavior of

Illinois coal shales (Huang, Scott Lin) waste disposal: Argonne National Laboratory site, Illinois (Dlimpio, J. C.)

-- Chicago region's valuable water resources: discussion (Moore, Herbert)

Evaluation of laboratory-produced leachates used for environmental assessment of coal refuse (Schuller, Rudolph M.)

-- Evaluation of trench subsidence and stabilization at Sheffield low-level radioactive waste disposal facility, Sheffield, Illinois; final report; Dctober 15, 1980 -March 30, 1981 (Kahle, R.)

-- Problems in shallow land disposal of solid low-level radioactive waste in the United States (Stevens, P. R.)

-- Radioactive waste-burial sites in Illinois (Olimpio, J. C.)

-- Registry of wells for use in underground injection of wastewater, 1972-1975; a summary of operational characteristics of injection wells in the Ohio Valley region (Ohio River Valley Sanitation Commission)

Shallow land burial of low-level radioactive wastes in the USA (Robertson, John B.)

Sheffield, Illinois (Foster, James B.) waterways: Stage-discharge

relations at dams on the Illinois and Des Plaines rivers in Illinois (Mades, D. M.)

-- The response of the Middle Mississippi to human presence; 1821-1974 (Clemence, S. P.)

environmental geology see also engineering geology

environmental geology

cartography:

Three-dimensional geologic mapping for environmental studies in Illinois (Kempton, John P.)

education: The effect of the National Environmental Education Act on secondary and elementary schools in two mid-western states (Grant, Ulyses Simpson, 111)

geologic hazards: Mine subsidence in Illinois; facts for the homeowner considering insurance (DuMontelle, Paul B.)

impact statements: Locks and dam No. 26, Mississippi River, Alton, Ill. (U. S. Army Corps of Engineers, Assistant Secretary of the Army (Civil Works))

-- The Kankakee River yesterday and today (Ivens, J. Loreena)

land use: Geophysical investigation of archeological sites (Leith, C. J.)

-- Land use and land cover and associated maps for Vincennes, Indiana, Illinois, Kentucky (U. S. Geological Survey)

- Land use and land cover, 1972-76, St. Louis, Missouri; Illinois (U. S. Geological Survey)

-- Permit requirements for energy and other natural resources for the State of Illinois (Indiana University, School of Public and Environmental Affairs)

Sediment transport and water quality during urban development in Illinois (Anonymous)

Soil variability on surface-mined and undisturbed land in southern Illinois (Indorante, S. J.)

maps: Land use and land cover and associated maps for Vincennes, Indiana, Illinois, Kentucky (U. S. Geological Survey)

Land use and land cover, 1972-76, St. Louis, Missouri; Illinois (U. S. Geological Survey)

pollution: An organics detection system for the Dhio River (Weaver, L.)

-- Attenuation of polybrominated biphenyls and hexachlorobenzene by earth materials (Griffin, R. A.)

-- Characterization of a contaminant plume in ground water, Meredosia, Illinois (Naymik, Thomas G.)

-- Geochemistry of drainage from a coal refuse pile, Pyramid Mine, Perry County, Illinois (Gruner, Dennis B.)

-- Governmental responses to the problem of sedimentation (Gross, David L.)

-- Ground-water flow effects from strip mining in Illinois (Galloway, D.

L.) -- Illinois groundwater problems and needs (Moore, J. S.)

-- Major problems of lake water quality in Illinois (Meyer, Michael)

-- Radioactive waste-burial sites in Illinois (Dlimpio, J. C.)

-- Water quality in the coal areas of Illinois (Zuehls, E. E.)

-- 226Ra and 228Ra in ground water of the Cambrian-Drdovician aquifer system in northern Illinois (Gilkeson, Robert H.)

reclamation: An historical review of the Kankakee River basin development (Bhowmik, Nani G.)

-- Problems in reclaiming farmland in Illinois (Grandt, Alten F.)

Suitability of dredged material for reclamation of surface-mined land; the Ottawa, Illinois, Demonstration Project (Harrison, Wyman)

-- Surface mining and reclamation; initial changes in soil character (Indorante, Sam J.)

waste disposal: Sludge-storage basins

recharge ground water in Illinois (Patterson, G. L.)

environmental geology--maps cartography:

> Three-dimensional geologic mapping for environmental studies in Illinois (Kempton, John P.)

```
eolian features see under
  geomorphology
Europe--paleontology
  Invertebrata: Early
    invertebrate terrestrial
    faunas (Rolfe, W. D. Ian)
experimental studies see under
  deformation
faulting see faults
faults see also folds
faults--displacements
  interpretation: Structural
    framework of the
    Mississippi Embayment of
    southern Illinois; annual
   progress report: fiscal
    year 1979 (Kolata, Dennis
   R.)
  normal faults: A study of
   Indiana fault locations,
   displacements, attitudes
    and ages within a 200-mile
    radius of New Madrid,
   Missouri; annual progress;
    fiscal year 1979
    (Sullivan, Dan M.)
  strike-slip faults: The
    Cottage Grove fault system
    in southern Illinois
    (Nelson, W. John)
ferns see also pteridophytes
fish see also Pisces
fluid inclusions--geologic
  thermometry
  interpretation: Geology and
    geochemistry of sphalerite
    in coal (Cobb, James
   Collins)
  ore-forming fluids:
   Strontium isotope
    compositions of
    mississippi valley-type
    deposits enclosed in
    Cambrian, Ordovician and
    Mississippian host
    carbonates (Woodruff.
   Michael S.)
fluorine--geochemistry
  soils: Fluorine
   distribution with depth in
    relation to profile
    development in Illinois
    (Omueti, J. A. I.)
      Regional distribution of
    fluorine in Illinois soils
    (Omueti, J. A. I.)
fluvial features see under
  geomorphology
folding see folds
folds see also faults
folds--style
  anticlines: The Cottage
    Grove fault system in
    southern Illinois (Nelson,
    W. John)
  troughs: Structural
    framework of the
    Mississippi Embayment of
    southern Illinois (Kolata,
    Dennis R.)
```

```
foliation see also folds
foraminifera--faunal studies
 Mississippian: Early
   Mississippian
    (Kinderhookian) smaller
    foraminifera from the
   McCraney Limestone of
   Missouri and Illinois
    (Conkin, James E.)
foraminifers see also
  foraminifera
foundations see also rock
  mechanics; soil mechanics
fuel resources see also under
  economic geology;see also
  under economic geology under
  Midwest
gas inclusions see fluid
  inclusions
genesis of ore deposits see
  mineral deposits, genesis .
geochemistry
  isotopes: 226Ra and 228Ra
    in ground water of the
    Cambrian-Ordovician
    aquifer system in northern
    Illinois (Gilkeson, Robert
   H.)
  organic materials:
    Attenuation of
    polybrominated biphenyls
    and hexachlorobenzene by
    earth materials (Griffin,
    R. A.)
  surface water: Gas
    chromatographic
    determination of organic
    compounds in river water
    (Siefker, Joseph R.)
  trace elements: Leaching of
    metals and trace elements
    from sulfide-bearing coal
    waste in southwestern
    Illinois (Krothe, Noel C.)
geochemistry--processes
  oxidation: Leaching of
    metals and trace elements
    from sulfide-bearing coal
    waste in southwestern
    Illinois (Krothe, Noel C.)
geochemistry--surveys
  Data report: Illinois,
    Indiana, Kentucky,
    Tennessee, and Ohio;
    hydrogeochemical and
    stream sediment
    reconnaissance (Sargent,
    Kenneth A.)
geochronology see also
  absolute age
geochronology
  Holocene: Lead-210 analyses
    of sediment accumulation
    rates in five southern
    Illinois surface mine
    lakes (Brugam, Richard B.)
  Quaternary: Illinois State
```

Geological Survey

radiocarbon dates V

(Coleman, Dennis D.)

```
Illinois State
    Geological Survey
    radiocarbon dates VI
    (Coleman, Dennis D.)
     Illinois State
    Geological Survey
    radiocarbon dates VII
    (Liu, Chao Li)
geologic hazards see also
  under engineering geology;
  environmental geology; see
  also under engineering
  geology under automatic data
  processing
geologic hazards -- controls
  mines: Effects of moisture
    on strata control in coal
mines (Chugh, Yoginder P.) geologic hazards--earthquakes
  effects: Earthquakes,
    May-June 1981 (Person,
    Waverly J.)
geologic thermometry see under
  fluid inclusions
geologic time see absolute
  age; geochronology
geomorphology see also glacial
  geology
geomorphology
  fluvial features: Detecting
    buried river channels by
    satellite (Rabchevsky,
    George A.)
  glacial geology: Ancient
    dust storms in Illinois
    (Killey, Myrna M.)
     Comparison of glacial
    events in Canterbury, New
    Zealand, and Illinois,
    U.S.A., during the last
    75,000 years (Runge, E. C
    A.)
     Glacial map of Illinois
    (Willman, H. B.)
  -- Late Wisconsinan
    proglacial sedimentation
    along the West Chicago
    Moraine in northeastern
    Illinois (Fraser, Gordon
    S.)
  maps: Glacial map of
   Illinois (Willman, H. B.)
     Loess thickness in
   Illinois (Willman, H. B.)
     Physiographic divisions
    of Illinois (Anonymous)
  solution features:
    Relationships between the
    Roger and Porter cave
    systems and Glacial Lake
    Quincy, Indiana, USA
    (Strunk, Kevin L.)
geomorphology--eolian features
  loess: Loess thickness in
    Illinois (Willman, H. B.)
geomorphology--fluvial
  features
  buried channels: Detecting
    buried river channels by
    satellite (Rabchevsky,
```

George A.) stream disequilibrium: The extent of stream disequilibrium in northern Illinois (Goldman, Barbara Ellen) geomorphology--landform description landscapes: Soilscape analysis in terms of pedogeomorphic fabric; an explanatory study (Habermann, Gail M.) physiographic provinces: Physiographic divisions of Illinois (Anonymous) qeomorphology--landform evolution indicators: A suggested technique for measuring landscape changes through archaeology (Neitzel, Robert S.) geomorphology--solution features caves: Relationships between the Roger and Porter cave systems and Glacial Lake Quincy, Indiana, USA (Strunk, Kevin L.) sinkholes: Sinkhole-type subsidence over abandoned coal mines in St. David, Illinois (Wildanger, Edward George) geophysical surveys see under mineral exploration; see electrical surveys under geophysical surveys; see magnetic surveys under geophysical surveys; see radioactivity surveys under geophysical surveys; see surveys under soils geophysical surveys electrical surveys: Geophysical investigation of archeological sites (Leith, C. J.) Ground-water resources of northern Vermilion County, Illinois (Kempton, John P.) magnetic surveys: Aerial radiometric and magnetic survey, Burlington National Topographic Map, Illinois/Iowa/Missouri; New York-Illinois Project (Geodata International) -- Aeromagnetic map of northwestern Illinois (U. S. Geological Survey) maps: Aerial radiometric and magnetic survey, Quincy National

Topographic Map.

Illinois/Missouri; New

York-Illinois Project

(Geodata International) -- Aerial radiometric and magnetic survey, St. Louis National Topographic Map, Illinois/Missouri; New York-Illinois Project (Geodata International) -- Aeromagnetic map of northwestern Illinois (U. S. Geological Survey) radioactivity surveys: Aerial radiometric and magnetic survey, Burlington National Topographic Map, Illinois/Iowa/Missouri; New York-Illinois Project (Geodata International) remote sensing: A comprehensive inventory of Illinois stream characteristics (Frank, Thomas D.) Assessment and classification of selected Illinois lakes through the application of space technology (Schaeffer, David J.) well-logging: Assessment of a regional aquifer in central Illinois (Burris, Charles B.) Geophysical well logs for drill hole UPH-3, Stephenson County, Illinois (Daniels, J. J.) bank in Illinois (Lineback, Jerry A.) geophysics see also geology

-- The eastern margin of the Burlington-Keokuk (Valmeyeran) carbonate deformation; engineering geotechnics see engineering geology

glacial geology see also geomorphology

glacial geology--glaciation deposition: Comparison of glacial events in Canterbury, New Zealand, and Illinois, U.S.A., during the last 75,000 years (Runge, E. C. A.)

-- Late Wisconsinan proglacial sedimentation along the West Chicago Moraine in northeastern Illinois (Fraser, Gordon

-- Stratigraphy of till and lake beds of late Wisconsinan age in Iroquois and neighboring counties, Illinois (Moore, David Warren)

dust storms: Ancient dust storms in Illinois

(Killey, Myrna M.) glaciation see under glacial geology

gravel deposits see also under economic geology; see also under economic geology under Great Lakes

Great Lakes -- economic geology gravel deposits: Exploration and assessment of offshore sand and gravel, western Lake Michigan (Welkie, Carol J.)

sands: Exploration and assessment of offshore sand and gravel, western Lake Michigan (Welkie, Carol J.)

Great Lakes--environmental geology pollution: The Lake Michigan pollution case; a review and commentary on the limnological and other issues (Mortimer, Clifford

H.) Great Lakes

> region--stratigraphy Pleistocene: Stratigraphy of till and lake beds of late Wisconsinan age in Iroquois and neighboring counties, Illinois (Moore, David Warren)

ground water see also hydrogeology; hydrology ground water--surveys

A stable-isotopic view of the Cambro-Ordovician aquifer system in northern Illinois (Grundl, Timothy J.)

-- Assessment of a regional aquifer in central Illinois (Burris, Charles B.)

-- Assessment of public groundwater supplies in Illinois (Visocky, A. P.)

-- Characterization of a contaminant plume in ground water, Meredosia, Illinois (Naymik, Thomas G.)

-- Data report; Illinois, Indiana, Kentucky, Tennessee, and Ohio; hydrogeochemical and stream sediment reconnaissance (Sargent, Kenneth A.)

-- Deep test well (Sherrill, M. G.)

Ground-water flow effects from strip mining in Illinois (Galloway, D. L.)

-- Ground-water resources of northern Vermilion

- County, Illinois (Kempton, John P.)
- -- Hydrogeology of Surface coal mines in Illinois (Lindorff, Oavid E.)
- -- Illinois groundwater problems and needs (Moore, J. S.)
- -- Large yields from glacial drift and bedrock formations (Lapham, W. W.)
- -- Leaching of metals and trace elements from sulfide-bearing coal waste in southwestern Illinois (Krothe, Noel C.)
- -- Radioactive waste-burial sites in Illinois (Olimpio, J. C.)
- -- Sludge-storage basins recharge ground water in Illinois (Patterson, G. L.)
- -- The national ground water picture (Eisel, Leo M.)
- -- Verification of the potential yield and chemical quality of the shallow dolomite aquifer in DuPage County, Illinois (Sasman, Robert T.)
- -- 226Ra and 228Ra in ground water of the Cambrian-Ordovician aquifer system in northern Illinois (Gilkeson, Robert H.)
- gymnosperm flora see also
 gymnosperms
- gymnosperms--floral studies
 Pennsylvanian: A record of
 life in rock (Korbus,
 Janet M.)
- gymnosperms--fossilization
 morphology: Permineralized
 Alethopteris from the
 Upper Pennsylvanian of
 Ohio and Illinois (Mickle,
 James E.)
- gymnosperms--paleoecology

 Pennsylvanian: Paleoecology

 of Middle Pennsylvanian

 age coal swamps in

 southern Illinois; Herrin

 Coal Member at Sahara Mine

 No. 6 (Phillips, Tom L.)
- Holocene see also under geochronology
- hydrocarbons see under organic materials
- hydrogen see also deuterium hydrogen--isotopes
 - D/H: A stable-isotopic view
 of the Cambro-Ordovician
 aquifer system in northern
 Illinois (Grundl, Timothy
 J.)
- hydrogeology see also ground
 water; hydrology

- hydrogeology
 - ground water: A
 stable-isotopic view of
 the Cambro-Ordovician
 aquifer system in northern
 Illinois (Grundl, Timothy
 J.)
 - -- Assessment of a regional aquifer in central Illinois (Burris, Charles B.)
 - -- Assessment of public groundwater supplies in Illinois (Visocky, A. P.)
 - -- Deep test well (Sherrill, M. G.)
 - -- Ground-water resources of northern Vermilion County, Illinois (Kempton, John P.)
 - -- Hydrogeology of surface coal mines in Illinois (Lindorff, Oavid E.)
 - -- Illinois groundwater problems and needs (Moore, J. S.)
 - -- Large yields from glacial drift and bedrock formations (Lapham, W. W.)
 - -- Leaching of metals and trace elements from sulfide-bearing coal waste in southwestern Illinois (Krothe, Noel C.)
 - -- Verification of the potential yield and chemical quality of the shallow dolomite aquifer in OuPage County, Illinois (Sasman, Robert T.)
 - -- 226Ra and 228Ra in ground water of the Cambrian-Ordovician aquifer system in northern Illinois (Gilkeson, Robert H.)
 - hydrology: A major water quality problem in Illinois; soil movement from the watershed and channel (Walker, Robert D.)
 - -- A technique for estimating time of concentration and storage coefficient values for Illinois streams (Graf, J. B.)
 - -- Assessment and classification of selected Illinois lakes through the application of space technology (Schaeffer, David J.)
 - -- Chemical characteristics of lake sediments (Barcelona, Michael J.)
 - -- Comparing urban runoff models (Singh, V. P.)

- -- Hydraulics of flow in the Kaskaskia River, Illinois (Bhowmik, Nani G.)
- -- Hydrology of area 35, Eastern region, Interior coal province, Illinois and Kentucky (Zuehls, E. E.)
- -- Index of surface-water records to September 30, 1970; Part 3, Ohio River basin (Anonymous)
- -- Index of surface-water records to September 30, 1970; Part 5, Hudson Bay and upper Mississippi River basins (Anonymous)
- -- Longitudinal stream-dispersion measurements (Graf, J. B.)
- Major problems of lake water quality in Illinois (Meyer, Michael)
- -- Procedures for the collection of representative water quality data from monitoring wells (Gibb, James P.)
- -- Quality of urban storm runoff in Illinois (Striegl, R. G.)
- -- Sediment analyses for urbanizing watersheds (Dyhouse, Gary R.)
- -- Sedimentation ponds and their impact on water quality (Bucek, Milena F.)
- -- Surface-mine hydrology, Illinois (Brabets, T. P.)
- -- The Chicago region's valuable water resources; closure (Keifer, Clint J.)
- -- The extent of stream disequilibrium in northern Illinois (Goldman, Barbara Ellen)
- -- The Kankakee River yesterday and today (Ivens, J. Loreena)
- -- The Lake Michigan pollution case; a review and commentary on the limnological and other issues (Mortimer, Clifford H.)
- hydrology see also ground water; hydrogeology
- hydrology--rivers and streams floodplains: Analyzing floodplain policies using an interdependent land use allocation model (Hopkins, Lewis O.)
- hydrology--surveys
 - A comprehensive inventory of Illinois stream characteristics (Frank, Thomas 0.)

- -- A major water quality problem in Illinois; soil movement from the watershed and channel (Walker, Robert D.)
- -- A technique for estimating time of concentration and storage coefficient values for Illinois streams (Graf, J. B.)
- -- Assessment and classification of selected Illinois lakes through the application of space technology (Schaeffer, David J.)
- -- Chemical characteristics of lake sediments (Barcelona, Michael J.)
- -- Comparing urban runoff models (Singh, V. P.)
- -- Hydrology of area 35, Eastern region, Interior coal province, Illinois and Kentucky (Zuehls, E. E.)
- -- Longitudinal stream-dispersion measurements (Graf, J. B.)

-- Major problems of lake water quality in Illinois (Meyer, Michael)

- -- Procedures for the collection of representative water quality data from monitoring wells (Gibb, James P.)
- -- Quality of urban storm runoff in Illinois (Striegl, R. G.)
- -- Regionalizing water quality; the Province model (Wallace, Debbie L.)
- -- Sediment analyses for urbanizing watersheds (Dyhouse, Gary R.)
- Sediment transport and water quality during urban development in Illinois (Anonymous)
- Sedimentation ponds and their impact on water quality (Bucek, Milena F.)
- -- Surface-mine hydrology, Illinois (Brabets, T. P.)
- -- The Chicago region's valuable water resources; closure (Keifer, Clint J.)
- -- The extent of stream disequilibrium in northern Illinois (Goldman, Barbara Ellen)
- -- Water quality in the coal areas of Illinois (Zuehls, E. E.)
- (Zuenis, E. E.)
 Hudson Bay: Index of
 surface-water records to
 September 30, 1970; Part

- 5. Hudson Bay and upper Mississippi River basins (Anonymous)
- Illinois River:
 Stage-discharge relations
 at dams on the Illinois
 and Des Plaines rivers in
 Illinois (Mades, D. M.)
- Kankakee River: The
 Kankakee River yesterday
 and today (Ivens, J.
 Loreena)
- Kaskaskia River: Hydraulics of flow in the Kaskaskia River, Illinois (Bhowmik, Nani G.)
- Lake Michigan: The Lake Michigan pollution case; a review and commentary on the limnological and other issues (Mortimer, Clifford H.)
- Midwest: Effects of wetland drainage on surface runoff (Larson, Curtis L.)
- Estimating reservoir sedimentation rates in the Midwest (Stall, John B.)
- Mississippi River: Index of surface-water records to September 30, 1970; Part 5, Hudson Bay and upper Mississippi River basins (Anonymous)
- -- Seasonal relations between streamflow and suspended-sediment discharge (Lazaro, T. R.)
- -- Sediment-budget study for the upper Mississippi River, GREAT-II reach (Nakato, Tatsuaki)
- Ohio River: Index of surface-water records to September 30, 1970; Part 3, Dhio River basin (Anonymous)
- ice ages see glacial geology
 ichnofossils--occurrence
 Devonian: Early

invertebrate terrestrial faunas (Rolfe, W. D. Ian)

- igneous rocks see also fluid
 inclusions; intrusions
 impact statements see also
- under environmental geology inclusions see also fluid inclusions
- industrial minerals see also
 under economic geology under
 Midwest
- intrusions--pipes
 - breccia pipes: Bertrandite
 at Hicks Dome, Hardin
 County, Illinois (Baxter,
 James W.)
- Invertebrata see also
 Arthropoda; Echinodermata;
 foraminifera; ichnofossils;
 worms

- invertebrates -- biostratigraphy
 Devonian:
 - Devonian-Mississippian biostratigraphy of northeastern Missouri and western Illinois (Collinson, Charles)
 - -- Megafossil zonation of the Lingle and St. Laurent limestones (Middle Devonian) of southern Illinois and southeastern Missouri (Fraunfelter, George H.)
 - Mississippian:
 Devonian-Mississippian
 biostratigraphy of
 northeastern Missouri and
 western Illinois
 (Collinson, Charles)
- iron--geochemistry
 soils: Limestone liner for
 landfill leachates
 containing beryllium,
 cadmium, iron, nickel, and
- zinc (Artiola, J.)
 isotope dating see absolute
 age
- isotopes see also absolute
 age; geochronology
 isotopes--radium
 - Ra-226: 226Ra and 228Ra in ground water of the Cambrian-Ordovician aquifer system in northern Illinois (Gilkeson, Robert H.)
- isotopes--strontium
 Sr-87/Sr-86: Gangue mineral
 /87_Sr//86_Sr ratios and
 the origin of mississippi
 valley-type mineralization
 (Kessen, K. M.)
 - -- Strontium isotope compositions of mississippi valley-type deposits enclosed in Cambrian, Drdovician and Mississippian host carbonates (Woodruff, Michael S.)
- isotopes--tracers
 - stable isotopes: A
 stable-isotopic view of
 the Cambro-Drdovician
 aquifer system in northern
 Illinois (Grund), Timothy
 J.)
- Kentucy--stratigraphy

 Devonian: Distribution of
 Devonian algae, Foerstia,
 in the Appalachian and
 Illinois basins (Kepferle,
 R. C.)
- land use see also under environmental geology
- land use--management
 floodplains: Analyzing
 floodplain policies using
 an interdependent land use

allocation model (Hopkins, Lewis D.) landform description see under geomorphology landform evolution see under geomorphology limestone see also under carbonate rocks under sedimentary rocks limestone deposits see also under economic geology liquid inclusions see fluid inclusions loess see under eolian features under geomorphology magmas see also intrusions magnesium--geochemistry soils: Relation of nonexchangeable potassium and magnesium to development in some midwestern soils (Kovar, J. A.) magnetic surveys see under geophysical surveys magnetism of rocks and minerals see paleomagnetism Mammalia--Proboscidea Pleistocene: Paleontological and geological results from two fossil proboscidean finds in northern Illinois (Springer, James Warren) maps see also under areal geology; environmental geology; geomorphology; geophysical surveys; seismology; soils; structural geology maps--cartography environmental geology: Three-dimensional geologic mapping for environmental studies in Illinois (Kempton, John P.) mathematical geology see also automatic data processing meetings see symposia meteor craters see also meteorites meteorites--occurrence Illinois meteorites (Sipiera, Paul P.) methods see under electron microscopy; spectroscopy; well-logging; see under production under mineral resources Midwest--economic geology clays: Clay resources of the Midwest states (Murray, H. H.) fuel resources: East-Central states (Lindau, Robert D.) industrial minerals: High-calcium, high-reflectance limestone resources of Illinois

mineral

(Goodwin, Jonathan H.) Midwest--engineering geology earthquakes: Zonation of central U.S. earthquake sources (Hempen, G. L.) reservoirs: Estimating reservoir sedimentation rates in the Midwest (Stall, John B.) waterways: Bank failure and erosion of the Ohio River (Hagerty, D. J.) Midwest--environmental geology education: The effect of the National Environmental Education Act on secondary and elementary schools in two mid-western states (Grant, Ulyses Simpson, III) Midwest--hydrogeology hydrology: Effects of wetland drainage on surface runoff (Larson, Curtis L.) -- Estimating reservoir sedimentation rates in the Midwest (Stall, John B.) Index of surface-water records to September 30, 1970; Part 5, Hudson Bay and upper Mississippi River basins (Anonymous) Sediment-budget study for the upper Mississippi River, GREAT-II reach (Nakato, Tatsuaki) Midwest--stratigraphy Mississippian: The Burlington Shelf (Mississippian, North-central United States) (Lane, H. Richard) paleomagnetism: Paleomagnetism of the Late Ordovician Neda iron ore from Wisconsin, Iowa and Illinois (Kean, William F.) mineral deposits, genesis--lead-zinc deposits ore-forming fluids: Gangue mineral /87_Sr//86_Sr ratios and the origin of mississippi valley-type mineralization (Kessen, K. M.) exploration--geochemical methods uranium ores: Data report; Illinois, Indiana, Kentucky, Tennessee, and Ohio; hydrogeochemical and stream sediment

reconnaissance (Sargent,

Kenneth A.)

mineral exploration--geophysical survevs uranium ores: Aerial radiometric and magnetic survey, Burlington National Topographic Map, Illinois/Iowa/Missouri; New York-Illinois Project (Geodata International) Aerial radiometric and magnetic survey, Quincy National Topographic Map, Illinois/Missouri; New York-Illinois Project (Geodata International) Aerial radiometric and magnetic survey, St. Louis National Topographic Map. Illinois/Missouri: New York-Illinois Project (Geodata International) Airborne gamma-ray spectrometer and magnetometer survey; Peoria, Decater, Belleville quadrangles (IL.); final report (High Life Helicopters) mineral prospecting see mineral exploration mineral resources see also under economic geology mineral resources--production methods: Analytical transmission electron microscopy in minerals processing (Fraser, H. L.) mineralogy fluorides: Fluorite and associated minerals from South Illinois; the Rex and Julie Bannister Collection (Francis, Carl A.) ring silicates: Bertrandite at Hicks Dome, Hardin County, Illinois (Baxter, James W.) minerals see also crystal structure minerals--carbonates aragonite: Aragonite; for a common mineral, it's amazingly scarce (Jones, Bob) occurrence: Fluorite and associated minerals from South Illinois; the Rex and Julie Bannister Collection (Francis, Carl A.) minerals--fluorides fluorite: Fluorite and associated minerals from South Illinois; the Rex and Julie Bannister Collection (Francis, Carl

A.)

```
minerals--ring silicates
                                   Mississippian see also under
                                                                      oxygen--isotopes
                                     stratigraphy; see also under
                                                                        0-18/0-16: A
  bertrandite: Bertrandite at
    Hicks Dome, Hardin County,
                                     stratigraphy under Midwest
                                                                          stable-isotopic view of
    Illinois (Baxter, James
                                   museums see also survey
                                                                           the Cambro-Ordovician
                                     organizations
    W.)
                                                                           aquifer system in northern
minerals--sulfates
                                   museums -- mineralogy
                                                                           Illinois (Grundl, Timothy
  occurrence: Fluorite and
                                     Harvard Mineralogical
                                                                          J.)
    associated minerals from
                                       Museum: Fluorite and
                                                                      paleobotany
                                                                        gymnosperms: Permineralized
    South Illinois: the Rex
                                       associated minerals from
    and Julie Bannister
                                       South Illinois; the Rex
                                                                           Alethopteris from the
    Collection (Francis, Carl
                                       and Julie Bannister
                                                                           Upper Pennsylvanian of
                                                                           Onio and Illinois (Mickle,
                                       Collection (Francis, Carl
    A.)
minerals--sulfides
                                       A.)
                                                                           James E.)
                                   natural gas see also under
                                                                        Plantae: A record of life
  pyrite: Analytical
    transmission electron
                                     economic geology; see also
                                                                          in rock (Korbus, Janet M.)
                                                                         -- Paleoecology of Middle
    microscopy in minerals
                                     under economic geology under
                                                                          Pennsylvanian age coal
    processing (Fraser, H. L.)
                                     automatic data processing;
  sphalerite: Geology and
                                     catalogs
                                                                           swamps in southern
    geochemistry of sphalerite
                                   nickel--geochemistry
                                                                           Illinois; Herrin Coal
                                     soils: Limestone liner for
    in coal (Cobb, James
                                                                          Member at Sahara Mine No.
                                                                        6 (Phillips, Tom L.) pteridophytes: The fossil
                                       landfill leachates
    Collins)
mining geology--applications
                                       containing beryllium,
  controls: The influence of
                                       cadmium, iron, nickel, and
                                                                           lycopod cone,
                                       zinc (Artiola, J.)
    certain geologic and
                                                                           Achlamydocarpon varius,
                                   nonmetal deposits see also
    geotechnical factors on
                                                                           from Carboniferous coal
    coal mine floor stability;
                                     under economic geology
                                                                           balls of the Illinois
    a case study (Speck, R.
                                   North America see also Great
                                                                           Basin (Leisman, G. A.)
    C.)
                                     Lakes: Great Lakes region
                                                                      paleoclimatology--interpretat-
                                   North America -- paleontology
mining geology--evaluation
                                     Invertebrata: Early
  long-wall mining: Geologic
                                                                        dust storms: Ancient dust
                                       invertebrate terrestrial
    investigation of roof and
                                                                           storms in Illinois
                                       faunas (Rolfe, W. D. Ian)
    floor strata; longwall
                                                                           (Killey, Myrna M.)
                                                                      paleoclimatology--Pleistocene
    demonstration, Old Ben
                                   Northern Hemisphere see also
    Mine No. 24; final
                                     Europe; North America
                                                                        Sedimentology and palynology
    technical report; Part 1
                                   organic materials--analysis
                                                                           of middle Wisconsinan
    (Bauer, Robert A.)
                                     reflectance: Reflectance
                                                                           deposits in the Pecatonica
                                       technique for predicting
                                                                           River valley, Wisconsin and Illinois (Whittecar,
mining geology--production
  control
                                       soil organic matter
  coal: Effects of moisture
                                       (Krishnan, P.)
                                                                           G. Richard)
    on strata control in coal
                                   organic
                                                                      paleoecology--Invertebrata
                                                                        Paleozoic: Early
    mines (Chugh, Yoginder P.)
                                     materials--geochemistry
  -- Swelling behavior of
                                     pollution: Attenuation of
                                                                           invertebrate terrestrial
   Illinois coal shales
                                       polybrominated biphenyls
                                                                           faunas (Rolfe, W. D. Ian)
    (Huang, Scott Lin)
                                                                      paleoecology--Plantae
                                       and hexachlorobenzene by
  faults: Faults and their
                                       earth materials (Griffin,
                                                                         Pennsylvanian: Early
    effect on coal mining in
                                                                           Pennsylvanian geology and
                                       R. A.)
    Illinois (Nelson, W. John)
                                     surface water: Gas
                                                                           paleobotany of the Rock
                                                                           Island County, Illinois, area; Part 1, Geology
miospores see under
                                       chromatographic
                                       determination of organic
  palynomorphs
                                       compounds in river water
                                                                           (Leary, Richard L.)
Mississippi
  Valley--paleontology
                                                                            Paleoecology of Middle
                                       (Siefker, Joseph R.)
  Echinodermata:
                                   organic
                                                                          Pennsylvanian age coal
    Anomalocystitid mitrates
                                     materials--hydrocarbons
                                                                           swamps in southern
                                                                           Illinois: Herrin Coal
    (Stylophora-Echinodermata)
                                     chemical composition:
    from the Champlainian
                                       Analyses of natural gas in
                                                                           Member at Sahara Mine No.
    (Middle Ordovician)
                                                                           6 (Phillips, Tom L.)
                                       Illinois (Meents, Wayne
                                                                       paleoecology--Pleistocene
                                       F.)
    Guttenberg Formation of
                                   organic
    the Upper Mississippi
                                                                        Sedimentology and palynology
                                     materials--identification
    Valley region (Kolata,
                                                                           of middle Wisconsinan
    Dennis R.)
                                     coal balls: Coalification
                                                                           deposits in the Pecatonica
Mississippi Valley--seismology
                                       of tissues in a coal ball
                                                                           River valley, Wisconsin
  earthquakes: Preliminary
                                       from the Illinois basin
                                                                           and Illinois (Whittecar,
    results of microearthquake
                                       (Hatcher, P. G.)
                                                                           G. Richard)
                                                                       paleogeography--Mississippian
    studies in the central
                                   organic materials--kerogen
                                     age: Petrology and
                                                                        Depositional setting and
    Mississippi Valley
    (Herrmann, Robert B.)
                                                                           history of the Tar Springs
                                       maturation of dispersed
                                                                           Sandstone (Upper
     Seismotectonics of the
                                       organic matter in the New
                                       Albany Shale Group of the
    New Madrid region
                                                                           Mississippian), southern
    (Hamilton, Robert M.)
                                       Illinois Basin (Barrows,
                                                                           Illinois (Wescott, William
                                       Mary H.)
                                                                           A.)
```

```
The eastern margin of
    the Burlington-Keokuk
    (Valmeyeran) carbonate
    bank in Illinois
(Lineback, Jerry A.)
paleogeography--Pennsylvanian
  Early Pennsylvanian geology
    and paleobotany of the
    Rock Island County,
    Illinois, area; Part 1,
    Geology (Leary, Richard
    L.)
paleomagnetism--Mississippian
 Midwest: Paleomagnetism of
    the Late Ordovician Neda
    iron ore from Wisconsin,
    Iowa and Illinois (Kean,
    William F.)
paleontology
  Agnatha: New agnathous fishes from the
    Pennsylvanian of Illinois
    (Bardack, David)
  Aves: A prehistoric
    archaeological record of
    the Pomarine Jaeger,
    Stercorarius Pomarinus
    (Temminck), from central
    Illinois (Parmalee, Paul
    W.)
  Echinodermata: New
    Manicrinidae (Crinoidea,
    Inadunata, Dendrocrinina)
    from the Silurian of
    Illinois and Indiana
    (Frest, T. J.)
  foraminifera: Early
    Mississippian
    (Kinderhookian) smaller
    foraminifera from the
    McCraney Limestone of
    Missouri and Illinois
    (Conkin, James E.)
  Mammalia: Paleontological
    and geological results
    from two fossil
    proboscidean finds in
    northern Illinois
    (Springer, James Warren)
  Pisces: Megapleuron
    zangerlı, a new dipnoan
    from the Pennsylvanian,
    Illinois (Schultze,
    Hans-Peter)
  worms: New fossil
    polychaete from Essex,
    Illinois (Thompson, Ida)
paleotemperature see geologic
  thermometry under fluid
  inclusions
Paleozoic see also under
  stratigraphy
palynomorphs--miospores
  Pleistocene: Sedimentology
    and palynology of middle
    Wisconsinan deposits in
    the Pecatonica River
    valley, Wisconsin and
    Illinois (Whittecar, G.
    Richard)
```

```
peat see also under economic
 geology
Pennsylvanian see also under
  stratigraphy
petroleum see also under
  economic geology
phosphorus--abundance
  fresh water: Major problems
   of lake water quality in
    Illinois (Meyer, Michael)
phosphorus--geochemistry
  soils: Effects of past
    agricultural practices on
    the soil-phosphorus system
    and growth of planted
   pines (Gilmore, A. R.)
physical geography see
 geomorphology
Pisces--Osteichthyes
  Pennsylvanian: Megapleuron
    zangerli, a new dipnoan
    from the Pennsylvanian,
    Illinois (Schultze,
    Hans-Peter)
Plantae see also algal flora;
  gymnosperms; ichnofossils;
  palynomorphs; pteridophytes
Plantae--floral studies
  Pennsylvanian: A record of
    life in rock (Korbus),
    Janet M.)
     Early Pennsylvanian
    geology and paleobotany of
    the Rock Island County,
    Illinois, area; Part 1,
    Geology (Leary, Richard
    L.)
Pleistocene see also under
  stratigraphy; see also under
  stratigraphy under Great
  Lakes region
pollution see also under
  environmental geology; see
  also under environmental
  geology under Great Lakes
potassium--geochemistry
  soils: Relation of
    nonexchangeable potassium
    and magnesium to
    development in some
    midwestern soils (Kovar,
    J. A:)
pressure see under processes
  under diagenesis
pteridophytes--floral studies
  Pennsylvanian: A record of
    life in rock (Korbus,
    Janet M.)
pteridophytes--Lycopsida
  Carboniferous:
                  The fossil
    lycopod cone,
    Achlamydocarpon varius,
    from Carboniferous coal
    balls of the Illinois
    Basin (Leisman, G. A.)
pteridophytes--occurrence
  Pennsylvanian:
    Stratigraphic-geographic
```

patterns of change in

Pennsylvanian coal-swamp

vegetation (Dimichele, William A.) pteridophytes--paleoecology Pennsylvanian: Paleoecology of Middle Pennsylvanian age coal swamps in southern Illinois: Herrin Coal Member at Sahara Mine No. 6 (Phillips, Tom L.) pyrite see under sulfides under minerals Quaternary see also under geochronology radioactive dating see absolute age radioactivity surveys see under geophysical surveys radiocarbon dating see absolute age radium--isotopes Ra-226: 226Ra and 228Ra in ground water of the Cambrian-Ordovician aquifer system in northern Illinois (Gilkeson, Robert H.) reclamation see also under environmental geology; soils remote sensing see also under geophysical surveys remote sensing--applications soils: Photometric detection of soil moisture using color and color infrared films (Kearney, Michael S.) reservoirs see also under engineering geology;see also under engineering geology under Midwest reservoirs--storage water storage: Optimization techniques for instream flow allocations (Sale, Michael John) ring silicates see under minerals rock mechanics see also soil mechanics rock mechanics--applications load tests: Caissons socketed in sound mica schist; discussions and closure (Bushell, Ted D.) rock mechanics--case studies compressed air storage: Evaluation of the St. Peter Sandstone and Joachim Dolomite for compressed air energy storage, with emphasis on thermal properties (Swingen, Regina Anne) finite element analysis: Finite element analysis of a longwall mine (Keith, H. D.)

rock mechanics--materials, properties sandstone: Thermomechanical properties of Galesville Sandstone (Blacic, J. D.) shale: Effects of moisture on strata control in coal mines (Chugh, Yoginder P.) -- Moisture absorption and swelling behavior of the Dykersburg Shale (Chugh, Y. P.) -- Swelling behavior of Illinois coal shales (Huang, Scott Lin) sands see also under economic geology; see also under economic geology under Great Lakes sandstone see also under clastic rocks under sedimentary rocks sedimentary petrology diagenesis: Experimental development of porosity in carbonate rocks under simulated deep burial conditions; I, Oomoldic porosity in Mississippian oolitic limestone (Rich,

D. W.) sedimentary rocks: Middle Mississippian carbonates of the Illinois Basin; a seminar and core workshop (Cluff, Robert M.)

-- Petrology and maturation of dispersed organic matter in the New Albany Shale Group of the Illinois Basin (Barrows, Mary H.)

sedimentary structures: Sedimentary structures from the Carbondale Formation (Middle Pennsylvanian) of northern Illinois (Shabica, Charles W.)

sedimentation: Lead-210 analyses of sediment accumulation rates in five southern Illinois surface mine lakes (Brugam, Richard B.)

Lower Mississippian Fort Payne Formation of southern Illinois (Tripp, Angela M.)

-- Seasonal relations between streamflow and suspended-sediment discharge (Lazaro, T. R.)

sedimentary petrology--classification mudstone: Mudrock fabrics discussion and reply

and their significance; (Nuhfer, Edward B.)

sedimentary rocks see also sedimentary structures; sedimentation; sediments sedimentary rocks--carbonate rocks

limestone: The paleoenvironment of the Cedar Valley Limestone (Middle Devonian) in northwestern Illinois (Winkle, Candace J.) oolitic limestone:

Experimental development of porosity in carbonate rocks under simulated deep burial conditions; I, Oomoldic porosity in Mississippian oolitic limestone (Rich, D. W.)

petrology: Middle Mississippian carbonates of the Illinois Basin; a seminar and core workshop (Cluff, Robert M.)

sedimentary rocks--clastic rocks

sandstone: Depositional setting and history of the Tar Springs Sandstone (Upper Mississippian), southern Illinois (Wescott, William A.)

sedimentary rocks--environmental analysis

nearshore environment: Subsurface geology of the upper Tradewater and lower Carbondale groups in South-central Saline County, Illinois (Siegal, Sherman M.)

sedimentary

rocks--lithostratigraphy lithofacies: Regional setting of the Cambro-Ordovician in the Illinois Basın (Avila, John)

sedimentary rocks--organic residues

coal: Geology and geochemistry of sphalerite in coal (Cobb, James Collins)

sedimentary structures see also sedimentary rocks; sediments

sedimentary

structures -- bedding plane irregularities

sand waves: The Kankakee Flood and the origin of the Parkland Sand, northeastern Illinois (Carnaghi, Gary Louis) sedimentary

structures--interpretation classification: Sedimentary structures from the

Carbondale Formation (Middle Pennsylvanian) of northern Illinois (Shabica, Charles W.)

sedimentary structures--secondary structures

concretions: Formation of calcium carbonate concretions in natric horizons of Illinois soils (Hassett, J. J.)

sedimentation--cyclic processes

environmental analysis: Early Pennsylvanian geology and paleobotany of the Rock Island County, Illinois, area; Part 1, Geology (Leary, Richard L.)

sedimentation--deposition isopach maps: Paleozoic geology of the New Madrid area; annual progress report; fiscal year 1979 (Schwalb, H. R.)

reservoirs: Estimating reservoir sedimentation rates in the Midwest (Stall, John B.)

sedimentation--environment nearshore environment: Subsurface geology of the

upper Tradewater and lower Carbondale groups in South-central Saline County, Illinois (Siegal, Sherman M.)

shelf environment: Lower Mississippian Fort Payne Formation of southern Illinois (Tripp, Angela M.)

-- Middle Mississippian carbonates of the Illinois Basin; a seminar and core workshop (Cluff, Robert M.)

sedimentation--processes glacial sedimentation: Stratigraphy of till and lake beds of late Wisconsinan age in Iroquois and neighboring counties, Illinois (Moore, David Warren)

olaciofluvial sedimentation: Late Wisconsinan proglacial sedimentation along the West Chicago Moraine in northeastern Illinois (Fraser, Gordon S.)

lacustrine sedimentation: Chemical characteristics of lake sediments (Barcelona, Michael J.)

-- Major problems of lake water quality in Illinois (Meyer, Michael)
nearshore sedimentation:
Depositional setting and
history of the Tar Springs
Sandstone (Upper
Mississippian), southern
Illinois (Wescott, William
A.)

terrestrial sedimentation:
The Kankakee Flood and the origin of the Parkland Sand, northeastern
Illinois (Carnaghi, Gary Louis)

sedimentation--sedimentation rates

lacustrine sedimentation:
Lead-210 analyses of
sediment accumulation
rates in five southern
Illinois surface mine
lakes (Brugam, Richard B.)

pollution: Governmental responses to the problem of sedimentation (Gross, David L.)

sedimentation--transport

- stream transport: A major water quality problem in Illinois; soil movement from the watershed and channel (Walker, Robert D.)
 - -- Seasonal relations between streamflow and suspended-sediment discharge (Lazaro, T. R.)
 - Sediment transport and water quality during urban development in Illinois (Anonymous)
 - -- The extent of stream disequilibrium in northern Illinois (Goldman, Barbara Ellen)

sediments see also sedimentary
rocks; sedimentary
structures; sedimentation

sediments--clastic sediments
 environmental analysis;

Sedimentology and palynology of middle Wisconsinan deposits in the Pecatonica River valley, Wisconsin and Illinois (Whittecar, G. Richard)

outwash: Late Wisconsinan proglacial sedimentation along the West Chicago Moraine in northeastern Illinois (Fraser, Gordon S.)

sand: The Kankakee Flood and the origin of the Parkland Sand, northeastern Illinois (Carnaghi, Gary Louis) till: Stratigraphy of till and lake beds of late Wisconsinan age in Iroquois and neighboring counties, Illinois (Moore, David Warren)

The Dwight mineralogical zone of the Yorkville Till Member, northeastern Illinois (Killey, Myrna M.)

-- Till stratigraphy of the Vandalia-Effingham-Marsha-Il region, East-central Illinois (Kettles, Inez M.)

sediments--composition

chemical composition:
Attenuation of
polybrominated biphenyls
and hexachlorobenzene by
earth materials (Griffin,
R. A.)

sediments--genesis

analysis: Sediment analyses
for urbanizing watersheds
(Dyhouse, Gary R.)

sediments--geochemistry
 composition; Chemical
 characteristics of lake
 sediments (Barcelona,
 Michael J.)

seismology see also
 engineering geology
seismology

earthquakes: An ancient
 rift complex and its
 relation to contemporary
 seismicity in the New
 Madrid seismic zone
 (Braile, L. W.)

-- Seismicity map of the State of Illinois (Stover, C. W.)

Structural framework of the Mississippi Embayment of southern Illinois (Kolata, Dennis R.)

maps: Seismicity map of the State of Illinois (Stover, C. W.)

seismology--earthquakes

seismotectonics: An ancient rift complex and its relation to contemporary seismicity in the New Madrid seismic zone (Braile, L. W.)

 Seismotectonics of the New Madrid region (Hamilton, Robert M.)

seismology--microearthquakes
 occurrence: Preliminary
 results of microearthquake
 studies in the central
 Mississippi Valley

(Herrmann, Robert B.)
seismology--seismicity
maps: Seismicity map of the
 State of Illinois (Stover,
 C. W.)

seismotectonics: New Madrid seismotectonic study; activities during fiscal year 1979 (Buschbach, T. C.)

selenium--geochemistry
soils: Effect of pH on

adsorption of arsenic and selenium from landfill leachate by clay minerals (Frost, R. R.)

slope stability see also
engineering geology;
geomorphology

soil mechanics see also rock mechanics

soil mechanics--case studies
mines: Mine subsidence in
Illinois; facts for the
homeowner considering
insurance (DuMontelle,
Paul B.)

soil mechanics--materials,
properties

shear strength:
Preconsolidation pressure
predicted using S/u_/- rho
ratio (Anderson, T. C.)

soils

analysis: The determination
 of nitrate and nitrite in
 soil extracts by
 ultraviolet
 spectrophotometry (Norman,
 R. J.)

conservation: Controlling
 sediment by watershed
 management techniques
 (Sundmacker, Harvey)

genesis: Leaching of metals
 and trace elements from
 sulfide-bearing coal waste
 in southwestern Illinois
 (Krothe, Noel C.)

geochemistry: Chemical
 properties and
 mineralogical
 characteristics of
 selected dredged material
 (Combs, S. M.)

-- Effect of pH on adsorption of arsenic and selenium from landfill leachate by clay minerals (Frost, R. R.)

-- Effects of past agricultural practices on the soil-phosphorus system and growth of planted pines (Gilmore, A. R.)

-- Fixation of zinc by clay minerals (Reddy, M. R.)

-- Fluorine distribution with depth in relation to profile development in Illinois (Dmueti, J. A.

-- Formation of calcium carbonate concretions in natric horizons of

- Illinois soils (Hassett, J. J.)
- -- Regional distribution of fluorine in Illinois soils (Omueti, J. A. I.)
 maps: Soil survey of
- maps: Soil survey of
 Champaign County, Illinois
 (Mont, H. R.)
- morphology: Soilscape analysis in terms of pedogeomorphic fabric; an explanatory study (Habermann, Gail M.)
- -- Subsurface horizon blending; an alternative strategy to B horizon replacement for the construction of post-mined soils (McSweeney, K.)
- organic materials:

 Reflectance technique for predicting soil organic matter (Krishnan, P.)
- pedopenesis: Use of
 stepwise discriminant
 analysis to assess soil
 genesis in a youthful
 sandy environment (Berg,
 R. C.)
- properties: Physical and chemical characteristics of pre-mine soils and post-mine soil mixtures in Illinois (Snarski, R. R.)
- -- Soil variability on surface-mined and undisturbed land in southern Illinois (Indorante, S. J.)
- reclamation: Surface mining
 and reclamation; initial
 changes in soil character
 (Indorante, Sam J.)
- surveys: Relation of nonexchangeable potassium and magnesium to development in some midwestern soils (Kovar, J. A.)
- utilization: Effect of gypsum, soil disturbance and tile spacing on the amelioration of Huey silt loam, a natric soil in Illinois (Sharma, A. K.)
- waste disposal: Limestone
 liner for landfill
 leachates containing
 beryllium, cadmium, iron,
 nickel, and Zinc (Artiola,
 J.)
- soils--surveys
 - A major water quality problem in Illinois; soil movement from the watershed and channel (Walker, Robert D.)
 - Attenuation of polybrominated biphenyls and hexachlorobenzene by

- earth materials (Griffin, R. A.)
- -- Chemical properties and mineralogical characteristics of selected dredged material (Combs, S. M.)
- Controlling sediment by watershed management techniques (Sundmacker, Harvey)
- -- Effect of gypsum, soil disturbance and tile spacing on the amelioration of Huey silt loam, a natric soil in Illinois (Sharma, A. K.)
- -- Effect of pH on adsorption of arsenic and selenium from landfill leachate by clay minerals (Frost, R. R.)
- -- Effects of past agricultural practices on the soil-phosphorus system and growth of planted pines (Gilmore, A. R.)
- -- Fixation of zinc by clay minerals (Reddy, M. R.)
- -- Fluorine distribution with depth in relation to profile development in Illinois (Omueti, J. A. I.)
- -- Formation of calcium carbonate concretions in natric horizons of Illinois soils (Hassett, J. J.)
- -- Leaching of metals and trace elements from sulfide-bearing coal waste in southwestern Illinois (Krothe, Noel C.)
- -- Limestone liner for landfill leachates containing beryllium, cadmium, iron, nickel, and zinc (Artiola, J.)
- -- Physical and chemical characteristics of pre-mine soils and post-mine soil mixtures in Illinois (Snarski, R. R.)
- -- Problems in reclaiming farmland in Illinois (Grandt, Alten F.)
- Reflectance technique for predicting soil organic matter (Krishnan, P.)
- -- Regional distribution of fluorine in Illinois soils (Omueti, J. A. I.)
- -- Soil survey of Champaign County, Illinois (Mont, H. R.)
- -- Soil variability on surface-mined and undisturbed land in

- Southern Illinois
- (Indorante, S. J.)Soilscape analysis in terms of pedogeomorphic fabric; an explanatory study (Habermann, Gail M.)
- Subsurface horizon blending; an alternative strategy to B horizon replacement for the construction of post-mined soils (McSweeney, K.)
- Surface mining and reclamation; initial changes in soil character (Indorante, Sam J.)
- -- The determination of nitrate and nitrite in soil extracts by ultraviolet spectrophotometry (Norman, R. J.)
- -- Use of stepwise discriminant analysis to assess soil genesis in a youthful sandy environment (Berg, R. C.)
- Midwest: Relation of nonexchangeable potassium and magnesium to development in some midwestern soils (Kovar, J. A.)
- soils--water regimes
 - characterization:
 Photometric detection of
 soil moisture using color
 and color infrared films
 (Kearney, Michael S.)
- solution features see under geomorphology
- spectrometry see spectroscopy spectroscopy see also electron microscopy
- spectroscopy--methods
 - ultraviolet spectroscopy:
 The determination of
 nitrate and nitrite in
 soil extracts by
 ultraviolet
 spectrophotometry (Norman,
 R. J.)
 - X-ray spectroscopy:
 Analytical transmission
 electron microscopy in
 minerals processing
 (Fraser, H. L.)
- springs see also ground water
 stratigraphy
 - archaeology: A prehistoric
 archaeological record of
 the Pomarine Jaeger,
 Stercorarius Pomarinus
 (Temminck), from central
 Illinois (Parmalee, Paul
 W.)
 - -- A suggested technique for measuring landscape changes through archaeology (Neitzel,

Robert S.)

-- Vertebrate remains from early European and historic Indian occupations at the Waterman site, Randolph County, Illinois (Parmalee, Paul W.)

Devonian:

Devonian-Mississippian biostratigraphy of northeastern Missouri and western Illinois (Collinson, Charles)

-- Distribution of Devonian algae, Foerstia, in the Appalachian and Illinois basins (Kepferle, R. C.)

- -- Megafossil zonation of the Lingle and St. Laurent . limestones (Middle Devonian) of southern Illinois and southeastern Missouri (Fraunfelter, George H.)
- The paleoenvironment of the Cedar Valley Limestone (Middle Devonian) in northwestern Illinois (Winkle, Candace J.)
- Mississippian: Depositional setting and history of the Tar Springs Sandstone (Upper Mississippian), southern Illinois (Wescott, William A.)
- -- Devonian-Mississippian biostratigraphy of northeastern Missouri and western Illinois (Collinson, Charles)
- -- Middle Mississippian carbonates of the Illinois Easin; a seminar and core workshop (Cluff, Robert M.)
- -- The eastern margin of the Burlington-Keokuk (Valmeyeran) carbonate bank in Illinois (Lineback, Jerry A.)
- Paleozoic: Paleozoic
 geology of the New Madrid
 area; annual progress
 report; fiscal year 1979
 (Schwalb, H. R.)
- Pennsylvanian: Early
 Pennsylvanian geology and
 paleobotany of the Rock
 Island County, Illinois,
 area; Part 1, Geology
 (Leary, Richard L.)
- -- Stratigraphic-geographic patterns of change in Pennsylvanian coal-swamp vegetation (Dimichele, William A.)
- -- Strippable coal
 resources of Illinois;
 Part 8, Central and

southeastern counties (Nance, Roger B.)

-- Subsurface geology of the upper Tradewater and lower Carbondale groups in South-central Saline County, Illinois (Siegal, Sherman M.)

Pleistocene: Sedimentology and palynology of middle Wisconsinan deposits in the Pecatonica River valley, Wisconsin and Illinois (Whittecar, G. Richard)

-- Stratigraphy of till and lake beds of late Wisconsinan age in Iroquois and neighboring counties, Illinois (Moore, David Warren)

-- The Dwight mineralogical zone of the Yorkville Till Member, northeastern Illinois (Killey, Myrna M.)

-- The Kankakee Flood and the origin of the Parkland Sand, northeastern Illinois (Carnaghi, Gary Louis)

-- Till stratigraphy of the Vandalia-Effingham-Marshall region, East-central Illinois (Kettles, Inez M.)

strontium--isotopes

Sr-87/Sr-86: Gangue mineral
 /87_Sr//86_Sr ratios and
 the origin of mississippi
 valley-type mineralization
 (Kessen, K. M.)

-- Strontium isotope compositions of mississippi valley-type deposits enclosed in Cambrian, Ordovician and Mississippian host carbonates (Woodruff, Michael S.)

structural analysis see also folds

structural geology

faults: Structural

framework of the

Mississippi Embayment of

southern Illinois (Kolata,

Dennis R.)

-- The Cottage Grove fault system in southern Illinois (Nelson, W. John) maps: Geologic structure of the base of the New Albany

Shale Group in Illinois (Stevenson, D. L.) -- Structural features in

Illinois: a compendium
 (Treworgy, Janis D.)
tectonics: A study of
 Indiana fault locations,

displacements, attitudes and ages within a 200-mile radius of New Madrid, Missouri; annual progress; fiscal year 1979 (Sullivan, Dan M.)

-- Structural features in Illinois; a compendium (Treworgy, Janis D.)

 Structural framework of the Mississippi Embayment of southern Illinois (Kolata, Dennis R.)

-- Structural framework of the Mississippi Embayment of southern Illinois; annual progress report; fiscal year 1979 (Kolata, Dennis R.)

sulfates see under minerals sulfides see under minerals sulfur--isotopes

S-34/S-32: A

stable-isotopic view of the Cambro-Ordovician aquifer system in northern Illinois (Grundl, Timothy J.)

sulphur see sulfur survey organizations see also museums

survey organizations--annual report

Illinois Institute of
Natural Resources:
Illinois Institute of
Natural Resources project
list, January 1, 1981
(Illinois Institute of
Natural Resources,
Environmental Management
Division)

symposia--areal geology
Midwest: Tri-State field
 conference (Anderson,
 Raymond R.)

tectonics see also faults; folds; structural geology;see also under structural geology under catalogs

tektites see also meteorites thermal analysis see also electron microscopy; spectroscopy

trace elements see under geochemistry tracks and trails see

ichnofossils
tritium see also deuterium;
hydrogen

tunnels see also under engineering geology

ultraviolet spectroscopy see under methods under spectroscopy

underground installations see also under engineering geology

underground installations--mines geologic hazards: Effects of moisture on Strata control in coal mines
(Chugh, Yoginder P.) underground water see ground water United States see also Midwest; Utah uranium ores see also under economic geology Utah--economic geology coal: Sonio in new U.S. Steel coal deal (Anonymous) Vertebrata see also Agnatha; Aves; ichnofossils; Mammalia: Pisces Vertebrata--faunal studies Quaternary: Vertebrate remains from early European and historic Indian occupations at the Waterman site, Randolph County, Illinois (Parmalee, Paul W.) waste disposal see also under engineering geology; environmental geology; soils water see also ground water; nydrogeology; hydrology water resources see also under economic geology waterways see also under engineering geology; see also under engineering geology under Midwest well-logging--interpretation boreholes: Geophysical well logs for drill hole UPH-3, Stephenson County, Illinois (Daniels, J. J.) water resources: Assessment of a regional aquifer in central Illinois (Burris, Charles B.) well-logging--methods cores: Geotechnical investigation for the Des Plaines River system tunnels and shafts (Grimes, Walter W.) Western Hemisphere see also North America Western U.S. see also Utan worms--Polychaetia New fossil polychaete from Essex, Illinois (Thompson, Ida) X-ray analysis see also spectroscopy X-ray spectroscopy see under methods under spectroscopy zinc--geochemistry soils: Limestone liner for landfill leachates containing beryllium, cadmium, iron, nickel, and zinc (Artiola, J.)

BIBLIOGRAPHY AND INDEX OF ILLINOIS GEOLOGY

COUNTY INDEX

Adams County

Conkin, James E. Early
Mississippian
(Kinderhookian) smaller
foraminifera from the
McCraney Limestone of
Missouri and Illinois

Geodata International. Aerial radiometric and magnetic survey, Burlington National Topographic Map, Illinois/Iowa/Missouri; New York-Illinois Project

Neitzel, Robert S. A suggested technique for measuring landscape changes through archaeology

Bond County

Lineback, Jerry A. The eastern margin of the Burlington-Keokuk (Valmeyeran) carbonate bank in Illinois

Brown County

Geodata International, Aerial radiometric and magnetic survey, Burlington National Topographic Map, Illinois/Iowa/Missouri; New York-Illinois Project

Bureau County

Foster, James B. Sheffield, Illinois Kanle, R. Evaluation of trench subsidence and stabilization at Sheffield low-level radioactive waste disposal facility, Sheffield, Illinois; final report;

Illinois; final report; October 15, 1980 - March 30, 1981

Carroll County
U. S. Geological Survey.
Aeromagnetic map of
northwestern Illinois

Cass County

Geodata International, Aerial radiometric and magnetic survey, Burlington National Topographic Map,

Illinois/Iowa/Missouri: New
York-Illinois Project

Champaign County
Mont, H. R. Soil survey of
Champaign County, Illinois

Christian County

Lineback, Jerry A. The eastern margin of the Burlington-Keokuk (Valmeyeran) carbonate bank in Illinois

Clark County

Geodata International. Aerial radiometric and magnetic survey. Burlington National Topographic Map.
Illinois/Iowa/Missouri; New York-Illinois Project Kettles. Inez M. Till

ettles, Inez M. Till stratigraphy of the Vandalia-Effingham-Marshall region, East-central Illinois

Clinton County

Bhowmik, Nani G. Hydraulics of flow in the Kaskaskia River, Illinois

Coles County

Barcelona, Michael J. Chemical characteristics of lake sediments

Cook County

Grimes, Walter W. Geotechnical investigation for the Des Plaines River system tunnels and shafts

Sasman, Robert T. Verification of the potential yield and chemical quality of the shallow dolomite aquifer in OuPage County, Illinois

Crawford County

Treworgy, Colin G. Only minable coal is salable coal

Du Page County

Olimpio, J. C. Argonne National Laboratory site, Illinois

Sasman, Robert T. Verification of the potential yield and chemical quality of the shallow dolomite aquifer in DuPage County, Illinois

Edgar County

Jacobson, Russell J.
Strippable coal resources of
Illinois; Part 7, Vermilion
and Edgar counties

Effingham County

Kettles, Inez M. Till stratigraphy of the Vandalia-Effingham-Marshall region, East-central Illinois

Fayette County

Kettles, Inez M. Till stratigraphy of the Vandalia-Effingham-Marshall region, East-central Illinois

Franklin County

Bauer, Robert A. Geologic investigation of roof and floor strata; longwall demonstration, Old Ben Mine No. 24; final technical report; Part 1

Nelson, W. John. The Cottage Grove fault system in southern Illinois

Fulton County

Geodata International. Aerial radiometric and magnetic survey, Burlington National Topographic Map, Illinois/Iowa/Missouri; New York-Illinois Project Lindorff, David E.

Hydrogeology of surface coal mines in Illinois

Omueti, J. A. I. Fluorine distribution with depth in relation to profile development in Illinois

Parmalee, Paul W. A
prehistoric archaeological
record of the Pomarine
Jaeger, Stercorarius
Pomarinus (Temminck), from
central Illinois
Patterson, G. L.
Sludge-storage basins
recharge ground water in

Illinois
Wildanger, Edward George.
Sinkhole-type subsidence
over abandoned coal mines in
St. David, Illinois

Grundy County
Killey, Myrna M. The Dwight
mineralogical zone of the
Yorkville Till Member,
northeastern Illinois
Lindorff, David E.
Hydrogeology of surface coal
mines in Illinois

Hancock County

Geodata International. Aerial raciometric and magnetic survey, Burlington National Topographic Map,
Illinois/Iowa/Missouri; New York-Illinois Project

Hardin County Baxter, James W. Bertrandite at Hicks Dome, Hardin County, Illinois Cluff, Robert M. Natural gas potential of the New Albany Shale Group (Devonian-Mississippian) in southeastern Illinois Francis, Carl A. Fluorite and associated minerals from South Illinois; the Rex and Julie Bannister Collection Wescott, William A. Depositional setting and history of the Tar Springs Sandstone (Upper

Henderson County
Geodata International, Aerial
radiometric and magnetic
survey, Burlington National
Topographic Map,
Illinois/Iowa/Missouri; New
York-Illinois Project

Mississippian), southern

Illinois

Henry County
Geodata International, Aerial
radiometric and magnetic
survey, Burlington National
Topographic Map,
Illinois/lowa/Missouri; New
York-Illinois Project

Hertford County
Leith, C. J. Geophysical
investigation of
archeological sites

Iroquois County
Moore, David Warren.
Stratigraphy of till and
lake beds of late
Wisconsinan age in Iroquois
and neighboring counties,
Illinois

Jackson County

Fraunfelter, George H.

Megafossil zonation of the
Lingle and St. Laurent
limestones (Middle Devonian)
of southern Illinois and
southeastern Missouri
Nelson, W. John. The Cottage
Grove fault system in
southern Illinois
Wescott, William A.
Depositional setting and
history of the Tar Springs
Sandstone (Upper
Mississippian), southern
Illinois

Geodata International, Aerial radiometric and magnetic survey, Burlington National Topographic Map. Illinois/Iowa/Missouri; New York-Illinois Project Indorante, S. J. Soil variability on surface-mined and undisturbed land in southern Illinois Indorante, Sam J. Surface mining and reclamation; initial changes in soil character Mickle, James E. Permineralized Alethopteris from the Upper Pennsylvanian of Ohio and Illinois

Jefferson County

Un Daviess County
U. S. Geological Survey.
Aeromagnetic map of
northwestern Illinois

Johnson County
Wescott, William A.
Depositional setting and
history of the Tar Springs
Sandstone (Upper
Mississippian), southern
Illinois

Kane County
Cobb, James C. Application of
sedimentology to development
of sand and gravel resources
in McHenry and Kane
counties, northeastern
Illinois

Fraser, Gordon S. Late
Wisconsinan proglacial
sedimentation along the West
Chicago Moraine in
northeastern Illinois
Sasman, Robert T. Verification
of the potential yield and
chemical quality of the
shallow dolomite aquifer in
DuPage County, Illinois

Kankakee County
Bardack, David. New agnathous
fishes from the
Pennsylvanian of Illinois
Carnaghi, Gary Louis. The
Kankakee Flood and the
origin of the Parkland Sand,
northeastern Illinois
Thompson, Ida. New fossil
polychaete from Essex,
Illinois

Kendall County
Sasman, Robert T. Verification
of the potential yield and
chemical quality of the
shallow dolomite aquifer in
DuPage County, Illinois

Knox County
Conkin, James E. Early
Mississippian
(Kinderhookian) smaller
foraminifera from the
McCraney Limestone of
Missouri and Illinois
Geodata International. Aerial
radiometric and magnetic
survey, Burlington National
Topographic Map,

York-Illinois Project Grandt, Alten F. Problems in reclaiming farmland in Illinois

Illinois/Iowa/Missouri; New

McSweeney, K. Subsurface horizon blending; an alternative strategy to B horizon replacement for the construction of post-mined soils

Snarski, R. R. Physical and chemical characteristics of pre-mine soils and post-mine soil mixtures in Illinois

U. S. Geological Survey. Land use and land cover and associated maps for Vincennes, Indiana, Illinois, Kentucky

La Salle County
Harrison, Wyman. Suitability
of dredged material for
reclamation of surface-mined
land; the Ottawa, Illinois,
Demonstration Project

SURVEY LIBRARY

Lake County

Reinertsen, David L. A guide to the geology of the Zion-Lake Bluff area

Lawrence County

Siefker, Joseph R. Gas chromatographic determination of organic compounds in river water

Lee County

Geodata International. Aerial radiometric and magnetic survey, Burlington National Topographic Map, Illinois/Iowa/Missouri; New York-Illinois Project U. S. Geological Survey. Aeromagnetic map of northwestern Illinois

Livingston County
Killey, Myrna M. The Dwight
mineralogical zone of the
Yorkville Till Member,
northeastern Illinois

Macon County

Lineback, Jerry A. The eastern margin of the Burlington-Keokuk (Valmeyeran) carbonate bank in Illinois

Macoupin County

Krothe, Noel C. Leaching of metals and trace elements from sulfide-bearing coal waste in southwestern Illinois

Madison County

Lineback, Jerry A. The eastern margin of the Burlington-Keokuk (Valmeyeran) carbonate bank in Illinois Treworgy, Colin G. Only minable coal is salable coal

Mason County

Geodata International. Aerial radiometric and magnetic survey, Burlington National Topographic Map, Illinois/Iowa/Missouri; New York-Illinois Project

Massac County

Wescott, William A.
Depositional setting and
history of the Tar Springs
Sandstone (Upper
Mississippian), southern
Illinois

McDonough County

Geodata International, Aerial radiometric and magnetic survey, Burlington National Topographic Map, Illinois/Iowa/Missouri; New York-Illinois Project Kearney, Michael S.

Photometric detection of soil moisture using color and color infrared films

McHenry County

Cobb, James C. Application of sedimentology to development of sand and gravel resources in McHenry and Kane counties, northeastern Illinois

Fraser, Gordon S. Late
Wisconsinan proglacial
sedimentation along the West
Chicago Moraine in
northeastern Illinois

Mercer County

Dmueti, J. A. I. Fluorine distribution with depth in relation to profile development in Illinois

Monroe County

Reinertsen, David L. Á guide to the geology of the Waterloo-Valmeyer area

Montgomery County

Habermann, Gail M. Soilscape analysis in terms of pedogeomorphic fabric; an explanatory study Lineback, Jerry A. The eastern margin of the

margin of the
Burlington-Keokuk
(Valmeyeran) carbonate bank
in Illinois

Morgan County

Naymik, Thomas G.
Characterization of a
contaminant plume in ground
water, Meredosia, Illinois

Moultrie County

Sale, Michael John.
Optimization techniques for instream flow allocations

Ogle County

U. S. Geological Survey, Aeromagnetic map of northwestern Illinois

Peoria County

Anonymous. Urban geology of America; Peoria, Illinois

Perry County

Fraunfelter, George H.

Megafossil zonation of the
Lingle and St. Laurent
limestones (Middle Devonian)
of southern Illinois and
southeastern Missouri

Gruner, Dennis B. Geochemistry of drainage from a coal refuse pile, Pyramid Mine, Perry County, Illinois McSweeney, K. Subsurface horizon blending; an alternative strategy to B horizon replacement for the

soils
Snarski, R. R. Physical and
chemical characteristics of
pre-mine soils and post-mine
soil mixtures in Illinois

construction of post-mined

Piatt County

Lineback, Jerry A. The eastern margin of the Burlington-Keokuk (Valmeyeran) carbonate bank in Illinois

Pike County

Frost, R. R. Effect of pH on adsorption of arsenic and selenium from landfill leachate by clay minerals Lazaro, T. R. Seasonal relations between streamflow and suspended-sediment discharge

Pope County

Klasner, J. S. Geologic map of the Lusk Creek Roadless Area, Pope County, Illinois Wescott, William A. Depositional setting and history of the Tar Springs Sandstone (Upper Mississippian), southern Illinois

Pulaski County

Kolata, Dennis R. Structural framework of the Mississippi Embayment of southern Illinois; annual progress report; fiscal year 1979

Randolph County

Indorante, S. J. Soil variability on surface-mined and undisturbed land in southern Illinois

Indorante, Sam J. Surface
 mining and reclamation;
 initial changes in soil
 character

Lineback, Jerry A. The eastern margin of the Burlington-Keokuk (Valmeyeran) carbonate bank in Illinois
Parmalee, Paul W. Vertebrate
remains from early European
and historic Indian
occupations at the Waterman

site, Randolph County,
Illinois

Wescott, William A.
Depositional setting and
history of the Tar Springs
Sandstone (Upper
Mississippian), southern
Illinois

Richland County

Mickle, James E.
Permineralized Alethopteris
from the Upper Pennsylvanian
of Dhio and Illinois

Rock Island County
Leary, Richard L. Early
Pennsylvanian geology and
paleobotany of the Rock
Island County, Illinois,
area; Part 1, Geology

Saint Clair County
Lineback, Jerry A. The eastern
margin of the
Burlington-Keokuk
(Valmeyeran) carbonate bank
in Illinois

Saline County

Lindorff, David E.
Hydrogeology of surface coal
mines in Illinois

Nelson, W. John. The Cottage Grove fault system in southern Illinois

Phillips, Tom L. Paleoecology of Middle Pennsylvanian age coal swamps in southern Illinois; Herrin Coal Member at Sahara Mine No. 6

Schuller, Rudolph M.
Evaluation of
laboratory-produced
leachates used for
environmental assessment of
coal refuse

Siegal, Sherman M. Subsurface geology of the upper Tradewater and lower Carbondale groups in South-central Saline County, Illinois

Schuyler County

Geodata International. Aerial radiometric and magnetic survey, Burlington National Topographic Map, Illinois/Iowa/Missouri; New York-Illinois Project Scotland County

Geodata International. Aerial radiometric and magnetic survey, Burlington National Topographic Map, Illinois/Iowa/Missouri; New York-Illinois Project Habermann, Gail M. Soilscape analysis in terms of

analysis in terms of
pedogeomorphic fabric; an
explanatory study

Shelby County

Bhowmik, Nani G. Hydraulics of flow in the Kaskaskia River, Illinois

Conkin, James E. Early Mississippian (Kinderhookian) smaller foraminifera from the McCraney Limestone of Missouri and Illinois

Dmueti, J. A. I. Fluorine distribution with depth in relation to profile development in Illinois Sale, Michael John.

Optimization techniques for instream flow allocations

Stephenson County

Daniels, J. J. Geophysical well logs for drill hole UPH-3, Stephenson County, Illinois

U. S. Geological Survey. Aeromagnetic map of northwestern Illinois

Whittecar, G. Richard.
Sedimentology and palynology
of middle Wisconsinan
deposits in the Pecatonica
River valley, Wisconsin and
Illinois

Union County

Fraunfelter, George H.

Megafossil zonation of the
Lingle and St. Laurent
limestones (Middle Devonian)
of southern Illinois and
southeastern Missouri
Wescott, William A.
Depositional setting and
history of the Tar Springs

Depositional setting and history of the Tar Springs Sandstone (Upper Mississippian), southern Illinois

Vermilion County

Jacobson, Russell J.
Strippable coal resources of
Illinois: Part 7, Vermilion
and Edgar counties

Kempton, John P. Ground-water resources of northern Vermilion County, Illinois Lineback, Jerry A. The eastern margin of the Burlington-Keokuk

(Valmeyeran) carbonate bank in Illinois

Moore, David Warren.
Stratigraphy of till and lake beds of late
Wisconsinan age in Iroquois and neighboring counties,
Illinois

Reinertsen, David L. A guide to the geology of the Danville area

Warren County

Blacic, J. D. Thermomechanical properties of Galesville Sandstone

Geodata International. Aerial radiometric and magnetic survey, Burlington National Topographic Map, Illinois/Iowa/Missouri; New York-Illinois Project

Wayne County

Cluff, Robert M. Natural gas potential of the New Albany Shale Group (Devonian-Mississippian) in southeastern Illinois

White County

Cluff, Robert M. Natural gas potential of the New Albany Shale Group (Devonian-Mississippian) in southeastern Illinois

Whiteside County
U. S. Geological Survey.
Aeromagnetic map of
northwestern Illinois

Will County

Bardack, David. New agnathous fishes from the Pennsylvanian of Illinois Hopkins, Lewis D. Analyzing floodplain policies using an interdependent land use allocation model

Sasman, Robert T. Verification

Sasman, Robert T. Verification of the potential yield and chemical quality of the shallow dolomite aquifer in DuPage County, Illinois Schultze, Hans-Peter.

Megapleuron zangerli, a new dipnoan from the Pennsylvanian, Illinois

Williamson County
Nelson, W. John. The Cottage
Grove fault system in
southern Illinois

Winnebago County
U. S. Geological Survey.
Aeromagnetic map of
northwestern Illinois

BIBLIOGRAPHY AND INDEX OF ILLINOIS GEOLOGY

ROCK-UNIT INDEX

Aux Vases Sandstone Cluff, Robert M. Middle Mississippian carbonates of the Illinois Basin; a seminar and core workshop

Backbone Limestone Goodwin, Jonathan H. High-calcium, high-reflectance limestone resources of Illinois

Banner Formation
Burris, Charles B. Assessment
of a regional aquifer in
central Illinois
Kempton, John P. Ground-water
resources of northern
Vermilion County, Illinois

Belle River Coal
Nance, Roger B. Strippable
coal resources of Illinois;
Part 8, Central and
southeastern counties

Bond Formation

Nance, Roger B. Strippable
coal resources of Illinois;
Part 8, Central and
southeastern counties

Reinertsen, David L. A guide
to the geology of the
Danville area

Borden Siltstone
Lineback, Jerry A. The eastern
margin of the
Burlington-Keokuk
(Valmeyeran) carbonate bank
in Illinois

Bristol Hill Coal Nance, Roger B. Strippable coal resources of Illinois; Part 8, Central and southeastern counties

Burlington Limestone
Goodwin, Jonathan H.
High-calcium,
high-reflectance limestone
resources of Illinois
Lane, H. Richard, The
Burlington Shelf

(Mississippian, North-central United States) Lineback, Jerry A. The eastern margin of the Burlington-Keokuk (Valmeyeran) carbonate bank in Illinois

Cahokia Alluvium
Burris, Charles B. Assessment
of a regional aquifer in
central Illinois

Calhoun Coal

Mickle, James E.
Permineralized Alethopteris
from the Upper Pennsylvanian
of Ohio and Illinois

Carbondale Formation
Bardack, David. New agnathous fishes from the Pennsylvanian of Illinois Jacobson, Russell J. Strippable coal resources of Illinois; Part 7, Vermilion and Edgar counties Krothe, Noel C. Leaching of metals and trace elements from sulfide-bearing coal waste in southwestern Illinois
Nance, Roger B. Strippable coal resources of Illinois:

coal resources of Illinois; Part 8, Central and southeastern counties Phillips, Tom L. Paleoecology

Phillips, Iom L. Paleoecology of Middle Pennsylvanian age coal swamps in southern Illinois; Herrin Coal Member at Sahara Mine No. 6

Reinertsen, David L. A guide to the geology of the Danville area

Schultze, Hans-Peter,
Megapleuron zangerli, a new
dipnoan from the
Pennsylvanian, Illinois

Shabica, Charles W.
Sedimentary structures from
the Carbondale Formation
(Middle Pennsylvanian) of
northern Illinois

Siegal, Sherman M. Subsurface geology of the upper

Tradewater and lower Carbondale groups in South-central Saline County, Illinois

Carmi Clay Member
Moore, David Warren.
Stratigraphy of till and
lake beds of late
Wisconsinan age in Iroquois
and neighboring counties,
Illinois

Cedar Valley Formation Winkle, Candace J. The paleoenvironment of the Cedar Valley Limestone (Middle Devonian) in northwestern Illinois

Clayton Formation
Kolata, Dennis R. Structural
framework of the Mississippi
Embayment of southern
Illinois; annual progress
report; fiscal year 1979

Colchester (No. 2) Coal Member Lindorff, David E. Hydrogeology of surface coal mines in Illinois

Conemaugh Group
Mickle, James E.
Permineralized Alethopteris
from the Upper Pennsylvanian
of Ohio and Illinois

Cypress Formation

Sullivan, Dan M. A study of
Indiana fault locations,
displacements, attitudes and
ages within a 200-mile
radius of New Madrid,
Missouri; annual progress;
fiscal year 1979

Danville Coal
Jacobson, Russell J.
Strippable coal resources of
Illinois; Part 7, Vermilion
and Edgar counties
Nelson, W. John. Faults and
their effect on coal mining
in Illinois

Dunleith Limestone
Goodwin, Jonathan H.
High-calcium,
high-reflectance limestone
resources of Illinois

Duquesne Coal

Mickle, James E.
Permineralized Alethopteris
from the Upper Pennsylvanian
of Ohio and Illinois

Dykersburg Shale

Chugh, Y. P. Moisture absorption and swelling behavior of the Dykersburg Shale

Equality Formation
Moore, David Warren.
Stratigraphy of till and
lake beds of late
Wisconsinan age in Iroquois
and neighboring counties,
Illinois

Fern Glen Limestone
Lane, H. Richard. The
Burlington Shelf
(Mississippian,
North-central United States)

Fort Payne Formation
Tripp, Angela M. Lower
Mississippian Fort Payne
Formation of southern
Illinois

Galesville Sandstone
Blacic, J. D. Thermomechanical
properties of Galesville
Sandstone

Glasford Formation
Burnis, Charles B. Assessment
of a regional aquifer in
central Illinois
Kempton, John P. Ground-water
resources of northern
Vermilion County, Illinois

Glen Dean Limestone
Goodwin, Jonathan H.
High-calcium,
high-reflectance limestone
resources of Illinois

Grand Tower Limestone
Goodwin, Jonathan H.
High-calcium,
high-reflectance limestone
resources of Illinois

Guttenberg Formation
Kolata, Dennis R.
Anomalocystitid mitrates
(Stylophora-Echinodermata)
from the Champlainian
(Middle Ordovician)
Guttenberg Formation of the

Upper Mississippi Valley region

Haney Limestone
Goodwin, Jonathan H.
High-calcium,
high-reflectance limestone
resources of Illinois

Harrisburg No. 5 Coal Nelson, W. John. Faults and their effect on coal mining in Illinois

Herrin Coal

Fraser, H. L. Analytical transmission electron microscopy in minerals processing

Jacobson, Russell J.
Strippable coal resources of
Illinois; Part 7, Vermilion
and Edgar counties
Lindorff, David E.

Hydrogeology of surface coal mines in Illinois

Nelson, W. John. Faults and their effect on coal mining in Illinois

Phillips, Tom L. Paleoecology of Middle Pennsylvanian age coal swamps in southern Illinois; Herrin Coal Member at Sahara Mine No. 6

Joachim Dolomite
Swingen, Regina Anne.
Evaluation of the St. Peter
Sandstone and Joachim
Dolomite for compressed air
energy storage, with
emphasis on thermal
properties

Joliet Formation
Frest, T. J. New Manicrinidae
(Crinoidea, Inadunata,
Dendrocrinina) from the
Silurian of Illinois and
Indiana

Kankakee Formation Schultze, Hans-Peter. Megapleuron zangerli, a new dipnoan from the Pennsylvanian, Illinois

Keokuk Limestone
Lineback, Jerry A. The eastern
margin of the
Burlington-Keokuk
(Valmeyeran) carbonate bank
in Illinois

Kewanee Group
Jacobson, Russell J.
Strippable coal resources of
Illinois; Part 7, Vermilion
and Edgar counties
Leary, Richard L. Early

Pennsylvanian geology and paleobotany of the Rock Island County, Illinois, area; Part 1, Geology Phillips, Tom L. Paleoecology of Middle Pennsylvanian age coal swamps in southern Illinois; Herrin Coal Member at Sahara Mine No, 6

Lingle Limestone
Fraunfelter, George H.
Megafossil Zonation of the
Lingle and St. Laurent
limestones (Middle Devonian)
of southern Illinois and
southeastern Missouri

Loudon Coal
Nance, Roger B. Strippable
coal resources of Illinois;
Part 8, Central and
southeastern counties

Mahomet Sand Member Kempton, John P. Ground-water resources of northern Vermilion County, Illinois

Martintown Unit
Whittecar, G. Richard.
Sedimentology and palynology
of middle Wisconsinan
deposits in the Pecatonica
River valley, Wisconsin and
Illinois

Mattoon Formation
Nance, Roger B. Strippable
coal resources of Illinois;
Part 8, Central and
southeastern counties

McCormick Group

Jacobson, Russell J.
Strippable coal resources of
Illinois; Part 7, Vermilion
and Edgar counties
Leary, Richard L. Early
Pennsylvanian geology and
paleobotany of the Rock
Island County, Illinois,
area; Part 1, Geology

McCraney Limestone
Conkin, James E. Early
Mississippian
(Kinderhookian) smaller
foraminifera from the
McCraney Limestone of
Missouri and Illinois

Jacobson, Russell J.

McLeansboro Group

Strippable coal resources of Illinois; Part 7, Vermilion and Edgar counties
Mickle, James E.
Permineralized Alethopteris from the Upper Pennsylvanian

of Ohio and Illinois

Meppen Limestone
Lane, H. Richard. The
Burlington Shelf
(Mississippian,
North-central United States)

Modesto Formation
Nance, Roger B. Strippable
coal resources of Illinois;
Part 8, Central and
southeastern counties
Reinertsen, David L. A guide
to the geology of the
Danville area

Neda Iron Formation
Kean, William F.
Paleomagnetism of the Late
Ordovician Neda iron ore
from Wisconsin, Iowa and
Illinois

New Albany Shale Group Barrows, Mary H. Petrology and maturation of dispersed organic matter in the New Albany Shale Group of the Illinois Basin Cluff, Robert M. Natural gas potential of the New Albany Shale Group (Devonian-Mississippian) in southeastern Illinois Nunfer, Edward B. Mudrock fabrics and their significance Stevenson, D. L. Geologic structure of the base of the New Albany Shale Group in Illinois

____Northview Shale
Lane, H. Richard. The
Burlington Shelf
(Mississippian,
North-central United States)

Oconee Coal
Nance, Roger B. Strippable
coal resources of Illinois;
Part 8, Central and
southeastern counties

Ogallala Formation
Eisel, Leo M. The national
ground water picture

Parkland Sand
Carnaghi, Gary Louis. The
Kankakee Flood and the
origin of the Parkland Sand,
northeastern Illinois

Peoria Loess
Kearney, Michael S.
Photometric detection of soil moisture using color and color infrared films

Neitzel, Robert S. A suggested technique for measuring landscape changes through archaeology

Petersburg Formation
Sullivan, Dan M. A study of
Indiana fault locations,
displacements, attitudes and
ages within a 200-mile
radius of New Madrid,
Missouri; annual progress;
fiscal year 1979

Pierson Limestone
Lane, H. Richard. The
Burlington Shelf
(Mississippian,
North-central United States)

Racine Dolomite
Frest, T. J. New Manicrinidae
(Crinoidea, Inadunata,
Dendrocrinina) from the
Silurian of Illinois and
Indiana

Reeds Spring Limestone
Lane, H. Richard. The
Burlington Shelf
(Mississippian,
North-central United States)

Saint Clair Limestone Goodwin, Jonathan H. High-calcium, high-reflectance limestone resources of Illinois

Saint Joe Formation
Lane, H. Richard. The
Burlington Shelf
(Mississippian,
North-central United States)

Saint Laurent Formation
Fraunfelter, George H.
Megafossil zonation of the
Lingle and St. Laurent
limestones (Middle Devonian)
of southern Illinois and
southeastern Missouri

Saint Louis Limestone
Cluff, Robert M. Middle
Mississippian carbonates of
the Illinois Basin; a
seminar and core workshop
Goodwin, Jonathan H.
High-calcium,
high-reflectance limestone
resources of Illinois

Saint Peter Sandstone
Lindorff, David E.
Hydrogeology of surface coal
mines in Illinois
Swingen, Regina Anne.
Evaluation of the St. Peter
Sandstone and Joachim

Dolomite for compressed air energy storage, with emphasis on thermal properties

Sainte Genevieve Limestone
Cluff, Robert M. Middle
Mississippian carbonates of
the Illinois Basin; a
seminar and core workshop
Goodwin, Jonathan H,
High-calcium,
high-reflectance limestone
resources of Illinois

Salem Limestone
Goodwin, Jonathan H.
High-calcium,
high-reflectance limestone
resources of Illinois

Snider Till Member
Moore, David Warren,
Stratigraphy of till and
lake beds of late
Wisconsinan age in Iroquois
and neighboring counties,
Illinois

Spar Mountain Sandstone
Cluff, Robert M. Middle
Mississippian carbonates of
the Illinois Basin; a
seminar and core workshop

Spoon Formation
Siegal, Sherman M. Subsurface
geology of the upper
Tradewater and lower
Carbondale groups in
South-central Saline County,
Illinois

Springfield Coal Member
Sullivan, Dan M. A study of
Indiana fault locations,
displacements, attitudes and
ages within a 200-mile
radius of New Madrid,
Missouri; annual progress;
fiscal year 1979

Tar Springs Sandstone
Wescott, William A.
Depositional setting and
history of the Tar Springs
Sandstone (Upper
Mississippian), southern
Illinois

Tradewater Group
Siegal, Sherman M. Subsurface
geology of the upper
Tradewater and lower
Carbondale groups in
South-central Saline County,
Illinois

Ullin Limestone
Goodwin, Jonathan H.
High-calcium,
high-reflectance limestone
resources of Illinois

Waldron Shale
Frest, T. J. New Manicrinidae
(Crinoidea, Inadunata,
Dendrocrinina) from the
Silurian of Illinois and
Indiana

Wapsipinicon Limestone Goodwin, Jonathan H. High-calcium, nigh-reflectance limestone resources of Illinois

Wedron Formation
Burris, Charles B. Assessment
of a regional aquifer in
central Illinois
Moore, David Warren.
Stratigraphy of till and
lake beds of late
Wisconsinan age in Iroquois
and neighboring counties,
Illinois

Yorkville Till Member
Killey, Myrna M. The Dwight
mineralogical zone of the
Yorkville Till Member,
northeastern Illinois
Moore, David Warren.
Stratigraphy of till and
lake beds of late
Wisconsinan age in Iroquois
and neighboring counties,
Illinois





