
Records
Of the
City of Caltimore
(Eastern and Mestern
Precinct Commissioners)
1810–1817




THE LIBRARY
OF
THE UNIVERSITY
OF CALIFORNIA
LOS ANGELES

Ml 700

Ougerst P. Brionauge/ Color



Digitized by the Internet Archive in 2007 with funding from Microsoft Corporation



RECORDS

OF THE

CITY OF BALTIMORE

EASTERN PRECINCTS COMMISSIONERS
1812–1817.

WESTERN PRECINCTS COMMISSIONERS
1810–1817.

ISSUED BY
WILBUR F. COYLE
CITY LIBRARIAN
BALTIMORE
1909

PRESS OF KING BROS., BALTIMORE, MD.

EXPLANATORY PREFACE.

This book contains all the records of the Eastern Precinct Commissioners 4812 to 4817; and the Western Precinct Commissioners 4810 to 4817.

The Commissioners were authorized to lay out, grade, level, open streets, etc., in new precincts of Baltimore, East and West of Jones' Falls, which were contiguous to Baltimore, and were annexed in 1816.

The Commissioners' work was in anticipation of an extension of the City boundaries and was mostly performed before the actual extension. Though their duties were identical in their respective precincts, they were separate and distinct bodies.

The Precinct Commissioners often worked with the City Commissioners when the grade of a street to be established extended in both the City and Precincts.

This book completes the Records of Baltimore City from 1729 to 1813, of this particular character, which are in volumes entitled:

"First Records of Baltimore Town & Jonestown, 1729 to 1797."

"Records of the City of Baltimore (City Commissoiners), 1797 to 1813."

"Records of the City of Baltimore (City Commissioners) (Supplement), 1729-1813."

"Records of the City of Baltimore (Special Commissioners), 1782 to 1797."

"Records of the City of Baltimore (Eastern Precinct Commissioners), 1812 to 1817, and (Western Precinct Commissioners), 1810 to 1817," which were published under the same auspices in the order named.

This printed copy has been made to conform to the original in every possible detail.

WHLBUR F. COYLE.

City Librarian.

Baltimore, August 1st, 1909.



Eastern Precinct Commissioners' Records

1812-1817

(Chronologically Arranged)



An ACT to appoint commissioners to grade, level, pave and repair the streets, squares, lanes and alleys in that part of the eastern precincts of Baltimore therein described, and for other purposes.—1811, ch. 138.

By this Act the inhabitants who are qualified to vote for delegates, residing within the following limits, to wit: Beginning at the intersection of the lines of the city and precincts in Market street, Fell's Point, and running thence with the east side of a road which runs from the said street northwardly and west of the Hospital, until it intersects Harford run; thence with a straight line southwardly to the intersection of Aisquith street and the old Harford road; thence with a straight line westerly to a new street laid out by Dr. Stevenson, immediately south of his house; thence with the north side of the said street to Jones' Falls; thence with the said Falls to the line of the city, and thence with the lines of the city to the beginning; on the first Monday of March next, and on the first Monday of March in every year thereafter, were to elect by ballot five persons residing within said limits, as commissioners of the eastern precincts of Baltimore. Levy court to appoint judges of elections—commissioners declared to be a body politic, their duties, &c.

The supplement relates to sinking wells and erecting pumps, removal of unisances, &c., and impowers the commissioners to appoint one or more superintendents of chinney sweepers with the same power, and under similar regulations, with those appointed by ordinance in the city.]

[From Boundaries of Baltimore and Acts of Assembly 1729 to 1830.]

Eastern precinct commissioners. ΛCT relating to the city of Baltimore, 1817—ch. 148.

Powers transferred to Mayor and City Council.

8. And BE IT ENACTED, That all the powers, privileges, rights and property vested in or granted to the commissioners of the western precincts. the commissioners of the eastern precincts of Baltimore, or their respective officers, the commissioners of the western precincts market, or the commissioners of the eastern precincts market, shall be, and the same are hereby, vested in the Mayor and City Council of Baltimore as fully and for the like purposes as the same were possessed by the above named boards or officers respectively; and that the acts entitled "An Act to appoint commissioners to grade and level the several streets, squares, lanes and alleys in the precincts of Baltimore," and "An Act to appoint commissioners to grade, level, pave and repair the streets, squares, lanes and allevs in that part of the eastern precincts of Baltimore therein described, and for other purposes," and the several supplements to those Acts, be, and the same are hereby repealed, except so far as relates to rights acquired under the said boards and to suits now depending in which any of the said commissioners are parties, or there remain contracts mexecuted or claims unliquidated in which they are respectively interested, for the completion of which the Mayor and City Council shall provide.

[From Boundaries o Baltimore, Acts of Assembly 1729-1830.]

PROCEEDINGS OF THE COMMISSIONERS OF THE EASTERN PRECINTS OF BALTIMORE 1812

James C Dew Clerk

EASTERN PRECINTS, March 4th 1812

The Commissioners met and being duly qualified proceeded to buisness.

Daniel Conn was nominated and elected Chairman of the board.

James C Dew being in nomination for Clerk was duly elected and qualified.

Motion made and seconded, it was Unanimously adopted that the Office of the Commissioners shall be kept at No. 87 Harford Street in said Precints.

Motion of the Chairman and Seconded, was adopted that Adam Denmead and Hezekiah Price wait on the different Surveyors and report at their next stated meeting.

Motion was made and Seconded, was Adopted that the Stated Meeting be on Thursdays in each and every Week at 10 O'Clock A. M.

Received a Petition from the Inhabitants of Potter Street to Grade, level & Pave, and Acted on in due form.

by Order

James C Dew Clk

EASTERN PRECINTS COMMISSIONERS OFFICE BALTIMORE March 12 1812

Motion Made and Seconded for an Election for a Surveyor Jehu Boulden was Unanimously Elected.

Motion made and Seconded it was agreed that the Petition from the Inhabitants of French Street lay over to the next Stated meeting and a Committee consisting of Three, viz Hezekiah Price, Adam Denmead, and Joshua Fort are appointed to make the necessary enquiries on the subject contained in the Petition.

Received a Petition from the Inhabitants of McElderys Street to Grade the same from Asquiths Street to Potters Street, and acted on it in due form.

by Order

James C Dew Clk

EASTERN PRECINTS COMMISSIONERS OFFICE March 19, 1812

Eastern Precints Commissioners Met.

$$\left.\begin{array}{c} \text{Daniel Conn} \\ \text{John M Smith} \\ \& \\ \text{Joshua Fort} \end{array}\right\} \text{Present.}$$

And Proceeded to buisiness, The Committee apointed at the last meeting on the Petition from the Inhabitants of French Street reported favourable, and the board acted on the same in due form.

The Chairman appointed a Committee of Two of the board viz. John M Smith and Joshua Fort, to make the necessary enquiry on the Petition from the Inhabitants of Low Street and to Report at the next Stated Meeting.

Received a Petition from the Inhabitants of Harford Street to Grade, Level, and Pave the Same, from Bridge Street until it intersects the old Joppa Road and acted on in due form.

by Order

James, C Dew. Clk

EASTERN PRECINTS COMMISSIONERS OFFICE March 26th 1812.

Eastern Precincts Commissioners Met Viz.

The Committee appointed at the last meeting to Examine, the Situation of Low Street as Petitioned for, reported that there should not be any alteration in the Grade as now established in part.

The Petition for Grading, and Paveing the same were acted on in due form.

by Order

JAMES C DEW, Clk

EASTERN PRECINTS COMMISSIONERS OFFICE April 2d 1812

Eastern Precints Commissioners Met Viz.

And proceeded to buisiness. Received a Petition from the Inhabitants of Green Street to Grade, level, pave, and Remove Nuicences and Pave, the Foot Ways from Low St. Southward to the City line, and Acted on the same in due form.


by Order.

James C Dew, Clk

EASTERN PRECINTS COMMISSIONERS OFFICE

April 6. 1812

Eastern Precints Commissioners Met as p. Advertizement on Potters Street.



And Received from the City Commissioners, that they could not attend as requested to act in Conjunction with the above

Commissioners Consequently adjourned until to Morrow 9 O'Clock

by Order

JAMES C DEW Clk

EASTERN PRECINTS COMMISSIONERS OFFICE April 7th 1812

Eastern Precints Commissioners Met agreeable to Adjournmt. on the 6th Inst. on Potters Street.

Daniel Conn
Hezekiah Price
Adam Denmead
John M Smith
&
Joshua Fort

Daniel Conn
Present with their
Surveyor.

After making Sundry experiments, Resolved that Potter Street from the small Alley Purchased by the Corporation to Conduct the water from Potters Street into Green Street, and from thence into High Street shall have an asscent of Two thirds of an Inch in every Ten feet to the N W Gutter of McElderys Street, thence to have an Asscent of one Inch in every Ten feet to the part of Union Street, which is now Paved, Provided the Consent of the Holders of Property on Union Street can be Obtained to take up Fifty feet of the present Pavement, and in Case their assent can not be obtained, then the Asscent from McElderys Street to Union Street to be One & a quarter Inches in Ten feet more or less to meet Union Street Payement. Also that the Grade of the said Potters Street South of the said Alley to the City Line shall intersect such grade as the City Commissioners may Adopt beyond the City Line, which Shall be Five Inches in Every Ten feet.

by Order

James C Dew. Clk

EASTERN PRECINTS COMMISSIONERS OFFICE.

April 9. 1812

do Commissioners Met Viz.

Adam Denmead
John M Smith
&
Daniel Conn

Commissioners Met Viz.

And proceeded to buisiness, After having some Conversation agreed that Cry and Hetzeter should pave Potters Street Agreeable to their Proposals, and to receive the Money as it can be Collected by the Clerk under our directions


by Order

James C Dew. Clk

BALTIMORE COUNTY EASTERN PRECINTS COMMISSIONERS OFFICE

April 13th 1812.

Eastern Precints Commissioners Met on McElderys Street agreeable to Advertizement.



And in Consequence of the Inclemmency of the Weather and the Surveyors not Attending adjourned until Saturday the 18th Inst at 10 O'Clock A. M.

by Order

James C Dew. Clk

April 16th 1812.

Eastern Precints Commiss Met.

John M Smith
Joshua Fort
Adam Denmead
&
Hezekiah Price

There being no business before the board Adjourned

by Order

James C Dew. Clk

BALTIMORE COUNTY EASTERN PRECINTS OFFICE

Apl 18, 1812.

Eastern Precints Commissioners met as p. Advertisement on Harford Street, Viz.

Daniel Conn
Adam Denmead
John M Smith
&
Surveyor.

After making sundry experiments thought proper to Adjourn the Grading of Harford Street until Tuesday 28th Inst for the purpose of giving the parties concerned an opportunity of pointing out and devising means to the Commissioners a better mode of carrying the water of Harford Street then in a Streight direction down Bridge Street, Consequently adjourned until Tuesday 28th Inst at 10 O'Clock A. M.

by Order

JAMES C DEW. Clk

April 18. 1812.

Eastern Precints Commissioners met as p. adjournment on the 13th Inst. on McElderys Street Viz.

Daniel Conn
John M Smith
Joshua Fort
& Surveyor to Grade said
McElderys St.

Resolved. That the grade begin at the N E Gutter of Potters Street and McElderys Street from thence to the North East Gutter of Liberty Street with an Asscent of Two thirds of an Inch in Every Ten Feet, from thence to North West Gutter of Friendship Street an asscent of one Inch in Ten feet from thence to the N E Gutter of said Friendship Street, an asscent of One & half Inches in Ten feet, thence to the N W line of Asquith Street with an asscent of Eight & half Inches in every Ten feet.

by order

James C Dew. Clk

BALTIMORE COUNTY EASTERN PRECINTS COMMISSIONERS OFFICE

April 20th 1812.

Eastern Precints Commissioners met. on French Street as p. Advertisement.

John M Smith
Daniel Conn
Adam Denmead
Present.

And in Consequence of the City Commissioners not being present to Act in Conjuction adjourned Until Tuesday 21st Inst. at 10 O'Clock A. M.

by order

JAMES C DEW. Clk

April 21st 1812.

Eastern Precints Commissioners Met on French Street as p. adjournment on the 20th Apl 1812.

Daniel Conn

John M Smith
Joshua Fort
Daniel Conn

Present with their Surveyor
to Act in Conjuction with
the

Resolved. That from the East Gutter of Jones Street to the East Gutter of High Street have an asscent of about one & Three quarters of an Inch in Every Ten feet to intersect the Present Pavement from High Street, to have a regular Grade to Opposite the South Side of Center Street which is to be run across French Street as Graded with an Inch in Ten feet, descent from the South West Gutter of Green Street, Thence asscending to Green St on the same Grade of one Inch in Ten

City Commissioners and after making Sundry Appointments

feet, thence from the East Gutter of Green Street to the York Road at about one & Three quarters Inches in Ten feet to Six Inches below the Gutter on the West side of Forrest Street Provided leave can be obtained of the Road Company to take up and Pave a Gutter a cross the said Road. If not obtained Then to run from Green Street Gutter to Forrest Street Gutter on an even Grade.

by Order

JAMES C DEW. Clk

BALTIMORE COUNTY EASTERN PRECINTS COMMISSIONERS OFFICE

April 23d 1812.

Eastern Precints Commissioners met.

 $\left. \begin{array}{c} \operatorname{Adam\ Denmead} \\ \operatorname{John\ M\ Smith} \end{array} \right\} \operatorname{Present}.$

In Consequence of not having a quorum Adjourned by Order

James C Dew. Clk

April 24th 1812.

Eastern Precints Commissioners met on French Street to Condemn the same for a Publick High Way.

Daniel Conn
Hez. Price
John M Smith
Joshua Fort
A Denmead

Present with their
Surveyor.

Resolved. That the commencement be at the Corner of House South 73 West Forty Nine feet Six Inches meeting a Point Fifty Two Feet three Inches from the East Corner of John M Doblers Brick House, then Running to the North Side of Union Street Six Inches Northwestardly from the West Corner of William Fultons House, Thence Westwardly along the Front of Thomas Wheelers Brick House. Which Width of said French Street from the York Road to Green Street to be Forty Feet, from thence to Union Street to be the same Width, from thence on the West side with a Streight line to Misses Slyes House, which shall determine the Width of that, from thence to High Street to be Forty feet in Width, and from thence to Jones Street The Permanent Houses shall determine the width thereof

by Order

James C Dew. Clk

BALTIMORE COUNTY EASTERN PRECINTS COMMISSIONERS OFFICE

April 28 1812.

Eastern Precents Commissioners met for adjournment on the 18th Inst on Harford Street Viz.

Daniel Conn
Hez. Price
John M Smith
Joshua Fort

Present with their
Surveyor.

After making sundry Experiments—— Resolved, that the Grade of Harford Street commence at the South Corner of

Union & Bridge Streets, and asscend to East Street with an asscent of Three quarters of an Inch in every Ten Feet, Thence to the Pump, to Asscend Three quarters of an Inch in every Ten Feet, The bottom of the Gutter to be Six feet Two Inches below the bottom of bottom of the Pump Stock, Thence to the North East Corner of William Laffertys Lott, to asscend Three quarters of an Inch in every Ten feet, from thence to the south side of Asquith St, to Asscend one Inch and seven Tenths in every Ten feet, from thence to the old Joppa Road, to asscend One Inch & 7/10 in every Ten feet.

by Order

James C Dew. Clk

BALTIMORE COUNTY EASTERN PRECINTS COMMISSIONERS OFFICE

Apl 30 1812.

Eastern Precints Commissioners Met Viz.

Adam Denmead Joshua Fort John M Smith

Resolved. That the report of the Committee on Low Street the 26th of March 1812, be and is hereby confirmed and directed to be paved by Cry & Hetzeler on the same Terms as Potters Street.

by Order

James C Dew. Clk

BALTIMORE COUNTY EASTERN PRECINTS COMMISSIONERS OFFICE

May 2d 1812.

Eastern Precints Commissioners Met on Green Street as p. Advertisement Viz.

Joshua Fort
Adam Denmead
John M Smith
Daniel Conn

And in consequence of the City Commissioners not attending and the inclemency of the weather, adjourned Until Saturday 9th Inst at 4 O'Clock P M.

by Order

James C Dew. Clk

BALTIMORE COUNTY PRECINTS COMMISSIONERS OFFICE

May 7. 1812.

Eastern Precints Commissioners Met Viz.

Joshua Fort
Adam Denmead
John M Smith

Received a Petition from the Inhabitants of A Twenty feet Alley between Eden Street and Strawberry Ally and North of Pitt Street Extended to remove the obstructions out of said Alley and the Nuisances that are or may be in the Neighborhood, and acted on the same in due form & ordered to be advertized until the 8th June Next.

by Order

JAMES C DEW. Clk

BALTIMORE COUNTY EASTERN PRECINTS COMMISSIONERS OFFICE

May 9th 1812.

Eastern Precints Commissioners as p. adjournment on the 2d of May on Green Street.

 $\left.\begin{array}{c} \text{John M Smith} \\ \text{Adam Denmead} \end{array}\right\} \\ \text{Present with their Surveyor,} \\$

And acted in conjunction with the City Commissioners.

Resolved, That the South West Gutter of Green Street commence at the North West Gutter of Pitt Street Asscend Three Inches in Ten feet to the distance of Twenty feet, then to descend to the Gutter of Necessity Alley. The North East Gutter of Green Street to commence at the North West Gutter

of Pitt Street and Asscend three Inches in Ten feet, to the distance of Six feet then with a Regular descent to the Gutter of Necessity Alley

by Order

James C Dew Clk

BALTIMORE COUNTY EASTERN PRECINTS COMMISSIONERS OFFICE

May 14. 1812.

Eastern Precints Commissioners Met Viz.

Adam Denmead
John M Smith
Daniel Conn
Present.

And Proceeded to business, after Reading the Proceedings of the 9th May Inst on Green Street.

Resolved, That there should be no alteration in the Grade of Green Street from Necessity Alley to Pitt Street.

Resolved. That the commencement of ye East Gutter of Green Street, be at the south East Gutter of Green & Low Streets, Asscending to the Bend in Green Street to the bottom of the Gutter as now Paved, and the West Gutter of Green Street to commence at the South West Gutter of Green & Low Streets, and asscend to the bend in Green Street to the bottom of the Gutter as now Paved, From thence Southwardly to Necessity Alley to remain in grade as now Paved.

Resolved. That Cry & Hetzeler pave Harford Street agreeto their Proposals.

by order

James C Dew. Clk

BALTIMORE COUNTY EASTERN PRECINTS COMMISSRS OFFICE

May 21st 1812.

Eastern Precints Commissioners Met Viz.

John M Smith
Daniel Conn
Adam Denmead

Present & Proceeded
to Buisiness.

Resolved. That Elisha Bailey and J Bailey Pave French Street agreeable to their Proposals Signed by the Clerk.

Received a Petition from the Inhabitants of Union Street to Grade, level, & Pave Union Street from Bridge Street to Low Street, Ordered to be advertised until the the 20th June next 4 O'Clock.

by order

JAMES C DEW. Clk

BALTIMORE COUNTY EASTERN PRECINTS COMMISSIONERS OFFICE

May 28" 1812.

Adam Denmead
Joshua Fort
John M Smith

Present.

After reading the proceedings of the last Meeting adjourned by Order

James C Dew. Clk

BALTIMORE COUNTY EASTERN PRECINTS COMMISSR OFFICE

June 4th 1812

Daniel Conn
Adam Denmead
John M Smith
Joshua Fort

And Hez Price
Present.

Resolved. That a Loan of Two Hundred Dollars be obtained to Enable Cry & Hetzeler to go on Paving Potters Street & to be continued until the amount can be collected of the Inhabitants by the Clerk, and the amnt of Interest to be Charged to the Property Holders on Potters Street it being a Necessary expence

by order

James C Dew, Clk

June 8th 1812.

Eastern Precints Commissioners Met.

On Twenty feet Alley (or Union Alley) agreeable to advertizement.

 $\left. \begin{array}{c} {\rm Joshua\ Fort} \\ {\rm John\ M\ Smith} \end{array} \right\} {\rm Present}.$

Not having a quorum adjourned until Thursday 11th Inst at 12 O'Clock A M.

by order

JAMES C DEW. Clk

BALTIMORE COUNTY EASTERN PRECINTS COMMISSIONERS OFFICE

June 11, 1812.

Eastern Precints Commissioners Met Viz.

John M Smith
Daniel Conn
Joshua Fort
Hez. Price

Received a Petition from sundry Inhabitants, or Owners, of Property on old Joppa Road for condemning the same from Bridge Street extended to the Road West of the Hospital, and joins that part laid down by the Levy Court of Baltimore County and acted on in due form of Law, and Ordered to be advertized until the 16th of July next 11 O'Clock A M.

Resolved That John M Smith and Joshua Fort are appointed to examine into the situation of Union Alley And report at this office at 3 O'Clock P M. The Committee reported that the Obstructions and Nnisances on said Union Alley had not been removed and is very offencive to the Property Holders on said Union Alley & injurious to Health.

by order

James C Dew. Clk

June 11th 1812.

Eastern Precints Commissioners met on Union Alley.

Daniel Conn
John M Smith
Joshua Fort

Present.

Resolved. That the Property Holders on Union Alley be and they are directed to remove all Obstructions, out of said Alley consisting of Fences, Tubs, &c &c Also all Nuisances, that is or may be in said Alley, and to have the same compleated in Ten Days from the date hereof this Notice, and from time to time to continue to keep the same Clean and in good order, otherwise the Commissioners, will do the same at the Expence of those Offending in due form of Law.

by order

James C Dew. Clk

BALTIMORE COUNTY EASTERN PRECINTS COMMISSIONERS OFFICE

June 18, 1812.

Eastern Precincts Commissioners met, Viz.

Daniel Conn
Adam Denmead
John M Smith
Joshua Fort

Present.

Resolved. That a loan of Five Hundred Dollars be obtained for Cry & Hetzler and continued on until Colletd and the Interest to be charged to the Property Holders on Potters Street. Received a petition from the Property Holders on McElderys St. between Potters Street and Asquith Street to pave the same and ordered to be advertised until the 18th July next.

by Order

JAMES C DEW. Clk

June 18 1812.

Eastern Precints Commissioners Met on Harford Street.

Daniel Conn
John M Smith
Adam Denmead
Joshua Fort.

Present.

Resolved. That the southeast side of Harford Street commenced at the Northwest corner of Samuel Longs Brick House near the corner of Harford & Union Streets, and thence with a Streight line until it comes to a point Forty Nine feet Six Inches distance South East from the South East corner of John Murrays Brick House near the old Joppa Road, the said Harford Street to be of the width of Forty Six feet Nine Inches from Bridge Street to the old Joppa Road, and the same is hereby condemned for a Publick High Way for Ever.

by order

James C Dew. Clk

BALTIMORE COUNTY EASTERN PRECINTS COMMISSIONERS OFFICE

June 25" 1812.

Eastern Precints Commissioners Met.

Daniel Conn Adam Denmead John M Smith

Resolved. That a Loan of Two Hundred and fifty dollars be obtained to enable the Pavers to go on Paveing of Green Street and the Interest to be Charged to the Property Holders on Green Street it being a Necessary Expense.

by Order

JAMES C DEW Clk

July 2d 1812.

Eastern Precints Commissioners met.

Hezekiah Price
Adam Denmead
John M Smith
Joshua Fort

Present.

Received a Petition from the Property Holders on Liberty Street to grade, Level, & Pave the same from McElderys Street to the North extention of Asquith Addition to Baltimore Town, and acted on the same in due form and ordered to be advertized until the first of August next at 8 O'Clock A M.

Resolved. That Lyon & Sommerville Pave Union Street agreeable to their proposals with the addition of one Row of Flag Stones.

by order

James C Dew. Clk

BALTIMORE COUNTY EASTERN PRECINTS COMMISSES OFFICE

July 7th 1812.

Eastern Precints Commissioners Met on Union St.

John M Smith
Adam Denmead
Hezekiah Price

Resolved. That Union Street commence as follows to Wit.—Begining for the North East side thereof, on the southeast line of Bridge Street Southwestardly Fifteen Feet Seven Inches from the West Corner of Samuel Longs Two Story Brick House, and runing thence Southeastwardly to Low Street, Thirty feet Three Inches North castwardly, from the Eastwardly from the East Corner of Henry Hardestys Two Story Brick House, and the South West line of said Street, begin as aforesaid on the South East Side of Bridge Street, and Southwestardly forty Five feet Ten Inches from the West Corner of Samuel Longs Two Story Brick House, and runing Southeast-

wardly to the East Corner of Nathan G Brisons Two Story Brick House, thence to Continue the same to Low Street, passing the East Corner of Henry Hardestys Two Story Brick House.

Resolved. That Union Street assend in grade from the South East Gutter of Bridge Street to the line of Bridge Street Twelve Inches, and thence to descend to the Northwest gutter of Low Street.

by order

JAMES C DEW, Clk

BALTIMORE COUNTY EASTERN PRECINTS COMMISSIONERS OFFICE

July 9th 1812.

Eastern Precincts Commissioners Met.

Daniel Conn
Joshua Fort
John M Smith

Present.

Received Sundry Proposals for paving McElderys Street and Liberty Street after Reading them over concluded that Cry & Hetzlers were on the best Terms.

Resolved, That Cry & Hetzlers pave McElderys Street and Liberty Street agreeable to their proposals.

p'z order

JAMES C DEW. Clk

BALTIMORE COUNTY EASTERN PRECINTS COMMISSIONERS OFFICE

July 16, 1812.

Eastern Precints Commissioners Met.

John M Smith
Joshua Fort

Present.

And not having a quorum adjourned, also Adjourned the Location of the old Joppa Road Until the 23d Inst at 11 O'Clock A M.

by Order

JAMES C. DEW, Clk

July 23d 1812.

Eastern Precints Commissioners met.

 $\left. \begin{array}{c} {\rm Adam\ Denmead} \\ {\rm John\ M\ Smith} \\ {\rm Joshua\ Fort} \end{array} \right\} {\rm Present}.$

Resolved. That the postponement of the old Joppa Road be until further Orders.

by order

James C Dew. Clk

BALTIMORE COUNTY EASTERN PRECINTS COMMISSIONERS OFFICE

July 30th 1812.

Eastern Precints Commissioners Met.

After Reading the Proceedings of the last Meeting concluded to go to green Street to make out a platt for Paveing Tax.

by order

JAMES C DEW. Clk

BALTIMORE COUNTY EASTERN PRECINTS COMMISSIONERS OFFICE

Augt 6, 1812.

Daniel Conn
John M Smith
Joshua Fort

Received. A Petition from Sundry Property property Holders on a Nine feet Alley West of Potters Street Praying that a Nuisance may be removed from some Lots to George Adreon Adjoining said Alley and Acted on in due form of Law.

by order

JAMES C DEW. Clk

August 13th 1812.

Adam Denmead
Joshua Fort
John M Smith

Present.

After reading over the Proceedings of last Meeting adjourned by order

James C Dew. Clk

BALTIMORE COUNTY EASTERN PRECINTS COMMISSRS OFFICE

Augt 27. 1812

Commissioners met.

 $\left. \begin{array}{c} John \ M \ Smith \\ Adam \ Denmead \\ Joshua \ Fort \end{array} \right\} Present.$

After reading the Proceedings of the last meeting, Established the grade of Liberty Street from the intersection of the same with McElderys Street Northwardly to the Extremity of the said Liberty Street, Begining at the North westerly Corner of the intersection of the said Liberty Street and Liberty Street, and McElderys Street and runing with an asscent of Two thirds of an Inch in Ten feet, to the North Extremity of the said Liberty Street.

from laying there for the future, at Twelve & half Cents pr Load within the Space of one Month from the present date.

by order

JAMES C DEW. Clk

BALTIMORE COUNTY EASTERN PRECINTS COMMISSRS OFFICE

Sept. 3d 1812.

Commissioners Met

After reading over the Proceedings of the last meeting Adjourned.

by Order

James C Dew. Clk

BALTIMORE COUNTY EASTERN PRECINTS COMMISSIONERS OFFICE

September 10th, 1812.

Commissioners Met

Daniel Conn
Adam Denmead
John M Smith
Joshua Fort

Resolved. That Henry Anderson fill up the Footways on Union Street at 18½ Cents p. Load, within the space of Seven Weeks from this date and Collect the Money for the same under the direction of the Commissioners. The said filling up to be Sufficiently high as to discharge all the water from the said Footways over the Kirb Stones. The Clerk to assertain and inform Henry Anderson who if any of the Propriertys will fill them up themselves in due time.

by order

JAMES C DEW. Clk

Sepr 17. 1812.

Commissioners Met.

Adam Denmead
John M Smith
Joshua Fort

After reading over the last Proceedings adjourned.

by order

JAMES C DEW. Clk

BALTIMORE COUNTY EASTERN PRECINTS COMMISSIONERS OFFICE

September 21st 1812.

Commissioners met on McElderys Street.

Adam Denmead
Joshua Fort
John M Smith
Daniel Conn

Present and James Baker
Surveyor.

Resolved. That the commencement of McElderys Street be at the North East corner of Wm Powells Two Story Brick House on the South West Corner of Potters Street & McElderys Street and thence runing North 71 degrees East along the North East Corner of Mrs Tannocks Brick House and to Continue the Same to Asquith Street.

by order

JAMES C DEW. Clk

BALTIMORE COUNTY EASTERN PRECINTS COMMISSIONERS OFFICE

September 22d—1812.

Commissioners Met on Liberty Street.

Daniel Conn
Hezekiah Price
Joshua Fort & Surveyor.—
John M Smith

Resolved. That Liberty Street commence at the corner of John Oakleys Lott North 71 degrees East distance One Hundred and Twenty Feet Six Inches, from the North East corner of Wm Powells Two Story Brick House, and from thence North 18% West to the Extremity of Liberty Street as laid down by Wm Asquith in his Addition to Baltimore Town.

by order

JAMES C DEW Clk

BALTIMORE COUNTY EASTERN PRECINTS COMMISSIONERS OFFICE

October 1 1812.

Commissioners Met.

 $\left. \begin{array}{c} \text{John M Smith} \\ \text{Adam Denmead} \end{array} \right\} \text{Present.}$

Not having a Quorum adjourned

by order

JAMES C DEW Clk.

BALTIMORE COUNTY EASTERN PRECINTS COMMISSIONERS OFFICE

Octor 8 1812.

Commissioners Met on French Street.

Hezekiah Price
John M Smith
Adam Denmead

Present with James Baker
Surveyor

And in consequence of not having the Necessary papers to Establish the West line of French Street adjourned

by order

James C Dew. Clk

October 9th 1812.

Commissioners Met on French Street.

Hezekiah Price Adam Denmead John M Smith Present with James Baker Surveyor.

After Runing the lines of Coles Harbour, assertained that there is Sufficient Ground to Admit of French Street being Forty feet in width

Received a Petition from the Inhabitants of a Nine feet Alley West of Potters Street, and acted on it in due form of Law.

by Order

James C Dew. Clk

BALTIMORE COUNTY EASTERN PRECINCTS COMMISSIONERS OFFICE

Octor 15 1812.

Commissioners met.

Daniel Conn John M Smith Joshua Fort

Received, A Petition from the Property Holders on Liberty Street, South of McElderys Street and acted on it in due form of Law, and ordered to be advertised for to meet on 14th Novrnext.

by order

James C Dew. Clk

BALTIMORE COUNTY EASTERN PRECINTS COMMISSIONERS OFFICE

Octor 22d 1812.

Commissioners met.

John M Smith

Joshua Fort

And in Consequence of not having a quorum adjourned by Order

James C Dew. Clk

BALTIMORE COUNTY EASTERN PRECINTS COMMISSIONERS OFFICE

Octor 29 1812.

Commissioners met.

 $\left. \begin{array}{c} \operatorname{Adam\ Denmead} \\ \operatorname{John\ M\ Smith} \\ \operatorname{Joshua\ Fort} \end{array} \right\} \mathbf{Present}.$

There being no Business before the Board adjourned.

by order

James C Dew. Clk

BALTIMORE COUNTY EASTERN PRECINTS COMMISSIONERS OFFICE

Novr 5th, 1812.

Commissioner met.

John M Smith

There not being a quorum adjourned.

by order

James C Dew. Clk

BALTIMORE COUNTY EASTERN PRECINTS COMMISSIONERS OFFICE

Novr 12 1812.

Commissioners met.

John M Smith
Adam Denmead
Present.

There not being a quorum adjourned by order

James C Dew. Clk

Novr 12 1812.

Commissioners met on Liberty Street south of McElderys Street.

Adam Denmead
John M Smith
Joshua Fort

Present.

Resolved. That Liberty Street, south of McElderys Street have an asscent of Two thirds of an Inch in Ten feet until in intersects the Grade of the old Pavement heretofore Paved.

by Order

JAMES C DEW Clk

BALTIMORE COUNTY EASTERN PRECINTS COMMISSIONERS OFFICE

November 19 1512.

Commissioners met.

 $\left. \begin{array}{c} \text{John M Smith} \\ \text{Joshua Fort} \\ \text{Adam Denmead} \end{array} \right\} \text{Present.}$

Resolved. That Xine feet Alley West of Potters Street have an asscent of Two thirds of an Inch in Ten feet from the Gutter of Potters Street to the Angle of Said Alley, from thence with the same Grade to the line of McElderys Street.

Resolved. That Cry & Hetzler pave said Alley West of Potters Street agreeable to their proposals.

Resolved. That the Collector be and is hereby directed to enforce the payments of all the back paying Tax on Green Street & Low Streets agreeable to Law.

by order

JAMES C DEW Clk

Novr 26 1812.

Commissioners met.

Hezekiah Price
Adam Denmead
Joshua Fort
John M Smith

Resolved. That the petition of Solomon Brown lay over for for the further Consideration. And that Hezekiah Price and Adam Dennicad be and are hereby requested to take Counsel on the same and Report the result to this board.

by order

JAMES C DEW. Clk

BALTIMORE COUNTY EASTERN PRECINTS COMMISSIONERS OFFICE

Decer 3d 1812.

Commissioners met Viz.

Joshua Fort

There not being a quorum adjourned.

Present.

John M Smith

by Order

JAMES C DEW. Clk

BALTIMORE COUNTY EASTERN PRECINTS COMMISSIONERS OFFICE

December 10 1812.

John M Smith met

and adjourned

by order

James C Dew. Clk

Decer 17 1812.

Commissioners Met. Viz.

Adam Denmead
Hezekiah Price
John M Smith
Joshua Fort

Present

Received. A Petition from Sundry Inhabitants owners of Property on Liberty Street North of McElderys Street to remove the Nuisances on the Lotts on said Liberty Street and ordered the Same to be advertised until the 18th Jany next.

Resolved, That the Collector proceed Immediately against the Property Holders in the Eastern Precints of Baltimore that are in Arrears for Paveing Tax Removing Nuisances &c.

Resolved. That the above Resolution be Published Four times.

by order

JAMES C DEW. Clk

BALTIMORE COUNTY EASTERN PRECINTS COMMISSIONERS OFFICE

February 25 1813.

Commissioners met.

Daniel Coun Adam Denmead Hez. Price John M Smith Joshua Fort

And examined the Accots of the Clerk and find them correct as Stated by him.

Resolved, That the Balances of Fifteen Dollars be paid Michael Bandal & his Receipts be taken in full, for filling up a Lot on Liberty Street belonging to the Heirs of Jas Hammond & the Heirs of Duncan McColmn.

by Order

JAMES C DEW. Clk

March 4 1813.

Commissioners met and being duly Qualified befor James Wilson Esqr proceeded to Business.

Hezekiah Price
John M Smith
Arthur Mitchell
Present.

James C Dew was elected Clerk and qualified before James Wilson Esqr and gave the necessary Bond required by the Act appointing Commissioners of the Eastern Precints of Baltimore.

Received, The resignation of Henry Pennington in Writing who was elected by the People of the Eastern Precints at the Election held at Jacob Wilsons for the Commissioners in the Eastern Precints of Baltimore, who was also qualified before James Wilson Esqr, and declined serving as a Commissioner of the Eastern Precints of Baltimore.

Resolved. That the Commissioners adjourn until Monday next at one O'Clock P M the 8th Inst in order to go into an Election to fill the Vacancy Occurred by the Resignation of Henry Pennington.

by Order

James C Dew Clk

BALTIMORE EASTERN PRECINTS COMMISSIONERS OFFICE.

March 8th 1813.

John Schunk being duly qualified before James Wilson Esqr appeared & took his Seat.

Commissioners met.

Hezekiah Price
John M Smith
Arthur Mitchell
John Schunk

Present.

And went into an Election of a Commissioner to fill the Vacancy Occured by the Resignation of Henry Pennington. George Millemon was duly Elected a Commissioner of the Eastern Prescints of Baltimore.

Adjourned until Thursday next.

by order

JAMES C DEW. Clk

BALTIMORE COUNTY EASTERN PRECINTS COMMISSIONERS OFFICE

March 11th 1813.

George Millemon duly Elected and qualified before James Wilson Esqr, took his seat.

Commissioners Met.

Hezekiah Price
John M Smith
Arthur Mitchel
John Schunk
George Millemon

And Proceeded to an Election of Chairman Hezekiah Price was duly Elected Chairman of the Board of Commissioners of the Eastern Precints of Baltimore.

Received a Petition from the Property Holders on Britton Street to grade, Level, & Pave, & Condemn the said Britton Street from York Road to the line of the said Precints on the Brow of Gallows or Blue Ball Hills, and Ordered the same to be advertised until the 12th April next at 3 O'Clock P.M.

Resolved. That the Property Holders in the Eastern Precints of Baltimore where the Streets have been Paved be Notified to have the Footways Paved on or before the 1st June next, otherwise the Commissioners of the Eastern Precints of Baltimore will have the same Paved agreeable to Law.

py order

James C Dew. Clk

March 18, 1813.

Commissioners met.

Hezekiah Price
John Schunk
Arthur Mitchell
Geo Millemon

Present.

After Reading over the Proceedings of the last meeting Examined Accounts Viz.

Barnet Kitts
John Hussebaugh
Wm Sutton
Charles R Pindle
Sol Brown or Martin Bowers
Joseph Roache
Peter Grant

Resolved. That the several accounts be collected by distress and Sale of the Goods and Chattles of the within Named Persons, Provided any Goods and Chattles can be found agreeable to Law.

Received A Petition from the Property Holders on Asquith Street to Grade, Level, Pave, and Establish the Corners, fix the Bounderys thereof, and Condemn the same a Publick High way for Ever, from the City Line near Pi t Street to the extention of Asquith Street on the Brow of Gallows or Blue Ball Hills, where the said Aisquith Street forms an Angle with the old Harford Road and ordered the same to be Advertised until Tuesday the 20th of April next at 10 O'Clock P M.

Resolved. That the Commissioners adjourn until the 12th of April next at 3 O'Clock P M on Britton Street.

by order

James C Dew. Clk

BALTIMORE, 6th March 1815

At an Election held in the Eastern Precincts of Baltimore For five Commissioners for Said Precincts the following Persons were duly Elected—John, M. Smith, John Schunk William Wallis and Adam Denmead and James Foster who were on the 8th day of March 1815 duly qualified—before James Wilson A Justice of the peace for Baltimore County—

and on the Same day they formed a board—and Elected Adam Denmead Chairman of the Board of Commissioners the Board then went into the election of a Clerk when Henery Hardesty was unanimously elected, and he was duly qualified before James Wilson a Justice of the peace for Baltimore County.

John Schunk and John. M. Smith was appointed by the Board to Call on James. C. Dew the former Clerk to deliver to them the Books, Accompts, and all the papers belonging to the Commissioners

BALTIMORE March 10th 1815

Eastern precincts Commissioners met at the house of John M Smith in green Street. O. T.

Adam Denmead John. M. Smith John Schunk William Wallis James Foster

Received Henery Hardestry Resignation in writing as Clerk to the Eastern precincts Commissioners. Nicholas Burke was nominated, and, duly elected Clerk and Collector for the insuing year and Regularly qualified before James Wilson a Justice of the peace for Baltimore County, and commenced to discharge the duties of his office on Same day

Motion made and Seconded and unanimously Adopted that the office of the Commissrs Shall be kept at No 78 Liberty Street in Said precincts. O. T.

Resolved that the Board of Commissioners pay Nicholas Burke thirty dollars Rent for aroom to keep there office in for the insuing year

the Business of the meeting being gone through the Board adjourned

By order

EASTERN PRECINCTS COMMISSIONERS OFFICE BALTIMORE 13th March 1815

Commissioners met by order

Adam Denmead
John M. Smith
John Schunk
William Wallis
James Foster

Commissioners
preasent

the purport of the meeting is to meet anote due on the Franklin Bank of Baltimore

and after due deliberation—*Resolved* that the note be Reduced by paying five hundred dollars on the note and have anote disconted for two hundred dollars— Resolution agreed to the Board adjourned to meet again to morrow

By order

NICHOLAS BURKE Clk

EASTERN PRECINCTS COMMISSIONERS OFFICE BALTIMORE 14th March 1815

Commissioners met as per adjornment

John. M. Smith
John Schunk
William Wallis
James Foster

Motion made and Secconed and Carried that John. M. Smith take the Chair, and the proceding of the last meeting being Read the Board proceded to Business. the paving of Aisquith Street in order and after due deliberation— Resolved that publick Notice be given in one of the news papers of Baltimore four times between this time and the 23rd of the preasent month at 3 oclock in the Evening for Seperate proposals for paving Said Aisquith St, Resolution agreed to the Board adjourned to meet on 23rd just at 3 oclock, p. m.

By order

Nicholas Burke Clk

EASTERN PRECINCTS COMMISSIONERS OFFICE BALTIMORE March 23rd 1815

Commissioners met as per adjornment

Adam Denmead
John. M. Smith
John Schunk
William Wallis
James Foster

Commissioners
preasent

and after Reading the proceding of the last meeting proceded to Business— Motion made and Second and Carried that William Wallis and James Foster be a committee to waite on Sollacoffer and others, to know if they would permit a street to be opened through there property on the East Side of Aisquith—

Resolved that publick notice be given in one of the news papers of the City of Baltimore that the Commissioners will meet on the 25th of April next at 9 oclock in the morning to permanately fix the grade of Aisquith

Resolved that Cry & Hetzler pave Aisquith Agreeable to there proposal

James Baker was nominted and duly Elected Serveyor to the Eastern precincts Commissioners for the insuing year

the Board ajorned to meet again on the 28th march 1815 By order

NICHOLAS BURKE CIK

EASTERN PRECINCTS COMMISSIONERS OFFICE BALTIMORE March 28th 1815

Commissioners met as per adjornment

Adam Denmead
John M. Smith
John Schunk
William Wallas
James Foster

Commissioners
preasent

the proceding of the last meeting Being Read the Settlement of the Books before the Board

Resolved that James, C. Dew Settle his accompts and adjust the Books for the last three years that being up to the 4 march 1815 the time of his Clerkship and then lay them before the Boad for examination. It was then agreed on by the Board & James. C. Dew that the two last years office Rent up to the 4th march 1815 be at thirty dollars per year.

the Board adjorned

By order

NICHOLAS BURKE CIK

EASTERN PRECINCTS COMMISSIONERS OFFICE BALTIMORE 3rd April 1815

Commissioners met By order

Adam Denmend
John M. Smith
John Schunk
William Wallis
James Foster

Commissioners
preasent

the proceding of the last meeting Being Read the Board proceded to examine the Supplement to an act Entitled an act to appoint Commissioners to grade level pave and Repair the Streets Square lanes and alleys in that part of the Eastern precincts of Baltimore therein discribed——

Resolved that the Board of Commissioners withe the Clerk waite on lawyer Heath to have his opinion of the law and Supplement for the Eastern precincts of Baltimore—

Resolved that the Clerk procede against all persons indebted to the Commissioners as the lawyer imployed may direct—

Received Apetition from the property holders on Liberty Street old Town, praying that the Well in front of Mrs proctors property may be Cleaned out and apump put therein

the Said petition acted on in due form

Resolved that John Bandel Clean out Said well and put anew pump threein— and Such other work as may be necessary to Complete the Same

the Board adjorned to meet again on Wednesday at 3 oclock in the Evening

By order

EASTERN PRECINCTS COMMISSIONERS OFFICE BALTIMORE, 5th April 1815

Commissioners met as per adjornment

Adam Denmead John. M. Smith John Schunk William Wallis James Foster

and after Reading the proceding of the last meeting proceded to examine the well in liberty Street as petitioned for— and from that to a seller in potters Street Owned by Mr. White which is in abad situation—

Resieved a petition from alexander Turner one from thomas Leaman one from Moses. G. Smith and one from Frederick Ellender for the Situation of Superindent of Chimney Sweeps Resolved that the Superindent of Chimney Sweeps pay for his license thirty dollars per year

Resolved that the Sum of thirty dollars shall be paid into the hands of the Chairman of the Board of Commissioners by the Superindent of Chimney Sweeps previous to entering on the discharge of the duties of his office— for the benefit of the Eastern precincts of Baltimore

Resolved that the Superindent of Chimney Sweeps Give Bond to the amount of one hundred dollars With aproved Security to the Board of Commissioners for the Eastern precincts of Baltimore— for the faithfull performance of his duty

Resolved that it Shall be the duty of the Superintend of Chimney Sweeps for the Eastern precincts of Baltimore to Render quarterly begining on the first of may to the Board of Commissioners accorrect account of all the Chimneys Sweep and all moneys Reed thereon designating the number of one two three and four Stories— and further it Shall be his duty on any Chimney taking fire he shall Emediately make Report thereof at the office of the Commissioners Specifying the Cause thereof; Went into the examination of the Several petitions for the Situation of Superintend of Chimney Sweep and after due deliberation went into Ballot— and on Counting the votes Moses, G. Smith had three votes and Alexander turner two

Moses. G. Smith was duly Elected Superintend of Chimney Sweeps for the Eastern precincts of Baltimore the Clerk was ordered to notify him of his appointment the Board adjorned to meet on the 8th April 1815 ordered that the property holders on Green Street be notified to pave their foots ways on or before the first of June next

By order

NICHOLAS BURKE Clk

EASTERN PRECINCTS COMMISSIONERS OFFICE BALTIMORE 8th April 1815

Commissioners met as per adjornment

Adam Denmead
John. M. Smith
John Schunk
William Wallis

Commissioners
preasent

after Reading the proceding of the last meeting proceded to Business— Received apetition from the property holders on Green Street praying that the well in front of the property formaly Belonged to Mr Buckhannan near the Bend in Said green Street may be Cleaned out and apump put therein—Acted on in due form

Resolved that John Bandel Clean out and put anew pump in Said well——

Resolved that the Clerk procede forthwith to Close the acmpts on the following Streets as our lawyer may direct Potters Street Green Street union Street Hartford Street Liberty Street McElderry Street and french Street and the alley

the Board adjo'ned.

By order

EASTERN PRECINCTS COMMISSIONERS OFFICE BALTIMORE 10th April 1815

Commissioners By order met

Adam Denmead
John M Smith
John Schunk
William Wallis
Jamas Foster

Commss. preasent

and after Reading the proceding of the last meeting; proseded to Business

the perport of the meeting of the Board was to Examine the old accounts as Rendered by James. C. Dew the former Clerk to the Eastern precincts Commissioners of Baltimore James. C. Dew preasent and after Some Interrogatorys and explicatives the partys not Not Clearly understanding each other and not Likely to Settle to their Satisfaction; the partys agreed to leave the Settlement of the Accounts to Referees the Board Choose Mr Benjamin Bond on their part, and James. C. Dew Choose Mr Henery Hardisty on his part, and if the, the Referees Could not agree they calld in athird person—the partys agreed to abide by the decision of the Referees

the Board adjorned

By order

NICHOLAS BURKE Clk

EASTERN PRECINCTS COMMISSIONERS OFFICE

BALTIMORE 19th April 1815

the Commissioners met By order for the porpose of leveing the pump tax on South liberty Street

Adam Denmead
John M Smith
John Schunk
William Wallis
James Foster

Commiss
Preasent

And after Reading the Procedings of the last meting; proceded to South liberty Street; and after Examining the Situation of the porperty on Both Sides of Said Street from McElderes Resolved that each lot & tennament pay three dollars Each in the above mentioned limmets, twenty five feet of vacant ground not Built on to pay three dollars: and every twenty five feet within the aforesaid limmits to pay three dollars more or less of unimproved ground in proportion

Resolved that the following be published Wareas on the 10th day of march 1815 Nicholas Burke was duly appointed Clerk and Collector to the Board of Commissioners for the Eastern precincts of Baltimore; he is hereby Authorized to Collect all moneys now due or Which may hereafter Become due for any act done by the Board,

Persons indebted to the Board are Requested and Respectully Solicied to make immedeate payment to the Clerk

adjorned to go on Britton Street for to examine if the work is done in aworkman like maner; and found the work of said Street done to their Satisfaction

By Order

NICHOLAS BURKE Clk

EASTERN PRECINCTS COMMISSIONERS OFFICE BALTIMORE 25th April 1815

Adam Denmead
John M Smith
John Schunk
William Wallis
James Foster

Commissioners met as per advertizement To grade Aisquith Street the City Commissioners preasent the City Commissioners was of opinion that Simpson had not been paid for his lot through which the street is to Run; therefore they had no legal Right to enter on said lot as apublick high Way, the Commissioners adjorned; the grading of Aisquith Street until they had Some further information Respecting Simpson lot; and procedid to Britton Street in Conjuntion and after Examining that part of Britton Street that intersects the vork Road and

City line the Commissioners agreed that the City Commissioners Shold pave up with the Center of the old harford Road to the center of Britton Street and down the Center of Britton Street across the york Road to the Center of french Street the Eastern precincts Commissioners to have the precincts part paved.

Receved apetition from the heirs of McElderry to Condemn three new Streets by names of Jacksons Orlenes and Jeffesons Streets; and ordered publick notice to be given that the Eastern precincts Commissioners will meet the 26th may 1815 at 2 oclock P. M to Condemn Said Streets as publicks high ways for ever

adjorned untel 2 oclock p. m.

2 cclock p. m.: Commissioners met again for the purpose of levying the pump tax on the new pump pump on green Street near the Bend in Said Street

Adam Denmead
John M Smith
John Schunk
William Wallis
James Foster

Commissioners
preasent

procedid to green Street and after due deliberation devided Said Street into districts the district and levy for the new pump is as follows Samuel Williams four dollars Mrs Cole four dollars Gedian dickerson four dollars John Kipp four dollars Patrick ward four dollars David wilson five dollars Patrick Megee Seven dollars Joshu Dorsey Seven dollars John Grays four dollars antony Eagon or Samuel frenches heirs three dollars and fifty Cents James Donalley three dollars and fifty Cents Solloman Johnson three dollars John M Smith four dollars adam Denmead four dollars Elijah Hutton three dollars and fifty Cents Mrs pence three dollars and fifty Cents Mr Foreman three dollars and Seventy five Cents John anderson four dollars Samuel Russel Six dollars peter Roberts five dollars the two next houses and lots beloning to Some unknown person or persons four dollars each Frederick Hoffman four dollars Mrs Harper three dollars Capt Bennett Six dollars William Stansbury Seven dollars; which Comprises the district and levy

Resolved that the Clerk obtain from the County Clerks office aplat of aisquith Street as Condemned by the Commissioners for that purpose

the Board adjorned

By order

NICHOLAS BURKE Clk

EASTERN PRECINCTS COMMISSIONERS OFFICE BALTIMORE 6th may 1815

Commissioners Met by order

Adam Denmead
John M Smith
John Schunk
William Wallis
James Foster

Commissioners
Preasent

and after Reading the proceding of the last meeting commenced Business———

made inquire into the Conduct of the Chimney Sweep elect, upon Examination was found that he had gone contrary to his instructions from the Board of Commissioners by Sweeping Chimneys in Said precincts before he was licened and Complyed with aResolve of this Board on the 5th april 1815 that before the Superindent of Chimney Sweeps Enters on the dutys of the office of Sweeping Chimneys he shall Pay into the hands of the Chairman of this Board thirty dollars for the benefit of the Eastern precincts of Baltimore and Shall be licened; and further when acting with out any authority his conduct was Such that the Board is of opinion they would not be justifiable in licensing him

therefore Resolved that this Board will not license Moses G Smith Superindent of Chimney Sweeps for the Eastern precincts of Baltimore

Resolved that the Board meet on the 9th may 1815 at three oclock. P. M. for to assertain the intersection of the old York Roard and Aisquith Street; and that the Clerk notify James Baker Serveyor to the Commissioners and Request his attendance

Resolved that no moneys from this day forth Shall be paid by the Clerk to any person or persons Which the Board may be indebted to for any act of the Board unless he she or they have and order Signed by the Chairman of this Board; and in Case it Shold So happen that the Chairman of this Board Shold have to be absent he is hereby authorized and directed to appoint any one of the Board Chairman protem pore who Shall have the Same powers as the Chairman of this Board untill his Return to his duties as Chairman of the Board

Resolved that those persons that have nuisance on their lor be notified to fill up the Same other wise the law will be put in forse against them

the Board adjorned to meet on the 9th at 3 oclock. p. m.

By order

NICHOLAS BURKE Clk

EASTERN PRECINCTS COMMISSIONERS OFFICE BALTIMORE 9th May 1815

Commissioners met as per adjornment

Adam Denmead
John M Smith
William Wallis
John Schunk

Commissioners
Preasent

and after Reading the proceding of the last meeting; proceded to Business

Commissioned alexander Turner Superindent of Chimney Sweeps; after he had complyed with the Regulations of the Board Resolved that moneys due to the E. P. C. now nearly three years that has been put into the hands of Mr Heath to institute Suits against delequints and has not been proceded against, Shall be put in to the hand of Some other lawyer the Commissioners with their Serveyor proceded to asertain the intersection of the old york Road and and aisquith they Started at the intersection of aisquith Street and Harford Street; and took their Corses as laid out by the Commissioners appointed for that purpose and found the intersection of the old york Roard Road and aisquith to be Correct

adjorned

By order

NICHOLAS BURKE Clk

EASTERN PRECINCTS COMMISSIONERS OFFICE

BALTIMORE 17th May 1815

Commissioners met per order for the purpose of grading Aisquith Street; and owing to the inclemmency of the weather Could not grade the Same and proceded to other Business

Adam Denmead
John. M. Smith
John Schunk
William Wallis

Commissioners
Preasent

Received apetition From the Property holders on Liberty Street north of McElderry Street for to have the pump Repaired near Michels Bandels Property on liberty street

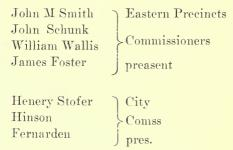
Resolved that Said pump be Repaired as petitioned for and Resolved that John Bandel Repair the Same

adjorned to meet again on monday next at three oclock in the afternoon

By order

EASTERN PRECINCTS COMMISSIONERS OFFICE BALTIMORE 22nd May 1815

Commissioners met by order on Aisquith Street in Conjunction with the City Commissioners— on that part of aisquith Street which lays in the City



And after Sundry Experiment


Resolved that the grade Commence at the Cerb Stone of Pitt Street and assend one inch in ten feet to the Center or thereabouts of anew Street layd out by Simpson one hundred and forty feet distance from Cerb Stone north side of pitt Street

Adjorned

By order

NICHOLAS BURKE Clk

EASTÉRN PRECINCTS COMMISSIONERS OFFICE BALTIMORE 26th may 1815



Commissioners met as per advertizement to Condemn three new Streets as petition for by thomas McElderrys Heirs proceded to Condemn the said streets

First; Jackson Street to Commence 142 feet— 6 inches from the South Corner of hollins Street which will Strike and pass by the South Corner of the lake thomas McElderrys Brick dwelling house at the distance of one hundred and forty two feet Six inches from the South west Corner of hollins Street—thence north eighty eight East unto harford Street thence Southerly fifty feet parlel with aisquith Street thence with astraight line to aisquith Street thence northwardly fifty feet Binding on aisquith Street to the place of begining—Jackson Street to be fifty feet wide—

Second,—Orleans Street to Commence at the distance of thirty nine feet three inches from the north west Corner of Mrs Elversons brick house on aisquith Street To the South west Corner of Orleans Street thence north Eighty Eight East to harford Street thence Southerly forty feet parlel with aisquith Street; thence with astraight line to aisquith Street; thence Southerly binding on aisquith Street forty feet to the place of Beginning—orleans Street to be forty feet wide.———

third; Jeffersons Street to begin at the north west Corner of Harmanious alricks Brick house on aisquith Street; thence north Eighty Eight East to harford Street; thence northwardly parlel with aisquith Street Sixty feet—; thence with astraight to Aisquith Street; thence Southerly Sixty feet Binding on Aisquith Street to the place of begining Jefferson Street to be Sixty feet wide—the above named three Streets; Condemned as publick high ways for ever—

then proceded to the unfinished business of Aisquith Street; and after Sundry Experiments Resolved that the grade Commence at the distance of one hundred and forty feet from the Cerb Stone north Side pitt St to meet the grade established by the City Commissioners and Eastern Precincts Commissioners in Conjunction on the 22nd may 1815 from threee to McElderry Street which is four hundred and forty five feet to desend one inch in ten feet which will Sink the top of the Cerb Stone Eleven and ahalf inches below anail drove in the South West Corner post of Aisquith and McElderry Streets; from thence two hundred and Sixty five feet to assend one inch in ten feet: (Except McElderry Street which is to be level across;—) from thence to the South west Corner of low street, to desend one inch in ten feet; which will Bring the top of the Cerb Stone Six inches above the preasent Surface of the ground; - from thence across low Street to be level from the north west Corner of

low street to assend with a Regular grade to the line of harford Street; from thense to have the desend of the foot way on the South Side of harford Street unto the gutter———

adjorned

By order

NICHOLAS BURKE Clk

EASTERN PRECINCTS COMMISSIONERS OFFICE BALTIMORE 6th June 1815

Commissioners Per order met

Adam Denmead
John M Smith
John Schunk
William Wallis
James Foster

Commissioners
Preasent

Proceded to Britton Street to Servay Several lot of ground which had been paved by Cry & Hetzler at the Request of John Diffenderffer & James Stirling and upon Servavin the Several lots of found all Correct except James Sterlings Bill Which was over Charged Sixty Six dollars ordered the Said Sixty Six dollars be Deducted from James Sterlings Bill

Resolved that William Wallis is hereby authorized to proced forthwith to employ aperson or persons to pave the foot ways of Delinquents on Green Street— as ordered to be notified to have their foot way paved on or before the first of June 1815

Resolved that the Property holders on union potters and low Street be notified to have their foots ways paved on or before the 40th day of July next otherwise the Commissioners will pave the Said foot ways agreeable to law—

the following notice apeared in the american of the 10th of June— 1815———

owners of property on union Potters and low Streets from the City line near Bridge Street to the City line near pitt Street and from the City line on low Street to union Street Are heareby notified to have their foots ways paved on or before the 10th of July next otherwise the Commissioners will have the Said foot ways Paved agreeable to law

By order

Nicholas Burke Clk

EASTERN PRECINCTS COMMISSIONERS OFFICE BALTIMORE 17th June 1815

Commissioners met by order

In Consequence of Receiveing acommunication from the City Commissioners Respectining french and Britton Streets and the alterations on the york Road——

John M. Smith
John Schunk
William Wallis
James Foster

Commissioners
Preaset

the Chairman not being preasent motion made Secconed and Carried that James Foster take the Chair, the Chair Being taken proceded to Examine the Communication from the City Commissioners, and after due Deliberation———

ordered that the following note be addressed to the City Commissioners

Gentlemen

your Communication of the 13th inst Having been laid before the Commissioners And observing it to Command or order the performance of Several duties the propriety of which wee Cannot at preasent accede to; have to Request your Board will appoint a time for apersonal Conference; in hopes that the present difficulty may in part or Entirely be Removed— and Remain yours & C.

By order of the Board.

Resolved that the following notice be published Respecting nuisances——

Frequent Complaints having been made Repecting nuisance—property Holders, agents and inhabitants of the Eastern precincts are hereby notified to have all nuisances Removed that is or hereafter may Be on their property or possession forthwith

otherwise delinquents will be delt with According to the provisions of the nuisance law— The above notice appeared in the American

adjourned by order

NICHOLAS BURKE Clk

EASTERN PRECINCTS COMMISSIONERS OFFICE

BALTIMORE 24th June 1815

Commissioners met by order in Consequence of Recieving anote of invitation from the City Commissioners to meet them at their office———

Adam Denmead
John M Smith
John Schunk
William Wallis
James Foster

Commissioners
Present

proceded to Examine Said note and After Due deliberation found it Would not be conveniant to meet on monday next at 11 oclock Λ M. as invited therefore Resolved that the following note be addressed to the City Commissioners

Gentlemen

your note of invitation to attend at your office on monday next has Been Recieved Wee therefore inform you you it is not convenient to meet at the time you have appointed But when Convenient will give timely notice——

motion made Seconed and Carried that there Be a Board day———

therefore Resolved that this Board meet Weekly and the day of meeting Shall be on Every thursday at two oclock in the Afternoon

information had been given Respecting Several nuisances— James Foster William Wallis and John M. Smith was appointed to examine Said nuisances and Report to the Board if they ware nuisances as Reported

Reported that Wm H Cole has two prives in astate of nuisance—ordered that Said Cole be notified to have the same Re-

moved Reported that John Richard Isaac Brooks Wm Weeb and george Kurk has annisance on Each of their possessions Ordered that the above named persons be notified to Remove Said nuisances

adjorned by order

NICHOLAS BURKE Clk

EASTERN PRECINCTS COMMISSIONERS.OFFICE BALTIMORE 29th June 1815

Commissioners met

John M Smith John Schunk William Wallis James Foster

Chairman not present moved Seconed and Carried that John M Smith take the Chair the Chair being taken proced to Business

Received a writen notice Complaining of anuisance that is on Mrs Bennets and Isaac McCratons lots John Smith and william wallis to Examined the said lots; and Reported that there is anuisance on Mrs Bennets lot and ordered She or her agent be notified to Remove the Same——

Reported that Isaac McCratons lot is not in astate of nui-

in their way Examined alot of Robert McCule Reported that Said lot is in a tate of nuisance— on friendship St. Ordered that Robert McCule be notified to Remove the Same

City Commissioners met at the office of Eastern Precincts Commissioners for the purpose of Consulting the Eastern Precincts Commissioners on the Best plan to Remove the difficultes that is Complained of on the City part of freuch Street— and after Some Conversation agreed to meet on the groun on Saturday next 1st July at 4 o'clock. P. M.

adjorned

By order

EASTERN PRECINCTS COMMISSIONERS OFFICE BALTIMORE 1st July 1815

Commissioners met as per adjornmet

Adam Denmead
John Schunk
William Wallis
James Foster

Commissioners
Present

and proceded to french Street and met the City Commissioners, and after Some Conversation the Eastern Precincts Commissioners agree to have the gutter Cleaned out on the Precinct Side that is to Say north side of french St. then Proceded to Examine the Sewer and found it in avery Bad State But for want of funds and the ground at the entranse of alley on Brittons Street being Claimed as private property deturmined nothing as final Repecting the Sewer

adjorne

By order

NICHOLAS BURKE Clk

EASTERN PRECINCTS COMMISSIONERS OFFICE BALTIMORE 6th July 1815

Commissioners met

William Wallis

John M. Smith

Present

not having a quorum adjorned

Bv order

NICHOLAS BURKE Clk

EASTERN PRECINCTS COMMISSIONERS OFFICE BALTIMORE 13th July 1815

Commissioners met

Adam Denmead
John M Smith
William Wallis
James Foster

Commss
Present

and after Reading the Proceding of the last meeting Proceded to Business———

Resolved that wm wallis be and he is hereby Authorized to procede forthwith to have the foots Ways of delinquents paved on union potters and Low Street— Resolved that wm wallis be and he is hereby anthorized to have the gutter north Side of french Street Cleaned out on the Best terms he can— Resolved that John Cipp be notified to have anisance Occationed by his privy on alley Back of potters Street Removed

Resolved that all persons on Said alley be notified To keep that part of the alley opposet there possissions Clean— ordered that heirs of thomas McElderrys; Bill be made out and Rendered for payment— the Expences of Condemning three new Streets—namely Jacksons Orleans and Jeffersons Streets—

Resolved that Arthur Mitchel be notified that legal proceding will be Resorted to if he obstructs the passage of the water passing on french Street to go down Center Street to Jones's Falls———

Resolved that David mumma be notified that legal proceding will be Resorted to if he obstructs the passage of the water passing on Britton Street to go down the alley ajoining his property and into the Sewer——

adjorned

By order

NICHOLAS BURKE Clk

EASTERN PRECINCTS COMMISSIONERS OFFICE BALTIMORE 20th July 1815

Commissioners met

John Schunk John M Smith

acoram not being present-

adjourned By order

EASTERN PRECINCTS COMMISSIONERS OFFICE BALTIMORE 22nd July 1815

Commissioners met By order

John M Smith
John Schunk
Wm Wallis
James Foster
Adam Denmead

Commissioners meet for the porpose of fixing on the price for paving aisquith Street Cry & Hetzler not attending the prices was not fixt on——

adjorned

By order

NICHOLAS BURKE Clk

EASTERN PRECINCTS COMMISSIONERS OFFICE BALTIMORE 25th July 1815

two Commissioners meet John M. Smith and Wm Wallis ordered that the porson or persons owning the priveys at the head of nessessety alley which is in a state of muisance be notified to have the Said nuisance Removed

NICHOLAS BURKE Clk

EASTERN PRECINCTS COMMISSIONERS OFFICE BALTIMORE 27th July 1815

Commissioners met

Adam Denmead
William Wallis
James Foster

Commissioners
Preasent

and after Reading the proceding of the last meeting proceded to Business---

Resolved that Joshua Smith be notified to fill his lot on union Street so as to Remove anuisance which is thereon—

Resolved that one cent be leved on each square foot of paving on aisquith Street to defray necessary Expences

proceded to assess the Expence of Repairing north liberty Street pump near Michels Bandels property

Resolved that the property Holders be assessed as follows Heirs of James Hammond one dollar and Sixty nine Cents-Heirs of Duncan mcColum fifty six Cents— John. W. Glen one dollar and Sixty nine Cents Wm Cole two dollars and twenty five Cents John Halm two dollars and twenty five Cents Michel Bandel fifty six Cents- Mrs Graham two dollars and twenty five Cents— Aquilla Carroll four dollars and fifty Cents— Spindlow Williams two dollars and twenty five Cents— Wm Graham four dollars and fifty Cents— Michel Bandel four dollars and fifty Cents— Charles R. pindell two dollars and twenty five cents— Aquilla Carroll two twenty five Cents— James Gallowmay four Dollars and fifty Cents- Harrison wells fifty nine Cents— James Foster two Dollars eighty One Cents Mathew Williams two dollars twenty five Cents Joseph Henson two dollars twenty five Cents Prisillia morrison two Dollars twenty five Cents Wm Bandel two Dollars twenty five Cents Nicholas Burke two Dollars twenty five Cents Mr

Green Survayor one dollar twelve & half Cents

adjorned

by Order

NICHOLAS BURKE Clk

EASTERN PRECINCTS COMMISSIONERS OFFICE

BALTIMORE 2nd august 1815

Eastern Precincts Commissioners met By order

Adam Denmead John M. Smith William Wallis James Foster

and after Reding the proceding of the last meting proceded to Business——

Resieved apititian from the property holders on Aisquith Street— praying that the pump and well near James P. wates may be Repaired in asubstantial manner—

Resolved that Said pump and well be Repaired and that John Bandell Repair the Same

adjorned

By order

EASTERN PRECINCTS COMMISSIONERS OFFICE BALTIMORE 3rd august 1815

Eastern Precincts Commissioners met

Adam Denmead John M Smith William Wallis James Foster

and after Reading the proceding proceding last meeting no business Being Before the Bord adjorned

By order

NICHOLAS BURKE Clk

EASTERN PRECINCTS COMMISSIONERS OFFICE BALTIMORE 10th August 1815

Commissioners met

Adam Denmead John Schunk William wallis James Foster

there being no business before the Board adjourned

by order

NICHOLAS BURKE Clk

EASTERN PRECINCTS COMMISSIONERS OFFICE BALTIMORE 17th August 1815

Commissioners met

Adam Denmead
John Schunk
William Wallis
Jamas Foster

Commissioners
Present

proceded to levy the pump tax on aisquith Street pump near James. P. Waites property on Said Street; as petitioned by petition baring date 1st august 1815 and Received and acted on the 2nd august 1815 and ordered to be Repaired by John Bandel in the manner petitioned for and after due Deliberation—

Resolved that the following persons be taxed as follows— Mr. Sallanave fifty Cents Mrs. Provost fifty Cents John M Cane fifty Cents Widdow McCormick fifty Cents Robert Allen fifty Cents John Akely fifty Cents Runyon Harris fifty Cents Mr. Jackson fifty Cents, Mr Stevens fifty Cents Frederick Ellender fifty Cents John McKin two dollars and fifty Cents Nathaniel Drigg one dollar and fifty Cents Mrs French one dollar and fifty Cents John W. Glenn one dollar William Vance three dollars, Daniel Conn two Dollars Mrs. McElderry one dollar John McElderry three dollars dollars George milliman one dollar and fifty Cents William Waite one dollar and fifty Cents James P. Waite one dollar and fifty Cents Jesse Heslip one dollar and fifty Cents Isaac Smiley one dollar and fifty Cents Mr. moode or Elliotts heirs one dollar and fifty Cents David Gushard one dollar and fifty Cents Mrs. Elverson heirs one dollar Durias Stansbury two Dollars—on hollins Street— Mr Elliott fifty Cents George milliman fifty Cents Mrs McElderry fifty Cents Henery Cook heirs fifty Cents James McCormick fifty Cents peter Bennett fifty Cts

Hull Roow on Glens alley James Steward fifty Cents Mr Davis fifty Cents phillip moode fifty Cents A. C. kuhn one Dollar

Resolved that John McCleoud be notified to have anuisance Removed that is occationed by his priveys betwee potters and liberty Street

adjorned

By order

NICHOLAS BURKE CIK

EASTERN PRECINCTS COMMISSIONERS OFFICE BALTIMORE 24th August 1815

Commissioners met accoram not being present adjorned by order

Nicholas Burke Clk

William Wallis $\begin{cases} \text{Commissioners} \\ \text{present} \end{cases}$

EASTERN PRECINCTS COMMISSIONERS OFFICE BALTIMORE 26th August 1815

Commissioners by order met

Adam Denmead John M Smith John Schunk William Wallis

and after Reading the proceding of the last meeting; proceded to Examine the pavement on aisquith Street.—

adjorned to meet on the 28th august 1815

By order

NICHOLAS BURKE Clk

EASTERN PRECINCTS COMMISSIONERS OFFICE BALTIMORE 28th august 1815

Commissioners met as per adjornment

John M Smith John Schunk William Wallis James Foster

the Chairman not being present William Wallis was appointed Chairman for the Day the Chair being taken; the proceding of the last meeting was Read; then proceded to Aisquith Street, to Examine if an alteration would be of any advantage to said Street; and an account of the partys unattendance proposing the alteration nothing was done: Commissioners Returned to their office——

Resolved that the Clerk procede against John. M. Kane if he dose not pay his Bill forthwith

adjorned

By order

EASTERN PRECINCTS COMMISSIONERS OFFICE BALTIMORE 31st August 1815

Commissioners met

John M Smith John Schunk William Wallis James Foster

Adam Denmead: come after the Board was formed the Chairman not being present James Foster was appointed Chairman for the day the Chair being taken; the proceding of the last meeting was Read; and then proceded to Business; the Situation of aisquith Street is such that if the persons who has their property paved in front by athority of the Commissioners; will not pay their paving Bill forthwith the pavers must Stop paving

therefore Resolved that the Clerk procede according to law as advised by our Counsel against all Delenquints owing money for paving forthwith; and make a return of such Delenquints next Board day; Recieved of Clem Burke a complaint against Charles Baccus Respecting anuisance which is on his property— Received a petition from the property holders on harford Street to have a pump Repaired; acted on in due form

Resolved that John Bandel Repair the Said pump

adjorned

by order
Nicholas Burke Clk

EASTERN PRECINCTS COMMISSIONERS OFFICE BALTIMORE 7th September 1815

Commissioners met

Adam Denmead William Wallis James Foster John Schunk John M Smith

after Reading the proceding of the last meeting; proceded to Business——

Resolved that the property holders on liberty and McElderry Street be notified to have their foot way paved on or before the 10th Day of october next otherwise the Eastern Precinct Commissioners will pave the Said footway in Conformity to an act of the General Assembly of Maryland passed for that purpose

Resolved that Mr Rogers be notified to have anuisance Removed which is on his property near unon Street

Resolved that Ruben Ross be notified to Dig down his foot way on McElderry Street

adjorned

By order

NICHOLAS BURKE CIK

EASTERN PRECINCTS COMMISSIONERS OFFICE BALTIMORE 14 Sept 1815

Commissioners met

Adam Denmead John M Smith William Wallis James Foster

after Reading the proceding of the last meeting, proceded to Examine the following accounts Henery E Bayly or Charles Rogers Heirs, Elibeth Bradys or Dominick frenches Heirs Jacob Gillard and John M Kane, and found them Correct—

Received a petition from the property holders on holland Street; for Grading and paving Said Street——

Resolved that publick notice be given that the Commissioners will meet on the 14th october at 2 oclock P. M. for to Grade Said Street

adjorned

by order

NICHOLAS BURKE CIK

EASTERN PRECINCTS COMMISSIONERS OFFICE BALTIMORE 16th Septr 1815

Commissioners by order met

Adam Denmead John M Smith John Schunk William Wallis James Foster and after Reading the proceding of the last meeting; proceded to Aisquith Street to Examine the Grade of Said Street and to assertain if an alteration would be of any advantage to the property on Said Street; and after due deliberation Resolved that the grade be so altered as to allow a scant inch in ten feet from Orleans Street to low Street; so as to Raise the grade Six inches above the former grade at low Street

Adjorned

by order

NICHOLAS BURKE Clk

EASTERN PRECINCTS COMMISSIONERS OFFICE BALTIMORE 21st Sept 1815

Commissioners met

John M Smith John Schunk William Wallis James Foster

the Chairman not present; James Foster was apointed Chairman for the day the Chair being taken; the proceding of the last meting was Read; proceded to Business

Received a petition from daniel Conn and James Stirling praying that the Eastern precincts Commissioners will open and Condemn a street between the said Daniel Conn and James Stirling as agreed on by them selves; agreeable to a plat made out by James Baker at the instance of the above named partys—

ordered that publick notice be given that the Eastern Precincts Commissioners meet on the 26th october next at 2 oclock P. M. to Condemn the Street petitioned for by Daniel Conn and James Stirling

Resolved that Joshua moot Nicholas Gorsuch and the trustees of the Methodis Society be notified to have anuisance Removed occsioned by their prives

Resolved that James Baker be paid the sum of fifty dollars as Soon as practable for his Servesses as Servayor to the Commissioners up to this date; adjorned By order

NICHOLAS BURKE Clk

EASTERN PRECINCTS COMMISSIONERS OFFICE BALTIMORE 28th Septr. 1815

Commissioners met

Adam Denmead William Wallis James Foster John M Smith

no business being Before the Boad adjorned to go and Examine the work on Aisquith Street; and from there to Examine the work Done by the Direction of the Eastern Precincts Commissioners; at the intersection of the old Joppy Road and market Street Road leading from fells point

adjorned

by order

NICHOLAS BURKE Clk

EASTERN PRECINCTS COMMISSIONERS OFFICE BALTIMORE 5th October 1815

Commissioners met

John M Smith

Acoram not being present

adjorned

By order

NICHOLAS BURKE CIK

EASTERN PRECINCTS COMMISSIONERS OFFICE BALTIMORE 12th October 1815

Commissioners met

Adam Demnead John M Smith John Schunk William Wallis

and after Reading the proseding of the last proceded to Business; Recieved a petition from the inhabitants of mill and falls streets to have a pump Repaired—acted on said petition in due form; Resolved that John Bandel Repair Said pump and well; Resolved that thomas Gorsuch be notified to have annisance Removed which is on his lot on Bridge Street—

Recieved a bill from John Holland for filling up Mrs Ensor's lot on union Street ordered to be paid when Collected \$8—adjorned by order

NICHOLAS BURKE Clk

EASTERN PRECINCTS COMMISSIONERS OFFICE BALTIMORE 14th October 1815

Commissioners met as per advertisemet to Grade holland Street

> Adam Denmead John M Smith John Schunk William Wallis

and after Sundry Experiments—

Resolved that the Grade Desend one and a quarter inches in ten feet from aisquith Street to the South East Corner of Mr Elliotts Brick house on said holland Street, the Remainder of the grade posponed for further Consideration adjorned to go to the office; met at the office Adam Denmead John M Smith John Schunk and William Wallis; and on Reconsideration

Resolved that we Reconsider the Grade of holland Street adjorned By order

NICHOLAS BURKE Clk

EASTERN PRECINCTS COMMISSIONERS OFFICE BALTIMORE 19th october 1815

Commissioners met

William Wallis John M Smith John Schunk

the Chairman not present John M Smith was Chosen Chairman for the day; the Chair being taken the proceding of the last meeting was Read and then proceded to Business

Received a petition from the property holders on north friendship Street for Grading and paving the Same and on Examination found that they the petitioners had not a legal number of Signers; and Said petition was not acted on

Resolved that we Reconsider the Resolve of the 14th of october 1815 Respecting the Grade of holland Street; therefore Resolved that the grade of holland Street. Commence at Aisquith Street and Desend one inch and a quarter of an inch in ten feet to the South East Corner of Mr Elliotts Brick house on Said holland Street; and the Remainder of of the Grade posponed for further Consideration as stated in the proceding of the 14th of the present month

adjorned

by order

NICHOLAS BURKE Clk

EASTERN PRECINCTS COMMISSIONERS OFFICE BALTIMORE 23rd october 1815

Commissioners met by order

James Foster William Wallis John M Smith John Schunk

the Chairman not present william wallis was Chosen Chairman for the day; and then proceded to the intersection of aisquith Street and low Street; to Examine the Grade of aisquith Street at the above mentioned intersection and after Sundry Experiments Resolved that the Grade of aisquith Street Continue on, the Same Grade it now Runs to a new Street laid out by Sollocoffer

adjorned

by order

NICHOLAS BURKE Clk

EASTERN PRECINCTS COMMISSIONERS OFFICE BALTIMORE 26th october 1815

Commissioners met

John M. Smith John Schunk William Wallis

with James Baker Sevayor

the Chairman not present John M Smith was Chosen Chairman for the day—the Chair being taken the proceeding of the last

meeting was Read; and then proceded, to Condemn the Street petitioned for by Daniel Con and James Stirling as per advertisement Commencement on Aisquith Street north one and half Degrees west twenty feet nine inches the nine inches is surplas Ground belonging to the Eastate of the late thomas McElderry which nine inches is Given to the Street thence South Eighty Seven and a quarter degrees west one hundred feet thence north one and half Degrees west four feet Seven and half inches thence South Eighty Seven and a quarter west two hundred and forty nine feet nine inches thence south one and half Degrees East thirty feet thence north Eighty Seven and a quarter Degrees East two hundred and forty nine feet nine inches thence north one and half Degrees west four feet seven and half inches thence north Eighty Seven and a quarter Degrees East one hundred feet to the place of Beginning—

Recieved a petition from the property holder on friendship Ship Street to Grade and pave the Same; acted on the Said petition in due form, *Resolved* that publick notice be given that the Commissioners will meet on the twenty fifth of November next to grade Said friendship Street at two oclock P. M.

adjorned

by order

NICHOLAS BURKE Clk

EASTERN PRECINCTS COMMISSIONERS OFFICE BALTIMORE 31st october 1815

Commissioners met By order

Adam Denmead John M Smith John Schunk William Wallis

and after Reading the proceding of the last meeting, proceded to Bussiness the Bussiness Before the Board; the adjustment of the pump accounts on the following Streets Green Street Sourh liberty Street and north liberty Street; which will appear by the Commissioners Books—

Reed a petition from the property holders on hulls alley for Grading Said alley

Resolved that publick notice be given to those interested; that the Commissioners will meet to grade hulls lane or alley on the 30th of November next at 2 oclock P., M.

adjorned

By order

NICHOLAS BURKE Clk

EASTERN PRECINCTS COMMISSIONERS OFFICE BALTIMORE 2nd November 1815

Commissioners met

Adam Denmead John. M. Smith John Schunk William Wallis James Foster

and after Reading the proceding of the last meeting; proceding to Bussiness; Examined the following accounts of persons on aisquith Street William vance, John McKim, John okley, Jesse heslip, David Gushard, James Stirling, John. M. Kane, and Jacob Gillard on on Britton Street; and esued orders to the Sheriff of Baltimore County to Distress for the amounts of Each persons account—

Resolved that those persons on aisquith Street whoes foot ways wants filling, be notified to fill up the Same

adjorned

By order

NICHOLAS BURKE Clk

EASTERN PRECINCTS COMMISSIONERS OFFICE BALTIMORE 9th November 1815

Commissioners met

Adam Denmead John M Smith John Schunk Wm Wallis James Foster

proceded to Examine the following accounts Elizabeth Braday on Britton street margret Allen on Britton Street; the heirs of Mrs. Elversons on aisquith Street; James Rea on green Street; and Mr. Stevins on aisquith Street; and ordered the above accounts to be placed in the shiriffs hands; acted on Cry & Hetzler proposal for paving friendship Street

Resolved that wee agree to Cry & Hetzler proposal for paving friendship Street

Adjorned

by order

NICHOLAS BURKE Clk

EASTERN PRECINCTS COMMISSIONERS OFFICE BALTIMORE 16th November 1815

Commissioners met

Adam Denmead John M Smith John Schunk

ordered that the Clerk Receive thomas poes notes for his paving on aisquith Street with thomas Barrett indorser in the following manner one in thirty days for fifty Dollars one in Sixty days for forty Dollars and one in ninety days for the Ballance with the intrest of the whole amount inclued in the last note

Received and acted on Cry & Hetzler proposal for paving Holland Street

Resolved that we agree to Cry & Hetzler proposal for paving holland Street

adjorned

By order

NICHOLAS BURKE Clk

EASTERN PRECINCTS COMMISSIONERS OFFICE BALTIMORE 23rd November 1815

Commissioners met

Adam Denmead John M Smith John Schunk Wm. Wallis

no business being before the Bord Discussed former proceding; and adjorned by order

NICHOLAS BURKE Clk

EASTERN PRECINCTS COMMISSIONERS OFFICE

BALTIMORE 25th November 1815

Commissioners met as per advertisement to Grade friendship Street

> John M Smith John Schunk Wm. Wallis James Foster

the Chairman not being present James Foster was appointed Chairman for the day; and then proceeded to friendship Street; and after Sundry Experiments Resolved that the Grad of friendship be one inch in ten feet from McElderrys Street to Mrs. procedures lot on Said friendship Street north of McElderry St.

adjoned

by order

NICHOLAS BURKE Clk

EASTERN PRECINCTS COMMISSIONERS OFFICE

BALTIMORE 30th November 1815

Commissioners met as per advertisemet to grade Hull lane

Adam Denmead John M Smith John Schunk Wm. Wallis James Foster

proced to Grade Hulls lane and after Sundry Experiments-

Resolved that the Grade Commence at aisquith Street and Desend five and half inches in ten feet to the Southwest Corner of Λ . C. Kohn Brick house ajoining Λ three foot alley Runing northly Direction and from thence with Regular Grade to meet the Grade at Friendship Street

Resolved that the Commissioners meet to morrow at two oclock P. M. to locate friendship Street

ajorned

by order

EASTERN PRECINCTS COMMISSIONERS OFFICE

BALTIMORE 1st December 1815

Commissioners met as per adjornment to locate Friendship Street

John. M. Smith
John Schunk
Wm. Wallis
James Foster

James Baker
Survayor

the Chairman was absent; John M. Smith was appointed Chairman for the day; and then proceded; to locate Said Friendship Street and after Sundry Experiments——

Resolved that the South west Corner of McCules Brick house on the north side of McElderry Street—— and the East Corner of friendship Street; be and the said Corner is hereby Established——

Resolved that the Courses of friendship Street be and the same is hereby Established at; north Eighteen degrees and fifty minutes west

Resolved that the Collector Recieve the amount of Jacob Browns Bill for paving on french Street which a sute is insituted for as he the said Brown proposes by Drawing the Suite Clear of Expences on the part of the Said Brown

adjorned

by order

NICHOLAS BURKE Clk

EASTERN PRECINCTS COMMISSIONERS OFFICE

BALTIMORE 7th December 1815

Commissioners met

Adam Denmead John M Smith James Foster Wm, Wallis

No business being before the Board

adjorned

by order

EASTERN PRECINCTS COMMISSIONERS OFFICE BALTIMORE 14th December 1815

Commissioners met

Adam Denmead John M Smith John Schunk Wm. Wallis

and after Reading the proceding of the last meeting; Discurstd the proceding of former transactions and adjorned by order

NICHOLAS BURKE Clk

EASTERN PRECINCTS COMMISSIONERS OFFICE BALTIMORE 28th December 1815

Commissioners met

Adam Denmead Wm. Wallis John, M. Smith John Schunk James Foster

and after Reading the proceding of the last meeting proceded to Business, Received information from the Superentendent of Chimney Sweeps that Joshua Swans Chimney took fire by the neglect of his wife

Resolved that the law be inforced against Joshua Swan for his Chimney taking fire,, Adam Denmead asked and obtained leave of absence for the day and then John. M. Smith was appointed Chairman for the Remainainder of the day—

Resolved that the Collector Go out to Mrs. Zollocoffers for the amount of her paving Bill on Aisquith Street and the expences of the Said Collector be defrayed out of the nessessary Expences by law for defraying the Commissioners Expences

Adjorned

by order

EASTERN PRECINCTS COMMISSIONERS OFFICE BALTIMORE 18th January 1816

Commissioners met

Adam Denmead Wm. Wallis John. M. Smith John Schunk James Foster

and after Reading the proceding of the last meeting proceded to Business; Examined the accounts of the Clerk of the Commissioners and found them to be to their satisfaction and Just, and Discursted the proceding of former transactions

by order

NICHOLAS BURKE Clk

EASTERN PRECINCTS COMMISSIONERS OFFICE BALTIMORE 25th January 1816

Commissioners met

Adam Denmead John M Smith Wm. Wallis

and after Reading the proceding of the last meeting; no business being before the Board——adjorned by order

NICHOLAS BURKE Clk

EASTERN PRECINCTS COMMISSIONERS OFFICE BALTIMORE 19th Febury 1816

Wm. Wallis James Foster John Schunk John M Smith

the Chairman absent; James Foster was appointed Chairm for the day; the perort* of the was to Settle up the Books of the Eastern Precincts Commissioners; for the term of the present

^{*}Indistinct. See original.

Commissioners; and after going through in part of the Examination adjorned to meet on thursday next at two oclock in the afternon for to Close the Examination

adjorned

By order

NICHOLAS BURKE Clk

EASTERN PRECINCTS COMMISSIONERS OFFICE BALTIMORE 22nd Febuary 1816

Commisioners met as per adjornment for the perpose of Going through the Examanation of the Books

> William Wallis John Schunk James Foster John. M. Smith

the Chairman not present; James Foster was appointed Chairman for the day; then proceded to the Examination of the Books and accounts from the 10th of mach 1815 to 22nd Febuary 1816; and found them Correct and post them Separately; Recieved a petition from the property holders on Eden Street between pitt Street and union alley; acted on Said petition in due form; and ordered that publick notice be Given that the Eastern Precincts Commissioners will meet on 27th march next at 2 oclock P. M. to Grade that part of Eden Street as petitioned for

Resolved that Cry & Hetzler be paid for paying across the york Road; and at the head of McElderry Street near Aisquith Street by Eastern Precincts Commissioners out of the Expences allowed by law

Resolved that wee Reconsider the Resolve of the 5th of april 1815 that the superindent of Chimneys shall pay thirty dollars for his license; therefore Resolved that the said Resolution is hereby Repealed:

adjorned to meet on thursday next at three oclock P. M.

adjorned

by order

NICHOLAS BURKE Clk

EASTERN PRECINCTS COMMISSIONERS OFFICE BALTIMORE 29th February 1816

Commissioners met as per adjornment

Adam Denmead John, M. Smith John Schunk William Wallis James Foster

and after Reading the proceding of the last meeting proceded to Business; motion made and Seconded that the Clerk open an account for the Commissioners Services for the present term;

therefore *Resolved* that the Clerk open an account for the Commissioners Services for the present term

adjorned

by order

NICHOLAS BURKE CIK

EASTERN PRECINCTS COMMISSIONERS

at an Election held on the first monday in march one thousand Eight hundred and sixteen for five Commissioners for the Eastern Precincts of Baltimore; the following persons were duly Elected:—John Schunk, John M. Smith, George Millemon, William Wallis, and Benjamin Bond, who were qualified as the law directs, and on the fifth day of march appointed Nicholas Burke Clerk and Collector, who was qualified and gave Bond to the State of maryland as the law Directs; the Commissioners being anixous to Close all accounts of former years, Respectfully Solicit all persons indebted to the Board to make an immediate payment to the Clerk; by order and on behalf the Board of Commissioners;—George Millemon Chairman

N. B the office is at no. 78 liberty Street old Town

EASTERN PRECINCTS COMMISSIONERS OFFICE BALTIMORE 7th march 1816

Commissioners met

George millemon John M Smith John Schunk William Wallis Benjamin Bond

motion made and Seconded that George millemon be the Chairman of the Board; and on the question being put George milleman was duly Elected Chairman of the Board of Commissioners of the Eastern Precincts—

Resolved that the Commissioners of Eastern Precincts pay Nicholas Burke forty five Dollars for the use of a Room as their office for the present term——

Resolved that the Clerk Call on Adam Denmead for all the papers Relative to the Expending of four hundred and Seventy five Dollars Recieved by the said Adam Denmead from the County Collector for the benefit of the Eastern Precincts of Baltimore—

Resolved that John Okley be notified to have a nuisance Removed occationed by the overflow of his privey at the Corney of McElderry and liberty Streets—

adjorned

by order

NICHOLAS BURKE Clk

EASTERN PRECINCTS COMMISSIONERS OFFICE

BALTIMORE 27th march 1816

Commissioners met as per advertisement to Grade that part of Eden Street between pitt Street and union alley——

George Millemon John M Smith John Schunk William Wallis Benjamin Bond

and after Reading the proceding of the last meeting proceded to Business—and after Sundry Experiments

Resolved that A rebut be formed from the Cirb Stone on the north Side of pitt Street Runing twenty feet on Eden Street the Rebut to Assend nine inches in the twenty feet; and from thence to Desend one inch in ten feet to the Intersection of union alley and Eden Street

Resolved that Lloyd Rogers, Samuel Green, thomas Jones, Mrs. Zollocoffer; Harmanious Alrick, and the trustees of the Reformed German Church be severally notified to have unisances Removed that Exists on their property on or before the tenth of april next otherwise the nuisance law will be inforced against Each of them

adjorned

by order

NICHOLAS BURKE Clk

EASTERN PRECINCTS COMMISSIONERS OFFICE BALTIMORE 4th april 1816

Commissioners met

John M Smith John Schunk William Wallis Benjamin Bond

the Chairman not present Benjamin Bond was appointed Chairman for the day; and after Reading the proceding of the last meeting proceded to Business——

Recieved a petition from the property holders on mill Street; to Grade and pave said mill Street agreeable to law——

therefore Resolved that John M Smith John Schunk William Wallis and Benjamin Bond ascertain weather the above petition has a leagal number of Signers——

Resolved that Mrs. Sands be notified to have nuisance Removed that is on her lot fronting on liberty Street old towne—in ten days after the delivery of Said notice——

and Resolved that Benjamin garrison and thomas Jones be notified to have a nuisance Removed that is on their lots fronting on potters Street in old town in ten days after the delivery of Said notice; and also——

Resolved that Lloyd Rogers be notified to have a nuisance Removed that is on his lot of ground near the ground laid out for the market house in the Eastern precincts of Baltimore in ten days after the delivery of Said notice

and Resolved that John Hix, Joshua Swan and Mrs. Ensor be notified to have their footways paved and Repaired on green Street; in in thirty days after the delivery of said notice otherwise the Commissioners will have Said footways paved and Repaired according to law——

Resolved that Joshua mott be notified to have his lime house Removed as it is a nuisance and annoyance to the inhabitants, out of the nabourhood in some unsettled nabourhood or in the Common or ware it will Cease to annoy the inhabitants in thirty days after the delivery of Said notice otherwise the nuisance law will be inforced against him according to an act of assembly in Such Cases made and provided—

Resolved that if Mrs. Ensor will not pay for filling her lot on union Street; that leagal means be Resorted to for the Recovery of the Same——

adjorned

by order

NICHOLAS BURKE Clk

EASTERN PRECINCTS COMMISSIONERS OFFICE BALTIMORE 8th April 1816

Commissioners met

George Millemon John, M. Smith John Schunk William Wallis Benjamin Bond

and after Reading the proceding of the last meeting; proceded; to make uot the levey for mill Street pump; the following are the persons taxed as follows—, John McKim, jr. two Dollars, and fifty Cents, Henery Broom, two Dollars, and fifty Cents, Ezekiel Galloway, twelve Dollars, John Myers four Dollars, and fifty Cents, Lenard Swan five Dollars, Mrs. Rife three Dollars, thomas Steward, Eight Dollars, John, S, Carter, five Dollars, thomas Woodyear, four Dollars, and fifty Cents, Larkin Cox, four Dollars and fifty Cents, James Gorden four Dollars, and fifty Cents, Lewis Gross agent, four Dollars, and fifty Cents,

John Gibson, four Dollars, and fifty Cents, thomas Conway, nine Dollars, James ogleby, nine Dollars, Luke Roen, five Dollars, Patrick Salley, two Dollars and fifity, Andrew appold, two Dollars and fifty, Gross & White, Six Dollars, Nicholas Brice, nine Dollars, John wright, three Dollars; George appold, five Dollars and fifty Cents, James Renshaw, five Dollars, and fifty Cents, John Bolte, two Dollars, and fifty Cents, George Delcher, seven Dollars, and fifty Cents John Kelso, three Dollars, Robert truxworth, two Dollars, Riley, six Dollars, John Deal, two Dollars, Arthur Mitchel, three Dollars, fifty Cents, Frederick Leopold, two Dollars, and, fifty Cents. Resolved that the Clerk proced against all persons who Refuse or neglect to Comply with notices Esued for Remove. ing nuisances, Emediately after the time for Removeing Said nuisances Expires—

the Committee appointed on the last meeting to assertain weather there are a legal number of signers on the petition for Grading and paving mill Street— Report that there are a legal number of signers to Said petition——

Resolved that publick notice be Given that the Eastern Precincts Commissioners will meet the ninth of may next at two oclock, P. M. to Grade mill Street; those interested are Requested to attend and that proposals will be Received at the Eastern precincts Commissioners, office no 78 liberty street old town for paving mill Street untill the 16th may next,—

adjorned by order

NICHOLAS BURKE Clk

EASTERN PRECINCTS COMMISSIONERS OFFICE BALTIMORE 10th April 1816

Commissioners met

George milleman John. M, Smith John Schunk William Wallis Benjamin Bond

and after Reading the procedings of the last meeting, proceded, to Business——

Resolved that publick notice be given to the owner or owners of a lot of ground Situated at the north End of liberty Street, in the Eastern precincts of Baltimore to Remove a pond of water that is there on; in the american and federal Gazette; according to law——

Resolved that Benjamin Bond and William Wallis are appointed a committee by this Board to view an alley Called Kipps alley, it having been Represented to this Board as being in a state of nuisance and if in a state of nuisance to order the nusance Removed

adjorned

by order

NICHOLAS BURKE Clk

EASTERN PRECINCTS COMMISSIONERS OFFICE BALTIMORE 13th April 1816

Commissioners meet

Benjamin Bond William Wallis

having been appointed a committee on the 10th april 1816 by the Eastern precincts Commissioners, to veiw an alley Called Kipps alley it having been Represented to Said Commissioners as being in a state of nuisance, we have viewed the premises, according to appointment and Give it as our opinion it is in a state of nuisance, and ought to be Removed immediately, and also Several nussacies on the property of Said Kipp which is at this time Runing over and very offensive to the neighbourhood, and ought to be Cleaned out as soon as practicable——

therefore we order that the Clerk notific John Kipp and others to Remove Said nuisances, according to an act of Assembly in Such Cases made and provided——

ajorned

by order

NICHOLAS BURKE Clk

EASTERN PRECINCTS COMMISSIONERS OFFICE BALTIMORE 16th April 1816

Commissioners met

George milleman John, M. Smith William Wallis Benjamin Bond

and after Reading the proceding of the last meeting, proceded to Business, Recieved a petition from the trustees of the German Reformed Church Harmanious Alricks and the heirs of thomas McElderry to Establish their Boundierys and assertain their devision lines Resolved that publick notice be given that the Commissioners will meet on the 17th may next at 8 oclock. A. M. to Establish the Boundierys between the trustees of the German Reformed Church lot Harmanious Alrick and the heirs of thomas McElderry as pertition for——

Recieved a petition from the property holders on liberty alley, to Grade and pave Said liberty alley according to the powers vested in the Commissioners by an act of Assembly— ordered that Benjamin Bond and William wallis be a committee to assertain if the petition for Grading and paving Liberty alley has a legal nomber of signers

adjorned

By order

NICHOLAS BURKE Clk

EASTERN PRECINCTS COMMISSIONERS OFFICE BALTIMORE 25th April 1816

Commissioners met

John Schunk Wm. Wallis Benjamin Bond

the Chairman not present, Benjamin Bond was appointed Chairman for the day—and affter Reading the proceding of the last meeting, proceded to Business, the Committee appointed on the last meeting to ascertain if there are a legal number of signers for paving liberty alley Report that there are not a legal number of Signers for paving said liberty alley—

Resolved that Charles Hacket Gross & White and John marselas be notified to have their prives Cleaned out, and also Resolved that, that John Carter be notified to have his lot filled up, fronting on liberty Street old town to Remove a nuisance that is thereon and Resolved that Robert McCule be notified to have the water taken out of his seller under one of his houses on friendship Street—

Resolved that the Clerk procede emediately to employ some person or persons to fill Rogers and Greens lots where ever a nuisance appears to Exist, thereon, on as Reasonable terms as he Can—adjorned to meet again on monday next the 29th at 4 o'clock. p. m.

By order

NICHOLAS BURKE Clk

EASTERN PRECINCTS COMMISSIONERS OFFICE BALTIMORE 29th April 1816

Commissioners met as per adjornment

John M Smith John Schunk Wm. Wallis Benjamin Bond

the Chairman not present Benjamin Bond was appointed Chairman for the day, and after Reading the proceeding of the last meeting proceded to Business——

Resolved that the owner or owners of alot of Ground Situated near the Ground laid out for the market house in the Eastern precincts of Baltimore be notified to have anuisances Removed that is thereon by filling Said lot of Ground where Said nuisances exist otherwise the Commissioners will fill in So as to Remove Said nuisances according to to law——

Recieved apetition from micheal Bandel for Superintendent of Chinney Sweeps in the Eastern precincts of Baltimore——

Resolved that michel Bandel be and he is hereby appointed

Superintendent of Chimney Sweeps for the Eastern precincts of Baltimore—

adjorned to meet on monday next at 4 oclock P. M.

By order

NICHOLAS BURKE Clk

EASTERN PRECINCTS COMMISSIONERS OFFICE BALTIMORE 6th may 1816

Commissioners met as per adjornment

George millemon John M Smith John Schunk Benjamin Bond

and after Reading the proceding of last meeting proseded to Business, Resolved that the Clerk proced against Joshua mott by special warrant Returnable before John. F Harris for the amount of twenty Dollars as afine for anuisance and obstructing the Street occationed, by his lime,

Resolved that the owner or owners, occupier or occupiers of the property ajoining Michel Bandels; fronting on liberty Street, be notified to have the privey Cleaned Cleaned out as it is a state of nuisance in ten days from the Delivery of Said notise——

adjorned

by order

NICHOLAS BURKE Clk

EASTERN PRECINCTS COMMISSIONERS OFFICE' BALTIMORE 9th may 1816

Commissioners met as per advertisement to Grade mill Street

George Millemon John M Smith John Schunk Wm. Wallis

and proceded to mill Street and surveyed Said mill street and adjorned to meet on monday next at 2 oclock P. M.

By order

EASTERN PRECINCTS COMMISSIONERS OFFICE BALTIMORE 13th may 1816

Commissioners met as per adjornment

George milleman John Schunk Wm. Wallis Benjamin Bond

and after Reading the proceding of the last meeting—proceded to holland Street to grade that part of holland street—that was left for further consideration and after Sundry Experiments—Resolved that the Grade Descend one and three quarters of an inch in ten feet from the South East Corner of Mr. Elliotts Brick house on said holland Street to a fence Spacified in the petition for Grading and paving Said holland Street. Recieved a petition from Richard Frisbey for paving near the foot Bridge ordered that Said petition be posponed until monday next

adjorned

by order

NICHOLAS BURKE Clk

EASTERN PRECINCTS COMMISSIONERS OFFICE

BALTIMORE 17th may 1816

Commissioners met as per advertisment to ascertain and establish the lines between heirs of thomas McElderry the trustees of German Reformed Church Harmanious Alricks and Mrs Zollicoffer on the north Side of said Church lot—

John M Smith
John Schunk
William Wallis

John Schunk
William Wallis

the Chairman not present John M Smith was appointed Chairman protein, and after Reading the proceding of the last meeting, proceded to Aisquith Street; and after Examinig the titles papers, and serveying the different lines by way of experiment, and it being too late to finish——

adjorned to meet to morrow morning at nine oclock

By order

EASTERN PRECINCTS COMMISSIONERS OFFICE BALTIMORE 18th may 1816

Commissioners met as per adjornment to finish the unfinished Business of yesterday

John M Smith John Schunk William Wallis Present with uria Brown Serveyor

the Chairman not present, John M Smith was appointed Chairman protein, and after Reading the proceeding of the last meeting, proceded to aisquith Street to Complete the unfinished Business of yesterday and after further experiments——

Resolved that the Begining be and the Same is hereby Established for the same at astone planted in aline of land belonging to the heirs of the late thomas McElderry sq. deceased, on the East side of Aisquith Street at the distance of ninety two feet from the north wests Corner of Harmanous Alricks Brick house, and Runing with and binding on the East Side of aisquith Street north one and half degrees west, one hundred twenty five feet and one third of a foot to astone planted in the line of the Said Harmanious Alricks land; thence Runing with and Binding on Said line north fifity six degrees east one hundred nineteen feet to astone; thence Runing with and Binding on the land of Mrs. Zollicoffer, one Course to wit: - north seventy eight and an half degrees East, three hundred and three feet and one third of a foot to a locust tree thence Runing with and binding on the lands of the before mentioned heirs of the said thomas McElderry the four following Courses to Wit:-South tweenty nine degrees west, two hundred eighty six feet and three quarters of a foot to an old Stone; thence north forty nine degrees west eighty three feet to astone thence north thirty four degrees west, sixty one feet to a stone; thence South fifty six and half degrees west; one hundred and Eighty-eight feet and two thirds of a foot to the place of beginning. the partys all present agreed to the foregoing Establishment

Recieved a petition from the property holders on eaden street for the Erection of anew well and pump on Said eaden Street. acted on Said petition in due form— and then proceded to Eaden Street, and Examined the Situation of Said Street;—

Resolved that the well and pump be at thomas Jones Corner on the East Side of Eaden street; south west Corner of fifteen foot alley, and Resolved that John Bandel is hereby authorised do the work of well and pump in a substantial and workman like manner

adjorned to meet on monday next at 10 oclock. A. M

the applicants all present agreed to the foregoing Establishment——

By order

NICHOLAS BURKE Clk

EASTERN PRECINCTS COMMISSIONERS OFFICE

BALTIMORE 20th may 1816

Commissioners met as per adjornment

George millemon John M Smith John Schunk William Wallis

and after Reading the proceding of the last meeting, Commenced Business. the perport of the meeting was to Grade mill street— But not being in possession of the plat and papers Relative to said Street— adjorned untill thursday next at 8 oclock A. M.

By order

NICHOLAS BURKE CIK

EASTERN PRECINCTS COMMISSIONERS OFFICE

BALTIMORE 23rd may 1816

Commissioners met as per adjornment

John M Smith John Schunk william wallis

Chairman not present John M Smith was appointed Chairman protein,— and after Reading the proceeding of the last meeting— Commenced Biseness—Recieved apetition from the property holders on bridge Street Extended, to Grade and pave Said Bridge street Extended; the Commissioners proceeded to

Examine if there are alegal number of Signers to said petition, and on Examination found that there was not a legal number of Signers to Said petition——

and then proceeded to fix the South East Corner of the new Street laid out by Daniel Conn and James Sterling. Runing from aisquith street to Friendship street;— Resolved that the south East Corner of said street be and the same is hereby Established at the distance of four hundred and twenty nine feet six and half inches from the South East Corner of John McKims Brick house on the Corner of Aisquith and McElderry Streets; Runing northly and binding on the west Side of aisquith St. the above mentioned distance of four hundred and twenty nine feet six and half inches to the place of Establishment—, and Seventy nine feet from the north west Corner of Mrs. Elversons Brick house on the East side of aisquith street, to the place of Establishment at the South East Corner of the above mentioned new Street,— adjorned to meet on Saturday next at 8 oclock A. M

By order

NICHOLAS BURKE Clk

EASTERN PRECINCTS COMMISSIONERS OFFICE BALTIMORE 25th may 1816

on account of the inclemency of the weather the meeting of this day posponed untill tuesday next at 9 oclock, A. M.

By order

Nicholas Burke ('lk

EASTERN PRECINCTS COMMISSIONERS OFFICE BALTIMORE 28th may 1816

Commissioners met as per posponement

George millemon John M Smith John Schunk william wallis Benjamin Bond and after Reading the proceeding of the last meeting, Commenced Grading mill Street and after Sundry Experiments; Resolved that the Grade ascend from french Street to the Center of liberty Alley, one inch in ten feet and from thence to descend one and a half inches in ten feet to the South Side of falls Street, and from the north Side of falls Street, to ascend one and half inches in ten feet, the distance of three hundred and fifty four feet, and from thence to descend one in ten feet to madison Street—— the Cirb Stone to show nine inches above the the top of the Gutter, and Sink nine inches below the top of the Gutter; and the Cirbs stones to be four inches thick.—

Resolved that one Cent be leved on Each square foot of pavement on north friendship Street to defray nessary Expences allowed by law ordered that publick notice be given that the Commissioners of the Eastern precincts will meet on the first of July next at two oclock P. M. to Grade that of the old Joppa Road Between the new bridge over Jones falls and the junction of Jones and french Streets

adjorned by order

NICHOLAS BURKE Clk

EASTERN PRECINCTS COMMISSIONERS OFFICE BALTIMORE 7th June 1816

Commissioners met by order

George millemon John Schunk William Wallis Benjamin Bond

and after Reading the proceeding of the last meeting Commenced businss——

Resolved that the trustees of the German Reformed Church be and they are hereby assessed fifteen dollars and fifty Cents for their proportion for ascertaining and establishing the bounderries of Said Church lot, and the heirs of thomas McElderry are hereby assessed fifteen dollars and fifty Cents for their proportion of Establishing said devision lines between them and the Church lot;— and that Harmanious Alricks be and he is hereby assessed for his proportion of Said Establishment between him and the Church lot; ten Dollars and sixty one Cents——

adjorned to meet on monday next at four oclock in the afternoon

By order

NICHOLAS BURKE Clk

EASTERN PRECINCTS COMMISSIONERS OFFICE BALTIMORE 10th June 1816.

Commissioners met as per adjornment

John M Smith John Schunk William Wallis

the Chairman not present John M Smith was appointed Chairman protein, and after Reading the proceeding of the last meeting, Commenced business Resolved that Daniel Conn. be and he is hereby assessed for his proportion of Condemning anew street between him and James Sterling:— nine Dollars; and James Sterling is hereby assessed ten Dollars for his proportion of Said Condemnation

adjorned to meet on thursday next at three oclock in the afternoon

By order

NICHOLAS BURKE Clk

EASTERN PRECINCTS COMMISSIONERS OFFICE

BALTIMORE 13th June 1816

Commissioners met as per adjornment

George millemon John M Smith William Wallis Benjamin Bond

and Reading the proceeding of the last meeting; Commenced Business; Recieved aproposal from John Brady and Elexandria Mcdonald for paving mill Street. Recieved apetition from thomas tenant S. Smith Henery tompson and Wm. patterson, for Removeing obstructions at or near Gallows hill.

placed in the publick high way by wheelrights and Blacksmith on or near said hill, and after Examining Said petition found that it do not Come within the provisions of the law proceeded to make the levey for to pay for anew well and pump on Eaden Street;—

Resolved that the property holders on and near said Eaden Street be and they are hereby assessed as follows; Basquel Balone eight dollars, Samuel Rusel, Eight dollars, william Hoffman, fifteen Dollars, thomas mabury, two dollars, timothy Kirk, ten dollars, thomas Jones, ten dollars, Henery Dudy, ten dollars, Mary Little, Eight Dollars, John Jellens, Eight dollars, William Bartcher, Eight dollars, Mr. Colfuse, five Dollars, John S. Yong, five dollars, william Hill, five dollars, the heirs of thomas McElderry, twenty two dollars, thomas Quay, twenty Six dollars; the Commissioners then made the levey for the Expences of Grading Eaden Street from pitt Street to union alley on the following property holders,

Resolved that thomas Quay, be and he is hereby assessed for his Proportion. Eleven Dollars and Sixty two and half Cents—and Resolved that, timoth Kirk, thomas Jones, Henery dudy, mary little, John Jellens, and William Bartcher, be and Each of them are hereby assessed for their proportion of said Gradind two dollars and twenty nine Cents. Each.—

adjorned by order

NICHOLAS BURKE Clk

EASTERN PRECINCTS COMMISSIONERS OFFICE

BALTIMORE 20th June 1816

Commissioners met by order

John, M. Smith John Schunk Wm. Wallis Benjamin Bond

the Chairman not present Benjamin Bond was appointed Chairman for the day, and after Reading the proceding of the last meeting, Commenced Business; it appearing that william Hoffman was Charged with one vacan lot more than he owned; therefore Resolved that william Hoffmans Bill be Reduced one

dollar and twenty five Cents and that be and he is assessed for his proportion for Eaden street pump one dollars and twenty five Cents;— Recieved poposal from Cry & Hetzler for paving mill street, and one from John M'nulty for paving said mill street

Resolved that the property holders on the following Street be notified to have their footways paved with Brick in front of their Respective lot— Lane, union, Potters, McElderrys, Liberty, Aisquith, French, Briton, and Harford Streets on or before the twenty Second of July next—

Resolved that, Mrs. Parrish, Barney, Kitts, and John. W. Glen; be and Each of them be notified to Remove nuisances that is on their property in ten days after the deliverry of said notice—— and Resolved that Charles Pearce be notified to have the water Removed out of his seller fronting on union street which is in a tate of nuisance in ten day after the delivery of said notice——

adjorned by order

NICHOLAS BURKE CIK

EASTERN PRECINCTS COMMISSIONERS OFFICE BALTIMORE 1st July 1816

Commissioners met as per advertisment to Grade that part of the old Joppa Road from the new Bridge over Jones Fall to the Junction of French and Jones Streets——

George Millemon John M. Smith John Schunk Wm. Wallis

and after Reading the proceding of the last meeting— Comenced Business; Resolved that the Grading of the Joppa Road be posponed untel the pavers Commence paving mill Street;— and Resolved that we procede to grade the new street Laid out by Daniel Conn and James Stirling Runing from aisquith Street to Friendship street, and after Sundry Experiments, Resolved that that desend with aregular Grade from Aisquith street to meet the Grade of Friendship street,— the grade of Friendship Street to Continue from that part already paved with an ascend of one inch in ten feet to meet the Regular

grade from aisquith on the new street Laid out by Daniel Coun and James Stirling

adjorned by order

NICHOLAS BURKE Clk

EASTERN PRECINCTS COMMISSIONERS OFFICE BALTIMORE 11th July 1816

Commissioners met

George millemon John. M. Smith John Schunk William Wallis Benjamin Bond

with James Baker Surveyor and after Reading the the proceding of the last meeting; Commenced Business—

Received apetition from the property holders on Bridge street Extended to grade and pave Said Bridge Street Extended; acted on said petition in due form; and ordered that Publick notice be given that the Eastern Precincts Commissioners will meet on the twelveth of august nex at two oclock P. M. to Grade Bridge street extended, and then proceded to Grade mill Street; and locate the Same; and after sundry Experiment; Resolved, that We Reconsider the grade of mill street; as Established on the twenty Eight of may last and that We now Establish the Grade as follows; the grade to Commence at French Street and to ascend with argular grade to anail drove in post at the Corner of John Kelso house; about the distance of one hundred and eighty five feet from French Street; and from thence to descend with aregular grade to anail drove in a post at the South west Corner of mill and Falls street; the next place of Begining of the grade is at Gross & Whites Brick house on the south West Corner of mill & madison Streets; the top of the Cirb stone to sink thirty five inches below anail drove in the Corner of the said Gross & Whites Brick house on the said south west Corner of mill and madision Streets; and from thence ascend with aregular Grade the distance of one hundred and fifty; feet to a brake thirten inches below the present Surface of the ground; and from thence to descend With argular to

anail drove in the before mentioned post at the south west Corner of mill & fall street; the top of the Cirb stone to meet all the before points and to Regulate the grade———

the location of mill & Burne streets to be agreeable to amap Recorded in Liber W. G. no. 90, folio 355—— and from thence the Commissioners proceded to Grade that part of the old Joppa Road from the new Bridge over Jones Falls to the Junction of French & Jones street; and after sundry experiments Resolved that are but be formed ten feet from the Bridge and said Rebut to Sink about three inches; and from thence to ascend with aregular Grade to meet the Grade at the Junction of French & Jones Streets——

adjorned by order

Nicholas Burke Clk

EASTERN PRECINCTS COMMISSIONERS OFFICE BALTIMORE 18th July 1816

Commissioners met

George Millemon John. M. Smith Wm. Wallis

and after Reading the proceding of the last meeting; Commenced Business;——

Resolved that one Eighth of acent be leved on Each squar foot of pavement on Holland Street to defray nessary Expences allowed by Law—— ordered that the City Commissioners be invited to attend in Conjuntion with the Eastern Precincts Commissioners on the twelvth of august next at two oclock. P. M., to Grade that part of Bridge street Extended, which Binds on the City line———

Resolved that John Bandel be paid by the Eastern Precinct Collector; out of the nessary Expences allowed by Law; three Dollars for Repairing the pump on south Liberty near Mrs. Proctors property

adjorned by order

NICHOLAS BURKE Clk

EASTERN PRECINCTS COMMISSIONERS OFFICE BALTIMORE 30th July 1816

Commissioners met

George Millemon John M Smith John Schunk Wm. Wallis Benjamin Bond

and after Reading the proceding of the last meeting; Commenced Business——

Resolved that the trustees of the German Reformed Church pay three dollars for the Coppy of the plat of the German Reformed Church Lot———

Resolved that the Accounts of the following persons be demanded and if they or either of them neglect to make Emediate payment, the Clerk is hereby ordered to Commence Suite Emediately; William Armatage, Henery Nicoles, Elizabeth Brady, John Green, Elexandria Chambers, George Cullender, Mrs. McCormick, Frederick Ellender, william Wates, Isaac Smiley, maryann Evens, the heirs of Mrs. Elverson trustees of the German Reformed Church & Mrs. French——

adjorned by order

NICHOLAS BURKE Clk

EASTERN PRECINCTS COMMISSIONERS OFFICE

BALTIMORE 3rd August 1816

Commissioners met by order

George Millemon John, M. Smith William Wallis

and after Reading the proceeding of the last meeting Commenced Business; Recieved apetition from the property holders on union Street to have a pump Repaired on said Union Street near William Bandels property on said street, acted on Said petition in due form; and ordered said pump to be Repaired and also appointed, William Wallis; to Contract for and to Superintend; Said pump untell Said Repairs be Compleated,——

adjorned by order

NICHOLAS BURKE Clk

EASTERN PRECINCTS COMMISSIONERS OFFICE

BALTIMORE 12th August 1816

Commissioners met as per advertisemet to grade Bridge Street Extended———

> George Millemon John. M. Smith John Schunk William Wallis

and after Reading the proceding of the last meeting,— Commenced Business— and after sundry Experiments from Forrist Street to the intersection of Bridge Street Extended and Britton Street; near the Brow of Blue Ball hill, and it being too late to finish the Establishment of the Grade———

adjorned by order to meet on thursday next at three oclock. P. M.

NICHOLAS BURKE Clk

EASTERN PRECINCTS COMMISSIONERS OFFICE

BALTIMORE 15th august 1816

Commissioners met as per adjornmet———

John. M. Smith William Wallis

Received apetition from the property holders on potters street for to have anew well Sunk and anew pump put there in at or near the the intersection of McElderrys and potters streets———

Acoram not present

adjorned by order

NICHOLAS BURKE Clk

EASTERN PRECINCTS COMMISSIONERS OFFICE BALTIMORE 17th august

Commissioners met by order

George Millemon William Wallis

acoram not present

adjorned by order

NICHOLAS BURKE Clk

EASTERN PRECINCTS COMMISSIONERS OFFICE BALTIMORE 19th August 1816

Commissioners met by order

George Millemon John, M. Smith John Schunk William Wallis

and after Reading the procedings of the last meetings; Commenced Business;——

Received apetition from the property holders on Orleans street East of Aisquith Street to Grade that part of orleans street from aisquith to Harford street; acted on said petition in due form——

Resolved that the well & pump be erected at the South line of James Lewis lot on the west side of Upton street——

Benjamin Bonds seat being vacated by his Removel out of the district, william Joyce was nominated and unamiously Elected to fill the vacancy for the Remainder of the year; and ordered that the Clerk notify William Joyce of his appointment—

adjorned by order

NICHOLAS BURKE Clk

EASTERN PRECINCTS COMMISSIONERS OFFICE BALTIMORE 20th August 1816

Commissioners met by order

George Millemon John. M. Smith John Schunk William Wallis

and after Reading the procedings of the last meeting; Commenced Business— and then proceded to finish the Establishment of the Grade of Bridge Street, Extended— and after further Experiments— Resolved that the grade Commence at Forrist Street; and ascend one inch and seven eights of an inch in ten feet; about the distance of four hundred and sixty feet; and from thence two inches and three quarters of an inch in ten feet about the distance of nine hundred and fifty feet; and from thence with aregular grade to meet the Grade, at Britton street near the Brow of Blue Ball hill——

Resolved that One Cent be Leved on each squar foot of paving on Mill Street to defray nessary Expences allowed by law———

William Joyce was duly quallified as Commissioners of the Eastern Precincts of Baltimore; on the twentyeth of august 1816 before James Wilson Esq Justice of the peace for Baltimore County

Adjorned by Order

Nicholas Burke Clk

EASTERN PRECINCTS COMMISSIONERS OFFICE BALTIMORE 30th August 1816

Commissioners met by order

John Schunk Wm. Wallis

Wm. Joyce appeared and took his seat

the Chairman not present Wm. Wallis was appointed Chairman for the day; and after Reading the proceding of the last meeting, Commenced Business; Recieved Several poposals for paving mill Street— Extended———

Resolved that We pospone Giving out the paving of Bridge street Extended untell thursday next at 2 oclock P. M. and ordered that Publick notice be Given that poposals will be Recieved at the Commissioners office for paving Bridge street Extended, untell thursday next at 2 oclock P. M.

adjorned by order

NICHOLAS BURKE Clk

EASTERN PRECINCTS COMMISSIONERS OFFICE

BALTIMORE 5th September 1816

John, M, Smith John Schunk Wm. Wallis Wm. Joyce

the Chairman not present John, M, Smith was appointed Chairman for the day; and after Reading the proceeding of the last meeting, Commenced Business; Recieved apetition from the property holders on the York Road for to Erect anew pump thereon; ordered Said petition to be posponed untell the next meeting,

NICHOLAS BURKE Clk

EASTERN PRECINCTS COMMISSIONERS OFFICE

BALTIMORE 5th September 1816

Commissioners met as per djornment

John M. Smith John Schunk Wm. Wallis Wm. Joyce

the Chairman not present John. M, Smith was appointed Chairman for the day; and af Reading the proceeding of the last meeting Commenced Business; Recieved apetition from the property holders on the york Road for to Erect anew pump

thereon; ordered Said petitioned to be posponed untell the next meeting———

and then proceded to make the levey for Union Street pump near the property of Wm. Bandell; and after surveying the property; Resolved that the property holders be assessed as follows --- Aquilla Carrel, one dollar and fifty Cts, Spindlow Williams, fifty Cents, Gross & White, three dollars & fifty Cents, Micheal Bandel, three dollars & fifty Cents, Wm. Stansbury, of Bridge street two dollars & fifty Cents, Jerimiah Watts, two dollars & fifty Cents Vollentines heirs, one dollar & fifty Cents, Joshua Stevenson, three dollars; Benjamin Amos, two dollars & fifty Cents, Widow Wilson two dollars, Daniel Spotwood, two dollars & fifty Cts, 14 foot vacan lot fifty Cents Majer Wallis, three dollars, Mr. Langelle, one Dollar & fifty Cents, heirs of John Kelley, fifty Cts Henery Hardesty, two dollars, Ezekiel Bell, one dollar & fifty Cts William Stansbury, fifty Cts Joshua Smith, fifty Cts John Richards, two dollars, Hugh Beard, two dollars, Widow Ensor, two dollars, Henery Hardesty, one dollar & fifty Cts, William Stansbury two dollars, Henery Penington, two dollars, Henery Bond, two dollars, heirs of James Brown Seventy five Cts, Robert Harris, two dollars & fifty Cts, William Bandel, two dollars & fifty Cts, heirs of Jerimiah Williams, two dollars & fifty Cts, heirs of Fany Henson, two dollars, Widow Ross, one dollars & fifty Cts, Barnev Kitts, four dollars, heirs of Samuel French, four dollars,— Vensand, on Low street, one dollar, Henery Hardesty, on Do. two dollars, Wm. Wallis, on do. one dollars Widow Tolbot, on do. one dollar; John Tolbot, on do, one dollar, Wm. Wallis, on do, two dollars----

adjorned by Order

NICHOLAS BURKE Clk

EASTERN PRECINCTS COMMISSIONERS OFFICE BALTIMORE 14th September 1816

Commissioners met by order

John M. Smith John Schunk Wm. Wallis Wm. Joyce the Chairman not present John. M. Smith was appointed Chairman for the day, and after Reading the proceding of the last meeting, Commenced Business; Recieved apetition from the property holders on Hulls Lane for to pave said lane Acted on Said petition in due form———

Resolved that publick notice be given that the Eastern Precincts Commissioners will Commence to pave hulls lane on or after the 16th October next according to the afore said petition— Resolved that John Brady pave Bridge street Extended, agreeable to his poposal Signed by the Clerk———

adjorned

by order

NICHOLAS BURKE CIK

EASTERN PRECINCTS COMMISSIONERS OFFICE

BALTIMORE 20th September 1816

Commissioners met as per advertisement to Grade Orleans street——

John M Smith John Schunk Wm. Wallis Wm. Joyce

the Chairman not present John, M. Smith was appointed Chairman for the day, and and after Reading the proceeding of the last meeting, Commenced Business; and then proceeded to Grade Orleans Street; and after Sundry Experiments

Resolved that the Grade Commence at Aisquith Street and from thence to descend two inches in ten feet for the distance of two hundred and fifty feet and from thence to descend with about one inch and three Eighth of an inch in ten feet to harford Run— and then proceded to make the levey for anew well and pump on potters street near the intersection of McElderrys & Potters streets, and after Surveying the property— Resolved that the property holders be and they are hereby assessed as follows John, W. Glen, fifty Cts, Vallenetine Hart, two dollars, John Xuton, four dollars, thomas Levy, twelve dollars, John Kipp, fifteen dollars, Abijah Johnson, five dollars, John Gorsuch, five dollars, Mr. Delourt, silver smith, five dollars, James Smith, five dollars, Corneilous Vansand four dollars & fifty Cts.

Harrison Wells, four dollars & fifty Cts, John Cross, four dollars & fifty Cts, Mr. Welsh, four dollars & fifty Cts, John Houghbourgh, four dollars. & fifty Cts, Wm. & Howel Downings, four dollars & fifty Cts, Joseph Harrien, three dollars, Patrick Develing, two Dollars, Robert Offley, two dollars, Darbey Cannon, two dollars, Wm. Menear one dollar, John Powel, two dollars, Benjamin Garrison, two dollars, thomas Jones, two dollars, John Buck, two dollars, Aquilla Carrell, one dollar, Wm. Fisher, one dollar, Widow Bassett, five dollars, McLeand, five dollars, Morgans Pottery, three dollars, John Okley, four dollars, Ford for Hammonds heirs, one dollar; Priestley for Duncan McCollums heirs, fifty Cts, John, W, Glen, one dollar, Isaac McCreton, two dollars, Mrs. Hilton, two dollars, Micheal Bandel, two dollars, Mrs. Graham, two dollars;—

Adjorned by order

NICHOLAS BURKE Clk

EASTERN PRECINCTS COMMISSIONERS OFFICE BALTIMORE 28th September 1816

Commissioners met by order to locate Bridge Street Extended———

George Millemon John. M. Smith John Schunk Wm. Wallis Wm. Joyce

and after Reading the proceding of the last meeting Commenced Business; and after Sundry Experiments Resolved that Bridge Street Extended be and it is hereby located as follows, Begining for the Same north Seventy three degrees East seventy six and ahalf feet from the South East Corner of Isaac Taylors Brick house and at the north west Corner of the old publick Road leading to Joppa & Bridge Street Extended at letter Λ on the plat and Runing thence with & Binding on the west Side of Bridge Street Extended north Eighteen degrees East thirty six perches fourteen & half feet unto acorner of Zachariah Hattons Lot sill Binding on said Street north four degrees East forty Eight perches & Eleven feet unto astone marked with a Cross standing on the South East Side of Briton Street thence Run-

Resolved that we Reconsider the Grade of Bridge street Extended as Established on the 20th of august 1816 and that we now Establish the Grade as follows, the top of the Cirb Stone to sink four feet four & half inches below anotch in the Second post from the north East Corner of Bridge Street Extended & the old Joppa Road; the said post binds and stands on the old Joppa Road East of Bridge Street Extended—and from theuce with aregular Grade five inches below anail drove in Zachariah Hattons Brick Shed and from thence with aregular Grade to anail drove in the underpining of McCubbins house and from thence with aregular Grade to meet the Grade of Britton Street; at the junction of Briton & Bridge street Extended——

adjorned by order

NICHOLAS BURKE Clk

EASTERN PRECINCTS COMMISSIONERS OFFICE BALTIMORE 4th October 1816

Commissioners met by order

John. M. Smith John Schunk Wm. Wallis Wm. Joyce

the Chairman not present John. M. Smith was appointed Chairman for the day; and after Reading the proceding of the last meeting, Commenced Business; and then proceded to make the levey for anew well & pump on upton Street, and after Surveying the property; Resolved that the property holders be and they are hereby assessed as follows; John Diffenderffer or the heirs of Charles Rogers, ten dollars; John Conoles, Sixteen dollars, Mrs. Barnekman, five dollars; Frances Murry, thirteen dollars, James Leners* fourteen dollars, Mr. Priestman, Seven

^{*}Indistinct. See original.

dollars, Coffle woods, five dollars, John. Berger, fifteen dollars, James Starritt, Sixteen dollars, Herman Johnson, three dollars, Martain wisbach, six dollars, James Stirling, forty nine dollars———

adjorned by order

NICHOLAS BURKE Clk

EASTERN PRECINCTS COMMISSIONERS OFFICE BALTIMORE 10th October 1816

Commissioners met

George Millemon John. M. Smith John Sehunk Wm. Wallis Wm. Joyee

and after Reading the proceding of the last meeting— Re examined the levey for upton street pump, and after some conversation Respecting the levey & property Resolved that Said Levey Remain as it was assessed on the fourth; october 1816

adjorned by order

NICHOLAS BURKE Clk

EASTERN PRECINCTS COMMISSIONERS OFFICE BALTIMORE 22nd octr. 1816

Commissioners met

George Millemon John. M. Smith John Schunk Wm. Wallis Wm. Joyce

and after Reading the proceding of the last meeting no business being before the Board———

adjorned by order

NICHOLAS BURKE Clk

EASTERN PRECINCTS COMMISSIONERS OFFICE BALTIMORE 25th October 1816

Commissioners met

John. M. Smith John Schunk Wm. Wallis Wm. Joyce

the Chairman not present John M Smith was appointed Chairman for the day, and after Reading the proceding of the last meeting, Commenced Business *Resolved* that Wm. Harris account for paving Friendship Street, be placed in the hands of the shriff for Collection——

Resolved that John Brady pave Hulls Lane Agreeable to his proposal signed by the Clk

adjorned by order

NICHOLAS BURKE Clk

EASTERN PRECINCTS COMMISSIONERS OFFICE BALTIMORE 1st November 1816

Commissioners Met

John. M. Smith John Schunk Wm. Wallis

the Chairman not present John. M. smith was appointed Chairman for the day, and after Reading the proceding of the last meeting Commenced, Business.——

Recieved apetition from Ann Swan & Ann Tompson, Complaining of annisance on Bridge Street Extended Occasioned by afish house owned by Michel Ford———

acted on said petition in due form———

Resolved that thomas Jones be notified to have anuisance Removed that is occasioned by the overflowing of his privey between Liberty & potters Streets———

adjorned by order

NICHOLAS BURKE CIK

EASTERN PRECINCTS COMMISSIONERS OFFICE BALTIMORE 7th November 1816

Commissioners met

John. M. Smith John Schunk Wm. Wallis Wm. Joyce

the Chairman not present John. M. Smith was appointed Chairman for the day—— and after Reading the proceding of the last meeting Commenced Business———

Resolved that one Cent be leved on Bridge Street Extended, for Each squar foot of paving to defray necessary Expences allowed by law

adjorned by order

NICHOLAS BURKE Clk

EASTERN PRECINCTS COMMISSIONERS OFFICE BALTIMORE 15th November 1816

Commissioners met

George Millemon John. M. Smith John Schunk Wm. Wallis Wm. Joyce

and after Reading the proceding of the last meeting, Commenced Business——

the purport of the meeting was to Consider the paving of Hulls Lane on account of apetition from the property holders on said lane to Reduce the weth of the stone pavement on said lane— and on Examining said petition find that all the property holders had not Signed said petition— and the law specifying the weth of said lane— therefor the Commissioners did not act on said petition

adjorned by order

NICHOLAS BURKE Clk

EASTERN PRECINCTS COMMISSIONERS OFFICE BALTIMORE 20th November 1816

· Commissioners met

George Millimon
John M Smith
John Schunk
Wm. Wallis
Wm. Joyce

and after Reading the proceding of the last meeting— Commenced Business——

Resolved that James Stirling account be placed in the hands of the shiriff for Collection——

adjorned By order to meet on the 26th inst

NICHOLAS BURKE Clk

EASTERN PRECINCTS COMMISSIONERS OFFICE

BALTIMORE 26th November 1816

Commissioners met as per adjornment

George Millemon John. M. Smith John Schunk Wm. Wallis Wm. Joyce

and after Reading Reading the proceding of the last meeting

NICHOLAS BURKE Clk

EASTERN PRECINCTS COMMISSIONERS OFFICE BALTIMORE 6th December 1816

Commissioners met

George Millemon John. M. Smith John Schunk Wm. Wallis Wm. Joyce

and after Reading the proceding of the last meeting, Commenced Business———

Recieved apetition from the property holders on Britton street to Repair awell and pump on Said Street near the old Sugar house in asubstantial manner——

acted on said petition in due form

Resolved that the Clerk be and he is hereby authorised to have Said well and pump Repaired and done in asubstantial manner on the Best terms he Can———

adjorned by order

NICHOLAS BURKE Clk

EASTERN PRECINCTS COMMISSIONERS OFFICE BALTIMORE 17th December 1816

Commissioners met

George Millemon John M Smith Wm. Wallis—

and after Reading the proceding of the last meeting proceded to Bridge street Extended to take into Consideration; the alteration of the Grade of said Bridge street, from the Lail Drove in the underpining of Samuel McCubbins house and after sundry Experiments

Resolved that so much of the Grade of Bridge Street Extended be altered, that is to say, from the nail drove in the underpining of McCubbins house to Run with aregular Grade the distance of fifty four feet to anotch in astake aleven inches above the present Surface of the Ground; and from thence with aregular Grade to meet the Grade of Briton street; at the in-

tersiction of Briton and Bridge street Extended; anything to the Contrary notwithstanding in the Resolve of the 28th september 1816 So that nothing in this Resolve may be Construed to alter any other part of the Grade as Established on the 28th september 1816 Except from the nail Drove in the underpining of McCubbins house the distance of fifty four feet and from thence with aregular Grade to Briton street

adjorned to meet to morrow

By order

NICHOLAS BURKE Clk

EASTERN PRECINCTS COMMISSIONERS OFFICE BALTIMORE 18th December 1816

Commissioners met as per adjornment

George Millemon John. M. Smith John Schunk William Wallis William Joyce

and after Reading the proceedings of the last meeting; Commenced business——

Resolved that the Cirb stone on the west side of Bridge street Extended make aregular sweep ten feet below the intersection of Britton & Bridge streets, untell the Cirb Stone on the west side of said Bridge Street Extended meet the Cirb Stone on Britton street.

adjorned by order

NICHOLAS BURKE Clk

EASTERN PRECINCTS COMMISSIONERS OFFICE BALTIMORE 30th December 1816

Commissioners met

John, M. Smith John Schunk William Wallis William Joyce

George Millemon; Came after the Board

was formed----

the Chairman not present John, M. Smith was appointed Chairman for the day—— and after Reading the proceding of the last meeting Commenced business———

Resolved that the Collector pay to the Commissioners of the Eastern Precincts— one hundred and sixty four dollars for their Services as Commissioners of Said Precincts

Resolved that the Clerk to the Commissioners of the Eastern Precincts of Baltimore be and he is hereby authorised and directed to proceed to Annapolis on behalf of the Eastern Precincts Commissioners of Baltimore and to apply to the General Assembly of Maryland for ASuppliment to the law to appoint Comrs in said Precincts——

and Resolved that the said Clerks Expences be paid out of the funds of the Eastern Precincts of Baltimore

Adjorned by order

NICHOLAS BURKE CIK

EASTERN PRECINCTS COMMISSIONERS OFFICE BALTIMORE 19th Febury 1817

Commissioners met

George Millemon John. M. Smith John Schunk William Wallis William Joyce

and after Reading the proceeding of the last meeting Commenced business----

Examined the Grade and accounts of Bridge street Extended and found them Correct

adjorned by order

NICHOLAS BURKE Clk

EASTERN PRECINCTS COMMISSIONERS OFFICE BALTIMORE 23rd Febrry 1817

Commissioners met

George Millemon John. M. Smith John Schunk William Wallis William Joyce

and after Reading the proceeding of the last meeting; it was stated that the Levey Court had not appointed judges of Election for the Commissioners of the Eastern Precincts of Baltimore: which was to take place on the first monday in march, and after some further Conversation, it was. Resolved that the Commissioners wait on Mr. Robert Welsh, foreman of the Levey Court and to Request him to Call the Court togeather for the perpose of appointing judges of said Election; so as the Commissioners of said Precincts: might Go on and settle up their Business: and Comply with their Contracts that was already made; and when the Commissioners Waited on Mr. Robert Welsh, and informed him what their Business was: and if the Election did not take place: that those persons whom they had Contracted with for to level and pave streets, and Repair pumps; had expended larges sums of money which Could not be Collected if Commissioners was not appointed; and it would be avery Grate injury and loss to those persons who had Expended their money: to wait as Long as in all probability it would be before the money Could be Collected if the Commissioners was appointed—— and Mr. Robert Welsh was of opinion that the Commissioners of the Eastern Precincts ought to be appointed and he also said that the levey Court forgot to appoint the judges of said election —and he Mr. Robert Welsh esued noticies for the meeting of the Levey Court for for to make the appointment of Judges for the Election of Commissioners for the Eastern Precincts of Baltimore and Mr. Welsh had no way for to send the notices to the Country members of the Court— and it was Resolved that the Clerk to the Commissioners Carry the notices to the County members of the Court—

adjorned by order

EASTERN PRECINCTS COMMISSIONERS BALTIMORE 4th March 1817


Commissioners met

George Millemon John Smith William Wallis

and proceded to the Court house to meet the Levey Court that was to meet to appoint judges of the Election for the Commissioners of the Eastern Precincts: as the law for the Commissioners Sayes that the Commissioners shall be Elected on the first monday in mach or within ten days thereafter: and the levey Court neglected to make the appointment: at their former meeting the foreman had ordered the Court to meet for that purpose; they did meet and Refused to make the appointment—and the Commissioners Returned

adjorned by order


NICHOLAS BURKE Clk



Western Precinct Commissioners' Records

1810—1817

(Chronologically Arranged)



An ACT to appoint Commissioners, to Grade and Level the several Streets, Squares, Lanes & Alleys in the Precincts of Baltimore.—1809— Ch. 131.

1. Whereas It is represented to this General Assembly by the Petition of sundry owners of property in the Precincts of the City of Baltimore West of Jones' Falls, that the public good and the convenience of the Inhabitants would, be greatly benefitted by the appointment of Commissioners, to grade and Level the several streets, squares, Lanes and alleys, and to Establish the Corners and fix the boundaries thereof, and the same to condemn as public highways in the said Precincts, and the prayer of the petitioners appearing reasonable Therefore

Preamble

II. BE IT ENACTED by the General Assembly of Maryland, That Peter Little, William Krebs and John Davis be and are hereby appointed Commissioners for the Precincts of the City of Baltimore west of Jones' falls and that they or a Majority of them be and are hereby authorised and empowered to Grade and Level any Street or Streets, Square or Squares, lane or lanes, alley or alleys, that are at this time laid out or hereafter may be laid out, and the same to Condemn as public highways and to establish the Courses and fix the boundaris of such streets. Squares, lanes or alleys in the said precincts when applied to for that purpose, agreeably to the Provisions of this Act.

appointment of Commissioners

Level & Grade Fix boundaries and condemn as highways

III. AND BE IT ENACTED. That whenever two thirds of the owners of property on any street, square, lane or alley shall apply in writing to the said Commissioners to grade or level, or establish the Corners or fix the boundaries thereof, or the same to condemn as public highways, it shall and may be lawful for said Commissioners, or a ma-

Two thirds of Owners of Property Shall apply Majority of Commissioners give 10 days in one newspaper jority of them, after giving Ten days notice in one or more of the public newspapers printed in the City of Baltimore. Stating in such notice the object of such application to them made, and the time fixed on by them for executing the same, then to proceed to grade or level, or to establish the corners or fix the boundaries, or the same to condemn as public highways as in their Judgment, or a majority of them, may seem right and proper.

Appoint a Clerk To keep a fair record

Records be open for inspection

Give Extracts

Cierks Emoluments

> Persons Injured

How to get redress—

appoint Refferees IV. And be in enacted That the said Commissioners, or a majority of them, shall, as soon as may be, after their appointment, appoint a Clerk, whose duty it shall be to keep a fair record of all their proceedings in a good and substantial bound book, by them provided for that purpose, which records shall be open to the inspection of all those interested, and it shall be his duty to furnish, on application from any person or persons interested, extracts of their proceedings, for which he shall be entitled to receive ten cents for every hundred words he may write.

V. And be it enacted. That if any person or persons shall think himself, herself or themselves injured, or likely to be injured in any of their improvements by any Grade established by the said Commissioners, it shall and may be lawful for them, at any time within Ten days thereafter. to hand in writing their objections to the Commissioners, who shall forthwith appoint two persons, owners of real or Leasehold property, and not interested, to meet and confer with two other persons, with like qualifications, to be appointed within Ten days by the person or persons complaining, to adjudge the damages if any and assess the same on the property benefited by such grade, taking into consideration the public good, the advantage and disadvantages from any such Grade to the parties therein concerned; and in case the aforesaid persons cannot agree they are authorised to make choice of a fifth person, with like qualifications, whose decision, or a majority of them, shall be made within ten days after their appointment, which shall be final and conclusive: but before they act, they shall take the following Oath or affirmation "I, A, B, do solemnly and sincearly swear (or affirm as the case may be) that I will faithfully and honestly try and determine what damages C. D. (or as the case may be) has or will sustain from the grade affixed by the Commissioners on the street, lane or alley (as the case may be) and if any, that I will impartially without favor or affection, equitably assess the same on the property on said street, lane or alley benefited, to the best of my Skill and Judgment and conformably to this act, So help me God," a copy of which proceedings shall be filed and recorded by the Clerk to the commissioners whose duty it shall be, to attend and administer the oath, but before the said street, lane, square or alley shall be either dug down or filled up, the Clerk of the commissioners shall proceed to collect the damages adjudged and assessed, and which is hereby made lawful to recover before a single magistrate, or if above fifty dollars, before the Baltimore County court, after application is thereto made and in either case this act shall be given and received in Evidence and the decision had therein shall be final and conclusive.

VI. And be it exacted That on application being made to the Commissioners in manner specified in the second section of this act, for the purpose of levelling any street, square, Lane or Alley, conformably to the grade which hath been established by them; it shall and may be lawful for them, or their Clerk, under their direction to Superintend the digging down or filling up said street, square, lane or alley, as applied for. Conformable to the Grade, which hath been Established by them, and all reasonable expences incared by them to levy and assess on the property benefited and the same to collect in manner and form provided by the fourth section of this act; provided the owners of any lot on said street, lane or alley shall not reduce the ground to the grade Oath of Referees

Proceedings to be recorded by the Clerk who shall administer the oath

Clerk shall Collect damages.

Procedure

Digging down or filling up Streets, &c. fixed, or within such time as the said Commissioners shall deem reasonable.

per diem of Commisioners

> Ditto of Clerk & Surveyor

Cost of Grading &c

how to collect the same

Clerks percentage on Collection

Penalty

Clerk Give Bond

Clerk's Oath VII. And Be it enacted That the Commissioners shall be allowed two dollars per day for every day they may attend to the discharge of the duties vested in them by this act, which, together with two dollars per day to their Clerk, and all necessary expences of a Surveyor and advertising the notices, shall be equally apportioned among the persons holding property on said Street, Square, Laue or alley and collected in manner prescribed by the fourth* section of this act.

VIII. AND BE IT ENACTED That the Clerk to the Commissioners shall be allowed six per cent. out of all monies collected by him under this act, and shall pay over the balance to the person or persons entitled to receive the same, in consequence of any damage they may have sustained, or for other causes, as soon as collected, under the penalty and forfeitures of twice the amount then collected by him, recoverable before a single magistrate, or if, above fifty dollars before the Baltimore County Court, by the Commissioners of the Western precincts market house, and by them to be appropriated to the damages for which it was first collected and the balance to the use of said Market house.

IX. And be it enacted That the Clerk to the Commissioners shall give bond conditioned payable to the Commissioners of the Western precinets market house, in any sum to be approved of by them, with sufficient security for the faithful discharge of all the duties assigned him by this Act, and take the following oath or affirmation, as the case may be, "I A B. Do solemnly swear (or affirm) that I will act as Clerk to the Commissioners, make out and keep a fair record of their proceedings, had and done under and by virtue of this act, and in every other respect faithfully and

^{*}See 5th Section.

honestly discharge the several duties of my appointment, to the best of my skill and Judgment so help me God," also the records, books and papers of his office, or in case of death or removal from office shall be faithfully delivered over to said Commissioners.

X. And be it enacted That the said Commissioners shall before they enter upon the duties of their appointment, take the following oath or affirmation, "I A B, do solemnly swear (or affirm) That I will honestly and impartially, without favor or affection, discharge the duties of Commissioner for Grading and Levelling the Several Streets, squares, Lanes or Alleys, and for Establishing the courses and fixing the boundaries thereof in the precincts of Baltimore West of Jones' Falls, according to Law and to the best of my skill and Judgment so help me God.

Commissioner's

XI. AND BE IT ENACTED That the said Peter Little, William Krebs and John Davis shall hold and exercise the office of Commissioners for grading and Levelling the several streets, squares, lanes or alleys and for fixing the courses and for establishing the boundaries thereof, in the Precincts of Baltimore West of Jones' Falls, until the next Election of commissioners for the Western precincts market house, who, or a majority of them. shall on the second monday in February, in the year Eighteen hundred and Eleven, or within Ten days thereafter, and on the second monday in the same month, or within ten days thereafter, in each and every year, appoint five persons, residents of the Precincts, West of Jones' Falls and holding real or Leasehold property in said Precincts, as commissioners under this act, to whom, and their successors, all the powers vested by this act, shall devolve, they taking the oath as is prescribed by this act for the persons first named as Commissioners.

XII. AND BE IT ENACTED That in case of a vacacy, at any time, of the said Commissioners.

cither by death resignation, removal or other disqualification, under this act, the Commissioners of the Western precincts market shall, as soon as may be, fill such Vacancy.

XIII. AND BE IT ENACTED That the powers of the present Commissioners or their successors shall not extend to altering the grade of any street, lane or alley, that may be at this time paved or graded by the consent of the owners of the property, on such street, lane or alley, or a majority of them, but upon the unanimous consent of the owners for the time being, anything in this act to the contrary notwithstanding.

By the house of Delegates
January 6th 1810
Read and assented to
By order
John Brewer Clk.

By the Senate

January 6th 1810

Read and assented to

By order

Thos. Rogers Clk.

EDWD (L.S.) LLOYD

Baltimore County, January 24th 1810

Whereas the General Assembly of Maryland by their act passed on the Sixth Instant, Did appoint Peter Little, William Krebs and John Davis as Commissioners for the Precincts of Baltimore West of Jones' Falls; to Grade and Level any Street or Streets, Square or Squares, Lane or Lanes, Alley or Alleys, and the same to Condemn as public highways, and to Establish the Courses and fix the boundaries of such Streets, Squares, Lanes, or Alleys in the said Precincts; The said Peter Little, William Krebs and John Davis personally appeared before me, one of the Justices of the peace in and Baltimore County on the day above written and did severally take the Oath as is directed by the Act aforesaid to wit:

I Peter Little— William Krebs— John Davis— do Solemnly Swear that I will honestly and impartially without favor or affection discharge the duties of Commissioner for Grading and Levelling Streets, Squares, Lanes or Alleys and for Establishing the Courses and fixing the boundaries thereof, in the Precincts of Baltimore West of Jones' falls according to law, and to the Best of my skill and Judgment, So help me God.

signed Peter Little.

Sworn to before

OWEN DORSEY.

Baltimore, March 16th 1810

Commissioners met

Present

Peter Little & William Krebs

Appointed J Lewis Wampler as their Clerk.

Received the following application viz

To the Commissioners of the precincts West of Jones' Falls. We the subscribers composing two-thirds of the property holders on an Alley East 138½ feet from & parallel with Charles street, and leading from Pleasant Street Southward—pray that

you will Establish and Grade the same.—Baltimore 27th Jany 1810.

Signed

K. Owen Richard Norris Jas. Barroll Bayer Ricaud Nathl F Williams John Donaldson James Cheston

Ordered that notice be given in the Baltimore Evening Post that the Commissioners will meet on said alley on Tuesday the 27th instant at 10 oclock A M for the purpose of Establishing and Grading the aforesaid alley

BALTIMORE COUNTY to wit:

On the 16th day of March 1810 personally appeared J Lewis Wampler before me the Subscriber one of the Justices of the peace in and for the County aforesaid and took the following oath viz:

I J Lewis Wampler Do solemnly swear, that I will act as Clerk to the Commissioners, make out and keep a fair record of their proceedings, had and done under and by Virtue of this act, and in every other respect faithfully & honestly discharge the several duties of my appointment to the best of my skill and Judgment so help me God.

Which Oath is required to be taken by the Clerk to the Commissioners, (appointed at last November Session of the Assembly of Maryland), for Grading, Levelling & Establishing the several Streets, Squares, Lanes and alley in the Precincts of Baltimore West of Jones' falls.

J. LEWIS WAMPLER.

Sworn to before

OWEN DORSEY.

NOTICE

Whereas application hath been made to the Commissioners for Grading and Levelling the several streets, Squares, Lanes and Alleys in the Precincts of Baltimore West of Jones' falls, by Two thirds of the property holders on an Alley East 138½ feet from and parallel with Charles Street, Leading from Pleasant Street Southward for Establishing and Grading said Alley.

All persons interested in said application are hereby notified to attend on the premises at 10 o'clock Λ M on the 27th Instant.

March 16, 1810

J LEWIS WAMPLER Clerk

B. Evening Post4 times Every other day

Know all men by these presents That we J Lewis Wampler and Conrad Reinicker of Baltimore County are held and firmly bound unto Lewis Pascault, George Warner, Emanuel Kent, Luke Tiernan, Adam Welsh, Ebenezer Finley and Daniel Lammot Commissioners of the Market house in the Western precincts of Baltimore in the sum of One thousand dollars money of the United States America to be paid to the said Commissioners of the Market house in the Western Precincts of Baltimore their certain Attorney successors or assigns; to which payment well and truly to be made and done, we bind ourselves and each of us, our and each of our heirs, Excentors and Administrators jointly and severally, firmly by these presents. Sealed with our seals and dated this twenty fourth day of March in the Year one thousand eight hundred and Ten

The Condition of the above obligation is such, That, if the above bound J Lewis Wampler shall well honestly and faithfully discharge the office of Clerk to the Commissioners, appointed to Level and Grade, fix and Establish the courses and boundaries of the several squares, streets, Lanes or alleys in the Precincts of Baltimore West of Jones' falls agreeably to an act of Assembly passed on January 6th last, then the foregoing obligation shall be void and of none effect, if otherwise to be and remain in full force and virtue

J Lewis Wampler (L.S.)

CONRAD REINICKER (L. S.)

Signed sealed and delivered in presence of John F Harris

NOTICE

The commisioners appointed by an act of Assembly passed at the last November Session, for Grading & Levelling the several Streets, Squares, Lanes and Alleys and for Establishing the boundaries thereof in the Precincts of Baltimore West of Jones' falls, call upon all such persons as having by mutual consent graded any of the aforesaid Streets, Squares, Lanes or Alleys or the same declared as highways, prior to the passage of the Law aforesaid, to hand in said agreements to the Clerk of the Commissioners for record, as soon as may be; the Commissioners urge the immediate attention to this call, being applied to, to grade an alley 1381/2 feet East of Charles Street, running South from Pleasant Street—— for want of the necessarv information as above called for, the commissioners have postponed their meeting until monday the 2d day of April at 10 o'clock, A. M. when and where, persons interested are disired to attend with their papers or lodge them with the Clerk before that day

J LEWIS WAMPLER Clk

March 27 1810 American & B. Evening Post 4 times daily

April 2d 1810

Alley 13812 feet East from and With Charles Street, running South from Pleasant Street

Commissioners met

Present

Peter Little & William Krebs—

Proceeded to Grade and Establish said Alley viz

Began at the N. W. corner of a brick house the property of Littleton Holland, standing at the S. E. intersection of Charles and Pleasant Streets, and ran East with the S. side of Pleasant street, at a Descend of 5° 45′ 136¹ 2 feet to said Alley; (being informed by the petitioners and other inhabitants, that

two feet on the East side of Charles street were taken off by mutual consent for the purpose of widening said street,) then South parallel with Charles Street and the West side of said alley at a Descend of 1° 45′ (which is equal to the Descent of Charles Street), about 180 feet to the line of the City— The alley aforesaid is twenty feet wide, and is hereby declared apublic highway—

J LEWIS WAMPLER Clk

(For plat, See Original Record.)

Howard Street, from Franklin Street to the Poor house ground—

We the subscribers owners of property on North Howard street, to the north of the City of Baltimore do hereby agree to grade said street in the following manner to wit:

Beginning at the corner of the poor-house ground as the said Street is now graded and Levelled, thence Southerly with a descend of four inches in a perch, so as to intersect Center Street twenty two inches below the top of a peg now put into the ground, thence continuing the same grade to the north* gutter of Center Street, thence with a rise of an inch and a half in every ten feet until it meets the grade of a rise of four inches in every ten feet from Franklin Street, and in case it shall be thought advisable to lower the road at the corner of the poorhouse fence, we shall have no objections to its being done, and in such case the grade is to be fix'd from the said twenty two inches below the said peg, to conform thereto.

Witness our hands this Sixteenth day of February 1808

JOHN E HOWARD ISAAC PHILLIPS GEO. W. MOORE

GEORGE GRUNDY,

Supervisor of the road

Witness

Geo: Baxley

*ought to be South
J. L. W---

To be entered on the records April 2, 1810

GEORGE GRUNDY

The same day recorded and examined

per J Lewis Wampler, Clk.

April 18 1810

Received the following application to wit:

"The subscribers composing two thirds of the holders of property on Eutaw Street, between Franklin and Saratoga Streets, request the Commissioners appointed for that purpose to Grade the said part of Eutaw Street

For the Methodist Church Signed Owen Dorsey

John Fennell

Alexr. McCartee Johannas Ilgenfritz (

his Martin (X) Griffith John E Howard Georg Faas

E. Finley
Ths. Owen

mark

NOTICE

Is hereby given, That, the Commissioners for the Precincts of Baltimore West of Jones' Falls, will meet on Monday the 30th Instant at 10 oclock A M to Establish and Grade Eutaw Street between Franklin and Saratoga streets——— Those who are interested are requested to attend

J LEWIS WAMPLER Clk

April 18— 1810 E. P. 4 times

April 30th 1810

Eutaw Street between Saratoga & Franklin Streets

The Commissioners met present

Peter Little and William Krebs

From the North side of Saratoga Street, thence North with the East side of Eutaw Street at an Ascend of 35' 45" 3741/2 feet to the north side of Mulberry street still at the same ascend of 35′ 45″ 30 feet thence at one grade of an ascend of 1° 37′ 30″ 255 Feet to Franklin Street

The Curb Stones on the West side of the Street are to be sat one foot higher than those on the East Side and the same is hereby declared a public highway.

J LEWIS WAMPLER CIK

Saratoga Street is 66 feet wide Eutaw street is 82½ feet wide Mulberry street is 50 feet wide

Cost on Grading the above part of Eutaw Street.

Recording application & notice\$.20
Printing Adverticements	2.—
Commissioners fees	4.—
Clerks fees	2.—
Surveyors Charges	2.—
Clerks percentage on Collecting	.60
.\$	10.80

May 5" 1810

Received the following application to wit:

We the Subscribers composing two thirds of the holders of Property on Pleasant Street—— between Charles and Calvert Streets, do hereby request the Commissioners appointed for Grading and Establishing Streets &c in the Precincts of Baltimore west of Jones' falls, to Grade and Level Pleasant street from Charles to Calvert Street. May 3, 1810—— Signed—

George Brandingham Thomas Baltzall Littleton Holland Christian Adreon John Jephson Barroll & Ricand Amos A Williams John Donaldson

Henry Green Chs. Sterett Ridgely John Sinclair John Pleasants for Judith C Riddell John Gillingham

NOTICE

Is hereby given, that the Commissioners for the Precincts of Baltimore West of Jones' falls, will meet on Tuesday the 15th Inst. at 9 O'clock A M to Grade and Level Pleasant Street from Charles to Calvert Streets.

Those interested are requested to attend

J LEWIS WAMPLER Clk

May 4. 1810 B. E. Post 4 times

May 15th 1810

Pleasant Street from Charles to Calvert Streets 49½ feet wide Commissioners met present

> Peter Little William Krebs

Began to grade said Street from the South East intersection of Charles Street and Pleasant Street and run East at a descend of 5° 45′ 136½ to the west side of a 20 feet alley, still at same 5° 45′ 20 feet across said alley still at same descend of 5° 45′ 138½ feet to Saint Pauls lane still at same descend 5° 45′ 43½ feet across said lane still at same descend 5° 45′ 130 feet to Courtland street which is 45 feet wide then with a Descent of 265 feet to Calvert Street, total, 733½ feet; Which Street is hereby declared apublic highway

J LEWIS WAMPLER Clk

May 15th 1810

Received the following applications

To the Commissioners for Grading and Levelling Street &c in the precincts of Baltimore west of Jones' falls. We the sub-

scribers two thirds of the persons holding property on Pearl Street require that you grade and Establish said street from its intersection with the Reisters town Turnpike road to market street extended.

May 2, 1810

Signed

Edwd J Coale for Ann Coale Philip Piper Henry Reiman Basil H Warfield Joseph Hook A Welsh Henry Grove Andrew Dalcke Peter Hedges Joseph A. Waller Nicholas Owings John Rilson Daniel Lammot Daniel McJilton Philip Horn Philip Entler Matthew Steem Henry Thompson O Dorsey Chs. Wirgman Wm L Bowley

Beale Spurrier George Nailor Joseph Brown Peter Little Hannah Hughes David Forney Jacob Hay Jno. E. Rigdon William Jones David Bixler Geo: Rohrbach Jonas Yoner George Myers Jacob Myers Henry Myers Geo. A Dunkel James Pawley Saml. G Jones Wni Lorman Joseph Little Joseph Krems

May 15 1810

Received the following application to wit:

To the Commissioners for Grading and Levelling the Streets &c in the Precincts of Baltimore West of Jones' falls

We the Subscribers composing two thirds of the persons holding property, require that you Grade and Establish Fayette street from Paca street Westward—

May 15, 1810

Signed

Henry Green Henry Reiman Jacob Smith Jr. John Stewart Joshua Lucas Philip Piper Rich A Shipley David Forney John Zimmerman

Notice

An application being made conformably to Law by the persons holding property on Pleasant street between Charles and Calvert streets, to the Commissioners for grading and Levelling the several Streets, Squares, Lanes and Alleys; for fixing the Courses, establishing the boundaries thereof and the same to condemn as public highways, in the Precincts of Baltimore West of Jones' falls— the said Street being now graded, and agreeably to said application it is ordered that the several persons holding property on said part of Pleasant street, on or before the 16th day of July next, dig down and remove the earth from before their respective Lots (between Charles and Calvert streets) to the Level of the Grade Established on the 15th Instant, and recorded in the Office of the Commissioners.

By order

J LEWIS WAMPLER CIK

May 16,— 1810 A. & E. P. th 8t

Notice

Is hereby given that the Commissioners for the Precincts of Baltimore west of Jones' falls will meet on Saturday the 26th Instant at 10 o'Clock A M, to Grade and Establish Pearl Street Those interested are requested to attend

J LEWIS WAMPLER CIK

May 16 1810 A& E P d4

Notice

Is hereby given that the Commissioners for the Precincts of Baltimore west of Jones' Falls, will meet on monday the 28th Instant at 3 O'clock P. M to grade and Establish Fayette street from Paca Street westward.

Those interested are requested to attend

J LEWIS WAMPLER Clk

May 16 1810

A & E. P. d 4

May 18" 1810

Received the following application to wit

To the Commissioners for Levelling and Grading the Streets in the Precincts of the City of Baltimore West of Joneses falls, two thirds of the holders of property on the following Streets to wit Mulbery Saratoga, Lexington, Fayette, Pine and Spring Streets together with park Lane from Union Street westerly to Cove Street, Request the same Leveled and graded; Therefore your early attention to the same will much oblige your friends, &c.

May 16, 1810

Signed

Robert Sinclair & Co. H. Reiman & B. H. Warfield

Job Smith Henry Reiman

David Forney Chrs. Johnston Trustee of

Luke Tiernan D. Deady
Geo Repold A Welsh
L. Pascault Geo Peters
Christ. Raborg Sr. Henry Green
Daniel Reiman Henry Moore

May 26— 1810

Pearl Street from the Baltimore and Frederick town Turnpike road to the Baltimore and Reisters town Turnpike road Sixty feet wide

Commissioners met agreeably to notice, present Peter Little, Mr. William Krebs was indisposed could not attend.

June 14-- 1810

Commissioners met present

Peter Little & William Krebs Proceeded to Grade and Establish Pearl Street planted a stone on the west side of said street and on the north side of the Baltimore and Frederick town Turnpike road marked B. F. & W S—P S and one on the East side of said Street and on the North side of said Turnpike road marked B. F. & E S—P S standing sixty feet apart in the clear—— and ran north with the western gutter of Pearl Street at an

Ascend	of forty eight (48') minutes	20	ps to Fayette street	
Ditto	do	do	4	" across said street	
Ditto	do	do	20	" to Lexington street	
Ditto	do	do	4	" across said street,	
then					
Ditto	Thirty nine (39	') ditto	29	" to Saratoga Street	
Ditto	do	do	4	" across said street	
Ditto	do	do	16	" to Mulberry street	
Ditto	do	do	3	" & 6 inches across	
				said street	
Ditto	do	do	36	" &c $9\frac{1}{2}$ feet to the	
		-		——— Baltimore	
		1	136 ps & 10 feet		
		-			

and Reisters town Turnpike road, and planted a Stone on the west side of Pearl Street and on the South west side of said Turnpike road marked B R & W S—P S and one on the East side of said street and on the South west side of the said Turnppike road marked B R & E S—P S. The gutter on the East side is to Corespond with the grade of the Cross Streets, provided the descent of the cross Streets will not exceed one foot in crossing Pearl Street,— Pearl Street as hereby Graded and Established is declared a public Highway.

J LEWIS WAMPLER CIK

May 28-- 1810

Received the following application to wit

To the Commissioners for Grading and Levelling the Streets &c in the Precincts of Baltimore West of Jones' falls—

We the subscribers composing two thirds of the persons holding property on Union Lane running South from Saratoga Street to Fayette Street, opened by mutual consent between Daniel Lammot, Lewis Pascault and David Forney, require that you Grade & Establish the said Lane as a public highway.

May 5, 1810.

Signed

L. Pascault Wm. High David Forney David Bixler Arnold Dalck Danl. McJilton Nichos. Owings Philip Endler James Pawley Henry Grave Joseph Little Peter Hedges Henry Myers Joseph Osborn John Stewart George Myers

NOTICE

Is hereby given, That the Commissioners for the Precincts of Baltimore west of Jones' falls, will meet on thursday the 14th Instant at 10 o clock A M. at the intersection of Pearl and Lexington Streets for the purpose of Levelling and Grading, Mulbery, Saratoga, Lexington, Fayette, Pine and Spring streets and park Lane.

Those interested are particular requested to attend.

J LEWIS WAMPLER Clk

June 4th 1810

A. & E. P. d 4t

Notice

Is hereby given that the Commissioners for the Precincts of Baltimore west of Jones' falls will meet on monday the 25th Instant at 3 Oclock P. M to Grade and Establish Union Lane

Those interested are requested to attend

J LEWIS WAMPLER Clk

June 15 1810

A. & E P---

D 4 times

June 16— 1810

Received the following application.

To the Commissioners appointed by Act of Assembly for grad-

ing the Several Streets, Squares Lanes & Alleys that are now laid out and that hereafter may be laid out, in the Precincts of Baltimore West of Jones' falls.

Gentlemen

We the subscribers composing two thirds of the property holders on what is now called the "George town or Washington road," Lying between Paca Street and Cove Street; Request that you as soon as may be, do grade said part of the Street or road as above Specified and the same to condemn as apublic highway, agreeably to the powers vested in you and by so doing you oblige

Signed

George Warner	John Albright
Saml. Ford	G Lendenberger
John Hignat	Wm. Edwards
Foster Maynard	Robt. Edwards
Wm. Krebs	J E Howard
Michl. Warner	Jno H Rogers

Notice Is hereby given

That the Commissioners for the precincts of Baltimore West of Jones' falls will meet on Tuesday the 26th Instant at 10 o'clock A M for the purpose of Grading the road leading from Baltimore to the City of Washington from Paca Street to the Junction of Cove Street or Newington road and Charles Street and to condemn the same as a public High way—

Those interesetd are requested to attend

J LEWIS WAMPLER Clk

June 26— 1810 A & F. P. 4 times D.

June 19 1810

Received the following application-

To the Commissioners of the Western precincts of the City of Baltimore—

Gentlemen

We the Subscribers holding property between Entaw Street and Strawberry alley, commonly known by the name of Cham-

berlains alley; request you to Grade the Same— without delay (two thirds communing therein——

Baltimore June 19 1810

Signed

Thomas Owen

Jos. Wright John Lynch

Zachariah Tensfield

L. Chevigne

Jonathan Whelan

Wm. Kraber & Son

NOTICE IS HEREBY GIVEN

That the Commissioners for the precincts of Baltimore West of Jones' falls will meet on monday the 2d of July next at 3 o'clock P. M for the purpose of Grading Chamberlains alley

Those interested are requested to attend

J LEWIS WAMPLER Clk

June 20, 1810

Λ. & E P. 4 times D.

June 22d 1810

Received the following communication.

To the Commissioners for grading and levelling &c the Several streets, Lanes and alleys in the precincts of Baltimore west of Jones' falls.

We the Subscribers holders of property on Pearl Street are induced to believe the grade as Established by you is likely. Materially to injour our dwellings if carried into effect. We avail ourselves of the provisions of the act of assembly in such cases, and request that disinterested persons may be appointed by you to meet such as we may appoint to assertain the damages we will sustain by the grading of the aforesaid Street—

June 22, 1810

Signed

Michael Kennerley Nicholas Mackenheimer

on same day;

Also three other protests were received against the Establishment of the above street.

The Commissioners on 25th June appointed George Warner and Emanuel Kent Esquires as referees on their behalf

J. L WAMPLER

Notice

The Commissioners for grading and Levelling the Streets &c. in the Precincts west of Jones' falls.

Have adjourned from this day till Friday the 6th of July next at 9 o'clock A M finally to fix on the grade of Union Lane the persons holding property on and adjacent to said lane are particularly desired to meet, as much difficulty exists in the proper course which the water (a running stream) ought of right to go, the least injurious to property and the public convenience

J LEWIS WAMPLER Clk

June 25. 1810

A & E. P. 4 times D

June 25, 1810

UNION LANE 24 feet wide

Commissioners met———present Peter Little and William Krebs.

On examination it was found that a large body of water in time of rain exclusive of the running stream that flows in said Lane, it was deem'd proper to adjourn 'till the 6th proximate.

J LEWIS WAMPLER Clk

COMMISSIONERS OFFICE

25. June 1810

The Commissioners in pursuance of Several protests preferred against the grade of Pearl street, having appointed George Warner & Emanuel Kent Esquires as referees on their behalf. You, the Complainants will therefore appoint your referees and convene them as soon as may be and inform me thereof

J LEWIS WAMPLER CIK

To

Michael Kemerly Nich. Mackenheimer William Shipley William Shipley & wife Henry Green Chr Johnston George Collins William Thorpe

Served by Razin Wight

July 2nd 1810

Chamberlains Alley. 20 feet wide

Commissioners met agreeably to notice-

Present Peter Little and William Krebs.

Proceeded to grade said Alley— Began on the East side of Entaw Street Six inches above the level of the Curb stone, then ran East with said alley at Descend of 1 27' 205 feet to the pavement of "Fifteen feet or Strawberry Alley." Which alley as Graded is hereby declared apublic highway

J LEWIS WAMPLER Clk

Cost on Grading Chamberlain's alley

Recording application & writing notice	\$.15
Printing notice or Adverticement	2.—
Commissioners fees	4.—
Clerks fees	2.—
Surveyor's Charges	1.—
Clerks persentage on Colection	55

\$9.70

July 2nd 1810

Pearl Street

The referees appointed in pursuance of several protests preferred against the grade of said Street met:

Present

Referees on behalf of the Commissioners—George Warner Emanuel Kent Referees on behalf of the Complainants—John Matthews, Horatio Berry, A McCoy, Moses Hands

Complainants on what account of-

Michael Kemerly & Nichs. Mackenheimer on grade being too low at Fayette Street; Chr. Johnston George Collins William Thorpe against the water being carried across Fayette street; William Shipley, grade being too low at Fayette Street; William Shipley & Uxor on Agraria at Reisters road.

The Referees being duly Sworn—

Adjourned 'till 3 o'clock P. M. Friday next

July 5th 1810

Received the following Application to wit:

To the Commissioners for grading and Levelling the several Streets, Squares, Lanes and alleys in the Precincts of Baltimore West of Jones' falls.

We the subscribers Composing two thirds of the persons holding property on "Mulberry Street" West of Union Street to the extent as now laid out; on "Saratoga Street" continued from the west side of Union Street to the East side of Cove Street; on Lexington Street from the West side of Union Street to the east side of Cove street; Fayette Street from the west side of Union Street to the East side of Cove Street; on Pine street from the south side of Mulberry Street to to the north side of Fayette Street; on String street from the west side of Union Lane to Cove Street and on Park Lane from the West side of Union Street to the east side of Cove Street; do request that you will as soon as is consistent with law, Grade the several streets and lane above specified and the same to condemn as public high ways.

May 16, 1810

L. Pascault—Saratoga, Lexington, Fayette, Pine & Spring Streets.

Peter Little—Mulberry Street.

Danl. Lammot—Lexington & Saratoga Streets.

Robt. Sinclair & Co.—Saratoga, Lexington, Fayette, Pine & Spring Streets and Park Lane.

Job Smith—Lexington and Saratoga Streets.

Henry Reiman—Fayette Street.

Daniel Rieman & Son—Park lane.

Chr. Johnston—Park lane, Spring & Lexington Streets.

Henry Green—Fayette street.

Richd A Shipley—Fayette Street and Park lane.

Luke Tiernan—Saratoga, Mulberry and Pine Streets.

George Peters-Mulberry Street and Park Lane.

Philip Endler—Lexington Street.

George Repold—Saratoga & Lexington streets

Joseph Little—Lexington Street

his Joseph (X) Reheis mark Henry Myers Daniel Smith her for Saratoga Street Rachel (X) Matthews mark her Rebecca (X) Brightman mark Joseph A Walter—Lexington Street Philip Piper -Fayette Street. John Stewart

WESTERN PRECINCTS STREET COMMISSIONERS' OFFICE

July 6. 1810

On application of a number of persons holding holding property on Pearl Street, the Commissioners will review the grade of the whole extent of said street on monday the 16th Instant at 4 o'clock P M., finally to determine the grade thereof—

Those interested are particularly requested to attend

J LEWIS WAMPLER Clk

A & E P.—do 4 times

July 6 1810

PEARL STREET

Referees met agreeably to adjournment

Present the whole

In as much as the Commissioners agreed this day to review the grade of said street, the Referees proceeded no further in the investigation thereof.

J LEWIS WAMPLER CIK

July 6th 1810

UNION LANE 24 feet wide

Commissioners met agrecably to adjournment present

Peter Little William Krebs John Davis

Proceeded to grade said Lane, Began at the south side of Saratoga street, (the Level of the grade marked on the South West corner of the Bridge which 4 feet 7 inches below the top thereof) and run South with the lowest part gutter thereof at a Descend of One degree (1 77 perchs to the north side of Fayette Street. (The continuation of said grade strikes 4 feet 8 inches below the lower part of the window cill of Henry Green's house standing on the South side of Fayette street.) The Said Union Lane as above graded is hereby declared a public highway.

J LEWIS WAMPLER Clk

	Cost	on Gr	ading	Union	Lane
--	------	-------	-------	-------	------

Writing advertisements	\$.30
Printing do	4.—
Commissioners fees	10.—
Clerks fees	4.—
Surveyors charges	2.—
Recording proceedings	30
	20.60
Colecting fees	1.23
	\$21.83

July 6th 1810

Georgetown road from the west side of Paca street to the junction of Cove and Charles Streets—— Width about 49½ feet

Commissioners met present

Peter Little William Krebs John Davis

Proceeded to the grading of said road

Beginning for the same at the north west corner of said road at the distance of south from the south of Pratt street at a descent of 42' from the bottom of the gutter in Pratt street and running thence with the north west side of W at a descent of 36' to a stone heretofore planted for the beginning of a conveyance from Charles Ridgely to George Lindenberger and with said Conveyance two courses S 54° W 30 ps at the same descent to a stone, S 52 W. 11 ps & 3 feet at the same descent to a stone then S W. to cove Street at same descent, which grade is to be the bottom of the gutter—— The limits of the road on the South East side of said road commences on the West side of Paca street and said road and running thence at a Descent of 36' (same as on the north west side and at a Level thereto) the five following Courses to wit: to a stone heretofore planted at the beginning of a conveyance from Charles Ridgely to William

Clower, then with said conveyance S 53°: W 8.9 ps to the beginning of a Deed from said Ridgely to George Warner, and with the first line of said Deed S 53° W 9.3 ps to beginning of a conveyance from said Ridgely to Michael Krebs, and running with the first line thereof S 53° W 8.3 ps, thence S

W to the intersection of said road

Charles Street being at the beginning of a Deed of Conveyance from Charles Ridgely aforesaid to David Rusk, which grade is to be the bottom of the gutter— The gutters are to be one fifth of the width of said road inwards from the lines or limits of the road as above described.

The grade and limits of the said road were Established and confirmed by the Commissioners on the 16th Instant.

J LEWIS WAMPLER Clk

WESTERN PRECINCTS STREETS COMMISSIONERS OFFICE

July 9, 1810

The Commissioners will meet on thursday the 19th Instant at 8 o'clock A M for the purpose of Grading the following Streets to wit: Mulberry Street West of Union street to the extent as now laid out; Saratoga Street Continued from the West side of Union street to the east side of Cove street; Lexington Street from the west side of Union street to the East side of Cove street; Fayette street from the west side of Union street to the East side of Cove street; Pine Street from the South side of Mulberry street to the north side of Fayette street; Spring Street from the West side of Union Lane to Cove street; and Park Lane from the west side of Union street to cove street.

Those interested are particularly requested to attend

J LEWIS WAMPLER CIK

A & E. P. d 4 times

July 16th 1810

Pearl Street From the Baltimore and Reisters town Turnpike road to the Baltimore & Frederick town Turnpike road—60 feet wide

Commissioners met agreeably to notice to review and finally to Establish the Grade of Pearl street, present

> Peter Little William Krebs John Davis

On the 26th day of May last the Commissioners Established the bounds of said street by planting stones as follows

1st on the West side of Pearl Street and on the South West side of the Baltimore and Reisters town Turnpike road marked B R & W S—P S.

2nd on the East side of said street and on the South west side of said Turnpike road marked B R & E S—P S.

3rd on the West side of said Street and on the north side of the Baltimore and Frederick town Turnpike road marked B F & W S—P S.

4th on the East side of said street and on the north side of said Turnpike road marked B F & E S—P S.

Now proceeded to regrade Pearl Street Began on the Baltimore and Reisters town Turnpike road and ran with the West gutter of said street South at a Descent of 48' 9301/2 feet to the north gutter of Saratoga Street; then Level 40 feet to the South gutter of Saratoga Street; then at an Ascent of 30' 160 feet; then at a descent of 30' 3441/2 feet to the north gutter of Lexington Street; ** then Levell 40 feet to the south gutter of Lexington Street; then at a Descent of 1° 356 feet to the north gutter of Fayette street; then Level 40 feet to the south gutter of Fayette street; then at an Ascent of 2 33' 13 feet; *** then feet to the north side of Park Lane; at a descent of 42' then Level feet to the South side of Park lane and then at a Descent of feet to the Baltimore and Frederick town Turnpike road so as to strick a level of the middle of said Turnpike road, and is hereby declared a public high way.

The aforegoing grade has been ratified and Confirmed by the Commissioners, this 18th day of July 1810

J LEWIS WAMPLER Clk

N B The Eastern Gutter of Pearl Street is to be higher than

the Western, at the height required by the descent of the cross streets, provided the same will not exceed one foot

*Which is 4 feet 7½ inches lower than the arch of the celler window in the house standing on the south west corners of said Streets

**Which is 6 feet lower than this mark (X) cut in the pump standing at said gutter

***Which is level with the Door cill of the house (abackbuilding) standing on the South West corner of said streets.

July 24-- 1810

Received the following

To the commissioners of the Western Precincts of Baltimore

The undersigned proprietors of ground situate on Pleasant Street beg leave to represent that in pursuance of the orders given for removing the earth in said Street to the Established Grade they have progressed in the same as far as they conveniently could, 'till the parties hereinafter named shall remove the ground on and in front of their several lots they therefore request that you will be pleased to take measures to compel George Peters and

Stewart to remove their earth forthwith or that you have the same done and your petitioners will hold themselves much obliged——

Baltimore July 21— 1810.

Signed

Jno P. Pleasants for Jos Barroll
J C Riddle John Sinelair
John Donaldson Th. Baltzell
John Jephson Littleton Holland

Christian Adreon

True Copy

J LEWIS WAMPLER Clk

on July 27— 1810

Commissioners Peter Little and William Krebs Esquires entered into the following order

Ordered that the Clerk be and he is hereby directed to contract with such person or persons for digging down and removing the earth on pleasant street to the grade as Established, that may now remain on said street contrary to an order passed on the 16th day of May last directing the owners of Property respectively to remove the earth to the Established grade before their Lots.

J LEWIS WAMPLER CIK

WESTERN PRECINCTS STREETS COMMISSIONERS OFFICE,

July 31 1810

Sir

You will recolect that application having been made for levelling pleasant street conformably to an order passed and published by the Commissioners to dig down and remove the dirt to the proper grade on or before the 16th Instant, this order has not been complied with on your part, in consiquence a formal complaint is now filed in this office, with a request to have the dirt removed according to Law. The Commissioners feel no wish to increase the expences, the demand of the Complainants must be complied with.

Unless you do not proceed immediately to the removal of the dirt before your Lot on Pleasant Street, I am directed to have it dug down to the grade Established, the expence of which will of course be levied on you

Yours with due respect

J LEWIS WAMPLER Clk

Circular to

George Peters & John Stewart

August 22d 1810

Received the following application to wit

Baltimore August 20 1840

To the Commissioners for grading the Streets in the precincts of Baltimore west of Jones' falls

We the undersigned composing two thirds of the property holders on Eutaw Street from Franklin street north to Ross street— do hereby request that you Grade and Levell said part of Eutaw street as soon as possible.

Signed

Elisha T Bayley Alexander Thompson John Brackin James Timmons Geo: W. Bayley Joseph Conrad John Lynch Archd. Hawkins John Kurtz George Sanders Fredk. Ditmar Thimothy Connor Larkin Young John Cloherty Elisha Cook Anthony Livers Margarett McAllister James Whelan Joshua G. Pindall T. R. Sadler Michol Russ Martin Griffin George Kurtz George White David Mohler

WESTERN PRECINCTS STREETS COMMISSIONER'S OFFICE

August 23. 1810

The Commissioners will meet on monday the 3d day of September next at 3 o'clock P. M for the purpose of grading Entaw street from Franklin to Ross Streets

Those interested are requested to attend

J LEWIS WAMPLER Clk

A & E. P. 4 times D

August 25th 1810

Received the following application to wit

Baltimore August 24 1810

To the Commissioners for Grading the Streets &c in the Precincts of Baltimore west of Jones' falls.

Gentlemen

We the Subscribers composing two thirds of the property holders on Calvert Street from Saint Paul Street northward to Pleasant Street, Do hereby request that you Grade Calvert Street for the distance above mentioned

Signed

Saml Williams for himself & Martha Williams Edw. Johnson Mayor of the City of Baltimore Philip Rogers for Hy. W Rogers John Sperry for Jacob

Sperry of Philada

James Mosher Wm McCreery Nathl Williams Benja Williams Susan Williams George Williams John Simpson

WESTERN PRECINCTS STREETS COMMISSIONERS OFFICE

August 25. 1810

The Commissioners will meet on Saturday the 8th September next at 10 o'clock Λ M for the purpose of Grading Calvert Street, from St Pauls street to Pleasant street

Those interested are particularly requested to attend.

John Davis
Wm Krebs

Commissioners

A & E. P. D 4 times

September 3" 1810

EUTAW STREET from Franklin Street to Ross Street 66 feet wide

Commissioners met

Present Peter Little & William Krebs

Graded Entaw Street as follows

Began on the North side of Franklin Street and ran North with Eutaw Street

Ascent 2° 36′ 288 feet to the center of New Lane

Ascent 1° 51′ 288 feet to Ross Street, which grade passes 15 inches lower than the top of the Door cill of Larkin Youngs house near opposite Ross Street

J LEWIS WAMPLER Clk

Cost

Printing	 . 2
Commissr	 . 4
Clerk	 2
Surveyor	 . 2
Writing 300	 .30
*('oltg	 10.30
	 \$10.92

September 3d 1810

Received the following application

We the subscribers owners of property fronting on Franklin and North Streets in the Pricincts of the City of Baltimore, request, that Franklin street may be graded and Established from Lerews alley eastward to Cathedral Street and North street graded and Established from Saratoga Street north to Franklin street, in order to regulate future improvements.

Baltimore July 11— 1810

To the Commissioners appointed by law for that purpose

Signed

John E. Howard
Charles L Boehm
Thomas Kenny
John Wilson
John Foss
Antoni Fleischall
John Zimmerman

Samuel Chamberlain
Jesse Tyson
John Wilson
James Inloes
Nicholas Hacke

WESTERN PRECINCTS STREETS COMMISSIONERS OFFICE

September 4, 1810

The Commissioners will meet on Friday the 14th Inst. at 10 o'clock A M for the purpose of grading Franklin Street be-

^{*}Collecting.

tween Cathedral Street and Lerew's alley— and North street between Saratoga and Franklin Streets.

Those interested are particularly requested to attend

J LEWIS WAMPLER Clk

A & E P. D 4 times

September 8th 1810

Calvert street from Saint Pauls Street to Pleasant Street Commissioners met

present

William Krebs John Davis

Graded said Street

Began at the north gutter of saint Pauls Street at a level with the bottom of the freestone of the house on the South West intersection of Calvert and Saint Pauls Streets, and ran North with the West gutter of Calvert street at an Ascent of 52′ 210.4 feet then at a Descent of 45′ 210.4 feet to the South gutter of Pleasant street— which point 19 inches below the Cellar window arch of the house on the South East corner of Pleasant and Calvert Streets.

J	LEWIS	WAMPLER	Clk

Cost	
Writing	.40
Printing	2 00
Commissioners	4.00
Clerk	2.00
Surveyor	2.00
Commission	.60
	\$11.00

September 14— 1810

Franklin Street from Catheral Street to Lerews Alley——Grade

The offset or basement of the Resurvoir at the S W intersection of Catheral and Franklin streets is 2 feet 9 inches higher

than the gutters of said Streets at their intersections— ran west with the South gutter

Descent 363 feet to the East gutter of North Street Descent 54' 40 feet to the West gutter of North street, which is one foot eight inches lower than the under part of the cellar window arches on North street of Thomas Kenneys house Ascent 2° 33' 13 feet Descent 175½ feet to Lerews Alley.

J LEWIS WAMPLER Clk

September 14th 1810

NORTH STREET Grade

The South West intersection of North and Franklin Streets is 1 foot 8 inches lower than the under part of the cellar window arches on North Street of Thomas Kenney's honse, then ran South with the West Gutter of North Street

Descent 1° 21'— 704 feet to the north gutter of Saratoga Street.

The East gutter of North Street is to be one foot higher than the West gutter—

J LEWIS WAMPLER Clk

September 24th 1810

Received the following protest to wit

To the Commissioners for grading the Streets &c in the Western Precincts

Gentlemen

Observing by the Grade you have Established of North Street between Franklin and Saratoga Streets does great injury to my house house standing on the South East corner of North and Mulberry Streets, on which account I do hereby appeal, that I may have such immuneration as ought to be allowed by the act of assembly in this case made and provided

I am respectfully

Gentlemen your Obt. Servt.

24th Sept. 1810

Chas. L. Boehme

Whereon the Commissioners have appointed Henry Stouffer

and Henry Peters Esquires as referees on their behalf, and ordered the Complainant to be notified thereof

J LEWIS WAMPLER Clk

October 7— 1810

NORTH STREET

The referrees appointed in pursuance of a Protest prefered by Charles L Boehme against the grade of North Street as established by the Commissioners on the 15th ultimate, met.

Present

Henry Stouffer Henry Peters in behalf of the Commissioners Robert Sinclair George W. Moore in behalf of the Complainant They being duly qualified

After investigating the premises, reported as follows to wit:

That they do Consider Charles L Boehme has and does Sustain an injury on his improvements by the Establishment of the Grade of North Street between Franklin and Saratoga Streets, but, that, under the present circumstances, they cannot concieve or determine what property has or does derive any benefit by said grade to authorise them to assess damages on.

Test

J LEWIS WAMPLER Clk

October 16— 1810

Mulberry street Grade from Greene to Pine streets

From The west Side of Greene street ran West with the North gutter

D--- 2 9' 264 feet to the East gutter of Pine Street

October 16— 1810

PINE STREET Grade

From the North gutter of Mulberry street ran South with the East gutter of Pine street Descent 2 45′ 357 feet to the South gutter of Saratoga street

Descent 45' 501 feet to the North gutter of Lexington Street, which is level with the under part of the arch of the Culvert built across said streets

Descent 45' feet to north gutter of Spring Street
Level feet to the south gutter of Spring street Ascent 1°
24' feet to the north Side of Fayette Street

October 16th 1810

SARATOGA STREET Grade between Union & Cove Streets

From the west Side of Greene street ran west with the South gutter

D——— 2° 52′ 205 feet to the East gutter of Pine Street Level 30 feet to the West gutter which is 8 inches below the top of a stone planted at the S. W intersection of Saratoga and Pine streets

J LEWIS WAMPLER Clk

October 16th 1810

Lexington Street between Greene and Cove Streets Grade---

From the west side of Greene or Union street ran West with the North gutter of Lexington street

Descent 182 feet to the East gutter of Pearl street, D— 1 36' 36 feet to the West gutter of Pearl St, D— 150 feet to Union Lane, Level 24 feet to the West side of of said Lane Ascent 21' 138 feet, Descent 21' 320 feet to the East gutter of Pine street, Level 30 feet to the west gutter which is at a level of the under part of the arch of the Culvert across said stret— Ascent 3 - 15′ 398 feet, then with a regular Descent to Cove Street 435 feet

J LEWIS WAMPLER Clk

October 16th 1810

FAYETTE STREET Grade

From the intersection of the West gutter of Greene and the North gutter of Fayette Streets, which intersection is $3\frac{1}{2}$ feet Lower than the top of the door cill of David Forney's house, then ran west

October 16— 1810

SPRING STREET Grade

Ran from Union Lane West said street

Descent 42' 150 feet to the center of a Ten feet alley (rmning from this street South at a Descent 42' to Fayette street) then Ascent 42' feet to the East gutter of Pine Street

October 16th 1810

PARK LANE Grade

From the West gutter of Greene street ran West with said lane

Descent 195 feet to the East gutter of Pearl street Descent 1 36′ 36 feet to the West gutter of Pearl Stret, D——3° 36′ 215 feet then Ascent 2° 45′ feet to Christopher Raborgs Land—— The last grade passes 2 feet 5 inches below the top of the door cill of Francis Peppers house.

J LEWIS WAMPLER Clk

February 20th 1811

Received the following communication to wit:

Chamberlains Tavern, February 18. 1811

The Commissioners of the Western Precincts market house met

Present

Daniel Lammot Emanuel Kent George Warner Adam Welsh Luke Tiernan

Amongst other proceedings was the following to wit:

Resolved that

Peter Little William Krebs John Davis Robert Sinclair &

John W Berry be appointed Commissioners for Grading and levelling the several streets squares Lanes Alleys &c in the precincts of Baltimore west of Jones' falls for the ensuing year

Daniel Lammot Secy

BALTIMORE COUNTY Ss.

March 5, 1811

personally appeared before me one of the Justices of the peace in and fore the county aforesaid John W Berry as a Commissioner for Grading, Levelling and Establishing the Boundaries of the several Streets, Squares Lanes and alleys in the Precincts of Baltimore West of Jones falls, who has been Sworn to the Law passed on 6th of January 1810 for the purpose of Levelling and Grading the Several Streets &c in the Precincts of Baltimore aforesaid

RICHD: KEY: WATTS

March 5 1811

Received the following application

To The Commissioners for Grading the Streets &c in the Precincts west of Jones' Falls

The modersigned two thirds of the property owners, commencing on the north side of Franklin and Pearl Streets (at the corner.) South to Mulberry Street, west with Mulberry Street to Cove Street, thence north with Cove street to a right line with Franklin street thence with Franklin Street to the place of beginning, request you as soon as may be, to grade all the Streets lanes and alleys within the above discribed Limitts, fix and Establish the Corners thereof and the same to Condemn as public high ways—

Signed

Wm Hollins Henderson P. Low James Bowley Frances Russell Bowly Will Shipley Jr Chas. Wirgman R H Moale Wm L Bowly Saml H Bowly Walter F. Athev Patrick Caughy R M. Bowly Philip Horn L Peirce Will Shipley Jr 'A Rider

WESTERN PRECINCTS STREETS COMMISSIONERS OFFICE

March 6th 1811

The Commissioners will meet on Saturday the 16th Inst. at 10 oclock A M for the purpose of Grading and Establishing Franklin Street from Pearl Street to Cove Street and Mulberry from Pine to Cove Streets and all other lanes or alleys between Franklin and Mulberry Streets

Those interested are requested to attend

J LEWIS WAMPLER Clk

d 4 t

BALTIMORE COUNTY 88

March 16 1811

Personally appeared before me the Subscriber a Justice of the peace in and for the county aforesaid Robert Sinclair as a Commissioner for Grading and Levelling the several Streets, squares, Lanes and allies in the Precincts of Baltimore West of Jones' falls, who duly affirmed to the Law passed on 6th of January 1810 for the purpose of Grading, Levelling the Several Streets &c in the Precincts of Baltimore aforesaid

RICHD: KEY: WATTS

April 8 1811

Received the following application

To the Commissioners for Grading the Streets &c in the Precincts of Baltimore west of Jones' Falls

The undersigned two thirds of the owners of property on Cove Street between the intersections of Catherine St. and the Baltimore and Frederick town Turnpike road with said Cove Street, request you Grade and Establish Said Cove Street between the points aforesaid——

Signed

Will Shipley Jr
Henry Schroeder
S Barthe
Jno Kennedy
George Repold
Saml T Smith

Thos. Hollingsworth
Thomas Winwood
Wm. Lorman
Jas. Fulton
Hezh. Clagett
L Peirce

Luke Tiernan

The aforegoing petition was endorsed as follows viz

We the undersigned 2 3rds property holders on Cove Street between Catherine Street and the Reisters town road, do pray this as a Supplement to the above request

Signed

Saml T Smith Robert Walsh Wm. Patterson B. I Vonkapff

Ths. Hollingsworth

The undersigned property holders on Cove Street from the intersection of Cove street and the Baltimore & Frederick town Turnpike road to the intersection of said Street to the George town road request the within application to be Extended as far as the latter place

Signed

Joseph Young Jno S Horn Wm B Barney John Penn

WESTERN PRECINCTS STREETS COMMISSIONERS OFFICE

April 8— 1811

The Commissioners will meet on thursday the 18th inst: at ten o'clock A M for the purpose of Grading and Establishing Cove Street or the Newington road

Those interested are requested to attend

J LEWIS WAMPLER Clk

daily 4 times

Baltimore April 10— 1811

To the Commissioners of the Western Precincts

We the Subscribers proprietors of the two thirds of the property at the intersection of the Reisters town Turnpike road and Union or Green Street, request that, as soon as may be you will Establish the junction thereof

Signed

Wm Lorman Wm Hollins

WESTERN PRECINCTS STREETS COMMISSIONERS OFFICE

April 16- 1811

The Commissioners will meet on the 27th Inst. at 3 oclock P M for the purpose of Establishing the intersection of the Baltimore and Reisters town Turnpike road and Green or Union Street

Those interested are requested to attend

J LEWIS WAMPLER Clk

Aril 18th 1811

Establishment of Cove Street

Commissioners met: present

William Krebs John W Berry Robert Sinclair

Proceeded to business

Adjourned until the 25th Inst: 10 o clock.

April 25th 1811

Establishment of Cove Street

Met agreeably to adjournment, Present

William Krebs Robert Sinclair John W Berry John Davis

Proceeded to business.

Adjourned to 2d of May next.

April 27- 1811

South West Corner of Baltimore and Reisters town Turnpike road & Union Streets.

Commissioners met present

John Davis William Krebs John W Berry

And established the south west intersection of the Baltimore and Reisters town Turnpike road and Union Street as follows: 4 inches East of the North East corner of Philip Horns two story Brick house which point is 42 feet north of Hannah Hughes' house and 31 feet 9 inches Southeasterly in a line of the said Turnpike road from the north side of Franklin Street

J LEWIS WAMPLER Clk

May 2d 1811

Establishment of Cove Street

. Commissioners met agreeably to adjournment, present

Peter Little William Krebs John W Berry

Proceeded to business

Adjourned to 14th Inst at 10 o clock

May 14- 1811

Establishment of Cove Street

Commissioners met agreeably to adjournment— present

William Krebs John Davis John W Berry

Proceeded to business

Adjourned to July 5, 1811 at 3 o clock,

We the Subscribers owners of Property on "Short Alley," wish to have said alley graded and Established from Saratoga Street to the new market house in the Western Precincts

Balto 15th May 1811

To the Precincts Commissioners

John Boyle Aquila Hughes
August Schwatke Thos. Kilbrath

Alexander McCarter F Pien

Daniel Rieman Henry Stouffer Frederick Krieg Job Merryman

Jacob D Preston

To the Commissioners for grading the several Streets Squares lanes and alleys in the Precincts of Baltimore West of Jones' falls and for fixing to courses and establishing the boundaries thereof &c

We the subscribers two thirds of the property holders on the line between the City and precincts from the West side of Charles Street Eastward to the Falls*—— do hereby request that you in Conjunction with the Commissioners of the City of Baltimore will Establish the boundaries and fix the Courses thereof as soon as convenient—— We in duly bound &c

May 16— 1811

Signed

John Sinclair Benjamin Ricaud K Owen James Barroll Jno. J. Pleasants for James Biscoe J. E. Riddell Wm H. Dorsey

WESTERN PRECINCTS COMMISSIONERS OFFICE

May 17- 1811

The Commissioners will meet on Thursday the 30th inst: for the purpose of Establishing the boundary lines between the

^{*}Ed.—Means City lines from Roman Catholic Chapel to City Springs.

Precincts and City from the north side of Charles Street, running East $37\frac{1}{2}$ prs N. E. by N. 21 ps—

Those interessed are requested to attend

J LEWIS WAMPLER Clk

May 30th 1811

Establishment of the City lines of rom the Roman Chaple to the City Spring

The Commissioners met in Conjunction with the City Commissioners

Present

William Krebs
John W Berry
Robert Sinclair

Henry Stouffer
Jacob Small
Wm. C. Gouldsmith
S. H. Gatchell

Precincts Commissioners
City Commissioners

Proceeded to business and worked 'till 3 o'clock, then adjourned to 7 oclock to morrow morning

May 31, 1811

Commissioners met

Present Same as Yesterday and Mr John Davis

Proceeded to business

Found by making Sundry admeasurements that the end of the second line of the addition to Baltimore town made in the year one thousand Seven hundred and fifty four called, "Halls addition," is and ought to be on the North North East line of a Tract of Land called "Todds range," from where a line drawn North forty eight degrees and fifteen minutes West from the North West corner of the addition to the Roman Chaple will intersect that line of the Tract of Land called "Todds Range,"—from which intersection the Commissioners of the Westren Precincts and of the City commenced running the third line of "Halls addition," afore said as follows to wit South forty eight degrees and fifteen minutes East to the west side of Charles Street, Crossing that side one hundred ten feet and six inches

South from the South East Corner of Charles L Boehme's two Story Brick house on Charles Street, then continuing the said South forty eight degrees and fifteen minutes East line into Charles Street until it intersects a line drawn South Eighty Six degrees and forty five minutes West from the front wall of Kenedy Owens two story brick house Standing on the East side of Charles Street, Commencing north twenty three inches from the South West corner of said house; at which last point of intersection the Commissioners have Established the end of the third line of Halls addition and from which point they commenced running the fourth line thereof as follows: North Eighty six degrees and forty five minutes East Six hundred and eleven feet (passing Ridgelys alley Thirty seven inches South from the South East corner of Kenedy Owen's Stable) to the north westward most line of that part of "Todds Range," formerly by John Frazer, and which spot the Commissioners have caused to be located as follows, North fifty five degrees and forty five minutes West ninety three feet and four inches from the dwelling house of the "City Spring," and which spot is also to be found by another opperation, in case any building hereafter may be made that will obstruct it namely by running from the North West corner of the said house, north in a range with the West wall thereof fifty seven feet, then South Eighty six degrees and forty five minutes West Seventy four feet will reach the spot as now Established; then running North thirty degrees and thirty minutes East Three hundred and Seventy nine feet and six inches (in Calvert Street) to the North West corner of the said John Frazer's ground, which spot is found to be one hundred and thirty two feet from the center of a stone marked, "The BEGINNING of HANSON'S IMPROVEMENT, 'and North nineteen and a half degrees West one hundred thirty five feet and nine inches from the north West corner of Hosea Johns Brick house and also South nine degrees West one hundred fifty three feet and nine inches from the South west corner of John Kenedy's house on Calvert Street; then running South fifty nine and a half degrees East Eight perches to that stone the beginning of Hauson's Improvements, Standing in Pleasant Street, which Stone is North fifty six degrees East Eighty nine and a half feet from the North West corner of Hosea Johns house aforesaid; then running South thirty and ahalf degrees West thirteen and three

quarter perches— ending in Calvert Street, Twenty Seven feet from the South West corner or Simpsons four story Brick house; and Seventy three feet nine inches from the north West corner of George Williamsons two story Brick house.

J LEWIS WAMPLER Clk

(Ed.—For plat, see Original Book.)

WESTERN PRECINCTS STREETS COMMISSIONERS OFFICE

June 2. 1811

The Commissioners will meet on the 13th Inst at 10 oclock A M for the purpose of Grading and Establishing an alley running from Saratoga Street to the new market

Those interested are requested to attend

J LEWIS WAMPLER Clk

Gent. We the Subscribers being two thirds of the property holders, are desirous of having the South West Corner of Cider alley and Eutaw Street, and also the North West corner of Lumbard and Eutaw Streets Established.

Baltimore June 7th 1811

Signed

Fra Forman Daniel Crommer James Reynolds John W Berry

Reynold Knox

June 8" 1811

Alley Running South from Saratoga street to Louisianna Street

Commissioners met present

Robert Sinclair

Adjourned to 13 Instant

June 13— 1811

Commissioners met

Present

Robert Sinclair John W Berry John Davis Graded said Alley. Beginning Seven Courses of Brick below the window cill of Frederick Pains house standing at South East intersection of said Alley and Saratoga Street, which is taken Level from the South gutter of said Street and running South with said alley at an Ascent of 1° 80 feet at 22 inches lower than the top of the door cill of Aquilla Hughes house, then at a Descent of 1° 21′ 259 feet to the Curb Stone of Louisianna Street.

J LEWIS WAMPLER Clk

WESTERN PRECINCTS COMMISSIONERS OFFICE

July 3 1811—

The Commissioners will meet on Saturday the 13th instant at 3 o'clock P. M for the purpose of Establishing the north West intersection of Eutaw and Lombard Streets and also the South West corner of Eutaw and Cider alley

Those interested are requested to attend

J LEWIS WAMPLER Clk

July 5- 1811

Establishment of Cove Street

Commissioners agreeably to adjournment

Present

William Krebs John W Berry

No quorum; adjourned to 5th September next

July 13th 1811

Establishment of the X. W. intersection of Lumbard & Eutaw Streets and the S. W. intersection of Eutaw Street & Cider Alley.

Commissioners met present

William Krebs John Davis

John W Berry

The N. W. intersection of Lumbard and Eutaw Streets is Established as follows, north 66 feet from the north East corner of a Brick house standing on the South west intersection of Eutaw and Lumbard Streets, and 100 feet 9 inches West from a Brick house standing 18 feet 3 inches East of Eutaw Street on the north side of Lumbard Street.

The S. W intersection of Eutaw Street and Cider alley is Established as follows. That the Brick house now standing at the said intersection (called Pogue's house) Stands Six inches within the Limits of Eutaw Street and three inches within the Limits of Cider Alley.

with respect to the Conveyances, that take their departure from the South west intersection of Eutaw Street and Cider alley are to take their departure from the Corner of said Pogue's house.

J Lewis Wampler Clk

Созт	
Writing 400 words	.40
Printing	2.00
Commissioners	6.00
Clerk	2.00
Surveyor	3,00
<u>\$</u>	13,40

Baltimore County 88

July 18- 1811

Personally appeared before me the subscriber one of the justices of the peace in and for the County aforesaid Moses Hands as a Commissioner for grading Levelling and Establishing the Boundaries of the Several Streets, Squares Lanes and alleys in the Precincts of Baltimore West of Jones' falls who has been Sworn agreeably to an Act of Assembly passed on 6th January 1810 for the Purpose of Levelling and Grading the several Streets &c in the Precincts of Baltimore aforesaid

RICHD, K: WATTS

July 22 1811

PACA STREET grade from Lexington to Franklin Sts.

Received the following to be recorded, from John W Berry

We the subscribers owners of property on Paca Street in the Western precincts of Baltimore, do hereby agree to the following Grade for the said Street, and we promise and agree to make our buildings and improvements on said street to correspond with the Grade hereby established.

Viz. That the bottom of the Gutter at Adam Welsh's cornor of Paca and Lexington Streets be fixed twelve inches below the top of the present Curb Stone, and that the rise of Paca Street thence northward shall be one inch and one quarter of an inch in every ten feet distance until it intersects the same Grade of one inch and quarter in every ten feet from Franklin Street Southward, so as to make the break or highest ground in said Street, at or near the corner of Paca & Saratoga streets.

Given under our hands this nineteenth day of April in the Year of our Lord Eighteen hundred and four—

Signed

J. E. Howard	Jacob Moore
A Welsh	Christian Zoll
William Edwards	Barnhard Zoell
Robert Edwards	John Vinn
Casper Weaver	Christian Keener
Daniel Richman	John W Berry
Frederick Pean	

True Copy

J LEWIS WAMPLER Clk

July 22d 1811

Establishment of Washington street Commissioners agreeably to appointment

Present

William Krebs John Davis John W Berry Moses Haud

William Krebs being Interested declined acting.

Commenced Establishing Washington Street

Began at the Easternmost intersection of Washington and Charles Street Three feet Southerly from an Iron bolt lately set by the City Commissioners and ran thence N. 5134° E. 412 feet to a stone; N. 5234° E. 182 feet to a stone; N. 54° E. 544 feet to a stone heretofore planted at the end of 40 ps on the 8th line of Luns Lot Still N 54° E 166 feet to Paca Street.

Then Began for the north West side of Washington Street at the North West intersection of Washington and Paca Streets and thence S. 54° W. 242 feet to a stone marked N—I being the Beginning stone of a Deed of Conveyance from Charles Ridgely to George Lindenberger bearing date August 5. 1780 then running with said Deed two courses S 54° W 495 feet to an Original Stone; S 52¾° W. 184½ feet to an Original Stone then S 51¾° W. 395 feet to Cove Street

Cove Street at the narrowest place is forty nine and ahalf feet wide, but was laid out for 66 feet wide so recorded by the Commissioners.

J LEWIS WAMPLER Clk

Cost \$14.30.

September 5th 1811

An Alley running East & West between Mulberry & Franklin Streets from North street to Lerew's Alley

Commissioners met agreeably to appointment

Present

John Davis John W Berry Moses Hand

Proceeded to Grade the said Alley

Commenced at the West Guter of North Street and ran West in the center of the said alley at an Ascent 2° 45′ 13 feet then with a Descent 2° 15′ 175½ feet to Lerew's Alley

J LEWIS WAMPLER Clk

September 5th 1811

Establishment of Cove Street

Commissioners met agreeably to adjournment

Present

John Davis John W Berry Moses Hand

Proceeded to Business

Adjourned 'till 10 o'clock to morrow

September 6th 1811

Establishment of Cove Street

Commissioners met agreeably to adjournment

Present

Robert Sinclair John W Berry Moses Hand

Proceeded to business

Adjourned 'till 9th Inst: 10 o'elock

September 9th 1811

Establishment of Cove Street

Commissioners met agreeably to adjournment

Present

William Krebs Robert Sinclair John W Berry Moses Hand

Proceeded to business

Adjourned until September 14th at 2 o clock.

September 14— 1811

Establishment of Cove Street

Commissioners met agreeably to adjournment

Prest:

William Krebs Robert Sinclair John W Berry Moses Hand

Proceeded to business

Adjourned 'till 9th October next at 10 o'clock

October 9th 1811

Establishment of Cove Street

Commissioners met agreeably to adjournment

Present

William Krebs John W Berry Moses Hand

Proceeded to business

Adjourned to early candle light in the evening of the 18th Instant at their office

October 18th 1811

Establishment of Cove Street

Commissioners met agreeably to adjournment

Present

William Krebs John Davis Robert Sinclair John W Berry Moses Hand

When the Commissioners finally agreed and Established the Grade of "Cove Street," as follows to wit:

Beginning for the Grade thereof at the Divisional line of Newington and Chatsworth (which being tracts of Land so called) which point is at an ascent of fifty seven minutes from the Baltimore and Reisters town Turnpike road and ran thence Southerly in the said Street at an

- I Ascent (17') minutes (19.6) nineteen and Six tenths perches to the Southermost side of the Windsor Mill road; then at a
- 2 Descent (1 15') one and a quarter degrees, Sixty one and a half perches (61.5 ps) to fair with the South front of William Pattersons house; then at an
- 3 Ascent (46') forty six minutes (60 ps) Sixty perches then at a
- 4 Descent (1°9') one degree and nine minutes (37 ps) Thirty seven perches; then at a

- 5 Descent (3) three degrees (44 ps) forty four perches; then at a
- 6 Descent (3–30') three and a half degrees (34 ps) Thirty four perches; then at a
- 7 Descent (2) two degrees (13 ps) thirteen perches; then at a
- 8 Descent (42') forty two minutes $(61\frac{1}{2})$ Sixty one and ahalf perches, to the north side of Saratoga Street; then at a
- 9 Descent (42') forty two minutes (99 ps) ninety nine perches to the center of the Baltimore and Frederick town Turnpike road, one foot above the present pavement thereof; then at a
- 10 Descent (42') forty two minutes () perches to the center of Lumbard Street; then at a
- 11 Descent (2 21') two degrees and twenty one minutes,(ps) to center of Pratt Street; then at a
- 12 Descent (57') fifty seven minutes (ps)
 perches to the north side of Washington Street alias "George town road.

The Commissioners then Ratified the Establishment of the Limits of Cove Street as done and marked by them during their proceedings as follows to Wit: Beginning at the divisional line of Newington and Chatsworth aforesaid; A two story Brick house belonging to William Phillips, standing on Newington on the South west side of Cove street, the front whereof was Established as the Southwestern line or side of said Street, then ran in the Center of Said Street, South twenty two and a half degrees East five hundred and fifty perches to the south side of Washington Street aforesaid; which point is to be found, by measuring from the intersection of the range of the Western Gable and Wall of John Hignatt's house and the South side of Washington street. Three hundred and twenty three feet will shew the Center of Cove Street.——

Cove Street is Sixty six feet wide.

The Commissioners caused Sundry Stones to be planted to shew the Limits of Cove Street, one Stone near the junction of Catherine Street on the East side of Cove Street N. 7234° W 146½ feet from the South West corner of Samuel R Smith's house and N. 8445° E 7445 feet from a stone standing on the

west side of Cove Street (it being a Land boundary) marked W. L. which Stone was also declared to be the Western line of Cove street, also at the North west and North East intersections of Saratoga and Cove Streets and at the North west and South west intersections of Cove Street and the Baltimore and Frederick town Turnpike road.

Test

J Lewis Wampler Clerk

N. B. John W. Berry was satisfied with and assented to the Grade of Cove Street,— to the Establishment of the Limits thereof he dissented therefrom.

In pursuance of the Remonstrances preferred against the Grade of Cove Street by William Thorpe, Simon Barthe and William Allcock the Commissioners have appointed on their part Solomon Etting and Peter Faubel Esquires as Commissioners of review, and ordered the following notice to be served on the Complainants to wit

WESTERN PRECINCTS STREETS COMMISSIONERS OFFICE

October 26th 1811

To William Thorpe, Simon Barthe and William Allcock Gentlemen

The Commissioners have appointed Solomon Etting and Peter Faubel Esquires as Commissioners of review agreeably to your remonstrances against the Grade of Cove Street.

J LEWIS WAMPLER Clk

Served on Wm. Thorpe

twice

WESTERN PRECINCTS STREETS COMMISSIONERS OFFICE

November 2d 1811

The Commissioners on the 26th ultimo have appointed Solomon Etting and Peter Faubel Esquires as commissioners of review on their part inconformity to the remonstrances prefered by William Thorpe, Simon Barthe and William Allcock against the Grade of Cove Street, The Complainants have this day ten-

dered to me the names of William Jones and John Matthews Esquires as Commissioners of review on their part.

Mr. William Thorpe you will with the advise of Mr. Solomon Etting appoint a day of meeting within ten days from the date hereof, and notify the other Commissioners of their appointment and the time and place of meeting.

J LEWIS WAMPLER Clk

November 11th 1811

The Commissioners of Review on the Complaint against the Grade of Cove Street prefered by William Thorpe, Simon Barthe and William Allcock, met agreeably to appointment

Present

Solomon Etting Peter Faubel William Jones John Matthews

Who were then duly Sworn agreeably to Law

And adjourned 'till 3 o'clock P. M. on Wednesday the 20th Instant for the purpose of investigating the premises

J LEWIS WAMPLER Clk

November 20— 1811

The Commissioners of review met agreeably to adjournment

Present

Solomon Etting Peter Faubel William Jones John Matthews

Proceeded to the premises, on investigating the same The Commissioners disagreed and appointed Beall Spurrier Esquire as a fifth person, and adjourned 'till 3 o'clock P. M. on the 26th Instant to meet at the Commissioners Office.

J LEWIS WAMPLER Clk

November 26th 1811

The Commissioners of review met agreeably to adjournment Present

> Solomon Etting Peter Faubel John Matthews William Jones

And delivered the following report of their Decision

Baltimore November 26, 1811.

The Subscribers met agreeably to adjournment: to confer on the complaint of Wm. Thorpe, Simon Barthe & Wm. Allcock, who agreeably to the Law in that case made & provided, think themselves injured, or likely to be injured in their improvements by the Grade Established on Cove Street; by the Commissioners— the subscribers having been Sworn faithfully & honestly to determine what damages Wm. Thorpe, S Barthe & Wm. Allcock has or will sustain from the Grade affixed by the Commissioners & if any, then impartially without favor or affection equitably to assess the same on the property on said Street benefited.

After taking the premises into Consideration, the subscribers are of opinion— That at present the Complainants have not sustained any injury; there being no improvements of any kind erected on the property belonging to the Complainants. But what injury the Complainants agreeably to the words of the Law "are likely to sustain," the Subscribers have it not in their power to assecrtain.— The Subscribers are nevertheless of opinion, that by the Grade as Established, the Complainants will hereafter be injured; yet the Subscribers cannot point out what property on Cove Street is benefited by the Grade Established; on which an assessment should be made.

(Signed)

Solomon Etting Peter Fowble John Matthews

Test

J. Lewis Wampler Clerk

December 30th 1811

The following Streets and alleys were duly Graded and Condemned as public high ways *vidilizet*

FRANKLIN STREET.

From the west gutter of Pearl Street ran west with the South gutter of Franklin Street. Ascent 2° 54′ 492 feet Descent 3° 12′ 408½ feet to the east gutter of Chatsworth Street (at the break of the above grades a curvature is allowed of 60 feet on each side to lower the grade at the break two feet) then Level 30 feet to the west gutter of said street. Ascent 1° 52′ 577½ feet then at a regular Descent.

J LEWIS WAMPLER Clk

December 30— 1811

CHATSWORTH STREET. Grade

From the North gutter of Saratoga Street ran north at an Ascent of 42' 981 feet to the south gutter of George Street.

J LEWIS WAMPLER Clk

December 30-- 1811

CHERRY ALLEY. Grade.

From the west gutter of Pearl street which is 3 feet lower than the door cill of Patrick Caugheys house; Ran West at an Ascent 2° 45′ 440 feet Descent 2° 57′ 212 feet to the East gutter of Pine street. Descent 2° 42′ 253 feet to the East gutter of Chatsworth street.

J LEWIS WAMPLER Clk

December 30- 1811

Mulberry Street from Pine to Cove Streets. Grade

From the east gutter of Pine of Pine Street ran West at a Descent 253 feet to the East gutter of Chatsworth street Level 30 feet to the West gutter of Chatsworth street Ascent 152′ 339 feet to the first line of Welshes Adventure Ascent feet to the East side of Cove street fifteen inches higher than the gutter of Cove street, so that the water of Cove street cannot turn into Mulberry Street.

J LEWIS WAMPLER Clk

BALTIMORE COUNTY to wit

March 30th 1812

Personally appeared before me the subscriber one of the Justices of the Peace in and for the County aforesaid William Krebs, Robert Sinclair and Moses Hand as Commissioners for grading and Levelling, and for Establishing the corners and fixing the courses and boundaries of the Several Streets Lanes and Alleys in the Precincts of Baltimore west of Jones' Falls, who were duly qualified for that office as required by Law

JOHN F. HARRIS.

March 30th 1812

MULBERRY STREET between Charles & Calvert Streets

Commissioners met present

William Krebs Robert Sinclair Moses Hand

Proceeded to Grade said Street

Began on the East side of Charles Street from the top of the foot pavement at the Corner of the house now standing at the South East intersection of Charles and Mulberry Streets for the bottom of the Gutter and ran East with Mulberry Street at a Descent of 5° 45′ 136½ feet to an alley 20 feet wide

 Ditto
 " " 20 " across said alley

 Ditto
 " " 138½ " to Saint Pauls Lane

 Ditto
 " 43½ " across said Lane

 Ditto
 " 130 " to Court Land street, then with one

 Ditto
 " 265 " to Calvert Street

 $733\frac{1}{2}$

[Courtland Street is wide 45 feet]

J LEWIS WAMPLER Clk

BALTIMORE COUNTY to wit:

April 18th 1812

personally appeared before me the Subscriber one of the justices of the peace in and for the County aforesaid John W

Berry a Commissioner for grading and Levelling and for Establishing the corners and fixing the courses and boundaries of the Several Streets, lanes and alleys in the Precincts of Baltimore west of Jones' falls, who was duly Sworn for that office as required by Law.

JOHN F. HARRIS.

April 27— 1812

Greene Street between Lexington & Baltimore Streets

Commissioners met present

John Davis William Krebs John W Berry Moses Hand

Graded Greene Street

 2°

Ran from the South side of Lexington Street, South at a Descent of 1°9′ feet to Fayette Street (which grade will pass Stephen Groves house 2 feet 10 inches below the top of the marble door cill of said house) then Level

feet across Fayette Stret then Descent feet to Baltimore Street.

J LEWIS WAMPLER Clk

April 28— 1812

Paca Street between Baltimore & Pratt Streets

Commissioners met present

William Krebs John Davis Robert Sinclair John W. Berry Moses Hand

Graded said street

Began on the south side of Baltimore street which is 7 courses of Brick below the under side of the cellar window arch of John E Howards new Tavern, and ran South with at a Descent of 2° 9' feet to Pratt street

J LEWIS WAMPLER Clk

Lumbard street between Paca & Greene streets

Done same day and present as above—

Graded said street

Began at the Gutter of Paca Street and ran West with Lumbard street Ascent 54′ 246½ feet Descent 1° 54′ 110 feet to the East gutter of Green street— Decent 58′ 40 feet to the west gutter of Greene street.

J LEWIS WAMPLER Clk

At the same time Established the North West intersection of Paca and Lumbard Streets, where an Iron Bolt was put down, three feet long and three quarters of an Iinch diameter.

J LEWIS WAMPLER Clk

May 9— 1812

Saint Pauls Lane between Pleasant to Franklin Streets

Commissioners met present

Robert Sinclair John W. Berry Moses Hand

Graded said Lane

Began at the North gutter of Pleasant Street and ran North with Saint Pauls lane Ascent 1° 45′ feet to Mulberry Street then Level feet across said Street then Ascent 1° 12′ feet to the Center of an Alley then Descent 36′ feet to Franklin Street

J LEWIS WAMPLER Clk

June 8th 1812

SUNDRY STREETS AND ALLEY

Commissioners met Present John Davis William Krebs John W Berry Moses Hand Graded and Condemned as public high ways the following Streets and Alleys to wit:

Franklin Street from Cove to Schroeder Streets 1st

Ran from the West gutter of Cove street West with the south gutter of Franklin street. Ascent 1° 57′ 593 feet to the East gutter of Schroeder Street, which is level with the top of a Stone planted at the South East intersections of said Streets.

MULBERRY STREET from Cove to Schroeder Streets 2nd

Ran from the west gutter of Cove Street, with the South gutter of Mulberry street West Ascent 1° 51′ 723 feet to Schroeder Street, which is four feet lower than the top of the stone planted at the South East intersection of said Streets.

Schroeder street from Franklin Street to Peach alley 3d

Ran from the intersection of the gutters of Schroeder and Franklin Streets, which is level with the top of a stone planted at the South East intersection of said Streets, South Ascent 2° 9′ 227 feet to opposite the center of Henry Schroeders house, which point is Eight feet and six inches lower than the top of the stone Cellar Window cill of said Henry Schroeders house, then still South as aforesaid Descent 3° 43′ 249 feet to the north side of Peach alley— which grade passes four feet lower than the top of the stone planted at the South east intersection of Schroeder and Mulberry streets.

Peach Alley from Cove to Schroeder streets 4th

Ran from the west gutter of Cove street West with said alley Ascent 1: 18' 735 feet to Schroeder Street

Peierce Street from Cove to Schroeder Streets 5th

Ran from the West gutter of Cove street west with Pearce Street Ascent 2° 36′ 675 feet to Schroeder Street.

J LEWIS WAMPLER Clk

November 17 1812

PACA STREET from N. side of Pratt to the South side of Washington streets

Commissioners met present

William Krebs
John Davis
Robert Sinclair
Moses Hand

Graded street.

The North West intersections of the gutters of Paca and Pratt streets is twenty inches lower than the celler Window arch of Tuns Inn, than ran with the West gutter of Paca Street Descent 57' feet to the north gutter of Washington street then Descent 42' feet to the south gutter of Washington Street.

J LEWIS WAMPLER Clk

I John Davis Robt. Sinclair Moses Hand John W Berry Do solemnly swear and affirm that I will honestly and Impartially without favour or affection discharge the duties of Commissioner for Grading and leveling the several streets Squares lanes and Alleys and for establishing the corners and fixing the boundaries thereof in the precincts of Baltimore west of Jones Falls, acording to Law and to the best of my skill and Judgment So help me God

John Davis Robt, Sinclair Moses Hand John, W. Berry Wm Krebs

Balto, County to wt.

Feby 22nd 1813

Subscribed and Sworn to before

ROBT. R RICHARDSON

Balto. County to wt.

On this 4th of March 1813 personally appears before me Wm Krebs and qualifyed as Commissioner according to Law Sworn before

ROBT. R RICHARDSON

April 24— 1813

FAYETTE STREET between Paca & Greene Streets. Grade Present

> John W Berry Robert Sinclair Moses Hand

Graded Fayette Street— from the East Gutter of Greene Street East with Fayette Street at an Ascent of 2° 39′ meeting the west side of Paca Street nine inches higher than the west Gutter of Paca Street as now Paved

J LEWIS WAMPLER Clk

April 25th 1813

Twenty feet Alley running from Fayette Street South to Baltimore Street, passing the East side of the Burrying Ground— And a Small Alley running from the above Alley West to Greene Street—

Present

John W. Berry Robert Sinclair Moses Hand

The twenty feet alley running from Fayette Street South Descent with one regular grade to Baltimore street.

The Small alley running from the above alley West Descent with one regular grade to Greene Street.

J LEWIS WAMPLER Clk

Septebmer 22d 1813

CITY LINES from the City Spring to Jones' Town— Established
WESTERN PRECINCTS STREETS COMMISSIONERS
OFFICE

September 22d 1813.

The Precincts Commissioners in Conjunction with the Com-

missioners of the City of Baltimore did meet on the 3d Instant having given 10 days notice of the time place and intention of their meeting and having adjourned from time to time did again meet on the 6th Instant— Did proceed to ascertain the out lines of that part of Baltimore Town agreeably to the Plat and Survey thereof made on the 10th day of November 1747 and now on record in the office of the regester of the City of Baltimore—— Commencing at the center of a Stone the beginning of Jones' Town as expressly called for in the Certificate of survey aforesaid and running the lines of said Survey with three and ahalf degrees allowance for variation to the end of the N 20 W $15\frac{1}{2}$ ps line thereof— Then went to the end of the 133/4 perches line as heretofore Established on the 30th day of May 1811 in conjunction of with the Commissioners of the City of Baltimore and ran S 6° 40′ W 27.4 ps to the end of the N 20° W 1512 ps line aforesaid which is found to be four feet nine inches Westwardly from the West end Wall of Jacob Myers back brick building and five feet seven inches Southerly from the front of said Myers Privy, thence running the out lines of Baltimore town reversly S $23\frac{1}{2}^{\circ}$ E $15\frac{1}{2}^{\circ}$ ps to the end of the N 80° W 161 ps line thereof, which is found to be S 51/5 E 16 feet 9 inches from the S. E. corner of Samuel Williams three story brick honse on Calvert and new church Streets (the last mentioned line crosses Dark lane thirty five feet eight inches Easterly from Jonathan Meredith's Stable) thence S 83½° E 16½ ps to the end of the 45 ps line of said Town which is found to be S 23½.2 E 14½ feet from the N. E. corner of Lemmel Taylors Stable thence N 361/2° E 45 perches, Crossing the north East side of Fish Street Westerly 30 feet 9 inches from the Westermost corner of Samuel McKim's two Story Brick building on Fish Street.

In Witness whereof we have hereunto set our hands and seals the day and year above Written----

HENRY STOUFFER	(Seal)	John Davis	(Seal)
John Bankson	(Seal)	WM. Krebs	(Seal)
Peter Bond	(Seal)	Robert Sinclair	(Seal)
S. H. Gatchell	(Seal)	JOHN W BERRY	(Seal)
City Commissioners		Moses Hand	(Seal)
		Precincts Commissioners	
		J Lewis Wamp	LER Clk

September 30— 1813

CALVERT STREET from New chuch to Saint Pauls Streets

Commissioners met present

John Davis William Krebs J. W. Berry R Sinclair Moses Hand

Graded Said Street, From New church Street Street North at a decent of 4½ inches in ten feet to the center of Dark Lane then with a regular Descent to the South side of Saint Pauls Street

J LEWIS WAMPLER Clk

September 30th 1813

NEW CHURCH STREET from Washington Square to North street Commissioners met in Conjunction with the City Commissioners

Graded said street

From the N W intersection of the Gutters of New Church and Calvert Street East Level Across Calvert Street.—— From the S. E. intersection of Washington Square and New Church Street— East at a Descent 3° 56′ —— feet to five inches below the western hinch in the ashler of James Sloans Carriage house door, then Descent 57′ to the West gutter of North Street J. Lewis Wampler Clk

October 16th 1813

LUNNS LOT LANE AND JEFFERSON STREET Established

Present

William Krebs John W Berry Moses Hand

Established the X. W. intersection of Eutaw and Jefferson Streets which point is to be found by measuring from the Brick house on the X. W. intersection of Eutaw Street and Brandy Alley, S 23/1 E 154 feet and also by measuring from the said point Easterly 823/4 feet to the front of the Brick house on the East side of Eutaw Street—

Established the N. E. intersection of Jefferson Street and Lunns Lot Lane which place is to be found by measuring S 87½° W 96 feet from the aforesaid N W corner of Eutaw and Jefferson Streets then ran with the N. E. side of Lunns Lot Lane N 43¾° W 281½ feet meeting a Point S 2¾° E 67½ feet from a Stone heretofore planted at and for the S. E. intersection of Lunns Lot Lane and Paca Street.

Established the S W intersection of Lunns Lot Lane and Jefferson Street which point is to be found by measuring S 21½° W 33½ feet from the N. E. corner of Lunns Lot Lane and Jefferson Street, as now Established, then ran with the S. W. side of Lunns Lot Lane N 43¾° W 433 feet to a stone heretofore planted at the S. W. intersection of Lunns Lot Lane and Elbow lane which Stone is hereby Established for the said intersection.

From the aforesaid Establishment of the S. W intersection of Jefferson Street and Lunns Lot Lane ran the N. W. side or line Jefferson Street S 52° 38′ W 1266 feet to Charles Street in Ridgeleys addition to Baltimore Town at the distance of N 31½° W 96 ps 3½ feet from a Stone at the N W intersection of Charles and Johns Streets as Established by the City Commissioners— From the West side of Eutaw Street S 87¼° W 46¾ feet to the S E angle of Jefferson Street

Jefferson Street and Lunns Lot Lane are hereby declared and Condemned as public high ways

J LEWIS WAMPLER Clk

N. B. Jefferson Street is 60 feet wide, Lunns Lot Lane is 30 feet wide

J L WAMPLER

November 27— 1813

Lerew's Alley between Franklin and Center Streets

Graded the said alley

From the North Gutter of Franklin Street north with said alley at an Ascent of 57' 222 feet (exclusive of the foot way of Franklin street) and then with a regular Descent to Center Street.

J LEWIS WAMPLER Clk

I, John Davis, William Krebs, Moses Hand John W Berry and William Jones Do Solemnly Swear that I will honestly and impartially without favour or affection discharge the duties of Commissioner for Grading and Levelling the Several Streets Squares Lanes and Alleys and for Establishing the courses and fixing the boundaries thereof in the Precincts of Baltimore West of Jones' Falls according to Law and to the best of my Skill & Judgment So help me God—

John Davis
WM Krebs
Moses Hand
John, W. Berry
William Jones

Baltimore County to wit

February 26 1814

Subscribed and Sworn to Before

ROBT. R RICHARDSON

April 23d 1814

Pearl Street—Graded between New Church and Saint Pauls Streets

From the North side of New Church street, ran north with Pearl street at a Descent of 1° 54′ 108½ feet then at a regular Descent to Saint Pauls street.

This Street is 40 feet wide

J LEWIS WAMPLER Clk

May 20th 1814

ESTABLISHMENT OF NORTH WEST INTERSECTION OF PACA AND EUTAW STREETS: AND THE NORTH EAST INTERSECTION OF EUTAW AND PRATT STREETS—— AND THE LOTS HELD BY WILLIAM FOLTZ AND JOSEPH McKeldin Fronting on the South side of Pratt street

Commissioners met and adjourned from time to time until the 4th of June 1814 when a full board made the following Establishments The South East intersection of Pratt and Paca Streets is $N = 87\frac{1}{2}$ ° E $84\frac{1}{2}$ feet from the North East corner of Tunns Inn in the line of the south side of Pratt Street: and the South west intersection of Pratt and Eutaw Streets is S $87\frac{1}{2}$ ° W $82\frac{1}{2}$ feet in the line of the South side of Pratt street from William Foltz's three story Brick house on the East Side of Eutaw street meeting a point Southward 66 feet from the South East corner of Charles Snyders house standing at the North West intersection of Pratt and Eutaw Streets.

Then Established the Lots of Joseph McKeldin and William Foltz (The petitioners for the above Establishments)—— Joseph McKeldins lot commences on the south side of Pratt street, at the distance of one hundred and fifty feet westward from the above Established South West intersection of Pratt and Eutaw Streets (being the north East corner of said Lot and running thence South ward parrallel With Eutaw street to Bottle alley, and the remainder of the Courses of said Lot agreeably to the Expressions as stated in the Original title paper thereof.

William Foltz's lot the north West corner thereof begins on the sonth side of Pratt street at the distance of N 87½ E 90 feet from the above Established South East intersection of Pratt and Paca Streets and running thence South parallel with Paca street to Bottle alley and the remainder of the courses reverse or otherwise as are expressed in the original Tittle paper thereof.

Postscript—The distance from Mr Durhams house Standing on the South West intersection of Eutaw and Camden Streets is 300 feet & 10 inches Eastward from a stone heretofore established as and for the South East intersection of Paca and Camden Streets— which distance was measured between Paca and Entaw streets, on the south side of Pratt street, and the same is correct with the above Establishments.

J. Lewis Wampler Clerk

June 21st 1814

Elbow Lane From its junction with Paca Street and Lumns
Lot lane

The South West intersection of Elbow Lane Paca street and Lunns Lot lane—the paying Gutter is 13 inches lower than the Top of a Stone at the South West corner of Elbow and Lunns Lot Lanes then with Elbow Lane South West at a descent of 28½' to the west line of John II Rodgers' ground—and the said Elbow Lane is hereby declared a public high way twenty feet wide

J LEWIS WAMPLER Clk

Extention of Greene Street and Bottle Alley as per act of Assembly November Session 1813

BALTIMORE COUNTY to wit:

In pursuance of an act of the General Assembly of Maryland passed at November Session 1813: Thereby authorising and empowering the Commissioners of the Western precincts of the City of Baltimore to open and extend Union or Greene Street, from the south side of Pratt Street; to be laid corresponding with the said street on the north side of Pratt street, as heretofore laid; and running thence in a Southerly direction to the George town road (now called Washington street).— Bottle Alley from its present Termination, which is on the East side of Ridgelys old Carriage road, and running thence West to the said Union or Greene Street.

We do hereby certify that we have carefully surveyed and laid out, the said street and alley, as will more fully appear by the Plat annexed, on which the respective courses and distances are shown.

The Rhomboides marked A in Ridgely Carriage road is Valued at two hundred and fifty dollars, and the Rhomboides marked B is Valued at Fifty dollars.

 dollars and fifty one cents, making thirty five dollars the balance, to be paid by their respective heirs or assigns to the legal heirs and representatives of the aforesaid Charles Ridgely Deceased.

Given under our hands and seals this Eleventh day of February in the year Eighteen hundred and fifteen.

Test J Lewis Wampler Clk

John Davis	(Seal)
Wm Krebs	(Seal)
JOHN W BERRY	(Seal)
Moses Hand	(Seal)
WILLIAM JONES	(Seal)

True Copy from the Original

J LEWIS WAMPLER Clk

(Ed.—For plat See Original Book.)

At a meeting of the Commissioners of the Western Precincts Market held at Chamberlains Tavern othe 23d of February 1815

Present

Louis Pascault Ebenezer Finley Adam Welsh Hoops Chamberlain George Warner

The Commissioners in pursuance of the act of assembly in that Case made and provided proceeded to the appointment of five persons to serve as Commissioners to Grade, Level and Pave the Streets Lanes and Alleys in the precincts of Baltimore West of Jones falls and also to carry into effect other Provisions of the said Law and the Several Supplements thereto and on Counting the Ballots it appeared that John Davis William Krebs Moses Hands, John W. Berry and William Jones were duly Elected

GEO. WARNER
A. WELSH
L. PASCAULT
HOOPS CHAMBERLAIN
E. FINLEY

We John Davis; William Krebs; Moses Hand; John W Berry and William Jones Do Solemnly swear that we and either of us will honestly and imparcially without favour or affection discharge the duties of Commissioners for Grading and Levelling the Several Streets, squares, Lanes and alleys and for establishing the courses and fixing the boundaries thereof in the Precincts of Baltimore west of Jones' falls according to Law and to the best of our respective skill and Judgment. So help me God.

BALTIMORE COUNTY to wit:

February 27 1815 John Dougherty

Baltimore 3d March 1815

The Commissioners met agreeably to adjournment.

Present

Wm. Krebs
Jno. W. Berry
Wm. Jones
Moses Hand and
Jno Davis.

John Davis was appointed president of this board

Then proceeded to the appointment of a Clerk to the Board for the ensuing year whereupon, Joseph Sumwalt was duly elected, and is requested to give Bond, with security to Amount of Five Thousand Dollars

Know all men by these presents that we, Joseph Sumwalt William Krebs and Frederick Sumwalt of Baltimore county am held and firmly Bound unto John Davis William Krebs Moses Hand John W. Berry and William Jones, Commissioners for the Precincts of the City of Baltimore west of Jone's Falls in the sum of Five Thousand Dollars money of the United States of America to be paid to the Said Commissioners for the Precincts of the City of Baltimore West of Jones' Falls, their certain attorney successors or assigns; to which payment well and truly to be made and done, we bind ourselves and each

of us, our and each of our heirs, Executors and Administrators jointly and severally firmly by these presents, Sealed with our seals and dated this Eighteenth day of March in the Year One Thousand Eight hundred and fifteen

The Condition of the above obligation is such, That if the above Bound Joseph Sumwalt shall well honestly and faithfully discharge the office of Clerk to the Commissioners, appointed to level and grade fix and establish the courses and boundaries of the several squares streets lanes or alleys in the Precincts of Baltimore West Jones' Falls agreeably to an act of Assembly passed January 6th 1810. (and the several Suplements thereto) Then the foregoing obligation shall be void and of none effect if otherwise to be and remain in full force and Virtue.

Joseph Sumwalt	(Seal)
Wm. Krebs	(Seal)
FREDERICK SUMWALT	(Seal)

Signed Sealed and delivered in presence of

ROB GORSUCH

Baltimore March 14th 1815

Paving North Street from Saratoga to Franklin Streets.

Received the following Application for Paving North St from Saratoga to Franklin Streets

WESTERN PRECINCTS STREET COMMISSIONERS Gentlemen

We the Subscribers owners of Lots On North Street from Saratoga to Franklin wish you to have the same paved as soon as possible

Balto, March 8th 1815.

Signed

Thomas Kelly
Amos Honey
Alexr, McDonald
Kenedy Morrow
C. L. Boheam
James Inloes
George Foas
Samuel Chamberlain
Thomas Kenny
M. Taylor

N. STANKAR

Baltimore 18th March 1815

The Commissioners Met this Evening

Present

John Davis William Krebs John W. Berry Moses Hand and William Jones

Received the following Application dated April 16th 1814.

The Subscribers some proprietors of property on Saint Pauls Lane extended between Franklin and Hamilton Streets, Others on Lombardy between Hamilton and Center Streets request the Western Precincts Commissioners to Cause the Same to be graded and paved

Signed

BALTIMORE COUNTY TO Wit

On the 18th day of March 1815 personally appeared Joseph Sumwalt before me the Subscriber one of the Justices of the peace in and for the County afforsaid and took the following Oath viz..

I Joseph Sumwalt do solemnly swear that I will act as Clerk to the Commissioners appointed for the Precincts of Baltimore West Jones's falls Agreeably to An Act of the General Assembly of Maryland Passed November Session 1810 & the Supplements thereto make out and keep a fair record of their proceedings had and done under and by virtue of the act and the several Supplements thereto, and in every other respect faithfully and honestly discharge the Several duties of my appointment, to the best of my Skill and judgment so help me God

Joseph Sumwalt

Rob Gorsuch

Balto, 25th March 1815

ESTABLISHMENT OF THE NORTH EAST INTERSECTION OF EUTAW AND SARATOGA STREETS & HUGH RICKETS' LOT ON SARATOGA STREET

Commissioners Met—Present

Wm Krebs
Jno W. Berry
Moses Hand &
Wm. Jones

The point of Intersection will be found by measuring on the East Side of Eutaw Street North 66 feet 2 Inches from David Fulton's House* and measuring on the North side of Saratoga Street west 50 feet 7 Inches from Hugh Ricketts' House.

Then Proceeded to the Establishment of Hugh Ricketts' Lot being 20 feet front to Commence from the above Establishment 50 feet therefrom and running Northward that width agreeably to his Title Papers

*Which House is 9 inches too far east from the line of Eutaw Street which measurement Coresponds by measuring 97 feet 3 Inches from Bernard Coskerys House westward on Mulberry Street.

Joseph Sumwalt Clerk

Baltimore April* 5th 1815

The Commissioners Met

Present

Wm. Krebs Jno. W. Berry Moses Hand Wm. Jones

Established the Division Lines between Margaret McAllister Elisha T. Bayly and between Elisha T. Bayly and John Lynch on the West Side of Entaw Street running Westward to Long Alley.

In the first place they Established the N. W. intersection of Entaw Street and New Lane which intersection was found to be North Six inches from the South East Corner of the Brick

^{*}May meant.

House on the Said intersection belonging to the Heirs of the late George Sanders

Then Established the North East intersection of New Lane and Long Alley and was found that the south west Corner of the Brick house standing at the said intersection belonging to Nicholas Matthias was Correct

The division Line between Margaret McAllister and Elisha T. Bayly Commences on the West Side of Entaw Street at the distance of North 2½ W. 200 feet 3½ inches from the first above established intersection of Entaw Street and New Lane and running thence S. 87¾ ° W. parallel to New Lane meeting a point on the East Side of Long Alley, at the distance of 2¼ ° W 200 feet 3½ inches from the Sonth West Corner of the aforesaid Established house of Nicholas Matthias.

The Division Line between Elisha T Bayly and John Lynch Commences on the West Side of Entaw Street at the distance of North 2½° W. 237 feet 9½ inches from The aforesaid Established intersection of Entaw Street and New Lane and running thence S. 87¾° W. parallel to New Lane to the east Side of Long Alley meeting a point of N 2½° W 237 ft 9½ inches from the S. W. Corner of the aforesaid Nicholas Matthias' House

Joseph Sumwalt Clerk

Baltimore April 6th 1815

Grade of Saint Pauls Lane Extended between Franklin & Hamilton Streets and Lombardy Street between Hamilton & Center Sts.

Commissioners Met

Present

William Krebs John W. Berry William Jones

Graded Saint Pauls Lane Extended from Franklin to Hamilton Streets and Lombardy Street from Hamilton to Center Streets

The Paving now done in franklin St at the West Gutter of St Pauls Lane is correct agreeably to Said Grade, Then ascent to the north Line of Franklin Street 6 Inches then descent down west gutter of St Pauls Lane 7 in. to 10 feet to the south gutter of Hamilton Street—— Then down Hamilton Street 7 in. to 10 feet—— Then across Hamilton Street level—— Then ascent to the north Line of Hamilton Street 6 Inches—— Then descent down the West gutter of Hamilton Street—— 7 inches to 10 feet into the south gutter of Center Street——

T. D----

Baltimore April 8th 1815

The W. P. S. Commissioners met this Evening

Present

William Krebs John W. Berry Moses Hand and William Jones

Received the following Petition

To the Western Precincts Commissioners—

Gentlemen

We the Subscribers two thirds of the Owners of Property on Lombard Street, between Eutaw and Cove Streets do request you to establish the Metes and Bounds of said Street, Agreeably to the Several Conveyances given and made and Calling for said Street, And Condemn the Same as a Public highway. Also Whiskey Alley from Green Street to Penn Street, as soon as may be Snitable to your convenience

Baltimore 28th April 1814

Signed

Elisha D. Butts Profr. of
Chemistry for the University of Maryland
Barbary Alter
F. Hanbert
Thos Griffin
George Richsteine
Henry Stouffer on behalf
of the Trustees of Dunkert burial Ground
Alexr. Robinson
John W. Siglor
Joseph Walter

Alfred Griffith for and in behalf of the trustees of the Methodist Episcopal Church of the City and Precincts of Baltimore
Joseph Young
Solomon Etting
Jas. Hindes
John Lerew
Henry Augustine
J. B. Davidge
Charles S. Sewell

Received an application to Establish the Sonth West Corner of Union and Mulberry Streets the Sonth East Corner of Mulberry and Pearl Streets and the Division Line between the Petitioners, George Peters and Jacob Myers

Also Archibald Cook was re-appointed Superintendant of the Sweeping of Chimneys in the Western Precincts for the ensueing year, Commencing from the 2d April 1815—

To the Commissioners of the Western Precincts
Gentlemen

I Apply to your honours to Establish the boundaries of the South West Corners of Union and Mulberry Streets the South East Corner of Mulberry and Pearl Street and set the Division Line between me and Mr Myers according to our title the party fence is down—— be pleased to attend to this business as quick as possible as the fence cannot be put up again unless on the Line

I am Gent Yr Obt St George Peter

Balto 15 Apl 1815

Baltimore April 20th 1815

Condemnation of Lombard Street and Whiskey Alley
The W. P. S. Commissioners Met

Present

William Krebs John W Berry Moses Hand and William Jones

Agreeably to the application of the Property owners on Lombard Street and Whiskey Alley between Entaw and Cove Streets, For the purpose of Locating Laying out and Establishing the said Street and Alley and Condemn and Declare as public highways the same according to the powers in them vested.

Lombard Street was commenced for its beginning in the Precincts for the South Side thereof at the North East Corner of John Sanners brick house Standing at the South West intersection of Lombard and Entaw Streets and running thence westwardly meeting a point on the East side of Green Street at the

distance of South Sixty Six feet from the South west Corner of the Medical College yard wall then still westwardly to a stone heretofore planted on the East side of Cove Street

Lombard Street is Sixty six feet wide as Located and is hereby declared and Condemned as a Public Highway

Whiskey Alley was commenced for its beginning in the Precincts on the West side of Eutaw Street at the distance of South one hundred seventy one and an half feet from the south side of Lombard Street and running thence with the north side of said alley parallel with Lombard Street to Penn Street, heretofore opened by the proprietor of the Land——— The Said Alley is Twenty feet wide as above Located and is here by declared and Condemned as a Public Highway

Joseph Sumwalt Clk

April 21st 1815

The Commissioners Met

Wm Krebs Jno W Berry Moses Hand and Wm Jones

For the purpose of Establishing S. W. intersection of Union and Mulberry Strets The South East intersection of Mulberry and Pearl Streets and the division Line between Jacob Myers and George Peters

The S. W. intersection is to be found by measuring 80 feet from a Brick house belonging to the estate of Gebhart Standing on the West Side of green St. and South of Mulberry St. and by measuring on the South line of Mulberry Street from the top of the Curb Stone West 13 ft. 10 inches to the end of the aforesaid 80 feet—— The S. E. intersection is distant Westwardly 170 feet 10 inches from the above Establishment which point is to be found by measuring from the end of the 80 feet northerly 49½ ft. from that distance in a range with the front houses west of Pearl Street on the North Side of Mulberry Street on the east side of the above range measure southerly 49½ ft halting 60 ft easterly from a Line drawn from Eichelbergers house and the Corner of Cheny's Alley.

J SUMWALT CK

Received the following Application

Baltimore 21 April 1815

Western Precinct Commissioners

Gentlemen

We the subscribers owners of of property on a twelve feet alley that runs North and South between Mulberry Street and Chappill alley Earnestly desire to have the said alley Graded paved and Condemned as a public highway

Signed

Jas. Kelly
Alexander McDonald
Jas Kelly for Mr.
Sewell
Robt X Carson
Charles Whitlock
M. Taylor
Stephen H. Ford

Baltimore 22d April 1815

The Western Precincts Street Commissioners met this Eveng.

Present

John W Berry
Moses Hand and
William Jones

Received and Acted upon the following Application,

To the Commissioners of the Western Precincts of Baltimore Gentlemen

We the Subscribers wish you to Establish the Division Lines between John Lynch and Elisha T. Bayly and Margaret McAllister and Elisha F. Bayly bounding on Eutaw Street and Long Alley as soon as may be Convenient

Signed

John Lynch Elisha T Bayly

Balto 22nd April 1815

Ordered That The Commissoiners Meet friday 5th May to Establish The Same.

Joseph Summar Clerk

Baltimore 22d April 1815.

The Commissioners Met this Evening

Present

Jno W Berry Moses Hand Wm Jones

Received and Acted on a petition from Thos Armstrong requesting that the Division Lines between him and Daniel Sewartzauer and John Fitzgerald may be Established

Ordered To Meet Saturday 6th May 1815

J Sumwalt Clerk

Baltimore 6th May 1815

The W. P. S. Commissioners Met

There Where Present

Wm Krebs
Jno W Berry
Moses Hand
Wm, Jones

The following Application Was taken up and agreed to.
To the Western Precincts Street Commissioners

Gentlemen

We the Subscribers holders of Property on Saint Pauls' Lane extended being desirous of having said Saintpauls Lane graded Levelled and paved between Mulberry Street and the City Line in Conjunction with that part of the same which is allready paved.

Do therefore pray you have the same done as soon as may be according to the powers Vested in you by an act of the Assembly and Supplements thereto passed for that purpose.

Signed

John SinclairH. P. LowRobert FisherJames Smith

A. Clopper

Baltimore 15th May 1815

This day the Commissioners Met for the purpose of Establishing the grade of Saint pauls' Lane between Mulberry Street and the City Line

There Where Present

Wm Krebs
John W Berry
Moses Hand and
Wm. Jones

Ordered that Notice be given to the persons owning Lots on Saint Pauls between Mulberry Street and the City Line to dig down in front thereof to the grade Established

Accordingly Served the following Notice On Doct James Smith and John Sinclair

WESTERN PRECINCTS STREET COMMISSIONERS OFFICE

Baltimore 15th May 1815

Sir

Agreeably to an order of the Board of Commissioners you are hereby Notified to dig down and Remove (the Earth before your Lot on Saint pauls Lane between Mulberry Street and the city Line) to the Grade Established on this day on or before the 14th day of Jun Next otherwise the Commissioners will have the Same done and Charge you with your proportion of the Expence

by order the Board

JOSEPH SUMWALT Clk

Baltimore May 15th 1815

Grade of Saint Pauls Lane South of Pleasant Street to the City Line

Present

Wm Krebs Jno W Berry Moses Hand Wm Jones

15th May 1815

Commenced at the South Gutter of Pleasant Street and Said Lane then South with an ascent of $4\frac{1}{4}^{\circ}$ in 10 feet to the Soth Side of Pleasant Street then at a descent of 1° 45′ 180 feet to the City Line

JOSEPH SUMWALT Clerk

Baltimore 20th May, 1815

The W P S Commissioners Met this Evening

Present

Wm Krebs
John W. Berry
Moses Hand and
Wm Jones——

Read Sundry papers relative to the Division Lines of Daniel Sewartzeaur John Fitzgerald and Thomas Armstrong And adjourned to Meet

Baltimore May 25th 1815

Received the following Application

Western Precincts Street Commissioners

Gentlemen

You are requested as soon as convenient, to ascertain the Boundary Lines of a Lot of Ground On the North Side of Franklin Street Situated between Eutaw and Howard Street the property of Martin F. Maher

Signed

Martin F. Maher

31st May 1815

Ordered that the Commissioners Meet on 10th June to Establish as above applied for

Baltimore 3d June 1815

Received the following Application

Gentlemen

I request you will be pleased to Establish the lines of a Lot of ground being Lot No. 2, part of Ridgelys Delight Situated on the North side of Market or Baltimore Street extended, and a short distance West of Union or Greene Street assigned to me by Mrs. W A. Deady on or about the 30th day of September 1805 (Then Under Lease from George Repold) and on the 17th day of March 1808 Conveyed to me in fee by Said Repold——

I am

Gentl

Your Obt. St.

Signed D Williamson

3d June 1815

The Commissioners of the

Western Precincts of Balto.

10th June 1815

Commissioners met to establish Lines of a Lot of Ground On the North Side of Franklin street Situated between Eutaw and Howard Streets. No quorum

Adjourned to Meet on the premises 14th June 1815——

Baltimore 14th June 1815

Martin F Mahers Lot on Franklin Street between Eutaw & Howard St.

The Commissioners Met

Present

John W. Berry Moses Hand and Wm Jones——

Established Martin F. Mahers Lot on Franklin Street

Commencing for the same at the distance S. 87½° W 259 ft. from the S E Corner of John E Howards Tavern on the N. W. intersection of Franklin and Howard Streets and running thence binding on Franklin St. S 87° W 25 feet then due North 100 feet to the S. E. Corner of Steward Browns Yard Wall then parallel to Franklin St. N. 87½° E 24 feet and then to the beginning—

Jos Sumwalt, C.

Baltimore 17th June 1815

The Commissioners Met this Evening There where present

William Krebs
John W Berry and
William Jones

The following Rules and Regulations for the Government of the Superintendant of Chimney Sweepers and preventing fires in the precincts of Baltimore West of Jones' Falls Unanimously passed the Board of Commissioners on this Seventeenth day of June in the year of Our Lord 1815

By Authority & in Virtue of An Act of Assembly Passed the Legislature of Maryland at December Session Eighteen Hundred fourteen, The Western Precincts Street Commissioners do, Adopt the following Articles—— for the regualating the Sweeping of Chimneys and for Preventing fires in the Precincts of Baltimore West of Jones' Falls——

ARTICLE 1st. There shall be appointed and Licensed one Superintendant of Chinney Sweepers in the Precincts of Baltimore West of Jones' Falls and no person shall exercise the employment of a superintendant of Chimney Sweepers in Said Precincts unless he shall have previously obtained from the aforesaid Commissioners, A Licence, and given bond with security as herein after directed, on pain of forfeiting for every such offence a sum not exceeding five dollars, and for every licence aforesaid the Superintendant shall pay to the Commissioners for the use of the Western Precincts the sum of five dollars and before any licence shall be granted or renewed the person appointed superintendant of Chinmey Sweepers shall give Bond unto the Commissioners in the Penal sum of One hundred dollars with security to the satisfaction of the Commissioners with condition that he will faithfully execute the employment of a superintendant of Chimney Sweepers in the Western Precincts will duly pay and satisfy all just claims that may be against him as such and in all things well and faithfully perform the several duties required by these articles relating to his office

Agr. 2xp. The superintendant is hereby directed to apply to the occupier or occupiers of every house or of any room or ap-

partment in the Western Precincts for permission to sweep any Chimney in such house or belonging to such room, which has been so much used, as to require in the opinion of the superintendant to be swept and hath not been swept at any time within the term of one month next preceding the day of such application; And if the said occupier or occupiers, will not then permit such superintendant to sweep such chimney or will not appoint a reasonable time within twenty four hours thereafter, for the doing thereof or will not permit such chimney to be swept at the time so appointed, he, she, or they, shall pay to the superintendant the same sum of money as if the said chimney had been swept by him, and shall forfeit and pay to the Commissioners a sum not exceeding five dollars and in such case the said superintendant shall and is hereby directed to apply each and every day for the sweeping of such chimney, untill the same be actually swept; and upon every such application if the occupier or occupiers of such house or room shall not permit him to sweep such chinney, he, shall be entitled as aforesaid to recover each and every day from such occupier or occupiers the same sum of money as if the said chimney had been swept by him each and every day at the special instance and request of such occupier or occupiers, and every such occupier or ocupiers shall forfeit and pay to the commissioners for each and every such offence a sum not exceding five dollars

ARTICLE 3RD. And if the said superintendant does not every month apply as afforsaid for permission to sweep each and every chiamey in the Western Precincts which by these articles ought be swept, and each and every day (if necessary) repeat such application as aforesaid he shall for every such default forfeit and pay to the Commissioners a sum not exceeding five dollars. And no superintendant, licensed as aforesaid, shall demand or receive from any person either directly or indirectly for his services any other or greater fees or rates than are herein allowed, under the penalty of five dollars for every such offence, To Wit: for a chimney of one story, eight Cents; for two storys; Twelve and an half cents; Three storys; fifteen cents; for four or more storys; eighteen cents; And if any chimney in the W. Precincts shall take fire and blaze out at the top, the Superintendant shall forfeit and pay to the commissioners the sum of Ten dollars; Provided nevertheless that such forfeiture

shall be paid by the occupier or occupiers of such room or house wherein such chimney may be in case he or they would not permit such chimney to be swept upon application having been made by said superintendant agreeably to the provisions of these Articles

Balto. 3 June 1815

Signed John Davis
President Bd Commissioners

Baltimore June 22d 1815

DAVID WILLIAMSON'S LOT ON MARKET STREET EXTENDED.

present

Wm Krebs Jno W. Berry Wm Jones

The Western Precincts Street Commissioners Established for David Williamson the Lot of Ground he purchased from George Repold by deed bearing date March 17th, 1808.

Beginning for the same at a stone now planted at the end of the 18th. Line of Ridgelys Delight Marked D W—1 and running thence S. 28½° E. 60 feet to a Stone now planted on the North Side of the Baltimore and Frederick Town Turnpike Road marked D W—2 then running With & Binding on said road S. 87½° W. 104 feet to a stone now planted where the fourth Line of Marys' Plains Crosses said road Marked D W—3 then Binding on said Line reverse North 4° E. 83½ feet to a Stone now planted marked D W—4 where the fourth Line of Marys Plains and the 18th Line of Ridgelys Delight Cross each other and binding on the 18th Line S 70° E 73 feet to the beginning Stone marked D W—1—

J L WAMPLER Syr Jo Sumwalt Clk

Baltimore 24th June 1815

Division Line between Daniel Schwartzaur John Fitzgerald and Thomas Armstrong

The W. P. S. Commissioners Met.

There Where present

Wm Krebs Jno W. Berry Moses Hand William Jones

Established the division Line between Daniel Schwartzanr John Fitzgerald and Thomas Armstrong

Commenced at a Stone now planted on the 4th, Line of Davids Fancy dated Nov. 1st 1738 on the East side of Back Street and running thence withe the 4th Line reverse N. 81¾° E. 255¾ feet then S. 9° E 156¾ feet then with the said Division Line S. 81¾° W. to Back Street meeting a point 3¼ feet Southward from the Brick Building now Owned by John Fitzgerald

Jos. Sumwalt Clk

Baltimore July 1st 1815

The Commissioners Met

Present

John W. Berry Moses Hand William Jones

Received the following Petition for paving Mulberry Street from Lerews Alley to Charles Street——

Western Precincts Street Commissioners

Gentlemen

We the Subscribers owners of Lots on Mulberry Street from Lerews Alley to Charles Street wish you to have the same paved as soon as possible

Baltimore June 12th 1815

Signed

Thos. Towson Mary Booker John Walsh James Inloes Saml Knox Perry Young George Vaughan J. E. Howard John Campbell White Nicolaus Hacke Prest. Balto, College Benjamin Grammar Charles L. Boehm Mumphrey Sanders Frederick Lenhart Stephen Ford

Baltimore 13th July 1815

The Commissioners Met this day 4 o'Clock p m at the Office There where present

> John Davis Prest. Wm. Krebs John W. Berry and William Jones

Ordered by the Board that the Clerk make a correct List of Delinquents for paving Tax due previous to the 1st day of January 1815. The Amount due by each delinquent, situation of the property &c. and to be submitted to the board at their next meeting for inspection and publication agreeably to Law.

Also Ordered the the Clerk address Mr. Elisha T. Bayly by Letter and inform him that the property on Eutaw Street North of franklin Street request that the Same Street agreeably to their petition be Compleated.

J SUMWALT Clk

Baltimore July 27th, 1815

The Commissioners Met this day 4 oClock p.m. at the Office

Present

Wm Krebs
Jno W. Berry
Wm. Jones

Received the following Petition for paving Lexington Street from The New Market to Cove Street.

Western Precincts Street Commissioners

Gentlemen

We the Subscribers owners of Lots on Lexington Street from the New Market to Cove Street wishe you to have the same paved as soon as possible

Baltimore 20th April 1815

Signed

Robt. Sinclair Wm Buck John Davis Joseph Little Jas. Norris Jr. Fredk. Waesche Thomas Henning Nels. Bonnefin L. Pascault Joseph Heaver Wm Robinson Jno. L. LaReintrie

II P. Louis Job Smith

> Geo. Warner Commrs. L. Pascault A. Welsh the New Owen Dorsey Market.

> > Baltimore August 17th, 1815

The Board of Commissioners Met at office

Present Messrs.

Wm Krebs Jno. W. Berry and Wm. Jones.

Received the following Petition for condemning grading and Paving Chappell alley from North Street to College alley

Baltimore Augt. 7th 1815

To the Commissioners Of the Western Precincts

Gentlemen

We the subscribers Owners of Property on Chappell Alley between North Street and College alley request that the said alley may be Condenmed Graded and paved as soon as possible with curb stone

Signed

William Jackson John Welsh Jas. Kelly his Thos. Towson Robert (X) Carson Antony Fleishall mark Kelly Morsell George Vaughan

Baltimore August 24th 1815

The Commissioners Met this evening at their Office Present Messrs.

Wm Krebs
Moses Hand
Wm. Jones

Received the following Petition

To the Commisioners appointed to Grade level and pave the Streets in the Precincts of Balto, West of Jones' Falls

Gentlemen

The Subscribers being two thirds of the owners of the Property within the Limits you are hereby requested to exercise your official duties, they request you will agreeably to the powers vested in your Board Grade Jefferson Street from Eutaw to Charles Street and Cause the same to be opened as a public Highway.

Balto. Augt. 24th 1815

Signed

Geo. Warner Jno. E. Howard Wm Krebs Wesley Starr Michl Warner John Ripp

Baltimore August 25th 1815

The Commissioners Met this day

Present

Wm. Krebs
Moses Hand and
Wm. Jones

Grade of Mulberry Street from North Street to the middle of Cathedral St. is,

Ascent 31/4 equal to 7 inches in 10 feet which passes 7 feet below the top of the door cill of Charles L. Boehm's Honse next to a twelve feet alley

J L Wampler Syr Jo Sumwalt Clk Baltimore August 25th 1815

Grade of Chappell Alley from North Street to College Alley.

Commissioners Met this day

Present Messrs.

Wm Krebs M. Hand Wm, Jones

Graded Chappell alley. From North Street to College alley

Ascent 3\%\(^\circ\) equal to eight inches in ten feet which passes 7\%\(^\circ\) feet below the top of a door cill of a house on the east side of a Twelve feet alley

GRADE OF TWELVE FEET ALLEY.

Ascent feet from Mulberry Street to the Center of said alley. Descent feet to Chappell Alley

Jo SUMWALT Clk

Baltimore September 1815

To Grade Jefferson Street from Eutaw to Charles Street.

The Commissioners Met the 4th day of September 1815.

Present Messrs

Wm Krebs Jno W Berry Moses Hand Wm Jones

Commenced at the junction of the Gutters at the south east angle or Turn of said Street (which is S 87½ W. 46¾ feet from the west side of Eutaw Street) two feet higher than the west gutter of Eutaw Street then ran with the south east gutter of Jefferson Street S. 52 38′ W. Descend 24′ - ;- (that is to say ½ inches fall in every ten feet 1315 feet to Charles Street in Ridgelys Addition to Baltimore Town

J L WAMPLER Suy Jo Sumwalt Clk

LUNNS LOT LANE

Elevation of 4 inches to the line of the Houses &c then with a regular ascend to the W. gutter of Jefferson St Received the following Petition

Baltimore 19th Sep 1815

Western Precincts Street Commissioners

Gentlemen

We the Subscribers property owners on German Street as far West as Cove Street, hereby petition the Western Precincts Commissioners to fix the grade of said Street until it intersects Cove Street, the subscribers also property holders on the South side of Market Street from Green to Cove Street, also petition the Commissioners of the said Western Precincts to have paved the footway of Market Street, on the South side from Green to Cove Street

4

John Stinchcomb

Hugh Hamilton

R. K. Heath Church Warden & Vestry man of St Pauls Parish
Jonas Clapham vestry Man of St Pauls Parish
Alex. Robinson
Geo Hoffman
John Mathews
H. Pence
provided both objects are agred to
H. Pence provided both objects are agred to
Horatio Berry
Jacob Newman
Peter Wyant Jur.

Wm. M. Smith
Wm. McCarter Market Street
only
Jacob. Israel Market Street
Only
H. P. Low.
Paul Ruckle for Market
Street only
L. Donsee for Market Street

Nicholas Emock

only
Solomon Etting for pavement
on South Side of Market
Street not to exceed 4 to 5
ft and Curb Stone

Alex McCoy Isaac McCoy

*provided Only So much of the footway on Market St. be paved as shall give a good an sufficient walk, say 4 or 5 feet and a Curb Stone---

Baltimore 21st Septem. 1815

Received the following Petition for paving Lombard Street Baltimore 10th Augt 1815

To the Commissioners of the Western Precincts of Baltimore Gentlemen

We the subscribers being two thirds of the owners of Property binding on Lombard Street between Eutaw and Paca Streets wish you to have said Lombard Street paved as soon as may be convenient agreeable to the powers in you vested

Signed

Henry Augustine John Larew Jas Hindes

George Richstein Barbara (X) Alter F. Haubert mark

Thos Griffin

Sept. 26, 1815 (See Oct. 5, 1815).

her

Baltimore 29th Septm. 1815

The Commissioners Met this Evening at their Office

Present Messrs.

Wm. Krebs M. Hand John W Berry

Received the following Application

Western precincts Street Commissioners

Gentlemen

The undersigned Owners of property on Courtland Street between Pleasant and Mulberry Streets request the same to be payed under your direction and the Grade of the said part Established as soon as possible

Sept. 25th 1815

Signed

Christian Adrian John Martin

Jno C. Richards A Clapper

Robt Fisher

Baltimore 5th October 1815

The Commissioners Met this evening at the office

Present Messrs

Jno. W. Berry Moses Hand Wm. Jones

Received the following Application

Baltimore 26th Sept. 1815

Western Precincts Street Commissioners Gentlemen

We the undersigned property owners on College Alley from Mulberry to Saratoga Street request the Commissioners to Condemn Grade and level said alley as soon as may be convenient

Yours &c &c

Signed

Thos Towson
Franz. Brunsted
G. A. McGill
Zebulon Waters
Saml Knoy

in Behalf of \ Saml Knox Baltimore College \ Wm Sinclair

Baltimore Oct. 10th 1815

Grade of Courtland Street from Mulberry to Pleasant Street.

The Commissioners met this day. 10 oClk a. m.

Present Messrs.

Wm Krebs Jno. W. Berry Moses Hand William Jones

Graded Courtland Street between Mulberry and Pleasant Streets

Commenced at the South West intersection of the Gutters of Mulberry and Courtland Streets and ran South with the West Gutter of Courtland Street Ascent 4 10 feet then with a regular descent to the North gutter of Pleasant Street

Baltimore October 11th 1815

GRADE OF GERMAN STREET FROM GREEN TO COVE STREET.

The Commissioners Met this day 10 oclk

Present Messrs

Wm Krebs
Jno W. Berry
Moses Hand
Wm. Jones

Graded German Street from Green to Cove Street.

The level 20 feet across said run and then at an ascent of about 1° to the east side of Love Street meeting a point nine inches higher than the gntter of Cove Street—

Mr Berry requested a suspension

Baltimore 19th Oct 1815

The Commissioners Met at the Office.

Present Messrs

Wm Krebs Moses Hand Wm Jones

Received the following Application

Baltimore 16th Oct 1815

Western Precincts Streets Commissioners

Gentlemen

We the subscribers owners of property on George St from the Reisters Twon Turnpike Road to Pine Street request that the said Street may be Graded as soon as may be convenient

Yours &c &c

Signed

Jonza Sellman Wm Lorman Henry Peters Jno Knuckle

Philip Horn

Baltimore November 11th 1815

Grade of George Street from the Reisters Town turnpike Road to Pine Street.

The Commissioners Met this day 10 o'Clock a m.

To Grade George St from the R. T. turnpike Road to Pine Street

Present Messrs

Wm Krebs Jno. W. Berry Moses Hand Wm Jones

The Western intersection of the Gutters of the said Street and the said Turnpike Road which point is 6 inches at level, lower than the top of the boundary stone heretofore planted at the intersection aforesaid, then South 87½ W. A. 1 25′ at passing 40 feet at right angle from the aforesaid boundary Stone then Ascent 3 feet to the West end of Henry Peters Ground which is *2 feet 4 inches lower than the top of the door Cill of said Peters' new House and then Descend 13¼ to the east Gutter of Pine Street

*By unanimous agreement of the property owners, changed from 4 ft 4 in to 2 feet 4 in consequently the ascent—— and Descent changed per alteration

Baltimore 16th Nov. 1815

The Commissioners Met this evening at the Office

Present Messrs.

Wm. Krebs Jno W. Berry Wm Jones

Received the following Application Western Precincts St Commissioners

Gentlemen

I request you to establish my Lot on Franklin Street as soon as Convenient

Nov. 11th 1815

Signed Jno J. Donaldson

Baltimore 25th Nov. 1815

ESTABLISHMENT OF JOHN J. DONALDSON'S LOT ON FRANKLIN ST.

The Commissioners Met this day 10 oClk a. m.——-

Present Messis

Wm Krebs Moses Hand Jno W. Berry Wm Jones

The Estern division Line of said Lot and Doct. Maxeys Lot. towards franklin Street is Established 25 feet 10 inches East from the N. W. Corner of Said John J. Donaldsons Brick House fronting towards franklin Street which is 87 ft West from the West Side of Saint Pauls Lane and 5812 feet East from the east side of a twenty feet alley running North to franklin Street—

Then Established the S. E. Corner of William Fulfords Bk House Standing on the West Side of Saint Pauls Lane and a twenty feet alley rmnning West, then West with the North side of said alley 87 feet to the aforesaid Eastern division line of John J. Donaldsons and Doct. Maxceys Lots and then still west with the north side of said alley 58½ feet to the aforesaid 20 feet alley running North to franklin Street

J. Sumwalt

Baltimore 14th Dec. 1815

The Board of W P. Commissioners Met at the Office

Present Messrs.

Wm Krebs John W. Berry William Jones

Messrs Wm Krebs & And John Davis was Appointed a Committee for the purpose of preparing a petition to be presented to the Maryland Legislature for authority to Cause a survey and plat to be made of the precincts of Baltimore West of Jones' Falls; In conformity to a resolution which passed a meeting of the inhabitants of the Precincts of Baltimore on Thursday last December 7th 1815

The Commissioners reconsidered the Establishment of the division Lines between Daniel Scwartzaur John Fitzgerald and Thomas Armstrong

Baltimore 27th December 1815

The Commissioners Met at the Office

Present Messis.

John Davis
Wm Krebs
Jno W. Berry and
Wm. Jones

Messrs John Davis and Wm Krebs agreeably to their appointment at the last meeting presented and Laid before the board A Petition and Law, for Authority to cause a survey and plat to be made, of the Western Precincts of Baltimore, and for other purposes therein mentioned—— After making certain alterations amendments &c it finally passed the board—And Mr Wm Krebs was appointed to send the said petition and Law to the Maryland Legislature as soon as possible

Jo SUMWALT

Received the following Application

To the Western Precincts Commissioners

Gentlemen

We respectfully request that out of the monies over which you have the controll there may be made an appropriation towards repairing the Road Leading to the Ferry Point on which our burial Ground Binds

for and on behalf of the Trustees of the Methodist Episcopal Church

January 24, 1816

Owen Dorsey Acting Steward

Baltimore Feby. 1st 1816

The Commissioners Met at the Office

Present Messrs.

Wm. Krebs Jno W. Berry William Jones

Received the following Communication from the Commissioners of the Western Precincts Market House

We the Undersigned Commissioners of the Western Precincts Market do hereby Certify that Messuers Juo Davis William Krebs John W Berry William Jones and Moses Hand were this day Elected Commissioners to Grade Level and Pave the Streets Lanes and Alleys in the Precincts West of Jones' Falls

Given under our hands and seals this twenty first day of February Eighteen hundred and Sixteen,

(Signed)

George Warner	(Seal)
A Welsh	(Seal)
Owen Dorsey	(Seal)
Hoopes Chamberlain	(Seal)

Baltimore 3rd February 1816

The Board of Commissioners Met at the office

Present Messrs

Wm Krebs John Davis Jno W Berry Moses Hand Wm. Jones

Received the following Petition for Levelling and paving St Pauls Lane from Charles to Holliday Street To the Commrs. of the Western Precincts & City Commissioners

Gentlemen

The Subscribers a Majority of the holders of Property owners thereon request that St. Pauls Street be levelld' and paved from Charles Street to Holliday Street without delay

Sg

Amos A Williams James W Collins

James Kemp on behalf of A Clopper for self and H Ful-

the vestry of St Pauls ford

Wm Lorman Geo. Williams James Mosher for self and James Smith

John Donnell

Ordered that the Clerk in form the City Commissioners that they are ready at any time to Act in Conjunction with them on the above petition— provided that two thirds of the property owners on the above Street have signed the petition.

Baltimore 10th Febr 1816

The Commissioners Met this Evening at the Office Present Messrs.

> Wm Krebs Jno W Berry Moses Hand Wm Jones

The perpert of the Meeting being to Appoint a Superintendant Of Chimney Sweepers provided a Suitable person should Offer

Read the petitions of the following Persons,

John Crosall Win Cochran James Younger Samuel Foy

Wherenpon it was thought proper to defer the Appointment until Monday evening— and Ordered that Archibald Cook be Notified of the Same The following Resolution was offered by Mr Hand and Passed the Board——

Resolved that Mr Wm Krebs be and is hereby appointed to receive from the County Collector Such part of the Sum of Twelve hundred dollars appropriated by the Maryland Legislature for the use of the Western Precincts of Baltimore

The Board adjourned to Monday Evening next——

Jo Sumwalt Cl

Baltimore 12th Feb. 1816

The Commissioners Met at the Office

Present Messrs.

William Krebs John W Berry Moses Hand Wm Jones

It was agreed by the Board that the Houses in the Western Precincts be laid off into two (Sweeping) Districts as follows

DISTRICT No. 1 To Consist of all those Houses on the W. Precincts North of Mulberry Street to Calvert Street and the West Side of Calvert Street to Bath Street and on the North Side of Bath Street to Jones' Falls,—

DISTRICT No. 2. To Consist of all those Houses in the Western Precincts not included within the Limits of No. 1.

The Commissioners agreed to Continue Mr Archd. Cook as Superintendant of Chimney Sweepers for the District No. 1—untill the 2nd day of April Next, by his giving Bond with Security and taking out Licence from this office

Mr. John Croxall was then appointed Superintendant of Chimney Sweepers for District No. 2. By giving Bond with Security and taking out Licence from this office agreeably to the Rules and Regulations adopted by the Board of W P. Commissioners

Ordered that Messrs. Cooks & Croxalls Appointment be published in two public Newspapers of this City, Signed by Mr. John Davis.

We William Krebs John W. Berry and William Jones Do Solemnly Swear that we and either of us will Honestly and impartially without favour or affection discharge the duties of Commissioners for grading and Levelling the Several Streets Lanes and alleys and for establishing the Courses and fixing the boundaries thereof in the Precincts of Baltimore West of Jones' Falls according to Law and the best of our respective Skill and Judgment So help me God

Baltimore County to wit

February 21st 1816 Wm. Ashman

Received the following Petition

Baltimore 21st Feb. 1816

Western Precincts St Commissioners
Gentlemen

I request you to establish the division line between John Mc-Kım Ints. Lot and the subscribers Lot Situated on Paca Street between German Lombard Streets as soon as may be convenient.

Yours &c &c

his Henry (X) Shamburg mark

Baltimore 28th Feb. 1816

Received the following Application

To the W. Precincts St Commissioners,

Gentlemen

The Undersigned being Two Thirds of the Holders of Property within the limits to be effected by this application and they being desirous of ascertaining the lines and grade of the following Streets, they therefore Solicit that agreeably to the powers vested in your board by Law, you will ascertain and fix the intersection of Paca and George Streets, and also ascertain and establish, the lines of George Street, from the said intersection to Charles Street, in Ridgelys Addition to Baltimore Town

and establish the grade of George Street, from Lunns Lot Lane to the above named Charles Street in the addition as aforesaid

Your Compliance will serve &c &c

Signed

George Warner John Allbright Michael Warner

Balto 29th Feb. 1816

I Moses Hand Do Solemnly Swear that I will Honestly and impartially without favour or affection discharge the duty of Commissioner for Grading and Levelling the Several Streets Lanes and alleys and for establishing the courses and fixing the Boundaries thereof in the Precincts of Baltimore West of Jones' Falls according to Law and the best of my Skill and Judgment So help me God.

BALTIMORE COUNTY TO wit.

March 4 1816

Sworn to before

March 9th 1816

WM. ASHMAN

Johnzee Sellmans Lot commences N. 43 W. 59 feet 8 inches from Anthony Fleishalls Brick House and running thence binding on Biddle Street S 43½° W. 31.6 ps to George Street then binding on Said Street N 87¼° E. to the Stone heretofore planted at the Intersection of said Street and the Baltimore and Reisterstown Turnpike Road and then by a straight Line to the beginning.

Jo Sumwalt

Baltimore March 11th 1816.

ESTABLISHMENT OF THE SOUTH EAST INTERSECTION OF PACA STREET & CIDER, ALLEY & HENRY SHAMBURGS LOT. ON PACA STREET—

The Commissioners Met

Present Messrs.

Wm Krebs Jno. W. Berry Moses Hand and William Jones Established the South East intersection of Paca Street and Cider Alley on the west side of Paca Street at the distance of S. 3° E. 447 feet South of the General Wayne Inn, Standing at the North West intersection of Paca Street and the Balto and Frederick Turnpike Road——

Then Established a Lot of Ground leased by John Eager Howard To Nicholas Shaun on the 16th day of August 1794 and running thence, (beginning at the above establishment) N. 2¾° W. 30 feet binding on Paca street then parallel with the Turnpike Road aforesaid S. 87° W. 120 feet then S. 2¾° E. 30 feet to Cider Alley and then binding on Said alley N. 87° 120 feet to the Beginning

J L Wampler Sy Jo Sumwalt Clk

Received the following Application

Gentlemen

We require you to establish the Northern side or line of George Street and then also to establish the lines and corners of the Lots we respectively hold from under the title of Mr Johnzee Sellman

March 13th 1816

Signed

Paul Ruckel Benj Henning
Henry Peters Thomas Henning
Andrew Dolek Moses Hand
John Reese A. Fleishall
David Delacour Philip Horn

Jacob B Wentz

Baltimore March 22nd 1816

George Street Establishment from Lunns Lott Lane to Charles Street in Ridgely's Addx, to Baltimore Town,

The Commissioners Met,

Present Messrs.

Wm Krebs
Jno W Berry
M. Hand &
William Jones

From the Stone at the Intersection of Lunns Lott Lane and Elbow Lane, then South Eastwardly with Lunns Lot Lane 39 feet to George Street then South 3 * E. 99 feet to the Northern turn of George Street, then South S 52° 38′ W. to Charles Street, in Ridgleys Addition to Baltimore Town. This is for the North Western Side of George Street, which Street is 60 feet wide

From the aforesaid Stone at the intersection of Lunns Lot Lane and Elbow Lane then Running South Eastwardly with the South west side of Lunns Lott Lane 182½ feet to the South Eastern Corner of George Street and Lunns Lot Lane then with the South Eastern Side of George Street at the distance of One hundred and fifty feet NorthWestwardly from Jefferson Street and ran the Said Street parallel to Jefferson Street at the distance aforesaid, S. 52° 38′ W. to Charles Street aforesaid.

J L WAMPLER Sy Jo Sumwalt Clk

On the 23d March 1816, Joseph Smmwalt was re-Appointed Clerk to the W. P. Commissioners for the ensuing year and is requested to renew his Bond

James Younger was duly Appointed a Superintendant of Chimney Sweepers for District No. 2, by his Giving Bond withe Good Security for the faithful performance of the duty thereof being for One year to Commence from the first Day of April 1816.

Archibald Cook was also re-appointed Λ Superintendant of Chimney Sweepers for the ensuing Year for the District No. 1—to commence from the 1st day of Λpril 1816 To renew his bond at that time.

Mr John Davis was appointed president of this Board of Commissioners for the Ensuing Year

I. John Davis do solemnly swear that I will honestly and impartially without favour or affection discharge the duty of

Commissioner for Grading and Levelling the Several Streets Lanes and Alleys and for Establishing the Courses and fixing the Boundaries thereof, in the Precincts of Baltimore West of Jones' Falls according to Law and the best of my Skill and judgment, So help me God.

BALTIMORE COUNTY To wit.

March 25th 1816

Sworn to before

WM. ASHMAN

Baltimore 30th March 1816

The Commissioners Met at the Office

Present Messrs.

Wm Krebs
Jno W. Berry
Moses Hand and
William Jones

Received the following Petition for Grading & Paving Camden street—

Western Precincts Commissioners

Gentlemen

We the subscribers two thirds of the Property Owners on Camden Street between Eutaw and Paca Street request that said Street, may be Graded and paved as Soon as convenient.

Baltimore 7th March 1816

Signed

Benjamin Macker

Mary Hay

T K Sammenig

L S Dushan

Received the following Petition

To the Commissioners of the Western Precincts

We the subscribers being two-thirds of the property Holders from Paca Stret to Cove Street, on Fayette Street, are desirous that the Same may be paved and we do hereby petition that you should have the same done

Yours &c &c

Signed

Rezon White
Saml Cook
Robt. Sinclair
L. Frailey
Charles G Boehm
John F. Keys
Athail Hussey
Ann McCoy
Samuel Lyeth Jur
J. & J Sullivan
C. Capitio
L Pascault
Wm Lorman

Petr Forney
Solomon Etting
Fredek. Waesche
Luke Tiernan
Isaac Philips &c
Robt R Richardson
John Stewart
Job. Smith
Richd A Shipley
B. D. Mullikin
Cloudsberry Kirby
John C. Weilerstrandt.*

Philip Piper

Baltimore 6th April 1816

The Commissioners Met at the Office

Present Messrs

Wm Krebs (absent)
John W. Berry
Moses Hand and
Wm Jones——

Received the following Petition

Baltimore 29th February 1816

The Commissioners for the Western Precincts of Baltimore Gentlemen

We the Subscribers being two thirds of the Owners of Property binding on Paca Street, between Market and Pratt Streets, wish you to have Paca Street paved as soon as may be convenient.

Signed

Henry Hoffman Peter Fowble William Wellman Jno McKim Junr. Wm Lorman Henry Shamburg John E Howard provided, that only one half, that is on the west side be paved from German to Market Street, for I will not agree to pay for the east half for that square

^{*}or Wederstrandt.

Received the following Petition

Western Precincts St Commissioners

Gentlemen

We the Subscribers holders of property on Franklin Street between the intersection of the same with pine Street and Cove Street, being desirous of having the same paved, agreeably to the Grade already established, do hereby request you to have the same done as soon as possible: according to the powers vested in you by an act of the Assembly and Sumplements thereto—

Signed

Saml H Bowly Christian Adrian

Frances R Bowley H. P. Low,

Adam Maxwell Charles Wirgman George Adrian James F Fisher

Daniel Dayly Wm Scott

Jacob Moellinger Joseph Shane & Co, Jacob Rothrock Jr. Wm Shipley Junr.

Received the following Agreement relating to Franklin Street which was ordered to be recorded——

HEZK. CLAGETT.

agreed to and Signed in presence of

THOMAS CLAGETT JR.

Western Precincts Streets Commissioners on application have Established A a Stone as per plat appears at the junction of The Reisters Town Turnpike Road and George Street at B a stone at the intersection of George and Biddle Streets which point is to be found by measuring S 60° E. 88½ feet from the Eastern corner of William Alcocks house

Then Established the several lots on the Baltimore and Reisters Town Turnpike Road the numeral figures on the plat are feet as well as that on the back Lot of Henning

Also established the first line of Henry Peters' Lot from C on the North side of George Stret at the distance of S $87^{1}2^{\circ}$ -|-W. 432 feet from the junction of the Reisters road and George Street and running thence N 3° W 80 feet to D.

J LEWIS WAMPLER

April 9th 1816

Commissioners Present on the above Establishment

Wm Krebs Jno W Berry Moses Hand William Jones

(Ed.—For plat See Original Book.)

April 9th 1816

Grade of George Street from Lunns Lot Lane To Charles Street.

Commissioners Present

Wm Krebs Jno W Berry Moses Hand & William Jones

From the top of the Stone at Lunns Lot Lane and Elbow Lane South eastwardly with Lunns Lot Lane— Level 39½ feet to Paca Street then with said Street Descent 28½ to George Street then with the Western Gutter of George Street, Descent 34′ to Charles Street in Ridgleys Addition to Baltimore Town

J L WAMPLER Sy Jo Summalt Clk

Baltimore 10th April 1816

CAMDEN STREET GRADE FROM PACA TO EUTAW STREET.

The Commissioners Met

Present Messrs.

Wm Krebs
Moses Hand
John W. Berry
William Jones

From the Northern Gutter of Pratt Street South with the east gutter of Paca Street Descent 39' to the North East Intersection of the Gutters of Paca and Camden Streets, East with the North Gutter of Camden Street Descent, 28½' to Eutaw Street.

N. B. The aforesaid N. E. intersection is 1 foot higher than the N. W. intersection of Paca Street and Elbow Lane

> J L WAMPLER Sy Jo Sumwalt Clk

Baltimore April 20th 1816

Received the following Petition for Paving Pearl Street from Fayette to Franklin St,

Commissioners Present Messrs

John W Berry Moses Hand William Jones

Baltimore 28th Feby. 1816

To the Commissioners of the Western Precincts Gentlemen

We the subscribers owners of Property on Pearl Street between Fayette and Franklin Streets wish you to have the said Pearl Street paved as soon as it may be convenient agreeably to the Powers vested in you

Signed

George Peters Henry Moore Henry C Peters Ellinor Buell Henry White Jacob Myers Jno Martin Henry Myers Foster Maynard Jno G Neale Jas Chalmers Jno Walter John Zimmerman Geo. Myers Joseph Cassell Francis Harden Owen Dorsey Jacob Shippy Beale Spurrier Joseph Krems A Welsh Danl Davly John Bilson Charles Brown Geo. Bushev Jonas Yoner Thomas Burke David Bixler John Brevitt Joseph Little P L Tanner John Yewell Jno T Gibney William Jones Joseph Hook Henry Grove Andrew Dolck

WESTERN PRECINCTS April 20th 1816

The W. P. Commissioners Met.

Present Messrs.

Wm Krebs Moses Hands John W Berry William Jones

Proceeded with the.

Establishment of the Lines of Lexington St.

The North side of said Street,

The Pillars of the Western Precincts Market house are correct. The North side of said Street near Cove Street, is south nine feet from a stone planted in the second line of a Tract of Land called Welsh's Adventure which stone stands North E. 12 feet from the east side of Cove street.

Lexington Street, is sixty six feet wide and the South side thereof is Established parallel to the North side

> J L WAMPLER Sy Jo SUMWALT Clk

W. PRECINCTS April 20th 1816.

The W. P Commissioners Met

Present Messrs.

John W. Berry Moses Hand & William Jones

The Clerk laid before the Board the following Petition which was Read and Accepted,

Baltimore April 1st 1816

To the Western Precincts Streets Commissioners

Gentlemen

We the subscribers two-thirds of the Property owners on Hamilton Street from the conjunction of Lombardy Streets and Saint Pauls Lane, to Charles Street, Request that said Street be Graded and Paved as soon as possible,

Yours &c &c,

Signed,

Michael McBlair William Mask

Philip Horn Neal Morrison

Isaac Mask

also. The Clerk laid before the Board the following Petition, which was Read accepted and thirty days Notice ordered to be given to the property owners on said alley to pave the footways agreeably to said petition

To the Commissioners of the Western Precincts

Gentlemen.

We the subscribers Owners of property on Short alley between Lexington Sts and Saratoga Street request that you will have the foot pavements paved on said Alley forthwith,

Baltimore 20th April 1816.

Signed

Frederick Kreig

Henry Stouffer

F. Pine

Augt. Seswaterne Thomas Kilbrath Christn. Keener

Daniel Reismann

April 24th 1816.

Received the following Petition which Read and accepted, Western Precincts Commissioners

Gentlemen

I request that you will be pleased to Establish the lines of my Lot, on Davids Fancy near Back Street as soon as may be convenient

April 24th 1816

Signed

his Philip (X) Sitzler mark

WESTERN PRECINCTS 4th May 1816

The Commissioners Met

Present Messrs.

William Krebs John W Berry William Jones

The Clerk laid before this board a Counter Petition for Paving Franklin St from Pine to Cove Street modifying the former petition by leaving out the paving of that part of said Street in front of W. L Pearces property,— Read, and deferred in consequence of there not being a sufficient number of signers to justify the same agreeably to Law.

The Clerk also laid before this board the following Petition, which was read and accepted

To the Western Precincts Streets Commissioners

Gentlemen

The subscribers being owners of adjoining Lots situated on Washington Street in the Western Precincts Baltimore and there being a probibility of permanent improvements being made, on a part thereof They are therefore desirous of having the division Line accurately ascertained and permanently fixed, They therefore request that you will appoint some convenient day, and agreeably to the powers vested in you board determine and fix the same

Baltimore April 14th 1816. Signed,

George Warner John Sands,

W. PRECINCTS May 4th, 1816

Grade of Hamilton from Lombardy to Charles Street

The W. P. Commissioners met.

Present Messrs.

William Krebs John W. Berry Moses Hand & William Jones

Graded Hamilton Street from Lombardy to Charles Street Ran from the West side of Lombardy Street Ascent to the East side of Charles Street

May 17th 1816.

Received the following Application which was Read and accepted

Western Precincts Commissioners

Gentlemen

We the subscribers reques that you will Establish the Lines of our Lots situated at the Corner of Eutaw and frankin Streets as soon as may be convenient

Signd

Baltimore May 14 1816

Andrew Patterson
Jarett Bull

WESTERN PRECINCTS May 17th 1817

ESTABLISHMENT OF THE DIVISION LINES BETWEEN THE LOTS OF GEO. WARNER AND JOHN ALLBRIGHT, ON WASHINGTON STREET.

The W. P. Commissioners met

Present

Wm Krebs Jno W Berry Moses Hand & William Jones

Established the Division Line between John Allbright and George Warner from Washington Street to Elbow Lane as per Deed from the said John Allbright to the said George Warner Dated April 2nd 1806. Gratifying the calls in said deed mentioned respecting the Distances, not the courses which where found by sundry admeasurements to be erroneous as to their bearing.

Beginning for the said Division Line at the distance of S. 54° W. 49 feet from a stone heretofore planted at the end 40 ps on S. E. 80 ps line of a tract of Land called Ridgleys Delight which stone stands on the South Est side of Washington Street on the old George Town Road, and running thence S. 42° E. to the North west side of Elbow Lane meeting a point N. 49° E. 77½ feet from the eastern Corner of the said George Warners Brick Stable standing on the N. W. side of the said Elbow Lane

J L WAMPLER Sy Jo Sumwalt Clk

BALTIMORE W. PRECINCTS 17th May 1816

ESTABLISHMENT OF THE LINES OF PHILIP SITZLERS' LOT, ON DAVID'S FANCY NEAR TO BACK ST.

On the 8th of May 1816. The W. P. Commissioners Met Present Messrs

> Wm Krebs John W Berry Moses Hand & William Jones

Established Philip Sitzlers Lot

Beginning for the same at the distance of N 813/4° E 641/4 feet from a Stone heretofore established on the east side of Back Street being the beginning of a Lease from Richard Moale to Henry Brown for 31/2 Acres part of Davids Fancy dated April 13th 1780 and Running thence S 91/2° E 1071/2 feet to Fitzgeralds house at the distance of N 813/4° E 161/4 feet from the North west corner of said house then N 813/4° E 38 feet then N 91/2° W 1071/2 feet then South 813/4° W, 38 feet to the Beginning—

J L WAMPLER SY Jo SUMWALT CK Baltimore W. P. May 27the 1816

Establishment of the Lines of Andrew Pattersons & Jarrett Bulls Lots, of ground at the Intersection of Franklin and Eutaw Streets.

The W. P. Commissioners Met

Present Messrs.

William Krebs John W Berry Moses Hand & William Jones

Commenced with the Establishment of A Patterson & J Bulls Lots.

From the west end of Martin F. Mahers Brick House on the North side of Franklin Street, as heretofore Established ran thence with Franklin Street S. $87\frac{1}{2}^{\circ}$ W. $18\frac{1}{2}$ feet to the East of Jarrett Bulls lot, still with said street S $87\frac{1}{2}^{\circ}$ W $18\frac{1}{2}^{\circ}$ feet to the East side of Andrew Patterson Lot still with said street S. $87\frac{1}{2}^{\circ}$ W. 20 feet to Eutaw Street N. $2^{1}\frac{1}{2}^{\circ}$ W. 80 feet being $20\frac{1}{2}$ feet south from the S. W. Corner of Jarett Bulls Brick House then parallel with Franklin Street N. $87\frac{1}{2}^{\circ}$ E. 20 feet to Jarrett Bulls Lot fronting on Franklin Street, then with that lot parallel to Eutaw Street S. $2^{1}\frac{1}{2}^{\circ}$ E 80 feet to franklin Street and then binding on Franklin Street as before stated S $87\frac{1}{2}^{\circ}$ W. 20 feet to Eutaw Street,

Jarrett Bulls Lot. Beginning on the North side of Franklin Street S. 87½° W. 18½ feet from Martin F. Mahers House as above stated and running with said Street S. 87½° W. 18½ feet to Andrew Pattersons Lott then parallel with Eutaw Street N. 2½° W. 100 feet meeting a point six inches south from the wall of his Brick house, fronting on Entaw Street and twenty feet east of the North West Corner of said house, then parallel with Franklin Street N 87½° East 18½ feet meeting a point four and an half feet easterly from the South East corner of the said Jarrett Bulls Brick House, fronting on Entaw Street, and then by a straight line to the beginning.

J L Wampler Sy Jo Sumwalt Ck BALTIMORE COUNTY TO Wit.

On the 5th of June 1816 Personally appeared Joseph Sumwalt before me the Subscriber One of the Justices of the Peace in and for the County afforesaid and took the following Oath—viz,

I Joseph Sumwalt'do solemnly Swear that I will act as Clerk to the Commissioners appointed for the Precincts of Baltimore West of Jones' Falls agreeably to an act of the General Assembly of Maryland passed November Session 1810 and the Several Suplements thereto and make out and keep a fair record of there proceedings had and done under and by virtue of the act of Assembly and the Several Supplements thereto, and in every other respect faithfully and honestly discharge the several duties of my appointment to the best of my Skill and judgment So help me God

Jos Sumwalt

WM. ASHMAN

Know all Men by these presents that we Joseph Sumwalt William Krebs and Frederick Sumwalt of Baltimore County are held and firmly bound unto John Davis William Krebs Moses Hand John W. Berry and William Jones Commissioners of the Precincts of the City of Baltimore West of Jones' Falls, in the Sum of Five thousand dollars money of the United States of America to be paid to the Said Commissioners for the Precincts of the City of Baltimore West of Jones' Falls their Certain attorney Successors or assigns, to which payment well and truly to be made and done we bind ourselves and each of us, our, and each of our, heirs executors and administrators jointly and severally firmly, by these presents, sealed with our Seals and dated this Fifth day of June in the year One Thousand Eight hundred and Sixteen

The Condition of the above obligation is such that if the above bound Joseph Sumwalt Shall well honestly and faithfully discharge the office of Clerk to the Commissioners appointed to level, and grade, fix and establish, the Courses and boundaries, of the Several squares, streets, lanes, or alleys, in the Precincts of Baltimore west of Jones' Falls, Agreeably to an Act of Assembly passed Jany 6th 1810 and the Several Supplements

thereto, Then the foregoing obligation to be void and of None effect— if otherwise to be and remain in full force and virtue

Joseph Sumwalt (Seal)

Wm. Krebs (Seal)

Frederick, Sumwalt (Seal)

Signed Sealed and delivered in presence of

WM. ASHMAN

Baltimore W. P. 5th June 1816

Received and Read the following Petition which was accepted,

Western Precincts Commissioners

Gentlemen,

I request that you will be pleased to Establish the division Line between my Lot and John Brackens Lot Situated on the west side of Eutaw Street between franklin Street and Ross Street, as Soon as possible

Yours &c

Signed

Geo. W. Bayley

Baltimore W. P. June 14th 1816

Establishment of the division Line between the Lots, of Geo W. Bayly and John Bracken on Eutaw Street.

The W Precincts Commissioners met.

Present Messrs—

William Krebs John W. Berry Moses Hand William Jones

Established the division Line between the lots belonging to George W Bayly and John Bracken, on Eutaw Street, which is three feet five inches, south from the North West Corner of John Brackens brick house on Eutaw Street, opposite the door cill of said House,

Jo Sumwalt Clk

Western Precincts Commissioners

Gentlemen

We the Subscribers Request that you will be pleased to Establish the Sonth east Corner of Peach alley and Pearl Street as soon as possible

15 June 1815

Yours Servs

Signed

Joseph Capell John Zimmerman James Chalmers Henry White

John King

Baltimore W. P. June 18th 1816—

The W. P. Commissioners Met

Present Messrs.

Wm Krebs John W. Berry Moses Hand & William Jones

The Clerk laid before this Board the following Petition which was read and accepted,

Western Precincts Sts Commissioners

Gentlemen

We the subscribers two-thirds of the property owners on a Twenty feet alley between Mulberry and Franklin Streets running parallel with said streets, Request that said alley may be paved without Curb Stone from Saint Pauls Lane untill it intersects another twenty feet alley, as Soon as may be possible

Yours &c &c

Signed

R B. Mitchell

Wm Fulford

John. J. Donaldson

Geo. Mathiot

The Clerk laid before the board the following Petition which was read and accepted

Western Precincts Commissioners

Gentlemen

We the subscribers wish you to have Mulberry Street Paved from Eutaw Street to Pine Street, being two-thirds of the property holders on said street, yours with respect &c &c Signed,

Benjamin Eggleston John Zimmerman John King Daniel Dayly Thomas Maybury John Gatchell Jacob Moellinger Charles Freman James Pawley D. Williamson Stewart Brown George Fringer W McMechen Susanna Smith R Moore L. Tiernan

L. Tiernan J Latour Owen Dorsey for Methodist

Frederick Kreig Church Joseph Capite

June 28th 1816

S. W. CORNER PEACH ALLEY AND PEARL STREET.

The Commissioners met

Present

William Krebs John W Berry M Hand Wm Jones

Established the South West Corner of Peach Alley and Pine Street South 4½ Inches from the North East corner of Brick Houses now building by George Peters—

Jo SUMWALT CIK

. Baltimore W. P July 8th 1816

The W Precincts Commissioners Met this day at the office,

Present, Messrs.

William Krebs John W Berry Moses Hand William Jones

The Clerk read the following Petition which was accepted.
to The Commissioners of the Western Precincts

We the subscribers being two-thirds of the property owners on Union Alley from Lexington Street to Saratoga Street do hereby Petition that the same may be paved

May 7th 1816.

Signed

William Lorman
L. Pascault
John G. Neale
L. Pascault
Andrew Dalcke
Jno F. Gibney
William Ball
P. L. Tanner
Adam Welsh

The Clerk Read the following Petition which was accepted.

Baltimore 20th June 1816

To the Western Precincts St Commissioners Gentlemen

We the owners of property on Saratoga Street, wish you to have the same paved from Green street to the west side of Union Lane

Signed her
Adam Welsh Rebecca (X) Brightman
George Peters mark
Foster Maynard Henry Myers
L Pascault her
Rachael (X) Mathews

Baltimore July 8th 1816

The Clerk read the following Petition, which was accepted.

Baltimore June 6th 1816

To the Commissioners of the Western Precincts of Baltimore.

Gentlemen

We the Subscribers being two-thirds of the Property holders on Holliday Street, between fish and Center Streets, request you to have Holliday Street paved as soon as may be Convenient from fish to Centre Streets.

Signed

Samuel Cooper
John Yeiser Jr.
Jacob White
John Hildt
Marcus McCausland
Mathew McColm
Danl Kalbfus
John Curlet
Samuel Fernandis
John Swaurts

Baltimore July 8th 1816

The following Petition was Read and accepted

Baltimore 24th May 1816.

To the Commissioners of the Western Precincts

Gentlemen

We the subscribers owners of Property on Cherry Alley, between Pearl and Pine Streets wish you to have the said Alley Paved with Curb Stone on each side, as soon as Pearl Street is paved

Signed

Daniel Daley Jacob Moellinger Benjamin Eggleston Patrick Caughy James Grieves P. L. Tanner Stephen Joice John Gambrall James Davis Wm Hollins John Martin John Mathews Uriah Jones W. F. Athey H P Low Luke Tiernan

John Zimmerman

Baltimore July 8th 1816-

Read the following Petition which was accepted

Baltimore 3rd June 1816

To the Commissioners of the Western Precincts

Gentlemen

We the Subscribers three fourths of the Number of the owners of Property on the South Side of Franklin Stret between Pearl and pine Streets wish you to have the footways Paved on the South Side of Franklin Street,

Signed

Wm Hollins James Grieves
Danl Dayly W. F. Athey
Saml Smyth Rezin Hammond

BALTIMORE W. P. July 15the 1816

The Western Precincts Commissioners Met this day on Mulberry Street for the purpose of Examining the Grade thereof.

Present Messrs

William Krebs John W. Berry Moses, Hand & William Jones

MULBERRY STREET, to descend at a regular grade from Paca Street West to Green Street and from Paca Street, East at a regular descent to Eutaw Street, the Curb Stone to be set agreeably thereto

Jo Sumwalt Clk



Baltimore W P. July 18th 1816

The W. Precincts Commissioners Met.

Present Messrs.

William Krebs John W. Berry Moses Hand William Jones

Read the following application which was accepted To the W. Precincts Commissioners

The Undersigned Owners of property binding on a 20 feet alley, running parallel to Charles Street from franklin to Mulberry Street, agree to have the same Graded and paved by the Commissiones of the Western Precincts, and paved by John McNulty McNulty on the usual terms and we desire that the same may be done immediately,

Balto 22d June 1816

Signed

Geo P Stevenson Jno McKim Jr.
Jno J Donaldson Philip Wallis
H W Evans R B Mitchell

Baltimore W. Precincts 19th July 1816 Received the following Petition which was Read and accepted. The Commissioners for the Western Precincts are requested to Establish the South East intersection of Carlvert and St Pauls Streets as soon as possible, and Oblige their

Obt Servants-

Balto 16th July 1816

Signed

Geo Williams for self, Susan Mary Williams and Martha Williams Susan Williams
James Mosher.

July 23d 1816.

Received and Read the following which was accepted, To the Western Precincts Street Commissioners

Gentlemen

We the Subscribers request you to Establish our respective Lots of Ground and fix the boundries and courses thereof situate on the ferry Point Road, and to Establish Said Road which is required to be done as soon as can be attended to.

Baltimore July 2nd 1816

Signed

Wm Lorman
Christopher Hughes
—— Le Loup
Alexander Gould
John Gordon
Thomas Armstrong
James Jaffray
A. Sellers

Joseph Cox Cumb Dugan Edward Haythrop Philip Deaver John McFerran Jno H Rogers John Fitzgerald,

Baltimore W P. July 30th 1816

ESTABLISHMENT OF THE S. W., N. W., N. E. & S. E. CORNERS OF CALVERT & St. Pauls Streets

The Western Precincts Commissioners met Present Messrs.

> Wm Krebs John Davis Moses Hand & William Jones John W Berry

The South west Corner or intersection of Calvert and Saint Pauls Streets is 14 Inches north from James Armstrongs Jr. Brick Honse the East front of said House is correct the ashler thereof— The North west Corner or intersection is N. 3½° W. 49½ feet therefrom The South East Corner or Intersection is North 3¼° W. 37¼ feet from Susan Williams House on the East side of Calvert Street and at the distance of Sixty feet East from the Ashler of J Armstrongs House— and the North East Corner or Intersection is Established in a range of Calvert Street Street. North 3¼° W. 49½ feet from the South East intersection of Said Street.

J L WAMPLER Sy Jo Sumwalt Clk

Baltimore W. P. July 30th 1816

GRADE OF TWENTY FEET ALLEY EAST OF CHARLES STREET, FROM MULBERRY TO FRANKLIN STREET

The present return pavement of said Ally on the north side of Mulberry Street, to be lowered four inches— then ran North with said Alley Descent 23/4 to the Center of an Alley running from 20 feet alley East to Saint Pauls Lane then Still North, Ascent 57' to Franklin Street

Commissioners Present,

Wm Krebs Moses Hand & William Jones

Baltimore August 3d 1816

Ferry Point Road

The Commissioners Met.

Present

William Krebs John W. Berry Moses Hand & William Jones

Commenced the Establishment of the Ferry Point Road Agreeably to the Petition signed by two thirds of the Property Holders thereon, for that purpose,

After making sundry admeasurements the Commissioners adjourned to Monday August the 12th at 9 oClock.

Baltimore August 12th 1816

FERRY POINT ROAD

The Commissioners Met on the Ferry Point Road, at 9 oClock A. M. Agreeably to adjournment

Present Messrs.

William Krebs John W. Berry Moses Hand William Jones

Proceeded with the Establishment of the Ferry Point Road and Certain Lines, &c &c.

Adjourned to August 26th 1816

Baltimore 15th Augt. 1816

The W. P. Commissioners met

Present Messrs.

Wm Krebs Moses Hand & William Jones

Received and Read the following Petition Which was accepted and agreed to,

We the subscribers owners and Holders of Property on George Street between the Reisterstown Turnpike Road Pine Street, are agreed that the grade should be altered to make the break in George Street before Henry Peters' doore the Bottom of the gutter of George Street, to be 2 feet below the top of Henry Peters' front door sill, opposite to Said door

Baltimore March 18th 1816

Signed

Benjamin Henning Charles Wirgman Thomas Henning John Ruckle Philip Horn Paul Ruckle Johnzee Sellman John Zimmerman William Lorman Henry Peters

We the Subscribers Owners and Holders of Property on Pearl Street, do pray that the precents Commissioners will take into Consideration that Pearl Street has at present more water than it can well carry therefore we pray that you will cause the Break in George Street, to be made opposite Henry Peters' doore of his house that he is now Building which will reduce the quantity of water on Pearl Street.

Baltimore May 26th 1816.

Signed

Owen Dorsey John Motios John Brevitt Henry White B Spurrier Jonas Youer Patrick Caughy Jas Chalmers Charles Brown Henry C. Peters Geo Peters Daniel Daly Joseph Cassell William Lorman John King Philip Horn John Zimmerman

Baltimore 26th Sep 1816

FERRY POINT ROAD

August 26th 1816

The Western Precincts Commissioners Met at 9 oClk Λ . M. on the F. P. Road

Present Messrs.

Wm Krebs Wm Jones

A Board not being present, Adjourned to Friday August 30th 1816,

Baltimore August 30th 1816

Ferry Point Road

The W. Precincts Commissioners met this day at 9 oClk A. M. on the Ferry Point Road—

Present Messrs

William Krebs Moses Hand John W. Berry

After making sundry admeasurements &c &c the Comrs, adjourned at $\frac{1}{2}$ past 2 o Clock to meet on the F P. Road the 27th Sep 1816 Baltimore W. P. September 26th 1816

The W. Precincts Commissioners Met

Present Messrs

John W Berry Moses Hand & William Jones

Read the Following Petition for Paving Forest Lane which was accepted.

Baltimore 25th May 1816

Commissioners of the Western Precincts

Gentlemen

The Subscribers wish to Call your attention to the Grading and Paving of Forrest Lane or alley extended from Pleasant ally to Mulberry Street it being imposible to be Kept Clean in its present situation Respectfully we are

Justus Hoppee Chas Worthington
James Gums A Worthington

Baltimore W P. Sept 26

The following Petition was Read and accepted

Baltimore September 24th 1816

To the Commissioners of The Western Precincts of Balto.

Gentlemen

Jacob Moellinger

We the Subscribers Propritors of Lots on Mulberry Street between Eutaw and Pine Street, most respectfully Solicit you to have the foot way on the North side of Mulberry Street, from Eutaw to Pine Street levelled and paved with the least possible Delay

Signed

Owen Dorsey for M. Frederick King
E. Church Benjamin Eggleston
George Peters Daniel Dayly
Susanna Smith John J. Harrodd
Joseph Cassell J Latour

John Zimmerman Henry Augustine John King James Pawley Thomas Maberry Luke Tiernan Received the following Petition which was Read and accepted.

Baltimore September 17th 1816

To the Commissioners of W Precincts of Baltimore,

Gentlemen

We the Subscribers Owners of the Property binding on the South Side of Lombard Street, between Eutaw and Paca Street, request you to have the unpaved footways, binding on and between Said Streets paved as soon as possible

Signed

F. Haubert Henry Augustine
James Hinds George Richstein
Barbary Alter

Baltimore W. P. 26th Sep 1816

Received and Read the following Petition Which was accepted.

Baltimore Augt. 28th 1816

We the Subscribers being Holders of Property on Whiskey Alley between Eutaw & Paca Streets Petition the Honourable Western Precincts Commissioners to have the same Graded and Paved the Present Season

Signed

Peter Fowble Nicholas Stutter
Conrad Bergman John W Berry
John Bausman Hiram Cochran
F Haubert Henry Augustine

Jacob Workinger

Baltimore 27th September 1816

Ferry Point Road

The Commissioners Met this day on the ferry Point Road, agreable to adjournment,

Present Messrs

William Krebs John W. Berry Moses Hand William Jones

After examining Certain Title papers and making Sundry admeasurements the comrs. adjourned to October 24th 1816

W. P. BALTIMORE 9th October 1816.

The W. Precincts Commissioners Met

Present Messrs.

William Krebs
John W. Berry
Moses Hand &
William Jones

Received the following application which was read and accepted,

Balto. 1st October 1816

To the Commissioners of the Western Precincts of Baltimore Gentlemen

We the Subscribers proprietors of Lots on Paca Street between Fayette and Lexington Street Most respectfully Solicit you to have the footway on the west side of Paca Street from Fayette to Lexington Street Levelled and paved with the Least possible delay.

Signed

John T Kepler Henry Reip Samuel Jarrett Lewis Kalbfus

Read the following Application which was accepted The (W) Precincts Commissioners

Gentlemen

The Subscribers requests you to meet on as early day as practicable to Establish the Corners of Cathedral Charles & Franklin Streets and Grade the same if not allready done

Yours respectfully

Oct. 12th 1816

Signed

R Higinbothom Darcy I Didier Crosdale & Gibson James Williams

N E Corner of Cathedral & franklin Sts

N W Corner of Franklin & Charles Sts

Read the following Petition which was accepted

To The Commissioners of the Western Precincts
Gentlemen

I request that you will Establish my Lot, the Lines thereof, on the Hooks Town Road between Biddle and Union Street, as soon as Convenient

Yours &c &c

Oct 14th 1816

John H. Ewaldt,

W. PRECINCTS October 18th 1816

GRADE OF WHISKEY ALLEY FROM EUTAW TO, PACA STREET.

Graded WHISKEY ALLEY from Eutaw to Paca Street. Began Six feet west from the West Gutter of Eutaw, Street, and ran West. Ascent, 1° 18' to the distance of thirty Six feet East, of Paca Street which point is nine feet below the Iron Buckle of Peter Fowble house. Then with a regular descent to Paca Street,

J L Wampler Sy

Joseph Sumwalt Clk

Commissioners Present on the above Grade of Whiskey Alley viz

Wm Krebs Jno W Berry Moses Hand & William Jones

Baltimore 24th October 1816

FERRY POINT ROAD

The W. P. Commissioners Met this day on the Ferry Point Road at 9 o'Clock A. M.

Present Messrs

William Krebs John W Berry Moses Hand William Joues

Proceeded with the Establishment of Said Road and after Completing the admesurement of the East side thereof adjourned, to meet on the 13th Nov. 1816

W. P. Baltimore October 28th 1816

ESTABLISHMENT OF THE N. E. CORNER OF FRANKLIN & CATHEDRAL STS., AND THE N. W. CORNER OF FRANKLIN AND CHARLES STREET.

The Commissioners Met

Present

William Krebs John W. Berry Moses Hand & William Jones

Established the N. E. Corner of Franklin Street, which point is to be found by measuring from below the ashler of the reservoir (which stands one foot in Franklin Street) North across Franklin Street Seventy One feet in the line of said Street (as formerly Established by Jno. E. Howard at Madison St) then East in a line of the North side of Franklin Street across Cathedral Street—66 feet—

The North West Corner of Franklin and Charles Streets is Established as follows, by measuring from the N. Corner of George P. Stevensons Brick House on the East side of Charles Street N. 29° W. 146½ feet.

W. P. 29th Oct 1816

ESTABLISHMENT OF JOHN II EWALDTS LOT, ON THE HOOK TOWN ROAD.

The Commissioners Met

Present,

Wm Krebs
Jno W. Berry
M Hand &
William Jones

Established J. H. Ewaldts Lot. From the S. W. Corner of John Nussers House S. 43 E. 9414 feet to the Northern Intersection of the Balto. Reisters Town Turnpike Road and Biddle St. the Western Corner of said Ewaldts Lot from the Corner of his, measure S. 43′ E. 2 feet 4 Inches with the wall of said House then at right angle S. 47 W 4 feet where a stone for the

Corner of said Lot is now planted, said Lot is 52 feet front and 303 feet deep, Stones are planted all round Said Lot.

J L WAMPLER Sy Jo Sumwalt Clk

Baltimore 7th November 1816

The W. P. Commissioners Met at the office this day Present Messrs

> William Krebs John W. Berry William Jones

Read the following Petition which was accepted

Baltimore 18 September 1816

To the Commissioners of the Western Precincts,

Gentlemen

We the owners of Property on Pearl Street, between Franklin & Saratoga Streets wish you to have the footways filled up as soon as it can possibly be done, as we consider the pavement allready done not safe, in the present situation of the said Pearl Street.

Signed

Joseph Cassell
John Zimmerman
James Chalmers
Daniel McGilton
Foster Maynard
Henry C. Peters
Jonas Yoner

Milliam (X) Parker
Mark
James Hogg
Patrick Caughey
Thomas Burk
George Peters
Owen Dorsey

Baltimore 13th November 1816

FERRY POINT ROAD

The Commissioners Met

Present Messrs

Wm Krebs Jno W Berry William Jones Completed the Establishment of the Lines of The F. Point Road, and Set certain Boundary Stones which Establishment of the F Point Road is Laid down fully on an Extensive plat filed in this Office

Received the following application,

Baltimore November 14th 1816

To the Commissioners of the Western Precincts of the City of Baltimore.

Gentlemen

We the subscribers, proprietors of Lots on the North side of Mulberry Street between Straberry alley and Eutaw Street, Do most respectfully solicit you to complate the pavement of the footways on the North Side of Mulberry Street Between Straberry alley and Eutaw Street, with the least possible Delay.

Signed

L. S Lewlom

Mr J R Nusser Neal Dougherty

Anthony Lynch

Received the following Application deferred Some time since
Baltimore 28th Nov 1816

Western Precincts Commissioners—

Gentlemen

We the Subscribers request that You will be pleased to Establish the boundary Lines of the several Lots of ground belonging to the Estate of the late Philip Schwartzaur Situate on the Road leading to Fort McHenry as soon as convenient

respectfully &c

——— Sewartzaur Daniel Schwartzaur Thaddeus Jackson.

Baltimore December 5th 1816

The Commissioners Met

Present

Wm Krebs John W Berry Wm Jones

Received a petition for Grading and Paving Calvert Street from Pleasant to Bath St. (returned).

Received the following petition the second time after having been changed and put in legal form

Western Precincts Street Commissioners

We the subscribers owners of property on Calvert Street from pleasant Street North to Bath Street are desirous of having the said section paved agreeably to your directions and also to Establish the Grade of the same before the paving is commenced

Nov. 17th 1816-

Signed

John Dillehunt

Robt W Wheeler

John Kennedy

Wm Lorman

Amos A Williams

his

John (X) McNulty

mark

Christopher Nicholson

January 6th 1817.

GRADE OF CALVERT STREET, FROM PLEASANT TO BATH ST.

The Commissioners met

present

John W. Berry Moses Hand and William Jones

Beginning at the northeast intersection of the gutters of Calvert and Pleasant Streets which is at level nineteen Inches lower than the under part of the Celler window arch of the house on the south east intersection of said Streets and running thence north with the east gutter of Calvert Street at a regular ascent to opposite the middle of Mulberry Street and then still North as aforesaid with a regular descent to the intersection of the South east gutters of Calvert and Bath Streets which point is at level four feet four inches lower than the top of the door cill of John Kennedys house

> J L WAMPLER Sy JO SHMWALT Clk

Baltimore January 22nd 1817

Received the following Application,

To the Commissioners of the Western Precincts

Gentlemen

You are requested to have Located and Condemned as a public highway that part of Franklin Street between Union and Pearl Streets Commencing on the North Line thereof and giving the same the width of of Forty five feet.

For the persons interested

WM HOLLINS

Baltimore 22nd January 1817---

Janu 27, 1817

The Commissioners met

Present Messrs

 ${
m Wm~Krebs}$

Jno W Berry

M Hand

Wm Jones

Condemned Franklin Street between Union and Pearl Street as per plat——

(Ed.—For plat See Original Book.)

Baltimore 20th February 1817

The Western Precincts Commissioners Met at the office Present Messrs.

William Krebs

Jno W Berry

Moses Hand and

William Jones

Received the following Communication from the Commissioners of the W. Precincts Market,

At a Meeting of the Commissioners of the Western Precincts Market held on the 18th day of February 1817. Present,

George Warner,
David Williamson,
Louis Pascault,
Adam Welsh
Owen Dorsey

The Commissioners in pursuance of the Act of Assembly in that case made and provided proceeded to Elect five persons to serve as Commissioners to Grade, Level, and Pave the streets Lanes and Alleys in the Western Precincts west of Jones' Falls and on Counting the Ballots it appeared that William Krebs John W Berry William Jones Moses Hand and James Beatty were duly Elected.

A Welsh

William Krebs, John W Berry Moses Hand William Jones were duly Qualified agreeably to Law as follows:

We William Krebs John W. Berry Moses Hand and William Jones, Do Solemnly Swear that we will honestly and impartially without favour or affection discharge the duties of Commissioners for Grading Levelling and Paving the Several Streets Squares Lanes and Alleys and for Establishing the Courses and fixing the Boundaries thereof in the Precincts of Baltimore West of Jones' Falls, Agreeably to the Act appointing Commissioners for the said Western Precincts and the several Supplements thereto, to the best of our respective Skill and judgement So help us God

signed

WM KREBS
JOHN W. BERRY
MOSES HAND
WILLIAM JONES

Baltimore County To Wit.

February 20th 1817.

Sworn to before

WM. Азимах

I Do Solemnly swear that I will honestly and Impartially with favour or affection discharge the

duty of a Commissioner for Grading Levelling and Paving the Several Street squares Lanes and Alleys and for Establishing the Courses and fixing the Boundries thereof in the Precincts of Baltimore West of Jones' Falls agreeably to the Act appointing Commissioners for the Said Western Precincts and the Several Supplements thereto to the best of my Skill and Judgment, So help me God

BALTIMORE COUNTY To Wit,

Sworn to before

Mr William Krebs was appointed President of this Board of Commissioners for unsueing Year.

Baltimore 20th March 1817

The Western Precincts Commissioners Met

Present Messrs.

William Krebs John W Berry Moses Hand William Jones

Received the following Application

To the Western Precincts Commissioners

The Petition of the subscribers, owners of the Ground, Respectfully Sheweth—

That your petitioners are desirous of having Charles Street Extended and Graded as far as Chase Street; and Chase Street Laid out at right angles with Charles Street,— and Your petitioners will ever pray &c

Signed

Samuel Chase John E. Howard, with the re-

serve that the street be not opened until the monument is so far advanced as to admit of it.—

Richard Caton
R. G. Harper by his atty
Rd Caton

Received the following Application

The Precincts Commissioners of the City of Baltimore.

Gentlemen

You are requested by the Water Company to Grade that part of Calvert Street which lies between John (formerly Park) and Center Streets as soon as your convenience will admit.

With respect I am Gentlemen

Yours &c

ROBERT MILLS

P. W C----

Wednesday Morning
March 19th 1817

Baltimore March 27th 1817-

The Western Precincts Commissioners met

Present, Messrs

Wm Krebs

Jno W Berry

Moses Hand

William Jones-

Received the following Application

Gentlemen

We the Subscribers owners of Property on Sellmans alley running from George to Biddle Street request the Commissioners will Condemn and Grade said Alley as soon as convenient.

respectfully

Yours &c &c

Signed

Moses Hand Andrew Hacke David Delacour II. PenceA. FleishallJohn ReeseJacob B Wentz

Jonzee Sellman Ann Edwards

Jany 8th, 1817-

Received the following Application

We the undersigned property holders between North and Charles Street, beg leave to represent to the Western Precincts Commissioners that it is our unanimous wish that the said Commissioners do have the footway on the south side of Mulberry Street from the Baltimore College to North Charles Cut through and Paved given under our hands this 15th day of January 1817—

Signed

Thomas Towson
George Vaughan
Wm. Sinclair
Stephen H Ford
Isabella Marr

Mary Booker
Charles L. Boehm
John Campbell White Presdt
B. C.

Archibald Cook and James Younger were appointed Superintendants of Chimney Sweepers in the Precincts of Baltimore West of Jones' Falls each for his particular District as heretofore Laid off, for the ensueing year Commencing from the first day of April 1817— and Ordered that Archibald Cook and James Younger be requested to give Bond & Security and take Licence

Baltimore April 1st 1817-

GRADE OF CALVERT STREET NORTH, FROM BATH TO JOHN ST.

The W. P. Commissioners met

Present Messrs.

William Krebs
John W. Berry
Moses Hand
William Jones

Graded Calvert Street from the south side of Bath Street to the south side of John Street.

Commencing at the South East intersection of the Gutters of Bath and Calvert Streets which point is three feet four inches lower than the top of the door cill of John Kennedys House and ran thence north with the east gutter of Calvert Street

Level to the N. E. intersection of the gutters of Calvert and Bath Streets then, Ascent 57' (passing 9 inches below the top of the door cill of the Baltimore Water Companys mill) to the south east intersection of the Gutters of Calvert and Center Streets, then Level to the N E-y intersection of the Gutters of Calvert & Center Streets then Ascent 1° 41' to the S. E. intersection of the Gutters of Calvert and John Streets.

Condemned as a public highway

Baltimore County To Wit.

On the fourth day of April 1817 Personally appeared Joseph Sumwalt before me the subscriber One of the Justices of the Peace in for the County aforesaid and took the following Oath, viz,

I Joseph Sumwalt do Solemnly Swear that I will act as Clerk to the Commissioners appointed for the Precincts of Baltimore West of Jones' Falls agreeably to an act of the General Assembly of Maryland passed at November Session 1810, and the several Supplements thereto and make out and Keep a fair Record of their proceedings had and done under and by virtue of the act of Assembly and the Several Supplements thereto, and in every other respect faithfully and honestly discharge the several duties of my appointment to the best of my Skill and judgement So help me God.

Joseph Sumwalt

WM. ASHMAN

April 12th 1817----

Grade of Sellmans Alley from Georege to Biddle Street.

The Commissioners Met

Present Messrs.

William Krebs John M Berry Moses Hand William Jones

Established Graded and condemned as a public higway Twenty feet wide Sellmans Alley——

Ran from the west side of George St. as heretofore Graded X. 43° W. parallel to the Turnpike Road at a Regular Grade of an ascent of 1° 51′ to the east side of Biddle Street meeting a point six Inches higher than the Eastn. gutter of Biddle Street.

J L Wampler Sy Jo Sumwalt Clk

Baltimore April 24th 1817

The Western Precincts Commissioners Met

Present

Wm Krebs
Jno. W. Berry
M. Hand
Wm Jones

Received and Read the following Letter of Resignation from Jas Beatty as a Commissioner of W. Precincts——

Baltimore 22nd April 1817

Sir,

I have rd. your Note of the 20th of February last announcing my appointment as a Commissioner of Western Precincts of Baltimore. I am sensible of the Honour intended and would with great pleasure have performed the duties of that station had I time to devote to them, but situated as I am it is out of my power you will therefore be pleased to notify the gentlemen of that Board that I can not accept the appointment—

I am Respectfully

Your obt Sevt.

Signed JAS BEATY.

MR Jos., SUMWALT.

Baltimore April 28th 1817.

Received the following Application viz

Western Precincts Commissioners

Gentlemen

We the Subscribers request that you will Establish the Division Lines between our Lots Situated on Union Lane between Lexington and Saratoga Streets as soon as may be convenient—

respectfully

Sg—— Andrew Dalck George Myers

Baltimore May 16th 1817

ESTABLISHMENT DANIEL SCHWARTZAUR'S LOTS ON "UPTON COURT.

The Commissioners met

Present

Wm Krebs John W Berry Moses Hand

1st. Established the N E Corner of the Tavern to be Ten Inches within the limits of the Street then ran at right angle to said street South $24\frac{1}{2}^{\circ}$ W 8 perches then North $65\frac{1}{2}^{\circ}$ W. ten perches parallel to the said Street then N $24\frac{1}{2}^{\circ}$ E 8 perches to the said Street and then by a straight line to the beginning

2nd. The south West Corner is Established North 84½° E 79 feet two inches from the Tavern house and running thence N 24° E 40¼ ps to the northern end of the foot wall two feet west therefrom then north westwardly binding on the water of the North west branch of Patapsco river untill it intersects a line drawn from a point or end of a line drawn on the north side of the said main Street at the distance of twenty four perches from the beginning then with the line so drawn first as aforesaid S 24½° W. to the said main Street and then with the said main Street S. 65½° E. 24 ps to the first mentioned place of beginning

J L WAMPLER Sy Jo Sumwalt Clk

Received the follig communication

Baltimore 16th May 1817

Gentlemen

We have to inform you that we have agreed upon the course of Charles Street among ourselves and therefore desire you will not proceed any further in that matter.

Very respectfully

Signed

W. D. Canningham

Saml Chase

R G Harper for Selfs

Richard Catrem

Thos Chase

Jno E Howard

Baltimore May 17th 1817.

The W. P. Commissioners met

Present

William Krebs John W. Berry Moses Hand William Jones

Received and Read the following application viz

April 24th 1817——

The Western Precincts Commissioners

Gentlemen

We the Subscribers owners of property on Calvert Street between Bath and John Streets, do Request that the said section of Calvert Street be paved under your jurisdiction as soon as can be done

Signed

Robert Mill President of the Water Co. and the Calvert St Building Compy—— Solomon Etting. Roby Harper

Owen Allen
Thomas Myers
N. Price
his
John (X) McNulty
mark

May 17th 1817

Establishment of the Division Lots — Andrew Dalck and George Myers on Union Lane.

The Western Precincts Commissioners met Present Messrs.

> William Krebs John W. Berry Moses Hand William Jones

The North West intersection of Lexington and Pearl Streets is Established S 1⁴2 - E 26 feet from the S. E. corner of Geb-

neys two story Brick house then N. 1½ W 197 feet to the distance of six inches south of George Myers' house.

The end of the division line between the parties aforesaid Stops six inches Short of the yard wall of Andrew Dalcks and eighteen feet seven inches south from the said Andrew Dalcks slaughter House

> J L WAMPLER Sy Jo Sumwalt Clk

Baltimore May 19th 1817.

ESTABLISHMENT OF THE SOUTH WEST CORNERS OF BACK AND CROSS STREETS.

The Commissioners Met.

Present

William Krebs John W Berry Moses Hand

Established the South west Corner of Back and Cross Street, which is S 81¾° W 52½ feet from a Brick house standing on the South east corner of the said Streets.— Then Also Established the North west corner of said Streets which point is to be found by measuring diagonally across said Street, 72¾ feet to the corner of the aforesaid Brick house on the S. E. corner of said Streets and also by measuring Eastwardly 58¼ feet to the S. W. Corner of a Brick house Standing nearly on the east side of Back Street and within the Limits of Cross Street— and the said Cross Street between the Ferry Point Road and Back Street is hereby condemned as a public highway.

J L WAMPLER Sy Jo Sumwalt Clk

Received the following Application viz,

Baltimore May 22nd 1817.

Western Precincts Commissioners

Gentlemen

We the Subscribers Request that you will Condemn as a Public Highway and Establish the lines of Back Street to Cross Street and Cross Street from the Ferry Point Road to Back Street and the North west and South west corners of said Back and Cross Street—

Signed

Henry G. Freburger his

John McFerran Abraham (X) Urby

Joseph Owens mark

Thomas Dempster John Fitzgerald his John S Adams

Austim (X) Fitzgerald Danl Schwartzaur

mark John Hilbert Peter Armstrong Levy Riggin

Elijah Jones

Baltimore May 30th 1817—

GRADE OF HOLLIDAY STREET FROM FISH TO CENTER ST.

The Commissioners Met

Present

Wm Krebs Moses Hand Wm Jones

From the North gutter of Fish Street North with the East gutter of Holliday Street at a Descent of $28\frac{1}{2}$ to the Center of the Culvert heretofore made across Said Street then at an ascent of $28\frac{1}{2}$ to the distance of 120 feet beyond the south Gable end of John Hildts House then at a descent of $28\frac{1}{2}$ to the South gutter of Bath Street meeting a point 1 foot 9 inches lower than the top of the lower Cill of Moores Bridge and then at an ascent of $28\frac{1}{2}$ to the South gutter of Center Street—The Said Section of Said Street is hereby Condemned as a Public Highway—

J L WAMPLER SV Jo Sumwalt Clk

Received the following Application (viz)

The Western Precincts Commissioners are Requested to Establish the Boundary Lines of My Lot Situated on Franklin Street between Saint Pauls Lane and franklin Street——

JAMES PAWLEY

Baltimore June 24th 1817.

Baltimore 27th June 1817.

Received the following Application viz

To the Commissioners of the Western Precincts of the City of Baltimore.

The Subscribers Request the Establishment of the lines of a Lot of ground Situate on Pratt Street & Lombard Street, Conveyed by John E Howard to Adam Garhard on the 28th of April 1787 and by him Conveyed to John Hoss the 28th April 1790——

Owen Dorsey Trustee for the sale of the Estate of Juo.
Hoss

Baltimore July 3rd 1817.

Received the following Application viz

Baltimore 28th June 1817.

To the Western Precincts Commissioners

Gentlemen

We the Subscribers composing a legal Majority thereon, Request that you will condemn Grade and Pave that part of Hamilton Street from Charles Street to Cathedral Street as soon as Convenient.

Signed

Crosdale & Gibson Robert Carey Long R. Virgin Cothour Geo Hoffman.

Baltimore July 3rd 1817.

Received the following Application

Baltimore June 28th 1817-

Western Precincts Commissioners

Gentlemen

We the Subscribers composing two-thirds of the property owners on Richmond Street from Cathedral Street to Bolton Street Request that you will condemn as a public Highway and Grade said Richmond Street within the aforesaid Limits. Signed

John E. Howard

Wm Lovell

Abraham Boothe

Abraham & Jno White

John Shortt

R. G. Harper for self

Anthony Hitselberger

& Richard Caton John Clark

July 7th 1817

Hoss' Lot See Return from the Surveyor thereof—— below

Baltimore July 7th 1817

The Commissioners met

Hoss Lot on Pratt St.

Wm Krebs
M. Hand
Wm Jones

After making sundry admeasurements adjourned

Baltimore July 7th 1817

ESTABLISHMENT LINES OF LOT ESTE. JOHN HOSS DECD. ON NORTH SIDE PRATT STREET.

The W. P. Commissioners Met

Present Messrs

Wm Krebs William Jones M. Hand

Established the Lot of Ground on Pratt St held by the late Jno Hoss Deceased Commencing for the same as per his title paper at the end of the seventh line of a Tract of Land Call'd Lunns Lott as run by two Degrees allowance for variation from the Boundary Stone standing at the end of the fifth Line of said Land and running thence Reverse with said Line two hundred and fifty eight feet to Lumbard Street then with said Street east parallel to Pratt Street one Hundred and Sixty nine feet meeting a point of seventy eight feet west from Green Street then south parallel with Green Street to Pratt Street then west with Pratt Street to the eight line of Lunns Lot and then by a straight Line to the Beginning—

J L WAMPLER SV Jo Sumwalt Clk Baltimore July 12th 1817-

The W. P. Commissioners met and Established——
James Pawleys Lot on Franklin Street.

present

Wm Krebs Jno W Berry Moses Hand William Jones

Established the N E Corner of Franklin Street and Saint Pauls Lanes which point is found by measuring from the west side of James Pawleys on Franklin Street west 46 feet meeting a point of a line drawn North 71 feet 8 Inches from a Brick Building on the south east intersection of Franklin Street and Saint Pauls Lane—

Then Established the above mentioned James Pawleys Lot as per application which commences East from the corner or intersection as above stated of Franklin Street and Saint Pauls Lane at the distance of 45 feet then running East 26½ feet on franklin Strt

Then established the North end of said Pawleys Lot to be east 45 feet from the corner of Sater Stevenson house at the intersection of Hamilton Street and Saint Pauls Lane then east on Hamilton Street 26½ feet

J L WAMPLER SY Jo Sumwalt Clk

Baltimore July 12th 1817-

The Commissioners met.

Present

William Krebs John W Berry Moses Hand William Jones

Received and Read the following Application

Baltimore June 25th 1817—

To the Western Precincts Commissioners

The undersigned being two thirds of the property owners between Pearl and Cove Street on Market Street extended request the same to be graded and that part between the crown of the Bridge and Fergusson Street Paved. Also the footway

on the South Side of said Street from Pearl to Cove Street paved

Signed

Paul Ruckle
J. & J. Sullivan
Solomon Etting provided
the lowest part be the
crown of the Bridge to

convey all the water into

Henry Payson John W Berry Christopher Raborg Jacob Newman Jr Hugh Hamilton Jacob Israel Peter Wyant Jr Wm. McCartee John Stinchcomb

Alexr Robinson Jas Norris Jr Jos A Sturchka

H P Low

Leonard Pouder Iskael Hussey Geo. Hoffman Lewis Rippert Robt Sinclair Elder & Taylor Wm Norris Jr R. A Shipley

Baltimore July 17th 1817

GRADE OF HAMILTON STREET FROM CHARLES TO CENTER ST.

The Commissioners Met

Present Messrs

William Krebs John W Berry Moses Hand

Ran from the East side of Charles Street then west Descent 2½° 13 feet to the east gutter of Charles Street then ascent 57′ 40 feet to the west gutter of Charles Street and then ascent 1½° to Cathedral Street meeting a point 9 Inches higher than the east gutter of Cathedral Street—

Baltimore July 18th 1817.

Howard Street Grade from Moores Orchard to Richmond Street.

The Commissioners met

Present

Wm Krebs
Moses Hand
Wm Jones
Jno W Berry

From the end of George W. Moores Orchard or pavement at an ascent of 1° 9′ to the distance of 21 feet South of Mr. Armitages Lot on the East side of Howard Street then with a descent of 30′ meeting a point 9 inches above the top of a stone Standing at the South east intersection of Howard and Richmond Streets—

J L WAMPLER Sy Jo Sumwalt Clk

Baltimore July 18th 1817.

GRADE RICHMOND STREET FROM CATHEDRAL TO BOLTON STREET.

The Commissioners met

present

William Krebs Moses Hand William Jones John W Berry

The following agreement was handed the Commissioners being the Grade agreed on by the parties conserned for Richmond Street having examined the same and finding it to corresponde with their opinion of a grade for the said Street it was according ordered to be Recorded.

We whose names are hereunto Subscribed, being owners of property on Richmond Street in the western Precincts of Baltimore, do agree that the said Street shall be graded as follows, to wit.— Beginning twenty one inches below the door cill of Arthur O' Neills house on the north eastern corner of Bolton and Richmond Street and running thence south easterly with the northern gutter of Richmond Street with a descent of two degrees and twenty four minutes, one hundred and sixty two feet to the curb stone of an alley easterly of Owen Dorseys house, (which grade passes fifteen Inches lower than the top of the door cill of said Dorseys house) then with a descent of one degree and twenty four minutes one hundred and eighty six feet to the easterly side of the intended water way to be purchased of John Stark then with an ascent of one and an half degrees one hundred and ninety six feet, and thence with a de-

scent of one degree and three minutes three hundred and Sixty two feet to Cathedral Street—

In witness wherefore we have hereunto Set our hands and Seals this eight day of November in the year Eighteen hundred and fifteen

Witness

Signed pr agreement filed

John E Howard	(Seal)
GEORGE GRUNDY	(Seal)
Wm Gibson	(Seal)
WM LOVELL	(Seal)
JNO McNulty	(Seal)
John Clark	(Seal)
WILLIAM STAYLOR	(Seal)
JNO LAMPLEY	(Seal)
A White & Son	(Seal)
ROBT G HARPER	(Seal)

Baltimore July 29th 1817

GRADE MARKET STREET EXTENDED FROM GREEN TO COVE STREET.

The Commissioners Present

Wm Krebs
M Hand
Jno W Berry
Wm Jones

From the Center of the Stone Bridge at John Mathews morocco factory Ran west with said Market Street at an ascent of 42' to Cove Street meeting a point two feet higher than Cove Street Grade

From the Center of the aforesaid Bridge Ran east with said above mentioned Street at an ascent of 1 30' to the west gutter of Green Street——

J L WAMPLER Sy Jo Sumwalt Clk Baltimore August 7th 1817—

The Western Precincts Commissioners met.

Present William Krebs John W Berry Moses Hand William Jones

Received and Read the following Letter from Mr. Jessop President of Baltimore and Reisters Town Turnpike Road Company

To the Western Precincts Commissioners

Gentlemen

the Enclosed is the Resolve of the Board of Managers for the Baltimore and Frederick turn pike Road Company by which we will discover it is made my duty to attend to that part of Baltimore Street extended as you are about to pave. I have no fears as to the correctness of your Grade as far as you are about to Repave but shall you stop your work at any point between the Bridge and Cove Street and thereby cause an impediment or obstruction in the free course of the water running down to the culvert it may become necessary to remove that obstruction which I hope you will consider must be done without any expence whatever to the said company.

Your Obt Sevt Wm. Jessop

V Prestd pr Balto, & F. T. T R Cv.

Baltimore 7th August 1817

Baltimore January 1817

Resolved that leave be given to Alexr. Robinson and others to Run that part of the Baltimore & Fredk Turn pike Road west of Market Street Culvert So that the Road be put and left in Complete order under the Direction of the Presdt

Baltimore August 7th 1818—

Received the following Application Commissioners Present Wm Krebs John W Berry

Moses Hand Wm Jones The Commissioners of the Western Precincts are Respectfully requested to Establish and fix the south West Corner of Biddle Street and Price and the north west corner of Biddle Street and Ross Street as soon as Convenient by their Obedient

ROBERT WALSH

Baltimore 7th August 1817.

Baltimore August 23rd 1817-

SOUTH WEST CORNER OF BIDDL. AND PRICE STREET AND THE NORTH WEST CORNER OF BIDDL. & ROSS STREET.

The Commissioners met Present

Messrs.

William Krebs Moses Hand William Jones

Established the Southern Corner of Bidde and Ross Streets which point is found N $43\frac{1}{2}$ E 6.4 ps from the North East side of Michaels Krafts Honse (brick) on the North West side of Biddle Street being the South West side of a Stone heretofore planted at the said Corner and Ran with the North West side of Biddle Street N $43\frac{1}{2}$ E $32\frac{1}{2}$ perches to Paca Street where a stone is now planted— the eastern Corner thereof is the true intersection

J L WAMPLER Sy Jo Sumwalt Clk

Baltimore August 28th 1817—

The Western Precincts Commissioners met

Present

William Krebs John W Berry William Jones

Received the following application

To the Commissioners of the Western Precincts of the City of Baltimore

Gentlemen

We the subscribers holding property in Lots of ground on Union Street and Pearl Streets, under deed or deeds from Christian Baum and Daniel Lammot & others do most respectfully request you to fix and establish the boundaries of our Respective Lots on Said Streets

We are Gentlemen

Your Most obt Servants

Signed

Alexander Yearley William Jones Samuel Shaw Jno Rothrock

Josep Hook

Baltimore Augt 25, 1817

Received the following application

Baltimore August 28th 1817—

To the Western Precincts Commissioners

Gentlemen

finding myself in a difficult Situation and much to my Injury in the present establishment of the South east Corner of Mulberry and Pearl Street— my petition and prayer is to your honours to establish the said Corner according to John Smith, plat being the original and true plat of the real proprietor this true plat not being in possession of you honours nor the owners of the property having the least knowledge of it, has unfortunately removed the present corner considerably on my ground and much to my loss. I therefore petition to your honours to remove the mistake and establish the same to its former situation——

I am Gentlemen your most obedient

Geo. Peters

Baltimore August 28th 1817-

The Western Precincts Commissioners met

Present Messrs

Wm Krebs Jno W Berry M. Hand Wm Jones

The Board Received an application from property owners on the South side of Mulberry Street signed by the following persons requesting that the footways thereof may cut down and paved as soon as possible per application filed----

Signed

Jno L Hammond Adam L. Kyle
Jno A Morton Jr F P. Donaldson
A. Hale Sylvester Zoll
Henry Osgood Nathl G Maxwell

Received the following Application

Baltimore September 7th 1817

To The Precincts Commissioners

Gentlemen

The undersigned holding property on North Howard Street extended wish to have the same paved in the following Spring from the North east corner of Moores Orchard, to the North West corner of Richmond Street,

Signed

John Walsh Emmon Hussey Isaac Knight James McKinnell Rufus Eddy John Ready Danl Kone Thomas Connolly Barney Donoho Jere Sullivan Thomas Sheridan A Worthington Joseph Jarvis John Hauptman Wm Lovell Hugh Griffin John McKinnell Ben. Armitage Robert Harbison John Dougherty Jr James Timon Fredk Sumwalt Charles McClean W. W. Handy John G. Neale John Stevenson H Winters James B Shaw

Joseph Sumwalt was appointed and continued as clerk to the Commissioners of the Precincts of Baltimore West of Jones' Falls for the ensueing Year and is required to give Bond with security to amount of Five Thousand Dollars——

Baltimore 16th September 1817

The Western Precincts Commissioners met in compliance with an application from Property owners on Union St and

Pearl Street requesting the establishment of the lines of their Lots binding thereon——

Comrs Present

William Krebs Jno. W. Berry Moses Hand William Jones

Established the square of Ground bounded by Union Saratoga Pearl and Lexington Streets withe the lines of the respective Lots thereon as appears per plat Signed by the parties Conserned—— September— 1817.

Jo SUMWALT Clk

(Ed.—For plat See Original Book.)

We the Subscribers proprietors and holders of ground, in the Square bounded by and lying between Greene, Saratoga, Pearl and Lexington Streets, Do agree to the Within Platt as the true and legal location and description of our respective lots

As Witness our Hands this 20th day of September 1817

Signed

Alexander Yearley Samuel Baum for Margaret Baum John Rothrock Samuel Shaw

Jno E. Rigden
William Jones
Joseph Hook
Daniel Lammot by Alexr.
Yearley his Agent

Baltimore 25th Sept 1817

The Western Precincts Commissioners met

Present Messrs.

Wm Krebs
John W Berry
Moses Hand
Wm Jones——

To the Commissioners of the Western Precincts

Gentlemen

We the Subscribers Request that you will establish the North Line of Mulberry Street from Pearl Street to Union Street agreeably to John Smiths Plats of said Street— and also the Corners thereof

Respectfully
George Peters
Leonard Pouder

Baltimore 24th Sept 1817.

Baltimore September 28th 1817

Received the following Application—

To the Commissioners of the Western Precincts of Baltimore. You are Requested to meet as soon as may be and locate the square of Ground in the Western Precincts of Baltimore bounding on the North by Baltimore Street on the South by German Street on the East by Eutaw Street and on the West by Paca Street—

JOHN E. HOWARD

September 25th 1817.

Baltimore October 6th 1817

The W P Commissioners met Present

> Jno W. Berry Moses Hand William Jones

Made sundry admeasurements of Mulberry and Pearl Streets and the Square of ground contained on John Smiths plat— and the North'east and south east corner of Mulberry and Pearl Streets— agreeably to an application signed by George Peters and Leonard Pouder after which the Commissioners adjourned for the purpose of examining plats papers &c &c relative to the above—

(Ed.—For plat See Original Book.)

Baltimore October 7th 1817—

ESTABLISHMENT COL. JOHN E HOWARDS SQUARE OF GROUND BINDING ON MARKET PACA GERMAN & EUTAW STREETS.

The Commissioners met——

Present

Wm Krebs John W Berry Moses Hand William Jones Established John Eagers Howards Square of Ground bounded on the North by Market Street on the west by Paca Street on the South by German Street and on the east by Eutaw Street—

The North East Corner thereof is S 87½° W. 82½ feet from the N. W Corner of Gallaghers Brick House on Baltimore and Running thence with the south side of Baltimore Street S 87½° W 301½ feet to Paca Street.

The said square Runs south on Eutaw Street and Paca Street 172 feet to German Street—

The South East Corner of said square is—— S 87½° W 81 feet 8 inches from a Brick shed which shed 2½ feet north of German——

J L Wampler Sy Jo Sumwalt Clk

Baltimore October 25th 1817

The Commissioners Met.

present Messrs.

John W Berry
Moses Hand
William Jones

Received and Read the following Application

Baltimore October 22nd 1817.

To the Commissioners of the Western Precincts of the City of Baltimore—

Gentlemen

We the Subscribers and proprietors of Lots on New Lane between Eutaw St and long Alley do most Respectfully solicit you to attend and Settle and Establish the lines thereof — by altering the former Corner on Eutaw Street has altered the Call of the leases we wish your Honours to grant your petitioner their Request as soon as may be practicable——

Signed

Ignatus Boarman Peter Klunck Anthony Lynch Also Same Day Received and Read the following applications
To the Western Precincts Commissioners

Gentlemen

The Subscribers proprietors of Ground on Ross Street on both sides from Biddle Street to Smith Street, or a lane so Calld running throug William McMechens Ground, Request to have the Boundaries established provided the Subscribers hereto Constitute a legal majority to call on you for such measures

Signed

Solomon Etting John Lord
Michael Riddlemoser Michael Kraft
Iguatus Boarman Wm McMechen
John Walsh Saml P. Walker ,
Michael Marek James Martin

Baltimore Oct 30th 1817

Western Precincts Commissioners

We the Subscribers Request to have the Line between George Poe and Michael Riddlemoser established from the Turnpike Road to Ross Street at the same time the Boundary lines of Ross Street are established——

Signed

Edward Chaisty his
Michael Riddlemoser
Edward Ward mark
Robert White Neal Dongherty
Z Dmmigan Ignatus Boarman

Received the following Application

Oct 25th 1817

To the Western Precincts Commissioners

Gentlemen

I Request that you will Establish the Boundary Lines of a Lot of Ground leased by Martin Eichelberger to Horatio Berry and by him to John W Berry, Situated on Market Street extended West of Union Street as soon as may be convenient—

Respectfully John W Berry

Baltimore 4th October 1817

Received and Read an application for the alteration of the pavement of Gravel ally and Saint pauls Lane in such a manner that gravel ally may carry off its own water throug and across Saint pauls Lane

Upon examination it appeared that the application above alluded to could not be Complied with untill Gravel alley was condemn through to another alley westwad of St Pauls Lanc Consequently deferred.

Jo Sumwalt Clk

Baltimore Nov. 9th 1817-

Lines of Ross Street from Biddle to Smith Street and the Division Line Michael Riddlemoser and George Poe, On Reisters Road and Ross St.

The Commissioners Met

Present

William Krebs Moses Hand John W Berry William Jones

Established the Eastern Intersection of Ross and Biddle Streets N. 43¹2 E. 39³4 feet from Michael Krafts Brick house on Biddle Street thence North 43¹4 W. 25¹½ ps to Michael Riddlemosers Lot

The beginning of Michael Riddlemosers Lot on the turnpike Road as per his title paper begins S 43½ W. 3 feet 2 Inches from Jacob Hemmils Brick house meeting a point of 4 inches eastward from the Western Corner of said House

Adjourned to the 25th Inst

Nov. 25th 1847

Commissioners Met

Present as above

Established the N. E. side of Ross Street near to Smith Street which is S. W. 4 tenths of a perch from Kennedy Longs Gardeners House (a frame building) at a Locust tree.

Ross Street is Sixty Six feet wide and is hereby Condemned as a public Highway——

J L WAMPLER Sy Jo Sumwalt Clk

Baltimore November 11th 1817

The Western Precincts Streets Commissioners met agreeably to public notice for the purpose of Establishing the Lots on the South side of new Lane between Eutaw Street and Long Alley—In consequence of the houses on said lane, their Locations differ from the Title papers

Therefore we the Subscribers owners of Lots as aforesaid do request that the Establishment be made according to the plat annext which is agreeably to the buildings, as now Elected and do request that this Instrument of Writing be recorded in the said precincts office to perpetuate our boundaries

Signed

Ignatius Boarman Peter Klunk Anthony Lynch Josiah Reihm Conrad Eberhart Benedick Funck

> J L WAMPLER Sy Jo Sumwalt Clk

(Ed.—For plat See Original Book.)

Baltimore Novr. 12th 1817—

ESTABLISHMENT LINES OF JNO W. BERRY'S LOT ON MARKET STREET EXTENDED.

The W. P. Commissioners Met

Present

Wm. Krebs M. Hand Wm. Jones

Established the Division Line between Martin Eichelberger as per Deed from Dan'l Deady dated December 7th 1795 and Daniel Deady as per deed from Martin Eichelberger dated Dec 9th 1795

On Baltimore Street extended west of Green Street which by sundry admeasurements is found to be at the western end of John W Berry's brick house on Baltimore Street being the North West Corner thereof and Running thence at right angle to Baltimore Street to German Street From the aforesaid Corner of J. W. Berrys brick house ran west with the south side of Baltimore Street in front of Horatios and John W Berry Lot, (formerly Andrew Grub's Lot first Lesser) sixty feet—then at right angle to Baltimore Street south to the North side of German Street meeting a point at the end of the second (two Lines drawn as follows videlicit:

From the Center of a Boundary Stone Standing on German Street at the end of the fifth Line of a Tract of Land Calld Lunns Lot from said Stone north at Right angle to Baltimore Street to the north side of German Street, then with the North side of German Street- West One Hundred and twenty Six feet

Signed

J L WAMPLER Sy Jo SUMWALT CIK

The foregoing Establishment is the last act of the Commissioners of the Precincts of Baltimore west of Jones' Falls relative to the establishment of Lines— Grades &c.

Jo Sumwalt Clk W P C. November 12th 1817—



INDEX.

Λ .	NAME. PAGE.
NAME, PAGE.	Asquith St., plat of, clerk to
Accounts examined 28	procare 41
" referees to settle 38	Sumpson's for on, 55
Act appointing Eastern Pre-	" " and York road in-
cinct Commissioners vii	tersection42,43
Act appointing Western Pre-	
cinct Commissioners111-116	В.
Act transferring powers of	17,
	D. I. O
Precinct Commissioners viii	Back St. and Cross St., inter-
Adreon, Geo 19	section of, estab-
Albright, John—lot 226	lished
Alcock, Wm.—house 221	" petition for, and lines
Alley between Fayette & Bal	of, lol near225, 227
timore Sts. & east of	Baker, Jas
Green St., grade of 175	Baltimore College252
" east from and parallel	" & Frederick Town
with Charles St., peti-	Turnpike Road,
tion to establish and	127, 165, 198
grade117, 118	" Reisterstown Turn-
" establishment 120	pike Road127, 164
	(See also Reisters-
from animetry set, to	
Chappel Alley, petition	town Turnpike
to pave and condemn, 191	Road.)
" from Saratoga St. to	" Entaw, German &
Louisiana Ave., grade, 158	Paca Sts. lots 270
" running east & west be-	" St. (See Market
tween Mulberry and	St.)
Franklin Streets, and	
	" Water Co 256
from North St. to La-	Water Co. S Mill 202
rews Alley, grade 162	Bandell, Michael 20
" small4, 37	Bayly, Elisha T.—lot, 187, 191, 200
" twenty feet, petition to	" Geo W 230
grade	Beatty, James249, 254
Alrick, Harmanions77, 80, 81, 84	Berry, Iloratio—lot, establish-
" " Inouse 45	ment of lines, 275
Appropriation from Legisla-	Berry, Horatio, petition for
ture 213	lines of lot 272
Armstrong, Jas. Jr., brick	" John W150, 171,
house 237	179, 182, 211, 249
" Thos.—lot192,	" "—brick house, 275
194, 198, 209	" "—lot, lines es-
	tablished 274
Asquith Addition	
5 *C 6 , 107, 117, 22, 1717,	rot, petition
41, 59, 87	for lines 272
" " a street east of 34	Biddle St. & George St. inter-
" grade43, 44, 45, 62	section 221
" " altered 59	" " & Price St. inter-
" paving . 33, 34, 46,	section 260
52, 57, 64, 65, 68	" " & Ross St. inter-
	section 266
perition to grade,	
level, pave, es-	Blue Ball Hills30, 31, 91
tablish and con-	Boelime, Chas
demn 31	Bond, Benjamin 71

NAME. PAGE.	NAME. PAGE.
Bottle Alley 181	Charles St., petition to grade
Boulden, Jehu 1	and extend 250
Bowers, Martin 31	Charles St. (Fremont Ave.). 214
	Chase St., petition to lay out, 250
Bridge St2, 10, 14, 16, 17,	Chatsworth 164
60, 100, 101, 105	" St., grade and con-
" " establishment 97	demned 169
" " grade91, 93, 98, 104	Cheny's Alley 190
" " grading and paving	Cherry Alley, grade and con-
petition 82	demned 169
paving	paving petition, 204
Brison, Nathan G.—house 18	Chimney Sweep Districts 213
Britton St	" rules 196
" " alterations 47	" " superintend-
" " petition to grade,	ents36,
pave and con-	37, 41, 42, 70, 78, 189, 212,
	213, 217, 252
" " paving40, 46, 64	Cider Alley and Paca St. in-
Brow of Gallows 30	tersection
Brown, Solomon27, 31	City Commissioners. 4, 7, 10, 40, 50
Buckhanan, Mr 37	" limits3, 4, 31, 40, 89, 193
Bull, Jarett—lot226, 227	" lines from Roman Cath-
" brick house 228	olic Church to City
Burke, Nicholas32, 39, 71	Spring, petition for, 155
Burying Grounds—	establishment 156
	" lines from City Spring
Dunkert 188	to Jones Town 175
	" Spring157, 175
(1	Clerk, accounts examined 28
C.	" appointed39, 71, 117, 217
	" appointed39, 71, 117, 217
Calvert St. condenmed 253	" appointed39, 71, 117, 217 " bond32, 119, 183, 229
	" appointed39, 71, 117, 217 " bond32, 119, 183, 229 " qualifies1, 29, 32,
Calvert St. condenmed 253	" appointed39, 71, 117, 217 " bond32, 119, 183, 229 " qualifies1, 29, 32, 118, 185, 229, 253
Calvert St. condenmed 253 " grade145, 247, 252, 177	" appointed39, 71, 117, 217 " bond32, 119, 183, 229 " qualifies1, 29, 32, " 118, 185, 229, 253 " resigns32
Calvert St. condenmed 253 " " grade145,	" appointed39, 71, 117, 217 " bond32, 119, 183, 229 " qualifies1, 29, 32, " 118, 185, 229, 253 " resigns32 Clover, Wm138
Calvert St. condenmed 253 " " grade145,	" appointed
Calvert St. condenmed 253 " " grade145. 247, 252, 177 " " notice 143 " grading petition. 142, 247, 251, 256	" appointed
Calvert St. condenned	" appointed
Calvert St. condenmed	" appointed 39, 71, 117, 217 " bond 32, 119, 183, 229 " qualifies 1, 29, 32, " resigns 32 Clover, Wm 138 Coales Harbour 24 Cole, Mrs 40 Collector 32, 39, 71, 105, 213 Commissioners—
Calvert St. condenmed	" appointed 39, 71, 117, 217 " bond 32, 119, 183, 229 " qualifies 1, 29, 32,
Calvert St. condenmed	" appointed 39, 71, 117, 217 " bond 32, 119, 183, 229 " qualifies 1, 29, 32, " resigns 32 Clover, Wm 138 Coales Harbour 24 Cole, Mrs 40 Collector 32, 39, 71, 105, 213 Commissioners—
Calvert St. condenmed	" appointed 39, 71, 117, 217 " bond 32, 119, 183, 229 " qualifies 1, 29, 32,
Calvert St. condenmed	" appointed39, 71, 117, 217 " bond32, 119, 183, 229 " qualifies1, 29, 32,
Calvert St. condenmed	" appointed39, 71, 117, 217 " bond32, 119, 183, 229 " qualifies1, 29, 32, " resigns32 Clover, Wm138 Coales Harbour24 Cole, Mrs40 Collector32, 39, 71, 105, 213 Commissioners— (See City Commissioners, Eastern Precinct Commissioners, Western Precinct Commissioners, 8 p.e.c.i.a.1
Calvert St. condenmed	" appointed39, 71, 117, 217 " bond32, 119, 183, 229 " qualifies1, 29, 32, " resigns32 Clover, Wm138 Coales Harbour24 Cole, Mrs
Calvert St. condenmed	" appointed39, 71, 117, 217 " bond32, 119, 183, 229 " qualifies1, 29, 32, " resigns32 Clover, Wm138 Coales Harbour24 Cole, Mrs40 Collector32, 39, 71, 105, 213 Commissioners— (See City Commissioners, Eastern Precinct Commissioners, Western Precinct Commissioners, S p e c i a 1 Commissioners, 5 Commissioners of Review on
Calvert St. condenmed	" appointed39, 71, 117, 217 " bond32, 119, 183, 229 " qualifies1, 29, 32, " resigns32 Clover, Wm138 Coales Harbour24 Cole, Mrs40 Collector32, 39, 71, 105, 213 Commissioners— (See City Commissioners, Eastern Precinct Commissioners, Western Precinct Commissioners, S p e c i a 1 Commissioners of Review on Cove St. Establishment
Calvert St. condenmed	" appointed39, 71, 117, 217 " bond32, 119, 183, 229 " qualifies1, 29, 32,
Calvert St. condenmed	" appointed39, 71, 117, 217 " bond32, 119, 183, 229 " qualifies1, 29, 32,
Calvert St. condenmed	" appointed39, 71, 117, 217 " bond32, 119, 183, 229 " qualifies1, 29, 32, " resigns32 Clover, Wm138 Coales Harbour24 Cole, Mrs40 Collector32, 39, 71, 105, 213 Commissioners— (See City Commissioners, Eastern Precinct Commissioners, Western Precinct Commissioners, S p e c i a 1 Commissioners of Review on Cove St. Establishment 166, 167, 168 Coun, Dan'l1, 85, 87 " St. establishment 83
Calvert St. condenmed	" appointed39, 71, 117, 217 " bond32, 119, 183, 229 " qualifies1, 29, 32,
Calvert St. condenmed	" appointed39, 71, 117, 217 " bond32, 119, 183, 229 " qualifies1, 29, 32,
Calvert St. condenmed	" appointed39, 71, 117, 217 " bond32, 119, 183, 229 " qualifies1, 29, 32,
Calvert St. condenmed	" appointed39, 71, 117, 217 " bond32, 119, 183, 229 " qualifies1, 29, 32, " resigns32 Clover, Wm138 Coales Harbour24 Cole, Mrs
Calvert St. condenmed	" appointed39, 71, 117, 217 " bond32, 119, 183, 229 " qualifies1, 29, 32,
Calvert St. condenmed	" appointed39, 71, 117, 217 " bond32, 119, 183, 229 " qualifies1, 29, 32,
Calvert St. condenmed	" appointed39, 71, 117, 217 " bond32, 119, 183, 229 " qualifies1, 29, 32,
Calvert St. condenmed	" appointed39, 71, 117, 217 " bond32, 119, 183, 229 " qualifies1, 29, 32,
Calvert St. condenmed	" appointed39, 71, 117, 217 " bond32, 119, 183, 229 " qualifies1, 29, 32,

NAME, PAGE.	NAME. PAGE.
Cove St. establishment, pro-	Establishments—
test against 166	Berry, J. W., lines of lot., 274
" " establiishment, Com-	Bridge St., from near For-
missioners of Re-	rest St. to Britton St 97
view166, 167, 168	Calvert & St. Paul Sts. in-
" grade 104	tersection
grade notice 100	Charles St
" " petition 152 Cove, Franklin, Pearl & Mul-	Cider Alley & Eutaw Sts.
berry Sts., petition to grade	intersection
and fix courses of streets	Cider Alley & Paca St. in- tersection
inclosed by the above 151	City lines from R. C.
Cove St., width162, 165	Church to City Spring 156
" or Newington	City lines from City Spring
Road 153	to Jones Town 175
Cross & Back Sts. intersec-	Conn St 83
tion257, 258	Cove St 164
" St. condemmed 257	" " protest166, 167, 168
Croxall, John 213	Eutaw St. & Cider Alley in-
*	tersection 100
D.	& Frankin Sts.
Delet Androre Let 970	intersection 228
Dalck, Andrew—lot 256 " —slaughter	" " & Lombard Sts. intersection 159
house 257	" & New Lane in-
Davids Fancy, lines of lot in, 225	tersection 186
" lot. lines of	" " & Saratoga Sts.
Davis, John117, 150, 179, 182	intersection 186
Deady, Dan'l—lot 274	Ferry Point Road243, 245
Denmead, Adam	Franklin & Eutaw St. in-
Dew, Jas. C	tersection
Dickerson, Gedian 40	George St
Dobler, John M.—brick house, 9	George St. & Reisterstown
Donaldson, J. J.—lot 209	Turnpike Road intersec-
Dorsey, Owen	tion
Dunkert Burial Ground 188	Georgetown Road or Washington St 161
Е.	ington St 161 Green St., Union St. and
12,	Reisterstown Turnpike
Eastern Precinct Commis-	Road junction 153
sioners, 1, 29, 30, 31,	Jefferson St 177
32, 71, 92, 93	Lexington St 223
Act Appointing vii	Lexington, Union, Pearl &
Office	Saratoga St.—lots 209
No Provision for Elec-	Liberty St 23
tion	Lombard & Eutaw Sts. in-
Powers Transferred viii	tersection
East St	Long Alley & New Lane intersection 187
Eden St	tersection
Eichelberger, Martin—lot	Lums Lot Lane 210
	McElderry St 22
Elbow Lane	Market St.—lot 274
Elverson, Mr.—brick house, 45	Mulberry & Union St.—cor-
Establishments—	ner
Alley east from and paral-	New Lane & Eutaw St 180
lel with Charles St 120	" " & Long Alley 187
Back & Cross Sts. intersec-	Paca St. & Cider Alley 215
tion 257	Peach Alley & Pear St 232

NAME.	PAGE.	NAME.		PAGE.
Establishments—		Ferry I	'oint	Road establish-
Pearl St	127, 138	ment.	.237,	238, 239, 241, 243, 245
" " Lexington, U	nion	Fifteen:	feet, c	or Strawberry Al-
& Saratoga	ı St.—	ley		
lots	269	Finley,	E	
" " & Peach All	ey in-	Fitzgera	Hd. J	olm—lot 192,
tersection.	232			194, 198, 209
Reisterstown Turnpik	ke Road	6.6		" —Inouse 227
& George St. interse				
Reisterstown Turnpik	e Road,	Fleishal	l. An	thony—brick
Union & Green St	. junc-			215
tion		Foltz, A	W111	-lot 179
Riddlemoser's let				paving petition, 240
Ross St. lines				id 129
" " & Biddle St.				
section				rhouse 243
St. Paul & Calvert				ik note 33
tersection	236	Franklii		Agreement 220
Saratoga & Eutaw S		••		'athedral St. in-
tersection				ersection 242, 244
Sellman, Jonzee—lot		••		'harles St. inter-
Union St				ection242, 244
, Or cerring			50.	condemned
terstown			е т	169, 173, 248
pike Roa tion				Entaw St. inter- ection 228
" " & Mulberry				footway paving
	11 151			petition 234
Upton Court, Lots on		**	44	grade145, 169, 173
Warner, Geo.—lot		**		" notices
Washington St. or C				122, 142, 145, 153
town Road			**	" petitions,
Whiskey Alley				144, 220, 225
Eutaw St. grade1	22, 141, 143		**	located and con-
" & Cider Alley	inter-			demned 248
section		**		lots on 194, 195,
" & Franklin St.				209, 226, 228, 258, 261
section and le		4.5		ırl, Mulberry &
*	226, 228			ove Sts., petition
" German, Paca				grade all Sts.
timore Sts				nd tix corners of
& Donnard 208		Darren		ts, enclosed by 151
section		Frazer,		1
" & New Lane in tion		r renen		terations 47
" & Saratoga St.				ndemned 9
section		4.6		ablishment9, 23, 24
" Street, lots on.		++		ade
Ewald, John Hlot		**		ving
			* pe	tition
12		Friends	hip S	t
F.		**		establishments, 67
Fayette St. grade	1 19, 475	**	**	grade
" " grading po		**		paving84, 100
	26, 134, 218			. brick house 209
	tice	Fulton,	Wm.	brick house 9
	129, 138			

281

NAME.	PAGE.	NAME. PAGE.
	(3)	Grades
	G,	Green St
Gallows, Brow	of30,31	Greene St
		Hamilton St
Gebney's brick	house 257	Harford St
General Wayne		Holliday St
George St. & B:		Holland St
sec	tion 231	Howard St121, 262
" " esta	blishment 216	Hulls Alley 66
**	" petition	Larews Alley 178
	for 216	Lexington St 148
	le208, 238, 239	Liberty St
** ** **	petition 204	Lunns Lot Lane 203
** ** **	protest238, 239	McElderry St 7
	215	Market St264, 265
& 1	Reisterstown	Mill St
	oad intersec-	Nine feet Alley 26
	m 221	Old Joppa Road 89
Georgetown Roa	id or Washing-	Paca St100, 171, 174
	ton St	Peach Alley 173
	165, 181	Pearce St 173
66 86	grade 137	Pearl St(127, 138)
	" notice 130	Pearl St. (Davis St.) 179
	" petition	Peieirce St
	for., 130	Pine St
	width of 137	Pleasant St 124
German Reform	77, 80, 81, 84, 90	Richmond St
" St orm	ding petition. 204	Saratoga St
	Baltimore and	Schroeder St
	w St. lots 270	Spring St 1-19
Grades-		Twelve Feet Alley 203
	n Fayette and	Twenty Feet Alley 175, 237
	nore Sts. and	Union Lane
east c	of Green St 175	Union St 18
" from Sa	ıratoga to Lou-	Whiskey Alley 243
	. Ave 158	Grant. Peter
" running	g east & west	Gravel Alley, petition to change
	en Mulberry &	grade of
	din Sts. and	Green, Saml—lot
	North St. to	Green St
	vs Alley 162	" " grade
	$\dots, 43, 44, 45, 59, 62$	DCHHOIL
	rade altered 59	" paving16, 19, 26, 46
Colvert St	$\dots .91, 93, 98, 104$ $\dots .145, 177, 247, 252$	Greene St. extended 181 "grade and con-
Canyon St	1±0), 144, ±±4, ±0)00	demned 171
	s Alley 133	" " Lexington, Pearl
	y 203	and Saratoga St.
	St 169	lots 269
	169	" " Union St. & Reis-
	87	terstown Road,
Eden St		petition to estab-
	122, 141, 113	lish junction 153
Fayette St	149, 175	" " Union St. & Reis-
Franklin St	$\dots 145, 169, 173$	terstown Road
French St		junction estab-
	t63, 66, 87	tablishment 154
	(208, 238, 239)	Gross & White
Georgerown	Road 137	Grub, Andrew—lot

H.	NAME. PAGE.
	Jefferson St. grading and pav-
NAME. PAGE.	ing petition 202
Halls Addition 156	Johns, Hosea
Hamilton St. grade226, 262	Jones St 8
" " petition to grade	" Wm179, 211
and pave. 224, 259	Joppa Road. (See Old Joppa
	Road.)
Hand, Moses160, 170,	
179, 182, 249	Joyce, Wm 92
Hansoms Improvement 157	K.
" brick house 32	K.
	Police Taber beide boses 00
17, 18	Kelso, John—brick house 88
Harford Road, Old 31	Kenedy, John—house247, 252
" paving 40	Kenny, Thos
Harford St	Kipps Alley 76
congemneg 10	Kirb Stone20, 21, 44
grade, 9, 10	Kirk, T.—house
petition	Kitts, Barnet
Paving 12	Kraft, Geo.—brick house 273
W10H11 10	" Michael—house 266
Harris, J. F 119	Krebs, Michael 138
Heath, Mr 43	" Wm107, 150,
Hemmil, Jacob—brick house, 273	179, 182, 211, 249
High St 4	
" " pavement 8	L.
Hignatt, John 165	Lafferty. Wm.—lot 10
Hildt, John—house 258	Lammot, Daul
Holland St 89	Larews Alley grade 178
" grade62, 68	Law empowering Eastern Pre-
" " paving 65	cinct Commissioners
" " petition 58	Supplement to 35
Holliday St. grade 258	" , petition for Snpple-
" paving petition. 233	ment 105
Hollins St 45	Levy Court 106
Hookstown Road, lot on 243, 244	Lexington St. grade 148
" (See also	" " notice129, 138
Reisterstown Turnpike Road.)	" " petition
Hoss' lot	127, 134
Howard, Col. J. E.—square of	" " lines estab-
ground 270	lished 223
" J. E.—tavern171, 195	" paving petition,
" St. grade121, 262	200, 205
" " petition 268	" Pearl, Saratoga &
Halls Alley grade 66	Greene St. lots es-
" " petition 63	tablished 209
" Lane paving100, 101, 102	Liberty Alley, grade and pay-
" " petition 96	ing petition
Hussebaugh, John	Liberty St7, 23, 37, 72, 73,
	76, 87, 100
J.	" " establishment 23
	" " tilled up20, 28
Jackson St. condemned 44	" footways 57
" " petition to con-	" " grade20, 26
denin 40	" " lots
Jefferson St. condemned 45	" paving18, 26, 57
" petition to con-	" " petition 47
denn 40	Lindenberger, Geo137, 161, 181
" establishment 177	Little, Peter
" " grade 203	Loan, Paving13, 15, 16
grade	


NAME.	PAGE.	NAME. PAGI	÷.
Lombard St	. established and	Mary's Plains 19	S
	condemned 189	Maxeey's Lot	0
	footway paving	Methodist Episcopal Burying	()
	petition 241	Ground	
6.	grade172, 188	" " —lot 25	4
	185, 188	Mill St	
**	lot 259, 260	" " grade84, 88, 8	
44 46	paving petition, 205	" " grading petition73,	
	& New Lane inter-	75, 79, 8	
	tablished 187	" " paving85, 87, 8	
	ly—gardeners se273	Mitchell, Arthur	:9 :0
	-brick honse16,17	" Orchard 20	
	Hey establishment,	Mulberry St. establishment	
	120	petition269, 27	()
**	" grading peti-	" " footway paving, 25	
	tion117, 118,120	" " petition, 20	17
		grade147, 109,	. –
	vay paving46, 51 ng10, 26, 46	" 170, 173, 202, 23)+}
		129, 138, 151, 17	0
" " L	ane 216	" " grading petition.	
44 44	" establishment, 177	127. 13	34
	" grade 203	" paying petition,	
Lynch, John	—lot187. 191	199, 231, 240, 2-	FG.
		" & Pearl St. petition to establish corner, 18	20
	M.	" , Pearl, Franklin &	10
		Cove Sts. petition	
McAllister.	Margaret—lot	to grade and fix	
	187, 191	corners of streets	
)uncan—lot 28 Heirs ef 40)1
Meraderry.	Heirs ef	" & Union St. petition to establish corner, 1	20
	37, 58, 72, 87	" & Union St. estab-	167
**	" establishment. 22	lished 19)()
**	" tilled up 20		2:3
••	" grade 7		16
	" grading petition 2	Myers, Jacob—lot 1	SD
**	" paving18, 57, 70	N.	
**	" " petition, 15	. , ,	
McElderry.	Thos—brick house, 44	Necessity Alley	
**	" —estate CB. S4	Newington 1	3-4
McKeldin, .	Joseph—lot 179	" road. (See Cove St.)	
McKiiii, 30	hnlot	New Lane and Entaw St. in- tersection estab-	
maner, mar	" —brick honse.		86
	228	" & Long Alley in-	
	grade204, 265	tersection estab-	
56 66	" letter about, 265		57
46 46	grading petition 261 lot, petition for	" petition to estab- lish271, 2	7.1
	lines of 272		26
45 +6	Road (Fells		27
	Point 60		
** *6	(See also Balti-	North St. grade 1	
	more St.)	" " " notice 1	15


NAME. PAGE.	NAME. PAGE.
North St. grade petition 144	Pearl St. footway paving12, 245
" " protest 146	" " grade127, 138
" " referees report.	" grading notice126, 136
147	" " petition 124
" paving petition, 184	" " protest 131
Note on Franklin Bank 33	" " referees
	132, 133
0.	" Lexington, Union and
() 11 - 7 1 - 1 4 (P)	Saratoga St lots pe-
Oakley, John—lot	tition to establish 266
Office of Eastern Precinct	" lots established 269
Commissioners 1,71	" & Mulberry St. intersec-
" rent. (See Room Rent.)	tions, petition to es-
Old Harford Road 31	tablish189, 267
" " paving 40	" Mulberry, Cove & Frank-
Old Joppa Road2, 10, 16, 87, 90	lin Sts., petition to
514((((,,,,,,,,,,,,,,,,,,,,,,,,,,,,,,,,,	grade and establish
1000001011.1.110.110	streets, lanes and al-
petition to con-	leys within the said
deimi <u>1</u> 4	limits
" " repairs 51	" St. establishments169, 173
Old Public Road 97	" " paving petition 222
Old York Road, (See York	" " & Peach Alley inter-
Road.)	section establish-
Oneill, Arthur—house 263	ment 232
Orleans St. condemned, 45	" " & Peach Alley peti-
" petition to con-	tion to establish, 231
denm	Pearl St. (Davis St.) grade 179
grade	Pearce, W. L.—property 225
grading petition. 02	Pearce St. grade
Owens, Kennedy 157	
	Peierce St. grade 173
Owens, Kennedy 157 P.	Peierce St. grade
	Peierce St. grade. 173 Pennington, Henry. 29 Peter, Geohouse. 232
P.	Peierce St. grade
P. Paca, Baltimore, Entaw and	Peierce St. grade. 173 Pennington. Henry. 29 Peter, Geo.—house. 232 " "-lot. 189 " Henry—house. 238, 239
P. Paca, Baltimore, Entaw and German Sts. lots 270 " & Cider Alley intersection established 215	Peierce St. grade. 173 Pennington. Henry. 29 Peter, Geo.,house. 232 " —lot. 189 " Henry,house. 238, 239
P. Paca, Baltimore, Entaw and German 8ts, lots 270 " & Cider Alley intersec-	Peierce St. grade. 173 Pennington. Henry. 29 Peter. Geo.—house. 232 " "—lot. 189 " Henry—house. 238, 239 " "—lot. 221 Phillips. Wm.—house. 165 Pine St. grade. 147
P. Paca, Baltimore, Entaw and German Sts. lots 270 " & Cider Alley intersection established 215 " & Géorge St. intersection established 214	Peierce St. grade. 173 Pennington. Henry. 29 Peter. Geo.—house. 232 " "—lot. 189 " Henry—house. 238, 239 " "—lot. 221 Phillips. Wm.—house. 165 Pine St. grade. 147
P. Paca, Baltimore, Entaw and German 848, lots, 270 " & Cider Alley intersection established, 215 " & Géorge 81, intersection	Peierce St. grade. 173 Pennington. Henry. 29 Peter. Geo.—house. 232 " "—lot. 189 " Henry—house. 238, 239 " "—lot. 221 Phillips. Wm.—house. 165 Pine St. grade. 147
P. Paca, Baltimore, Entaw and German Sts. lots 270 " & Cider Alley intersection established 215 " & Géorge St. intersection established 214 " & Pratt St. intersection established 179	Peierce St, grade. 173 Pennington, Henry. 29 Peter, Geo.,—louse. 232 " "-lot. 189 " Henryhouse. 238, 239 " "-lot. 221 Phillips, Wm.—house. 165 Pine St, grade. 147 " " notice. 129, 138 " " " petition. 127, 134 Pitt St. 11, 31
P. Paca, Baltimore, Entaw and German Sts, lots 270 " & C'ider Alley intersection established 215 " & Géorge St, intersection established 214 " & Pratt St, intersection established 179 St, footway paving personal contents	Peierce St. grade. 173 Pennington. Henry. 29 Peter, Geo.—house. 232 " "—lot. 189 " Henry—house. 238, 239 " "—lot. 221 Phillips, Wm.—house 165 Pine St. grade. 147 " " " notice. 129, 138 " " " petition 127, 134
P. Paca, Baltimore, Entaw and German 848, lots 270 " & Cider Alley intersection established 215 " & Géorge 8t, intersection established 214 " & Pratt 8t, intersection established 179 " 8t, footway paving petition 242	Peierce St. grade. 173 Pennington, Henry. 29 Peter, Geo.,—house. 232 " "-lot. 189 " Henry.—house. 238, 239 " "-lot. 221 Phillips, Wm.—house. 165 Pine St. grade. 147 " " notice. 129, 138 " " " petition. 127, 134 Pitt St. 11, 31 Plat of Western Precincts, petition to anthorize making. 210
P. Paca, Baltimore, Entaw and German Sts, lots 270 " & Cider Alley intersection established 215 " & Géorge St, intersection established 214 " & Pratt St, intersection established 179 St, footway paving petition 242 " " grade	Peierce St, grade. 173 Pennington, Henry. 29 Peter, Geo.—house. 232 " "—lot. 189 " Henry—house. 238, 239 " "—lot. 221 Phillips, Wm.—house. 165 Pine St, grade. 147 " " " notice. 129, 138 " " " petition. 127, 134 Pitt St. 11, 31 Plat of Western Precincts, petition to authorize making. 210 Pleasant St, grade. 124
P. Paca, Baltimore, Entaw and German 8(8, lots, 270) " & Cider Alley intersection established 215 " & Géorge St. intersection established 214 " & Pratt St. intersection established 179 St. footway paving petition 242 " " grade 160, 171, 174 " " grading petition 219	Peierce St, grade. 173 Pennington, Henry. 29 Peter, Geo.,—house. 232 " "-lot. 189 " Henry.—house. 238, 239 " "-lot. 221 Phillips, Wm.—house. 165 Pine St, grade. 147 " " notice. 129, 138 " " " petition. 127, 134 Pitt St. 11, 31 Plat of Western Precincts, petition to authorize making, 210 Pleasant St, grade. 124 " " grading. 140
P. Paca, Baltimore, Entaw and German Sts, lots	Peierce St, grade. 173 Pennington, Henry. 29 Peter, Geo.,—house. 232 " "-lot. 189 " Henry.—house. 238, 239 " "-lot. 221 Phillips, Wm.—house. 165 Pine St, grade. 147 " " notice. 129, 138 " " " petition. 127, 134 Pitt St. 11, 31 Plat of Western Precincts, petition to anthorize making. 210 Pleasant St, grade. 124 " " grading. 140 " " grading. 140
P. Paca, Baltimore, Entaw and German Sts, lots	Peierce St, grade. 173 Pennington, Henry. 29 Peter, Geo.,—house. 232 " "-lot. 189 " Henry-house. 238, 239 " "-lot. 221 Phillips, Wm.—house. 165 Pine St, grade. 147 " " notice. 129, 138 " " " petition. 127, 134 Pitt St. 11, 31 Plat of Western Precincts, petition to anthorize making. 210 Pleasant St, grade. 124 " " grading. 140 " " notices. 140, 141
P. Paca, Baltimore, Entaw and German 848, lots 270 " & Cider Alley intersection established 215 " & Géorge 8t, intersection established 214 " & Pratt 8t, intersection established 179 " 8t, footway paving petition 242 " " grade 160, 171, 174 " " grading petition 219 " " lot 214, 215 Park Lane grade 100, 138	Peierce St, grade 173 Pennington, Henry 29 Peter, Geo.—house 232 " "—lot 189 " Henry—house 238, 239 " "—lot 221 Phillips, Wm.—house 165 Pine St, grade 147 " " notice 129, 138 " " " petition 127, 134 Pitt St 11, 31 Plat of Western Precincts, petition to anthorize making, 210 Pleasant St, grade 124 " " grading 140 " " notices 140, 141 " " petition 140, 141
P. Paca, Baltimore, Entaw and German 848, lots 270 " & Cider Alley intersection established 215 " & Géorge 8t, intersection established 214 " & Pratt 8t, intersection established 179 " 8t, footway paving petition 242 " " grade 100, 171, 174 " " grading petition 219 " " tot 214, 215 Park Lane grade 149 " " " notice 129, 138 " " petition 134	Peierce St, grade. 173 Pennington, Henry. 29 Peter, Geo.—house. 232 " "—lot. 189 " Henry—house. 238, 239 " "—lot. 221 Phillips, Wm.—house. 165 Pine St, grade. 147 " " " notice. 129, 138 " " " petition. 127, 134 Pit St. 11, 31 Plat of Western Precinets, petition to anthorize making. 210 Pleasant St, grade. 124 " " grading. 140 " " notices. 140, 141 " " petition. 123, 126
P. Paca, Baltimore, Entaw and German Sts, lots	Peierce St. grade. 173 Pennington. Henry. 29 Peter, Geo.—house. 232 " "—lot. 189 " Henry—house. 238, 239 " "—lot. 221 Phillips, Wm.—house. 165 Pine St. grade. 147 " " notice. 129, 138 " " petition. 127, 134 Pitt St. 11, 31 Plat of Western Precincts, petition to anthorize making, 210 Pleasant St. grade. 124 " " grading 140 " " notices. 140, 141 " " petition. 123, 126 " " width of 124
P. Paca, Baltimore, Entaw and German Sts, lots	Peierce St, grade. 173 Pennington, Henry. 29 Peter, Geo.—house. 232 " "-lot. 189 " Henry—house. 238, 239 " "-lot. 221 Phillips, Wm.—house. 165 Pine St, grade. 147 " " notice. 129, 138 " " " petition. 127, 134 Pitt St. 11, 31 Plat of Western Precincts, petition to authorize making, 210 Pleasant St, grade. 124 " " grading 140 " " notices. 140, 141 " " petition. 123, 126 " " width of. 124 Poe, Geo. = lot, lines of estab-
P. Paca, Baltimore, Entaw and German Sts, lots	Peierce St, grade 173 Pennington, Henry 29 Peter, Geo.—house 232 " "—lot 189 " Henry—house 238, 239 " "—lot 221 Phillips, Wm.—house 165 Pine St, grade 147 " " notice 129, 138 " " petition 127, 134 Pitt St 11, 31 Plat of Western Precincts, petition to anthorize making 210 Pleasant St, grade 124 " " grading 140 " " petition 123, 126 " " width of 124 Poe, Geo.=lot, lines of established 273
P. Paca, Baltimore, Entaw and German 848, lots	Peierce St, grade. 173 Pennington, Henry. 29 Peter, Geo.—house. 232 " "—lot. 189 " Henry—house. 238, 239 " "—lot. 221 Phillips, Wm.—house. 165 Pine St, grade. 147 " " " notice. 129, 138 " " " petition. 127, 134 Pitt St. 11, 31 Plat of Western Precinets, petition to anthorize making. 240 " " grading. 140 " " grading. 140 " " petition. 123, 126 " " width of. 124 Poe, Geo. = lot, lines of established. 273 " " petition for
P. Paca, Baltimore, Entaw and German Sts, lots	Peierce St, grade. 173 Pennington, Henry. 29 Peter, Geo.—house. 232 " "—lot. 189 " Henry—house. 238, 239 " "—lot. 221 Phillips, Wm.—house. 165 Pine St, grade. 147 " " " notice. 129, 138 " " " petition. 127, 134 Pit St. 11, 31 Plat of Western Precinets, petition to anthorize making. 210 Pleasant St, grade. 124 " " grading. 140 " " grading. 140 " " grading. 140 " " petition. 123 " " width of. 124 Poe, Geo. = lot, lines of established. 273 " " petition for lines of. 272
P. Paca, Baltimore, Entaw and German Sts, lots	Peierce St. grade. 173 Pennington. Henry. 29 Peter, Geo.—house. 232 " "—lot. 189 " Henry—house. 238, 239 " "—lot. 221 Phillips, Wm.—house. 165 Pine St. grade. 147 " " notice. 129, 138 " " petition. 127, 134 Pitt St. 11, 31 Plat of Western Precincts, petition to authorize making, 210 Pleasant St. grade. 124 " " grading 140 " " notices. 124 " " grading 140 " " petition. 127, 134 Pice, Geo.—lot, lines of established. 273 " " petition for lines of . 272 Poorhouse. 121
P. Paca, Baltimore, Entaw and German Sts, lots	Peierce St, grade 173 Pennington, Henry 29 Peter, Geo.—house 232 " "—lot 189 " Henry—house 238, 239 " "—lot 221 Phillips, Wm.—house 165 Pine St, grade 147 " " notice 129, 138 " " " petition 127, 134 Pitt St 11, 31 Plat of Western Precincts, petition to anthorize making 210 Pleasant St, grade 124 " " grading 140 " " grading 140 " " petition 123 " " width of 124 Poe, Geo.—lot, lines of established 273 " " petition for 1ines of Poorhouse 121 Potter St 7, 15, 22, 36, 37, 73, 87
P. Paca, Baltimore, Entaw and German Sts, lots	Peierce St, grade 173 Pennington, Henry 29 Peter, Geo.—house 232 " "—lot 189 " Henry—house 238, 239 " "—lot 221 Phillips, Wm.—house 165 Pine St, grade 147 " " notice 129, 138 " " " petition 127, 134 Pitt St 11, 31 Plat of Western Precincts, petition to authorize making 210 Pleasant St, grade 124 " " grading 140 " " petition 123 " " width of 124 " " width of 124 Poe Geo.= lot, lines of established 273 " " petition for 11 " " petition for 11 " " petition for 272 Poorhouse 121 Potter St. 7, 15, 22, 36, 37, 73, 87 " " Alley near (See
P. Paca, Baltimore, Entaw and German Sts, lots	Peierce St, grade 173 Pennington, Henry 29 Peter, Geo.—house 232 " "—lot 189 " Henry—house 238, 239 " "—lot 221 Phillips, Wm.—house 165 Pine St, grade 147 " " notice 129, 138 " " " petition 127, 134 Pitt St 11, 31 Plat of Western Precincts, petition to anthorize making 210 Pleasant St, grade 124 " " grading 140 " " grading 140 " " petition 123 " " width of 124 Poe, Geo.—lot, lines of established 273 " " petition for 1ines of Poorhouse 121 Potter St 7, 15, 22, 36, 37, 73, 87

NAME. PAGE.	NAME. PAGE.
Potter St. footway paving. 46, 51	Riddlemoser, Geo. lot272, 273
" " grade3, <u>1</u>	Ridgely's Addition
" paving5, 10, 13, 15	Carriage Road 181
Powell, Wm	(101109101, 100, 101
Pratt St. & Eutaw N. E. In-	" Delight194, 198, 226
tersection establish-	Roache, Jos
ment 179	Road west of Hospital 14
" lots259, 260	Rogers, John H.—ground 181
Precinct Commissioners. (See	Room rent
Eastern Precinct Commis-	Ross & Biddle Sts. intersec-
sioners or Western Precinct	tion_established 266
Commissioners.	Ross St. lines established 273
Price & Biddle Sts. intersec-	" " petition to establish, 272
tion	Rusk, David
" Hezekialı	
Property Owners, (See Pumps.)	
Public Road, Old 97	8.
Pumps on Asquith St53, 54	
" " Briton St 103	St. Paul's Lane grade172,
" " Eden St81, 86, 87	187, 193
" " Falls St 60	" " grading 193
" " Green St37, 40	" " petition to
" " Harford St 57	grade185,
" " Liberty St38, 39	192, 211, 273
" " Liberty St. (Old	St. Paul & Calvert Sts. inter-
Town)35, 36,	section established 236
43, 52, 89 " Mill 84 (20, 71)	St. Paul & Calvert Sts. inter-
MIII St	section, petition to establish,
" Fotter St31, 32, 30	205
" Union St	Sands, John—Jot 225
Cpton 8095, 98, 99	Saratoga & Eutaw Sts. inter-
TOTA ROUGH 94	section established 186
Pnmptax 41	Saratoga, Greene, Pearl and Lexington St. lots
R.	established 269
IV.	" St. grade 148
Raborg, Christopher 149	" notices
Reisterstown Turnpike Road	129, 138
and George St. intersection	" " petitiou
established	127, 134
Reisterstown Turnpike Road.	" paying petition 233
lines of lot on	" " width of 123
established 214	Schann, Nicholas lot 216
" petition to es-	Schroeder St. grade 173
tablish lines of	Schunk, John29, 31, 71
lot 243	Schwartzauer, Daniel lot
" Union & Green	192, 194, 198, 209, 255
St. intersection	" Philip lot on
established 151	road to Fort
" notice of estab-	McHenry 246
lishment 153	Sellman's Alley grade 253
" petition to es-	" " petition, 251
tablish 153	Sellman, Jonzee dot215, 216
" (See also Hooks-	Sewer near French St 50
town Road.)	Shamburg, Henry Tot214, 215
Reservoir	Short Alley petition to grade, 155
Richardson, Robert R 179	" to pave
Richmond St. grade 263	foot pavements 224
" " petition to grade 259	Simpson's lot in Asquith St 39 Sinclair, Robt 150

NAME. PAGE.	NAME, PAGE.
Sitzler, Philip—lot near Back	Union Street lots266, 269
St	" & Mulberry St. inter-
Slye, Misses—house 9	section established 190
Smith, John—plat 270	" petition to 189
" John M2, 29, 31, 71	" Street paving4.17.
" Moses G36, 37, 42	46, 51
Spring St. grade	t pton Court, lot on estab- lished— 255
" " notices129, 138 " petitions, 127, 134	118Heq = 255
Sterling, James	
Strawberry Alley or Fifteen	W.
feet alley11, 133	W.
Street laid out by Simpson 44	Wallis, Wm32, 71
Sumwalt, Joseph183, 185	Ward, Patrick 40
Superintendant of Chimney	Warner, Geo 182, 211, 249
Sweeps.36, 37, 212, 213, 217, 252	" —brick stable 227
Surveyor	" —lot225, 226
	Washington St. or Georgetown
Т.	Road165,
	181, 227
Tannock, Mrs.—brick house, 22	establishment, 161
Todds Range 156	" " grade 137 " " notice 130
Turner, Alex	" " petition 130
Twelve Feet Alley grade 203	" lots on225, 226
Twenty Feet Alley (or Union	" " width 137
Alley)	Water Company
Twenty Foot Alley grade 937	" " mill 252
" " " peti-	Watercourse in Union Lane 32
fion 235	Wayne, General—Inn 216
" " paving peti-	Welsh, Adam161, 182, 218, 249
tion 231	Western Precinct Commissioners117, 150, 151, 160,
	170, 171, 179, 182, 183.
ť.	212. 214. 215. 217. 249.
	250, 254
Union Alleg (or twenty feet	Western Precinct Commis-
Alley)	sioners, Act appointing111-116
" Lane grade 136	Western Precinct Commis-
HOURE120, 102	sioners' powers trans-
" " petition 128 " lot on 256	ferredviii Western Precinct Market
" paying petition. 232	House Commissioners 182
" " width of 132, 136	Western Precinct plat, peti-
" Street4, 9, 10, 16, 37,	tion to authorize making 210
59, 61, 74, 87	Wheeler, Thos brick house. 9
" establishment., 17	- Whiskey Alley establishment, 190
" " footways filled	" establish, peti-
up 21	tion to 188
" " grade 18 " " petition 13	" " grade 243 " " petition, 241
" Green St. & Reisters-	Williams, Sam'l
town Turnpike Road	" Susan- house 237
junction established, 154	Williamson, David191, 198, 249
" notice of establish-	Wilson, Jacob
ment 153	" James29, 32
" petition to establish., 453	

		Υ.	NAME.	PAGE.
NAM	iE.	PAGE.	York Road paving	70
York	Roa	td8, 30, 40	Younger, James	
**	6.6	alterations 47		
+4	* *	Co 8	Z.	
6.6	6.6	Old & Asquith St.		
		intersection42, 43	Zollickoffer, Mrs77,	80, 81









UNIVERSITY OF CALIFORNIA LIBRARY

Los Angeles

This book is DUE on the last date stamped below.

Form L9-Series 4939	
rorm Ly-Series 4939	

A 001 402 670 2

