


Rev. Wilmer Coffman



PUBLIC HEALTH LIBRARY



Digitized by the Internet Archive in 2008 with funding from Microsoft Corporation

# REPORT

TO THE

# HEALTH COMMITTEE

OF THE

BOROUGH OF LIVERPOOL,

ON THE

SEWERAGE, PAVING, CLEANSING,

AND OTHER WORKS,

UNDER THE

Sanitary Act, from 1856 to 1862 inclusive.

ΒY

JAMES NEWLANDS, C.E.,

BOROUGH ENGINEER,

Focal Surbenor under the Sanitary Act.

ORDERED BY THE HEALTH COMMITTEE TO BE PRINTED.



LIVERPOOL:
HENRY GREENWOOD, PRINTER, 32, CASTLE STREET.
1863.

Re Chimer Coloman

GALLEORNIA

limiv of California

TO THE

# CHAIRMAN OF THE HEALTH COMMITTEE

OF THE


## BOROUGH OF LIVERPOOL,

SIR.

I beg to lay before you a Report of the various Works in my department, done under the direction of the Health Committee during the last six years. For the sake of succinctness and facility of reference I have arranged the matters, where possible, in a tabular form, reserving remarks for such works only as by their magnitude, or the benefits derived from them, or by their being somewhat out of the common way, appear to claim particular notice.

#### SEWERAGE AND DRAINAGE.

The first statement in the series is a list of sewers constructed since February, 1856. The sewers are classified according to their dimensions, and the length and cost of each are given. In these six years the enormous length of 58 miles 7963 yards of sewers has



been constructed at a cost of £127,153 19s. 2d. as shown in the following summary:—

		LIVERP	00L.		KIRKDALE.					Everton.			
	Miles.	Yards.	Cost.		Miles.	Yards.	Cost		Miles.	Yards.	Cost.		
1856 1857 1858 1859 1860 1861 1862	2 2 2 2 1 1	$\begin{array}{c} 7\frac{1}{2} \\ 668\frac{1}{3} \\ 834\frac{1}{15} \\ 513 \\ 1600\frac{1}{2} \\ 1245\frac{1}{2} \\ 1639\frac{1}{3} \end{array}$	£3028 17 3981 3 6297 7 3612 2 10062 18 3886 9 10791 17	11 6 4 9	1	554 14715 7995 9866 12936 15886 6345	£451 10 2921 14 824 2 2102 14 1717 3 2532 2 2031 17	8 6 8 6	2 2 3 4 2 1	138 2208 10948 1172 1466 9906 15778	£2626 6 2647 16 6625 10 11614 1 7175 5 4035 13 2187 17	2 7 9 0	
1002	15	$\frac{1039\overline{3}}{1228\overline{7}_{2}}$	£41660 17		5	287		10	17	12551	$\frac{2167}{36912}$ 13		

	WES	T DERBY.		Тохт	ETH PAR	ĸ.		TOTAL.			
Miles.	Yards.	Cost.	Miles.	Yards.	Co	st.	1	Miles.	Yards.	Cost.	
1 2 1	271\frac{1}{3} 37:\frac{1}{2} 1464\frac{1}{3} 1022\frac{1}{3} 666\frac{1}{2} 376\frac{1}{6}	£1530 8 2934 2 5402 17 1258 15 1003 5 3491 10	2 2 1 1	675 8985 3285 96 ½ 12916 5833	£2758 38-7 3601 2536 3589 428 606	13 17 10 17 6	1	7 11 10 9 8 5	15212 11215 100172 1134 103715 12632 61	£10,396 0 7 16,352 10 7 22,751 15 5 21,124 4 4 23,548 10 10 14,374 1 8	
8	859 <del>1</del> 1512‡	298S 15 £18609 14	 11	575\frac{1}{3}	£173×9	7	10	$\frac{5}{58}$	$\frac{6\frac{1}{6}}{796\frac{3}{4}}$	$\begin{array}{ c c c c c c c c c c c c c c c c c c c$	

During the same period the Health Committee have constructed 30 miles 1,195% yards of courts and passage drains, of 12 and 9 inches diameter, at a cost of £26,453 1s. 6d., as shewn in detail in Table No. 2.

The total length of sewer made since 1847 is 115 miles  $774\frac{1}{3}$  yards.

Among the more important sewerage works made or completed since 1856 I may particularize those following, viz.:—

1st. The great chain of outlet sewer along the inland boundary of the Borough. The southern portion of this, comprising the Dingle outlet, was begun on the 20th August, 1849, and was carried on as the necessity arose to its terminus in Kensington, at the end of Beech-street, which was reached in November, 1858. This division of the outlet sewer has a total length of 3 miles 237 yards. The area of land within the Borough which can be drained into it is 3,780,000 superficial yards, and, if it were deemed advisable, it would afford an outlet for the drainage of 7,000,000 yards beyond

the Borough. The sewer is for 4,925 yards of its length 6 feet high and 4 feet wide, and for the remainder of its length 5 feet by 3 feet; its average depth below the surface is 29 feet 10 inches, its greatest depth is 51 feet 5 inches. Its worst gradient is 1 in 360; its steepest gradient 1 in 11. The total cost of the work was £14,389 10s. 10d.; its cost per lineal yard £2 12s. 2d.

The northern division of the outlet begins at the Dock Works at the west end of Vulcan-street. The outlet through Vulcan-street was made by Lord Derby at his own cost in 1852. From the east end of Vulcan-street the sewer was continued by the Health Committee, through Bank-hall and the Dingle in Kirkdale eastwards, to the Borough Boundary in Walton-lane, thence nearly along the line of the boundary to the south end of Belmont-road, and thence to the south end of Shiel-road in Kensington, opposite the terminus of the southern division. This point was reached in July, 1862. This division of the sewer has a total length of 3 miles 834% yards; its drainage area within the Borough is 3,784,700 yards, and beyond the Borough 1,734,000 yards. The sewer for 4,472 yards of its length is 5 feet high and 3 feet wide; for 952 yards it is 3 feet 9 inches high and 2 feet 3 inches wide; and for the remaining 360 yards it is 3 feet high and 1 foot 10 inches wide; its average depth is 26 feet below the surface, its greatest depth 59 feet; its worst gradient is 1 in 480, its steepest gradient is 1 in 42. The total cost of this division was £12,036 5s. 10d., its average cost £2 1s. 73d. per lineal yard.

2nd. The south relieving sewer for the Paradise-street district, a work most beneficial in its effects, was begun in July, 1857, and finished July, 1858. Its total length is 1,051 yards, it is 5 feet 6 inches high, and 4 feet wide; its average depth is 15 feet, its greatest depth 18 feet 9 inches; its lowest gradient 1 in 240, its steepest gradient 1 in 24. Although carried for a great part of its length along very narrow streets with high, old warehouses on both sides, and through bad ground, it was completed without accident and without the slightest damage to property. The total cost of this work was £2,798, its cost per lineal yard £2 13s.  $2\frac{5}{6}$ d.

3rd. The relieving sewers for St. George's and Prince's Basins The discharge of the sewage of the town into these Basins had long been complained of. It was animadverted on by Mr. Rennie, in

his Report on the Sewerage of Liverpool, so long ago as 1816, but no remedy for the evil was pointed out. The plan proposed in my Report of 1848 was approved of by the Health Committee, but many difficulties were encountered in carrying it out; the greatest being the want of an outlet on the Dock Estate. The work required to be a joint undertaking of the Health Committee and the Dock Board. After much negotiation the plans were referred to Mr. Hartley, who, in June, 1859, reported in favour of carrying out the work, verified the estimates, amounting to £12,540, and recommended the Dock Board to contribute towards the expense. chief obstacle being thus happily removed, the work was begun in August, 1859. In July, 1861, the south division was completed, since which date no sewage has been discharged into St. George's Basin-a fact of which even those who daily cross the Ferry seem to be unaware, as the flowing of sewage into that Basin is still frequently pointed out in the newspapers as the monster nuisance of Liverpool.

This south relieving sewer is 3 feet 9 inches high, and 2 feet 3 inches wide, it is  $638\frac{1}{3}$  yards long, its average depth below the surface 14 feet 8 inches, its greatest depth 17 feet 1 inch. Its gradient is the lowest of all the sewers, being 1 in 600. Its total cost was £2,233, its average cost per lineal yard £3 10s., nearly.

The north relieving sewer was begun in September, 1859, and finished in February, 1862. It is 5 feet high and 3 feet wide, and 2,650 yards long, its average depth is 20 feet 10 inches, its greatest depth is 29 feet, its lowest gradient is 1 in 300, its highest gradient 1 in 120. It cost altogether, with its branches connecting the old works, £10,158, or nearly £3 16s. 8d. per lineal yard. The estimated cost of both works, as has been stated, was £12,540, the actual cost was £12,381. Towards this amount the Dock Board paid £3,098.

The old connections with the Basins are still retained, and arranged to act as bye-washes for the new sewers in the event of an excessive rain fall.

4th. Netherfield-road North. This sewer is 3 feet 9 inches high, and 2 feet 3 inches wide, and 1,014 yards long. It is formed in solid rock; its average depth is 20 feet; its total cost was £1,417; its cost per yard £1 7s. 11d. It was begun February 16, 1857, and finished December 24, 1857.

5th. St. George's-hill, Everton-terrace, and Waterhouse-lane. This sewer is 641·1 yards long; its height is 3 feet, its width 1 foot 10 inches; it is formed in solid rock; its average depth is 17 feet 2 inches; it cost £966 5s. 1d., or £1 10s. 2d. per yard. These two sewers, Nos. 4 and 6, form part of the series of relieving sewers for Great Homer-street, afterwards mentioned.

6th. The great sewer first projected by Mr. Rennie in 1816, as a boundary sewer for the old Municipal Boundary, and subsequently constructed in a modified form by Mr. Foster, in 1830, commences at the Southern end of Crown-street and proceeds northwards to the shore at Beacon's-gutter, following the turns and bends of the boundary line in its course. It has various rates of inclination. At the time of its construction the western slopes of West Derby and Everton, then beyond the Borough, consisted chiefly of fields. These are now crowded with streets, whose sewers, throw the water rapidly into the main sewer, tending to gorge it at the turns.

In 1848 a series of relieving sewers for this district was projected. These sewers, with one exception, as I have mentioned above, have been constructed. This sewer, which is not executed, is the most important of the series. It was proposed to be carried northwards along the line of a projected street from Netherfield-road South to Kirkdale. At that time this street could have been made at a moderate cost, the land being almost unoccupied. Now this land is entirely covered by streets, and the projected street, and, consequently, the line of relieving sewer is impracticable, except at very great cost. Plans of other mode of relief were ordered; but in the meantime it was necessary to do something for the mitigation of the evil arising from the engorgement of the sewer. This it was considered might, to a great extent, be prevented, or at least the time of its duration shortened, and the evil arising from it lessened, by getting rid of the sharp or right-angled turns in the main sewer. The localities which suffered were those where the sewer running from east to west down the steep slopes changed its direction to north and south with a slackened gradient. For example, at the junction of Everton-brow, Fox-street, and Richmond-row, and the junction of Boundary-street with Beacon's-gutter and Great Howardstreet. At these points new turns of large radius and increased

capacity were substituted for the old turns, with the desired result. The cost of these works was as follows:—

Two at Boundary-street - - £833 5 11 One at Fox-street and Richmond-row 252 5 2

The plans of the substituted relieving sewer are now nearly completed, and will shortly be submitted to the Committee.

As connected with the sewers I may here notice a singular subterraneous work found in James-street. In ascertaining the exact depth of the old sewer in this street, with the view to obtain drainage for a sumph or well in the very deep cellars of the North and South Wales Bank, the workman came to a point where he plainly heard the sound of water dropping, not into the sewer but into some excavation below it. On trying this excavation with his probing iron, he found it to be very deep and nearly filled with mud. The existence of some subterraneous work was known of before, but no one was aware of its position or its exact dimensions. On opening the ground and clearing away the mud, a tunnel cut in the solid rock was discovered. It is about seven feet high and nine feet wide for about eighty yards westwards from Derby-square, and there its dimensions are 5 feet by 61 feet: its sides are carefully dressed, but its roof is of ruder formation. It has a well-formed roadway at the bottom, with a channel sunk along its southern side to keep it dry. The roadway is 22 feet below the surface of the street. At the junction of the Back Goree with James-street the tunnel turns northwards. It is probable that this work connected the Old Castle ditch either with the Old Tower or with some defences on the shore, as at that point where it may be conjectured it joined the Castle ditch provision for a gate had been made.

This old defensive work has been made to serve a useful purpose, a proper sewer having been constructed along its bottom, at the cost of the North and South Wales Bank, for the drainage of the deep cellars referred to.

CHARGE FOR PERMISSION TO DRAIN PROPERTY LYING BEYOND THE BOROUGH INTO THE OUTLET SEWERS.—When the outlet sewers were approaching completion many persons possessing property on their margin, but outside the Borough, were desirous of obtaining the privilege of draining into them. The Act of Parliament recognizes the power of the Council to enter into arrangements for the drainage

of property beyond the Borough; it was only necessary, therefore, in the absence of power to rate such property, to fix a sum to be paid in advance as a composition for the rate. On mature consideration the following scale of charges was settled. It is calculated on the principle of the present value at 4 per cent. of the probable sewerage rate regarded as an annuity for twenty years. This, in fact, places the owner of land beyond the Borough in respect of drainage on the same footing as the rate-paying owner of land within the Borough. In addition to this composition, there is a frontage charge of 6s. per yard for all property situated on the line of sewer and draining directly into it.

Rent.	Composition.	Rent.	Composition.	Rent.	Composition.	Rent.	Composition.	Rent.	Composition,	Rent.	Composition.
£	£ s.										
10	3 10	27	9 9	43	15 1	59	20 13	75	26 5	91	31 17
12	3 17	28	9 16	44	15 8	60	21 0	76	26 12	92	32 4
13	4 4	29	10 3	45	15 15	61	21 7	77	26 19	93	33 11
14	4 18	30	10 10	46	16 2	62	21 14	78	27 6	94	33 18
15	5 5	31	10 17	47	16 9	63	22 1	79	27 13	95	34 5
16	5 12	32	11 4	48	16 16	64	22 8	80	28 0	96	34 12
17	5 19	33	11 11	49	17 3	65	22 15	81	28 7	97	34 19
18	6 6	34	11 18	50	17 10	66	23 2	83	29 14	98	35 6
19	6 13	35	12 5	51	17 17	67	23 9	83	29 1	99	35 13
20	7 0	36	12 12	52	18 4	68	23 16	84	29 8	100	36 0
21	7 7	37	12 19	53	18 11	69	24 3	85	29 15	110	38 10
22	7 14	38	13 6	54	18 18	70	24 10	86	30 2	120	42 14
23	8 1	39	13 13	55	19 5	71	24 17	87	30 9	130	45 10
24	8 8	40	14 0	56	19 12	72	25 4	88	30 16	140	49 0
25	8 15	41	14 7	57	19 19	73	25 11	89	30 3	150	52 10
26	9 2	42	14 14	58	20 6	74	25 18	90	31 10	160	56 0

Gullies.—The total number of new gullies constructed in streets during the six years is 1558. In courts and passages 205.

The number of gullies which during the same period have been reconstructed or trapped is 2527.

In cleansing the sewers only 6353 loads of rubbish have been removed, and 2576 loads from the gullies.

Table No. 3 contains a statement of all the street houses, courts and passages, and houses in courts, drained from March, 1856, to December, 1862; and of which the following is an analysis:—

	LIVERPOOL.	KIREDALE.	EVERTON.	WEST DERBY.	PARK.	TOTAL.
Street houses	2599 614	1471 52 9 46	6681 428 69 41	3121 206 38 26	4629 1399 267 65	23599 4684 997 670
	11395	1578	7226	3391	6360	29950

FLUSHING DRAINS AND WASHING PLACES OF DEPOSIT AFTER THE OPERATIONS OF THE NIGHTMEN.—The duty of washing courts, passages, and places of deposit after the emptying of middens, was imposed on the nightmen under their contract, but it never was efficiently performed, owing chiefly to the condition in the contract, which made it imperative to wash only when a public hydrant was within thirty yards of the place. This restriction left more than half of the places unwashed. It was proposed to remedy this by combining the operations of flushing drains and washing these places. and to appoint a sufficient number of men provided with proper hose and apparatus, to wash every place requiring it, however distant from the hydrant. These men, it was arranged, should commence washing after the nightmen at four in the morning, and finish that service at eight; then, after an hour's rest, they should resume work with the flushing apparatus, and continue from nine until one o'clock: eight hours being considered a sufficient day's work at this employment. During the currency of the contract it was arranged to charge the Contractors the same amount as they had paid in previous years. It was believed that the two operations of flushing the drains and washing after emptying middens would be more perfectly and economically done by a special staff under the control of your own Officers than when left to the Contractors. The arrangements were proposed to the Committee in July, 1861, but the new staff did not begin their operations until January, 1862. been thus twelve months at work, and only three complaints have been received in that time.

For their operations the Borough is divided into seven Districts, as follows:—

No. 1 District is bounded by Water-street and Dale-street on the south, Scotland-road and Byrom-street on the east, Burlingtonstreet and Regent-street on the north, and on the west by the line of Docks.

No. 2 District includes the Township of Kirkdale and its boundary, which is the boundary of the Borough; it includes also portions of Everton and Liverpool. It is bounded on the south by Regent-street and Burlington-street, Collingwood-street and Roscommon-street, St. George's-hill and Mere-lane; on the west by the line of Docks.

No. 3 includes the remainder of Everton and a part of Liverpool. It is bounded on the south by Shaw's-brow, London-road, Moss-street, Greenside, and West Derby-road; on the east by Boundary-lane, Whitfield-road, and the Boundary of the Borough; on the north by Mere-lane, Church-street, St. George's-hill, Roscommon-street, and Collingwood-street; and on the west by Scotland-road and Byrom-street.

No. 4 is bounded on the south by Upper Parliament-street; on the east by Crown-street and Boundary-place; on the north by London-road; and on the west by Lime-street, Renshaw-street, Berry-street, and Gt. George-street.

No. 5 is bounded on the south by Parliament-street; on the east by Gt. George-street, Berry-street, Renshaw-street, and Lime-street; on the north by Shaw's-brow; and on the west by the line of Docks.

No. 6 is the extra-parochial place of Toxteth Park within the boundary of the Borough.

No. 7 is the portion of the Township of West Derby lying within the boundary of the Borough.

There are two Contractors for removing the nightsoil. One has Districts 1 to 5; the other has Districts 6 and 7.

The staff for washing and flushing consists of fourteen men and one foreman; there are thus two men to each district. One man in each district belongs to the original drain-flushing staff, and his companion is a workman belonging to the water-staff, conversant with the management of the plugs and hydrants.

All the men meet the foreman at the Waterworks Office in Hotham-street every morning at four o'clock, to receive instructions and a list of places required to be washed that morning. The list is supplied by the nightsoil contractors' foreman, and is previously entered in the District books, of which there are two for each district used alternately. The work is systematised as much as possible to avoid travelling over the same ground twice, a thing not easily done, however, as there are several gangs of nightmen in each district, each having a certain number of middens to empty, and all having to finish work at the same time, namely, seven o'clock in the morning.

This throws the work of washing later than was originally proposed, the men being seldom able to get it over by nine o'clock.

The apparatus they are provided with consists for each District of two 2-inch stand pipes, one adapted for a plug and the other for a hydrant; one set of turncock tools, namely, a key, bar, and spoon; one rod, with hose and box for tools; two buckets and one besom, one branch and coupling. Every morning, when the washing is finished, this apparatus is put up at the stations appointed for it, which are as follows:—

District No. 1 at Bevington Bush Water Station.

- ,, ,, 2 at ditto ditto.
- " 3 at Soho Water Station.
- " ,, 4 at Mr. Rose's Yard, Back Bedford-street.
- " 5 at Mr. Ellison's Yard, Duncan-street.
- ", 6 at Water-street Water Station.
  - , , 7 at Windsor Water Station.

After an hour's interval the men begin their work as a flushing staff. A special apparatus is provided for this service. It consists of one covered hand-cart, one 3-inch stand pipe adapted for a plug and one for a hydrant; one set of turncock tools, as before; three lengths of hose, each fifty feet; one length of hose, 25 feet; two hose keys, one flush-box key, one pick. Of this apparatus one set is kept at each of the District Stations, which are as follow:—

- No. 1. Bevington Bush Water Station.
  - ,, 2. Ditto ditto.
  - " 3. Soho Water Station.
- " 4. Health Committee District Yard, Smithdown-lane.
- , 5. Cornwallis-street Yard.
- " 6. Water-street Water Station.
- ,, 7. Windsor ditto.

The men, provided with their lists of places, meet at these stations and proceed to work, attending to special cases in the first instance. In long courts and passages the water is allowed to run through the hose for an hour; but the hose is during that time moved to different flush-pipes, or to the stand-pipes of the wet traps, and sometimes it is necessary to open the ground and break into the pipes.

A list of all drains flushed in each district is kept, and the time the water has been allowed to run through the hose as accurately noted as possible, to afford the Water Engineer some data on which he may estimate the quantity of water used each week.

The foreman's duty is to have the lists of places requiring washing ready in time, to see that the work is sufficiently done, and to keep the contractors' men to their proper hours of finishing the emptying of the middens. When the flushing is proceeding he sees that the special cases are duly attended to, and that the proper rotation is observed as prescribed in the lists. He makes a return every day at twelve o'clock to the Engineer's Office, Cornwallis-street, of all drains which he finds choked; of all flush-pipes which he finds stopped or requiring repairs or renewing; and of places requiring additional flush-pipes. He then receives from the Drainage Superintendent the list of special cases, stating the time at which the flushing apparatus will be required, as for instance, where the ground has to be first opened and the pipe entered. He keeps the time-books of the men; one for the seven men belonging to the Water Staff, and one for the other seven men belonging to the Health Committee. These books are given in on Thursday morning at the offices of the Water Engineer and Borough Engineer respectively.

I have already stated that only three complaints of places not having been washed have been made in twelve months, which considering the number of operations every morning, afford no very great evidence of neglect or inattention.

The following is a statement of the average number of places washed daily during the past year:—

District No. 1, average per day, 33. This district is thickly inhabited.

2, ,, ,, 26. This is not quite so populous.

3, ,, ,, 24. This is still less so.

4, ,, ,, 21. In these three districts the places lie still wider apart than in No. 3.

7, ,, ,, 11. The inhabitants are widely scattered.

Although the numbers of places vary so much, the average distance travelled over in each district by the men is nearly the same. From actual measurement this is found to be five

miles, not including the going to or returning from the stations with the apparatus.

The average number of drains in courts and passages flushed every month, in each district during the past year, is as follows:—

District No.	1,	average	per mo	nth	_	•	-		_	82
,,	2,	,,	,,	-		-		_		58
,,	3,	,,	,,		-		-		-	<b>7</b> 3
,,	4,	,,	,,	-		_		_		92
••	5,	,,	,,		_		_		_	87
**	6,	"	"	-		-		-		97
**	7,	,,	,,		_		_		_	97

### EXTENT AND COST OF PAVING AND OTHER STREET WORKS.

The next statement (Table No. 4) shews in detail the streets in which square sets have been substituted for Macadam or boulder paving, or vice versa. The list of those which are now paved with square sets and channel stones comprises some of the worst streets in the lowest neighbourhoods in Liverpool. The Committee having now given their steady adherence to the doctrine that, for the sake of health and cleanliness, it is true economy to pave the worst streets in the best manner. The fact can never be too forcibly urged that, in a great commercial town like Liverpool, if attention is paid to the back streets, the great thoroughfares can always look after themselves.

The following is a summary of the work:-

	LIVERPOOL.	KIRKDALE and EVERTON.	WEST DERBY.	TOXTETH PARK.	TOTAL.
1. Square sets substituted for	Supl. Yards.	Supl. Yards,	Supl. Yards.	Supl. Yards	Supl, Yards
boulder paving	223,583	25,248	4,133	40,268	293,232
2. Square sets substituted for	,,,,,,,,,,,,,,,,,,,,,,,,,,,,,,,,,,,,,,,	,		.,	,
Macadam	24,257		1,764		26,021
3. Macadam substituted for	•				,
square sets	1,277				1,277
4. Macadam substituted for					
boulders	10,608	12,076	912	2,422	26,018
5. Caithness, Trish and Welsh flags substituted for York-					
shire	10,732	558			11,290
3. Caithness flags substituted	•				
for boulders, cinders, &c.	1,050	1,016	2,057		4,123
7. Yorkshire flagging	44,170	39,047	37,134	36,468	156,819
B. New Gullies constructed in					
Streets	<b>55</b> 0	216	509	283	1,558
9. New Gullies constructed in					
Courts and Passages	134	56	15		205
O. Gullies reconstructed or trapped	1,827	407	126	167	2,527

In the beginning of 1862 there was great distress among the labouring poor, which the parochial authorities endeavoured to relieve by employing the men in navigators' work, in the formation of Rake-lane, Kirkdale, and North-street, Toxteth Park.

The work was set out and superintended by your officers; but the labouring gangs were under the management of the parish officers, and were paid by the Parish. The Health Committee supplied tools; having on hand the greater part of the stock provided under similar circumstances of distress the previous winter as hereafter detailed. The experiment was eminently unsuccessful; the men were unskilled, and by previous habits or want of strength were quite unfit for the work. The labourers at North-street did more work than those at Park-lane, and I therefore give the detail of the former in illustration of the failure of the experiment.

There were 53 men employed for 86 days at 1s. 6d. a day =£341 17s.

They excavated 1,690 yards of stuff and removed it by wheel-barrow to a distance of 100 yards, and they in addition broke 80 cubic yards of stone for Macadam.

Allowing the usual price for the Macadam, the cost of the earthwork was 4s. per cubic yard.

The men worked from the 1st March to the 14th June, and our own men completed the work; excavating and removing in the same way 2,480 cubic yards of material, at a cost of £103 6s. 8d. or 10d. per yard, being little more than a-fifth part of the cost of the unskilled labour.

After this, recourse was had to the usual labour-test of stone-breaking—which I only mention here because of the wretched state of the Macadam roads which resulted from it. The material was of excellent quality, but badly broken; and when it is considered that the material costs above 6s. per ton, and the labour only 1s. 6d. per ton—that an unskilful breaker makes a great deal of waste—that the broken stones in place of being nearly cubes of equal size, are of all sizes and shapes, which tumble about on the road and are soon ground to powder—it will, I think, be agreed that some other test should be devised. By the present one the material is wasted, the roads are injured, and, which is probably the worst feature of the case, the poor labourer does not earn enough to keep him fit for his work.

NEW STREETS.—The next statement (Table No. 5) is a list of the new streets in the Borough, paved with a view to adoption by contract under the Health Committee, from 1856 to 1862 inclusive. The total number of streets is 218, the aggregate length of which is 16 miles 334 yards.

Table No. 6 contains a list of streets paved with a view to adoption by the workmen of the Health Committee. The number of streets is nine; their aggregate length 1016 yards.

LEVELS OF STREETS.—The list next following, Table No. 7, is of levels supplied for new streets, for the completion of streets partially built, or for the erection of houses in streets not quite completed, or for the re-erection of houses in old streets.

The number of times levels have been supplied in the same street is marked in each case.

Street Tramways.—In 1860 many applications were made to the Committee by parties to be allowed to lay down iron rails in the street, at their own expense, and I was instructed to report on the subject. In order to form an opinion of the effect of railways in the public streets, it was necessary to seek for information from places where they had been in common use, and I accordingly obtained from America a mass of evidence conflicting in its details, but nevertheless establishing the following points:—1st. That even under monopoly and mis-management the railroad had been a boon to the community, especially to the humbler classes. 2nd. That it had organized and systematized traffic in the streets in which it had been introduced. 3rd. That on the other hand, the horse railroads interfered with the general traffic of the city, and were injurious to ordinary vehicles and attended with danger to life.

In all the railroads referred to in the evidence from America, and in those which the applicants intended to lay, the horse track forms a kind of trough in the street, and it is easy to see why the evils complained of must inevitably follow their introduction. If the gauge is so wide, which it is in most cases, that the wheels of a light vehicle can get entirely into the track, then in the attempt to leave the track when the vehicle is turned obliquely, one wheel must in endeavouring to get over the upstand of the rail thrust the other against the upstand of the opposite rail, and the vehicle must suffer a wrench in which it is not unlikely that its axle may be

either bent or broken. The risk of accident from this cause would of course be increased in the case of a four-wheeled vehicle. In crossing the rail obliquely, too, light vehicles are liable to be forced into the track: their only safety is to cross it at right angles.

I considered that if the horse track were raised instead of being depressed the liability to such accidents would be much diminished, the road would not so soon be put out of repair, and it would be drier and firmer.

I recommended also that in Macadamized roads the horse track should be paved with narrow sets, and that a line of stone blocks should be laid outside of each rail, with the double object in view of rendering the road firmer, and preventing the wearing down of the macadam into holes along the rails by the jumping of the crossing vehicles.

Then as to the point as to whether such tramways should be laid down by and at the expense of the applicants, I ventured to recommend that no concession should be made to any individual or company, but that if tramways were found to be good for the public, they should be laid and maintained by the public authorities at the public expense.

When the subject was under discussion by the Committee, permission was granted by the Road Trustees to lay a line of railroad from the Borough boundary to the Old Swan. A short experience proved that all the anticipated evils were realized; vehicles were injured, horses were lamed, and it became so great a nuisance that it had to be taken up.

Among the more important new streets and roads and improved roads and streets which have been completed are—

- 1. Stanley-road, within the Borough, 1496 yards long, 24 and 22 yards wide.
  - 2. Commercial-road, from Sandhills-lane to Stanley-road, 597 yds.
- 3. Commercial-road, from Boundary-street to Sandhills-lane, 515 yards.

These two roads were made by and at the expense of the Earl of Derby.

- 4. Gore-street North, Great Mersey-street, and Back Great Mersey-street, improvement.
  - 5. Improvement of Lime-street.

- 6. Improvement of Shaw's Brow.
- 7. , of St. Luke's-place.
- 8. " of Old Haymarket.
- 9. , Crosshall-street.
- 10. , Park-lane.
- 11. ,, West Derby-road.
- 12. Shiel-road. This, although outside the Borough, was made under the direction of your officers. It is 1136 yards long and 20 yards wide. It was begun on the 13th September, 1861; it was sewered, the retaining walls built, and the road made and lighted by the 31st July, 1862. The road was formally opened on the 19th September of the same year.

Hoards and Scaffolds.—I beg again to urge on the notice of the Committee the necessity for making some charge for licenses to erect hoards, scaffolds, and guy posts. I have no doubt that such a charge would tend to reduce the time during which these obstructions occupy the public ways, and would not be felt as a hard-ship by the builders. Details as to the benefit which has been experienced in London by a system of charges for hoards, &c., will be found at page 81 of my Report to the Health Committee of 1851; and also the details of the system of licensing and the charges then proposed.

Bridges.—In the great lines of thoroughfare in the north end of the town, Great Howard-street, Chisenhale-street, Athol-street, Boundary-street, and Sandhills-lane, the traffic was impeded by the contracted roadway of the bridges over the Leeds and Liverpool Canal. The Committee long ago turned their attention to the improvement of these bridges, and had many interviews with the Canal Committee with this object in view. At length an arrangement was come to by which the Health Committee undertook to improve the bridges, the Canal Company paying the sum of £1000 in respect of whatever responsibility attached to them. Atholstreet Bridge had become unsafe and required early attention, and this and Great Howard-street and Boundary-street Bridges were selected as the first to be operated upon.

Oldhall-street Bridge, or rather, as it might be termed, Oldhall-street Canal Tunnel.—The work here consisted of the substitution of cast-iron girders for the old stone arch. There are 16 spandrel

girders, connected together by the road-plates which are bolted to them. The spandrels are flushed in with bituminous concrete forming the foundation for the paving. The use of cast-iron admitted of the summit of the bridge being lowered, and the inclination on each side, heretofore very steep, being made easier and more suitable for the heavy traffic. An addition of 10 feet, too, was made to the width of the carriageway, and the roadway of the bridge is now of the same width as that of the street.

The cost of this bridge was as follows:-

Mason work	ζ	-	-	-	-	-	£351	4	9
Iron work	-	-	-	-	-	-	349	1	6
Asphalte	-	-	-	-	-	-	64	10	6
Flags -	-	-	-	-	-	-	19	14	8
$\mathbf{Timber}$	-	-	-	-	-	-	10	3	7
Felt, lead, &	plate	e with	Corp	orati	on arı	ns	6	15	3
Rebuilding	walls	3	-	-	-	-	18	9	2
		To	otal c	ost	-	-	£821	11	5

Athol-street Bridge, commonly called Leigh Bridge.—The removal of the old stone bridge was begun in May, 1860; and the new bridge was finished and opened for traffic in March, 1861.

The old bridge was in a dilapidated state. It was of stone. 23 feet span, and with a roadway 13 feet wide between the parapets. The new bridge is 51 feet span, and 51 feet wide between the parapets. It is a spandrel bridge formed of 13 cast-iron arched ribs, rising four feet from the springing line to the soffit. The ribs rest on and are keyed to cast-iron abutment plates, bedded in the imposts. The structure is united and stiffened by transverse tubes, through which pass strong tie-rods, as well as by the manner in which the road-plates are attached to the ribs. Provision is made in this and the other bridges for the gas and water mains, which are laid in tunnels under the footpaths, and can be reached by merely lifting a flag; whereas formerly, when they passed under the canal, it was necessary to run it dry when there was necessity for inspecting the pipes or of making repairs. The effect of the improvement of this bridge is manifested by the immensely increased traffic, and the improvement of the property in its vicinity. Land, which had long lain idle for want of proper access, is now covered with buildings.

The cost of the work was as follows:-

Mason work	-	_	_	_	-	£1411	12	6
Iron work	-	-	-	_	-	996	2	4
Asphalting	-	-	-	-	-	74	8	0
Flagging	-	-	-	-	-	41	10	6
Miscellaneous	, inc	ludin	g carv	ving s	shields	13	0	0
		Tot	tal co	st		£2536	13	4

Boundary-street.—The old stone bridge here being in good condition was allowed to stand, and wings were added to it at each side to extend it to the required width.

These consist of seven spandrel girders of 34 feet span, three being placed on one side of the stone bridge, giving an additional width of roadway of 10 feet, and four on the other side, giving an additional width of 15 feet; thus widening the roadway from 33 to 58 feet.

The cost of this bridge was as under:-

Mason work	-	-	-	-	-	-	£1157	7	4
Iron work	-	-	-	-	-	-	804	14	4
Asphalting	-	-	-	-	-	-	<b>3</b> 6	8	6
Flagging	-	-	-	-	-	-	40	2	0
Shields and	misce	llane	ous i	tems	-	-	10	0	0
							£2048	12	2

The working drawings and specifications for Sandhills-lane Bridge are completed, and those for Chisenhale-street Bridge are in progress; the work may be proceeded with during the present year. The new bridge at Sandhills is very much required to permit the improvement of Sandhills-lane to be carried out.

The estimated cost of Chisenhale-street Bridge is £2500.

" of Sandhills Bridge - - 4000.

Scavenging.—The next statement (Table No. 8) shews the cost of scavenging the Borough in each year from 1856 to 1862 inclusive. The cost has steadily increased with the extension of the streets, which in these six years amounts to 16 miles 1350 yards.

The question as to the propriety of scavenging the streets by night has been considered by the Committee and settled in the negative, and therefore need not again be opened here. There is, however, in my opinion, room for improvement in the organization of the scavenging staff, and the mode of carrying on the work applicable at least to narrow and densely peopled streets with many courts and passages entering from them.

In these places, it appears to me that, it would be an improvement to give a certain extent of street, with its courts and passages, to be kept clean by one man, letting him attend to it during the whole of the day, and holding him responsible for its perfect cleanliness at all times. This workman would also have the charge of the tank water closets subsequently mentioned.

The heaviest expense for scavenging was incurred in 1861. There was much snow and ice to be removed during that winter, and the ordinary scavenging force had to be temporarily increased. The severe weather also threw a great number of labouring men out of employment; and the Mayor and Chairman and Deputy-Chairman met together on the 29th December, 1860, to consider whether temporary employment could be afforded them in clearing away the snow and ice. The great obstacle to giving such employment on the instant, and on a scale sufficiently large, was the want of tools. This difficulty was overcome; and as many spades, picks, and shovels were got together that afternoon as would suffice for 400 men. I was, therefore, instructed to advertise that 2s. a day would be given on the Monday following to those who offered. On the same evening, however, the weather changed, and a heavy rainfall speedily cleared away the snow. As it appeared, too, on the following day as if the ordinary channels of employment would be again open, I was instructed to withhold the advertisement. On the following week

Note.—Comparison of the cost of cleaning different towns are of not much value unless the towns are nearly of the same extent, and are similarly circumstanced in respect of paying, efficiency of cleansing, &c.; but it may be interesting to give here the detail of the cleansing of Berlin in the year 1856, when the population (400,000) was nearly the same in number as that of Liverpool. The number of men estimated to be employed was 360, with 16 superintendents.

103-62 50-16 29853-64 2073-536 750-0640 613-952 2172-000 161-0176 3144.332 1621-760 20390-3016

there were heavy falls of snow succeeded by frost, and the condition of these poor people was worse than before. At one period a repetition of the bread riots of 1855 was apprehended, without sufficient cause, as it appeared; but more serious alarm was caused by bands of men prowling about the outskirts of the town watching the departure of gentlemen from their residences, and then demanding food and money from the inmates. Under these circumstances the Mayor and the Chairman and Deputy-Chairman of the Health Committee instructed me at once to provide for the employment of as many men as should offer.

The Town Clerk immediately issued large placards, intimating that men would be employed the following morning on applying to the Surveyors at the district yards. On the morning of Friday, the 11th January, many men did apply, but nearly 300 would not accept the terms, and went away. Provision was made for the employment of 3000, but only 442 availed themselves of it. As the pinching of want was felt the numbers increased, and from the 11th to the 18th, when the number was at its greatest, there were at work as follows:—

January	11	-	-	$442\tfrac{1}{2}$	January	16	-	-	2527
"	<b>12</b>	-	-	$1113\frac{1}{2}$	,,	17	-	-	3040
"	14	-	-	$1379\frac{1}{2}$	,,	18	-	-	$3063\tfrac{1}{2}$
,,	15	-	-	2118					

The immediate effect of this employment was to reduce the pressure on the parish and on all the benevolent funds throughout the town, to diminish solicitation of alms, and altogether to do away with any pretext for the half-coercive begging in the outskirts.

The whole of the men employed were paid at the close of each day. The Committee having regarded the work as a labour test merely, I was instructed to employ every adult who applied. Considered as productive labour, the public, doubtless, did not get value for the money spent. Many of the men were not accustomed to use the spade, many were too feeble to do serviceable work, and many were of the class who will not work. There was no properly organised system of superintendence, but as many of the regular workmen of the Committee as could be spared were appointed to act as superintendents. These men did their best at least to preserve order, if not to turn the work to useful account.

As a protection against imposition in paying the labourers, every one was compelled to hand in the implement used by him before receiving his money, and there is reason to believe that this precaution checked, if it did not altogether prevent, imposition.

One great drawback from the utility of the scheme was the want of carts and horses to remove the ice and snow when collected. The greatest number which could be obtained was  $103\frac{1}{2}$  per diem over and above the usual supply. Hence the heaps of snow and dirt were gathered up only to be spread out and gathered again and again.

The Committee were aware of this; but appreciating the necessity for continuing the employment were satisfied that the best was done under the circumstances.

As the severity of the weather abated so did the necessity for this extraordinary relief. It was considered advisable to diminish gradually the numbers employed, and notice was accordingly posted to the effect that on and after Monday, the 21st, none but residents in the Borough would get work. The numbers from the 19th to the 25th were as follows:—

January 19 - - 2967 January 23 - - 
$$985\frac{1}{2}$$
  
,, 21 - -  $1937\frac{1}{2}$  ,, 24 - -  $456$   
,, 22 - -  $1492$  ,, 25 - - 240

The proceedings of the Committee, it is gratifying to know, gave general satisfaction to the inhabitants.

The following statement shows the number of men employed in each district of the Borough:—

JANUARY, 1861.		LIVERPOOL NORTH.	LIVERPOOL SOUTH.	KIRKDALE.	EVERTON.	WEST DERBY.	TOXTETH PARK.	TOTAL.
Friday, 11th	_	128	125	221	37	411	881	4421
Saturday, 12th -	-	3684	382	611	58	104	1442	11134
Monday, 14th -	-	401	568 <del>1</del>	$69\frac{1}{2}$	40	1051	195	13791
Tuesday, 15th -		560	902	$108\frac{1}{2}$	1154	1681	263룡	2118
Wednesday, 16th	-	7311	945	124	107	2701	391	2527
Thursday, 17th -	-	801	1327	149	129	237	397	3040
Friday, 18th -	_	893	1319	132	121	2771	321	30631
Saturday, 19th -	-	752	1302	128	137	2951	3521	2967
Monday, 21st -	- 1	4991	849	95	87	167	240	1937
Tuesday, 22nd -	-	3981	633	731	691	1271	190	1492
Wednesday, 23rd	-	266	419	454	47	82	126	9854
Thursday, 24th -		133	173	25	25	40	60	456
Friday, 25th -	-	65	95	12	13	20	35	240
Totals	_	5987	90391	1086	981	1935 ;	2704	21662

The cost of this extra work was as undernoted, viz.:-

			Total	_	_	£3025	7	0
Petty exp	enses	-	-	-	-	3	0	0
Cartage	-	-	-	-	-	596	0	0
Tools and	broom	as	-	-	-	241	17	0
Wages	-	-	-	-	-	£2184	10	0

Street Watering.—The number of carts in efficient condition is fifty-five, and there is one which will not run over another year. I recommend that the number be increased to sixty after the ensuing year.

The number of loads of water distributed during the last six years is as follows:—

1857	-	-	-	-	-	$45,\!434$
$\cdot 1858$	-	-	-	-	-	104,182
1859	-	-	-	-	-	132,346
1860	-	-	-	-	-	144,243
1861	-	-	-	-	-	84,331
1862	-	_	_	_	-	110,951

The statement (Table No. 9) shows the cost of the work in each of these six years for each district in the Borough. It will be seen that the cost of delivery per load varies from 3.08d. to 4.56d. The average cost is 3.72d., nearly  $3\frac{3}{4}d$ . per load. The cost is increased when there is a great number of half-days' hire of the horses.

HYDRANTS.—From February, 1856, to December, 1862, the number of hydrants erected in each district is as follows:—

Liverpool -	-	-	-	-	50
Kirkdale -	-	-	-		4
Everton -	-	-	-	_	11
West Derby	-	-	_	_	7
Toxteth Park	_	_	_	_	9
		Tota	ıl -	-	81

URINALS.—The next statement (Table No. 10) shows in detail the situations in which urinals have been erected, and their kind and number, from which it appears that in the six years 102 urinals have been erected, with accommodation for 227 persons, and that ten other urinals had also been erected and subsequently removed, owing to the alterations of the adjoining property.

COURTS AND ALLEYS .- It will be seen by the return of the

Scavenging (Table 8) that the number of Inspectors of Scavengers was 11 until 1858. Towards the close of that year two extra Inspectors were appointed, with special duties. The following observations will shew the necessity for their appointment, and afford a clue to their duties.

There are in Liverpool many courts constructed on a good plan having back yards and conveniences to each house, and a passage between the back yards of the contiguous courts. These courts are commonly open at both ends, which gives a proper circulation of air, and, being flagged, they are easily kept clean. places, when they do not consist of more than six or eight houses, are, apart from the vital error of over-crowding, tolerably healthy, and are in general, inhabited by an industrious and cleanly description of tenants. Unfortunately, however, such are the exceptions. The majority of the courts in Liverpool is very different indeed. The houses are generally built back to back, one end of the court as a rule is closed either by houses, or, which is worse, by the privies and ashpits; or a worse state of things still, the privies and ashpits are placed at the entrance of the court, and the only air supplied to the inhabitants must pass over their foul contents. But even this miserable state of things can be outdone. There are courts, which, by a perverted ingenuity have been formed in the following manner:-An ordinary street house has had its lobby converted into a common passage leading to the back-yard. The passage is of course roofed over, and is, in fact, a tunnel from which the back room of the original house now converted into a separate dwelling has its entrance. The back yard has been filled with other houses in such manner as to have only the continuation of the tunnel for access, and from this little area of 3 feet wide the houses receive their supply of light and air. The passage is generally terminated by the privy and ashpit common to all the wretched dwellings, with its liquid filth oozing through their walls, and its pestiferous gases flowing into the windows of the two last houses. structural evils of these miserable abodes are aggravated by the filthy habits of the occupants. "What is everybody's business is nobody's business," and so the duty of keeping the court and its conveniences clean is neglected. Even when the middens have been filled so as to overflow the court, no one cared to take the

trouble to apprize the officers of the Nuisance Department of the fact in order to their being emptied.

For this state of matters the owners of the property could not provide a remedy. They had no power to enforce cleanliness, Under the Sanitary Act, however, the Council possessed this power. and resolved to exert it. A special Sub-Committee was formed; bye-laws were framed, notices were printed and posted in every court and alley throughout the Borough, and two Inspectors were appointed to carry out the wishes of the Committee. The Inspectors began by arranging among the inhabitants of each court their turns of duty in cleansing it, and on failure or neglect they summoned the whole of the parties before the Magistrate. They had some little difficulty at the outset in identifying the people and the houses they occupied. The courts were not properly numbered; the houses in the courts were not numbered at all. This was promptly remedied.

A short experience proved that a great amount of good was done by this new staff at an inconsiderable cost, and the Committee resolved to increase it by giving each of the Inspectors an assistant.

To those not conversant with the subject, it may appear that the evils of this court and alley life are exaggerated in the foregoing statement, and that the means taken for their mitigation are excessive. But let any one glance at the analysis which follows this, and then take into consideration the facts as there set forth, and in complete detail in Table No. 11, that in the Borough there are 3173 courts containing 18,610 houses; that the average number of houses in a court is 5.86, and the average number of inhabitants to a house is a fraction more than six: and it will be found that upwards of a fifth part of the population of Liverpool is condemned to live in these morally and physically unwholesome dwellings.

In the analysis which follows, I have presented the most important facts contained in Table No. 11. The first column of each table of the analysis contains the number of courts which have the structural peculiarities noted in the colums which follow in succession. For example, the first horizontal line of the first table of the analysis will be read thus, viz.:—In the North division of the Parish of Liverpool, there are 673 courts which have entrances of

three feet wide and under. Of these entrances 526 are arched and 147 are open. Further, of these 673 courts, 447 are closed at the upper end, and 226 are open; 98 have their privies at the entrance, 97 at the side, 409 at the upper end, 52 at both the entrance and side or the end and side; 17 have water closets; none have separate yards. Continuing to read along the horizontal line we find that, of the 673 courts, 80 contain one house only, 179 contain two houses, 78 contain three houses, 152 contain four houses, 29 contain five houses, 82 contain six houses, 11 contain seven houses, 28 contain eight houses, 6 contain nine houses, 11 contain ten houses, 6 contain eleven houses, 7 contain twelve houses, and 4 contain thirteen houses.

In the second horizontal line we find 395 courts with entrances from three to four feet wide; 194 of the entrances are arched and 201 are open. The upper ends of the courts in 187 cases are closed, in 208 cases they are open. The privies of 101 of the courts are at the entrace, of 37 at the side, of 222 at the end, and of 25 at both side and entrance or end and entrance. Seven of the courts have water-closets; one has separate yards to the houses. Of the 395 courts 18 contain one house, 34 contain two houses, 25 contain three houses, and so on.

The notes at the foot of each table contain such additional particulars as could not well be included in the tabular form. Among others, the number of courts in each district in which the houses are built back to back, and the number in which there are passages between the blocks of houses, and also a digest of the remarks on the margin of Table No. 11.

OL	
0	
_	)
0	•
7	
1	ĺ
>	•
-	
H	1
7	ı
0	)
20	)
E-	ì
2	1
D	)
OURT	)
C	)
6-7	ı
T	
E	ĺ
-	•
E	
ON OF THE COU	,
Z	
0	)
James 1	
-	i
C	١
CNLTITIO	i
C	)
C	)
-	
-	
-	į
4	•
5	i
E-	i
-	į
-	į
7	4
-	)
	1
•	•
P	1
22	ĺ
C	3
2	4
	)
MIIME	4
F.	7
lan.	4
C.	4
	۱
5	3
P22	1
-	
110	177
WIT	24.4
TEWIP	
HEWIN	1 T T T T T T T T T T T T T T T T T T T
CHEWIP	THE PARTY OF
	THE PARTY OF
	THE PARTY OF THE
	1 T T T T T T T T T T T T T T T T T T T
11	TT IN TITLE OF THE
	TION TTO PETER ATT
E No 11 S	TACK THE PERSON OF THE
T.E. No. 11 S.	THE TAX THE PART OF THE
E No 11 S	THE TANK THE PARTY OF THE
T.E. No. 11 S.	TATE THE TARE THE PARTY OF THE
T.E. No. 11 S.	TATE TO THE TARREST T
T.E. No. 11 S.	7. 2.4.1.1.1.1.1.1.1.1.1.1.1.1.1.1.1.1.1.1.
T.E. No. 11 S.	OF TANDER AND ALL MALL NATIONAL AND ALL AND AL
T.E. No. 11 S.	OF TANK THE TANK THE PARTY IS THE
T.E. No. 11 S.	THE OF THE THE TWO IT IN THE THE
T.E. No. 11 S.	DIE STEPTE TAN TAN TO THE PARTY OF THE
T.E. No. 11 S.	ATTENDED OF TENED TO THE PERSON OF THE
T.E. No. 11 S.	THE PARTY OF TAXABLE INC. LT. MALLINE AL
T.E. No. 11 S.	THE TANK OF THE TANK TO THE PARTY IN
T.E. No. 11 S.	THE THE PARTY OF THE PARTY TO THE PARTY IN THE
T.E. No. 11 S.	ALLEN OF TANDED INC. LT. DALL IN TANDED IN TAN
T.E. No. 11 S.	ALLEGATION OF TAXABLE INC. AT. MALL INC.

		1	0 1	uning the state of	-	
			38 60		i -	
			37.8		i	
			90			
		1	35 36		i	
		1	34		j	
		-	33 34		1	
			32		100	
			= 1			
			30	7	-	
			29 30 31 32			\
			28			
			26 27			
			20			
			22			
		1	22 23 24 25		2	d.
	124		- 52		드	yaı
	100			72 ≃	1 60	pa ve-
	4		-5-	7 7	27	ous gra get.
	K		6	7 7	1 89	t ho to to a a a structure a trucket
	ES			1 1 1 1 1 1 1 1 1 1 1 1 1 1 1 1 1 1 1 1	120	on on on or it
	SOC		=	H 20 20 H	100	out out
	H		9	m 01 m 01 — m 01	91	the the djo djo
	OF		15	6	च	to to to
	NUMBER OF HOUSES IN A COURT.	-	14 15 16 17 18 19 20 21	9 7 6	19	ng r si le t th kir kir
	433		13	4112 1 1	=	ngi the sid sid ny
	KUN		2	7.00	45	e oi ner urf
1	-		=	3 2 1 1 2 2 1	16 45 11 16	y b b cet. the oth oth oth free free free free free free free fre
LIVERPOOL (NORTH),			0	114 117 117 117 117 117 117 117 117 117		nall on he he he nce
Z.			-6	1 2 1181 800GG	30 117	gir.  a s ck, on t on t mie nie
101					1	ori ori ba ba k, c k, c
S			œ	28 20 20 20 50 50 50 50 50 50 50 50 50 50 50 50 50	212	k. hrd to to to acl mach
1			- i	3 2 1 1 1 3 2 1 1 1 1 2 1 1 1 1 1 1 1 1	12	back back in the rank in the rank the cor.
00		1	9	882 663 2250 110 110 120 120 120 130 140 140 140 140 150 150 150 150 150 150 150 150 150 15	<u> </u>	he the eet the
RI			!		26	ck. in in in in in str. str. str. str. str. str. str. str.
VE			- J	1 1 1 1 1 1 1 1 1 1 1 1 1 1 1 1 1 1 1	135	ba ss a ss a ss a school ba ckd ckd ck ckd. ckd. ckd. ckd. ckd. ckd
II			4	152 852 152 153 154 155 157 157 157 157 157 157 157 157 157	88	to ange of the state of the sta
					290 140 338 73 269 42 212	are back to back.  have passages at the back.  are constructed in the yard originally belonging to the front houses.  abut on a back street.  front the privies in the rear of a street.  front the privies in the rear of a street.  on one side are back to back, on the other side they abut on a grave-yard.  abut on a yard.  ision wall separating them from the Court in the adjoining street.  privies, water closets, or conveniences of any kind.  ets are under the footpath.  ets are under the footpath.
			က	78 100 100 100 11 4 1 1 1 1 1 1 1 1 1 1 1 1 1 1 1 1 1	140	ba ba ba ba ba ba ba ba cort cort cort cort cort cort cort cort
			2)	1117449 112449 112449 112449 112449	0	are are about the control of the con
			c,	170 170 170 170 170 170 170 170 170 170	129	See a
			-	$\begin{array}{cccccccccccccccccccccccccccccccccccc$	60	f these Courts the houses are back to back.  """ have passages at the back.  """ are constructed in the yard originally belonging to the front houses.  """ front the privies in the rear of a street.  """ front the privies in the rear of a street.  """ are on the privies in the one side back to back, on the other side they abut on a para on one side are back to back, on the other side they abut on a grave.)  """ there is a division wall separating them from the Court in the adjoining street.  """ there are no privies, water closets, or conveniences of any kind.  """ the water closets are under the footpath.  """ the water closets are under the footpath.
	i sniv	uste L	l sebs	1 2 2 2 1 1 2 2 2 1 1 2 2 2 1	28 81 109	hoo """""""""""""""""""""""""""""""""""
	1 2			7. P. 63 64	$\frac{1}{\infty}$	he lere
		8 your solo 19		0.0.0.0.0.0.0.0.0.0.0.0.0.0.0.0.0.0.0.		S the the way
	कु 10 br	and er	Side	20 1	= 5	ourt
	Courts having Privies		End	409 802 80 902 902 604 80 80 80 80 80 80 80 80 80 80 80 80 80	15	of these Courts """"""""""""""""""""""""""""""""""""
•	Ĕ —		1		172 1045	urf
	hav	*s	Side	C C C C C C C C C C C C C C C C C C C	172	Co
	TI -			101 111 1118 1118 1118 1118 1118 1118 1		of o
	Col	.ance.	rin <b>a</b>	4	317	In 1630 or 79 or 79 or 79 or 79 or 77 or 7
	, o f	1 .,	Oper	5.00 5.00 5.00 5.00 5.00 5.00 5.00 5.00	820	163 7 7 7 8 8 8 8 8 8 8 8 8 8 8 8 8 8 8 8 8
	Courts re end	-	1040	₹ ₹ ₹ ₹ ₹ ₹ ₹ ₹ ₹ ₹ ₹ ₹ ₹ ₹ ₹ ₹ ₹ ₹ ₹	1	Transcrating H
	Courts the Courts entrance to the end of which are which are	·pa	Close	187 187 187 193 100 100 100 100 100 100 100 100 100 10	910	
	- 5	-				
	Courts the	11	Chet	711 201 1113 1113 124 242 423 136 136 136 136 136 136 136 136 136 13	988	
	outs rem	-		351 351 300 300 300 300 300 300 300 300 300 30	1	
	Con	.boi	Arch	10 H	772	
				nder 6 5 6 6 6 6 7 7 7 7 7 7 7 7 7 7 7 7 7 7	I	
	14:3141.04	widin or Entrance.				
	3	ntra			1	
		স		मिल ननननननन रहे		
	.courts.	10 Jan	unar	66.88 122.2 122.2 123.2 124.3 125.3 126.3 127.3 12	19	
	1	, avq	X	© 7 H H	10	

	c,	i
-	SOUTH	1
-	RPOOL	100
	Š	

1			76		T	
			34 35 36 37 38 39 76	_	1	
			7 38		_	-
			6 3		-	-
			35 3		╁	1
			34.3		<u> </u>	
			33		i	
			32		<del>  -</del>	
			31 32 33		1	
			ا چ			
			29		07	
			128		<u></u>	
			26 27	1	<del>  -</del>	
			2 2	H	<del> </del>	
	URT		75	1	-	
	5		23 24 25		1	
	4		22	-	<u> </u>	1
	N		5	61	100	
	SES		20 21		1 00	
	100		<u>=</u>		L	
	F4		8		1 4	
	0		===	] — 4	00	
	NUMBER OF HOUSES IN A COURT.		2		22	
	NO.		7		2	
	-		12 13 14 15 16 17 18 19		2	
			12	61	0	
			=	-888 -	=	
			016		49 17 14 11	ļ
			-00	200000000000000000000000000000000000000		
			-	x 0 4 61	9	
			9	06040- 8	200	
			2	N	16 69 26	
			4	82 62 62 62 62 62 63 62 63 63 63 63 63 63 63 63 63 63 63 63 63		ر.
				67 65 -	102	bac
			က	55 20 20 1 1 1 1	103	2
			61	1 1 2 2 3 3 0 1 1 1 1 1 1 1 1 1 1 1 1 1 1 1 1 1	867 101	In 621 of these Courts the houses are back to back.
			-	3 7 2 3 9 5 3 9	52	re
ej.	spra	urale,	Sepa	- 61 - 7		S
at their	.si9e	er elo	18W	90 -81818 - 81	30	nse
	lo bu bus k	and e	Side	28 - 1 8 2 8 3 1 - 6 8 3 1 - 6 8 3 1 8 1 8 1 8 1 8 1 8 1 8 1 8 1 8 1 8	7.5	ho
Houses having Privies	-		End	250 200 200 200 200 200 200 200 200 200	373	the
aving	-			000 000 000 000 000 000 000 000 000 00	120	arts
ises h			Pis		_	ဒီ
Hon	1	esuce.	Eoti	20-8487-88 949-8 703 9-1 - 9	39	hese
9	the end of which are	•u	Oper	25-63-	206	of t
Courte	which	.ba	Clos	80 8 8 8 8 8 8 8 8 8 8 8 8 8 8 8 8 8 8	111	621
-	are to	·u	ope	21-086-1888-1888-188	287	In
Courte the	entrance to which are	peq.		1 2 2 2 2 2 2 2 2 2 2 2 2 2 2 2 2 2 2 2	303	
-				\\	-	
	of	noe.		H. 1. 1. 1. 1. 1. 1. 1. 1. 1. 1. 1. 1. 1.		
	Width of	ırı		2		
	¥:	র		H 12 1 1 1 1 1 1 1 1 1 1 1 1 1 1 1 1 1 1		
·sı	noO Jo	nber c	unN	2002 2002 2002 2002 2002 2002 2002 200	650	

", 5 ", there are no privies, water closets, or conveniences of any kind.
" 4 ", there is a division wall separating them from the Courts in the adjoining streets.
There are 15 Courts which are below the level of the street, and their entrances, with one exception, vary from 5 ft. 3 in. to 6 ft. 7 in. in height. In the exceptional case the height is only 2 feet 3 inches above the level of the footpath. are constructed in the yard originally belonging to the front houses. front the privies of houses in rear of street. the water closets are under the footways. have passages between. abut on a back street. abut on yards.

KIRKDALE, 3.

A COURT.	17 18 19 20 21 22 23 24 25 26 27 28 29 30 31		
NUMBER OF HOUSES IN A COURT.	8 9 10 11 12 13 14 15 16 17		
	1 2 3 4 5 6 7		2 2 1 8 3
nd or frend send sets.	Sideande entrance Water cl	62 -	3 2 1
Courts having Privies at their ndor	Sides.		8 2 5
ts d of are	Open.	8000-1 16 -	14
Courts the end of which are	Closed.		-
Courts the entrance to which are	Arched.	-40 00	4 17
Width of	Entrance.	Ft.  3 and under  3 to 4  4 - 5  5 - 6  6 - 7  8 - 9  9 - 10  10 - 11  12 - 13  13 - 14	
.esruoO l	Number o	898-88	21

In 13 of these Courts the houses are back to back.

" 3 ", " " are constructed on the yard originally belonging to the front houses.

" 1 ", " abut on the back street.

" 1 ", " on one side are back to back, and on the other side there is a garden behind.

1		1	21			Ï
			20	,		
			6			
ŀ		-	8	7	7	
		-	-	-	_	
	BT	-	5		_	l
	DO:	-	2	~ ;	က	
	0	-	7	<b>=</b> 0	=	
	×	.  -	3	67	- - -	
	2		2	-8 -	4	
	NUMBER OF HOUSES IN A COURT.	-	9101112131415161718192021		ಣ	
	00	-	=	8 6 - 9-	22	
	Ħ	-	<del>6</del>	- 6	5	
	OF	-	80	18 1 18-18-		
	H	-	-	8 - 8	8 26	
	9		9	0 - 10 10 00		e e
	É	-	_		16	Į į
	4		4 5		12	1 2
6		-	60		9	Į į
					9	
		-	<u>61</u>	61 -	41	ੜ
_			-	67 -	က	0
oir	sbray	arate ;	dəg	•		
the state of	,elsec	ter Clo	Wa	1 6 1 2 1 150	67	bac er
ries at	o pu puə y	e and e Seonar	Sid Sid		21	the l
ng Priv		·p	En	500000- 0	27	bacles at dens. k yar ivies
Courts having Privies at their		es.	PiS	9-	7	70 of these Courts the houses are back to back. 62 , have passages at the back 1 , abut on gardens. 2 , abut on back yards. 3 , front the privies in the res
Court		trance	En	99 4	13	are back to back. have passages at the back. abut on gardens. abut on back yards. front the privies in the rear of the front street.
ırts	the end of which are	·ua	qO	000 00 00 00 00 00 00 00 00 00 00 00 00	100	uses i
Courts	whiel	.bsed.	CI <sup>o</sup>	849981 1 4	35	od 6
s the	ce to	,пэ	q0	<b>≻∞</b> 2000 € −0000 40−−	117	ts th
Courts the	which are	peq:	ν	898	18	Court
		n'		23 8 8 8 8 8 8 8 8 8 8 8 8 8 8 8 8 8 8 8		es9
	Width of	ğ				4::::
	7 idt			មិន		Jo
	E 1	ā		Ft. 3 and under 3 to 4 4 5 5 6 6 6 7 7 8 9 9 10 11 12 13 14 14 14 15 15 15 15 15 15 15 15 15 15 15 15 15		02-22
irts.	of Cou	mper	nΝ	244000 F 10004011	135	H : : : :

WEST DERBY, 5.

			1	T		ī -
			30 31	1		-
			293			-
			32	1		┼─
			7 28	1		-
			27			-
			26	 		-
			25			-
			24			!
			23	<u> </u>		<u> </u>
	F.		22			
	d d		21			
	ဒ		20	-		
	V		119			
	K		8	-		1
	20		1.7	6		C.S
	OSI		91	र		63
	HO		15 16 17 18 19 20 21	H		7
	F		13/14/1	/		
	NUMBER OF HOUSES IN A COURT.					જ
	BEI		12	. – &	् दर	2
	DM		=	н , нн н		4
	Z		0	HH		०२
			6	1 3 3		11
			-00	онове — нен		4
			7	2 == 2		9
			9	9		26
			2	T 23 T 23 C3		8
			4	1 1400 -0 00		9
			-60			14 16
			-27			111
			_			8
_	lenm	Conn	nda-	16 24	- 63	। । च
heir	sbray			<del>-</del> -		2 24
et t	.2380					-
Courts having Privies at their	10 br brie z	and e	Side	827 8 7 7		13
ng Pr			End.	4811001100110011001100110011001100110011		7.0
havi		•1	Sides	85 <b></b> 1 4-1		14
Courts		eoue.	Entra	4000 - 00		15
	are	·t	ıəd0	22 111 6 3 111 3 3 3 3 3	73	91
Courts	the end of which are	'pə	Close	40040b04 <b>-</b> 99		47
		-				
rts the	ance to		Oper		- 2	1113
Con	which	·pət	Arch	471		25
	of	ນໍ		Ht. 32 - 32 - 32 - 32 - 32 - 32 - 32 - 32	19	
	Width of	Tall Tall		\$	- 19	
	ĭ,	CIL		E4.5 2004 200 200 200 200 200 200 200 200 200	80	- 1
					18	
.ejir	oo Cor	19qt	unN	131 144 100 100 100 100 100 100 100 100 10	cर	138

In 115 of these Courts the houses are back to back.

19 ", " have passages at the back.

1 ", " abut on gardens behind.

1 ", " abut on courts.

", the water closet is in the cellar.
the covered entrance is a tunnel only 4 feet 6 inches high, and the Court is below the level of the street, there is a division wall separating it from the Court in the adjoining street.

			1							_			_	_	_	-					-
			30 31	-	_					_			_		_						1
			8	-	_	_	_		_	_	_	_			_						+
			8 53	-	_		-		_	1		_	_								+-
			88	-		_				_		_		_							<del>!</del>
			27	<u>!</u>							_	-	_		_		_		_		<u> </u>
			56	ļ		_										_		_	_		
			25		-	_				_				_							<u>                                     </u>
			324					_							_						_
			23	<del> </del>			_		_		_			_							_
	H		55	!		_		_			_		_					_			
	G		21	<u> </u>				_								_	_				
	8		80	!			_						_					_			100
	4		119	1	_													_			1-
	Z		8						_			_			_						1
	83		17											_			_	!			℃
	003		16							_	-					2	_		-		13
	Щ		81 21 91 21 FI									_	_		-	•					1 00
	NUMBER OF HOUSES IN A COURT.		=	1	4 63					_						÷					1-
	8		<u></u>	-	-	. 00	S	_			_			7							1 =
	BE		2	-	4	_	C)		က		-		C	9	-	2	-				127
	A D		11 01	-	-								_	1	_		_	-			17
	Z		0	1 6	9 5	CV	7	_			-	-		П		ت		-		_	15
			6	"	- C1	_	Г		_			CV			_				_		8 26
			œ	1 =	7	- m	9	:4	П	-	_	_	70	_	_	x	C	_	_	-	i 🚊
			1-	i -	4 00	60	_			_	-	CV	-	-	_	_	_		_	_	13
			9	=	12	5	33	00	cv	_	20	-1	-	-		က	2	-	_		=
			23	1 0	1 13	က	-		-	Ç,	CV	-			_	_	_	-			00
			4	2	: ::	9	00	50	~	C			_	_	_	-	-	_	CY		0
			ಣ	1 =	9	_	3	4		_		_	-			_	Н	_		_	25
			21	1 5		cv	C			_							П	_	_		9
			_	=			_	-	~	-			_	-		_		_		_	5
24	yards	11.816	geb	İ									_			_	ŭ	_	က	_	12 10 16 40 42 80 18 91 16 69
thei	.elseo			, ec	,		_		-	-	_	_	_	-	_	_	7	_	_	_	5
at	-			<u>'</u>	~		·-		-	_	-	_	_	_	_	_					
ivies	to ba	and e	Side	=	18	10	_	 	ς·\	_			~ ~			œ 	_	_			7.9
ingPr		.,	End	K	3 8	23	30	1	00	9	_	9	133	9	ಞ	17	7			-	263
s hav		*6	Side	<u>~</u>	1	4	c,	જ	-			cv	Ç	લ		4	-				28
Courts having Privies at their		впсе	Enti	4	23	က	2	C.S		_	Ç.					es	7				£3
	l of	·a	Olei	, g	98	31	27	16	ì-	·	00	20	11	2	cv.	98	- 61	က	<del>ග</del>	_	_
Courts	the end of which are		Clos	!	17		_	-	_	_			-	_	_	_			_		8 391
						_	_								_		_	_		_	178
rte the	ance to		Oper	!	6	_		cv	_	=	_	_	<u>~</u>		_	<u></u>	ĭ			-	370
	entra whic	reg.	Arch	!	37	_			_			_	_				_				93
	o	ė		F. 8	4	ນ	9	<b>}</b>	œ	6	10	11	12	13	7	15	19	17	<u> </u>	9	
	Width of	anc.		٩	: 1	1	ı	1	1	ı	1	1	í	1	ı	1	i	1	ī	1	
	Wid	Spt	i	ى ئىز	ေရာ	4	5	9	7	ос Ос	- 6	0		्। २२	ري ا	+	5	9	  -	1 20	
_		_		"	_	_				_		=	-	Ä	=	<u> </u>	_	_	<b>-</b>	<b>–</b>	
.811	no) jo	19qt	uns	7.5	127	9	9	=	⊙.	0	_	0	00	20	က	9	6	<b>\$</b> \$	n ,	-	9
				<u>~</u>	-2	4	4	-v	_	_	_	_	_			ಎ	_			_ !	400

are constructed in the yard originally belonging to the front houses. have passages at the back. In 440 of these Courts the houses are back to back.

front the privies in rear of front street.

abut on gardens.

", abut on open yards.
", have no privies, water closets or conveniences of any kind.
", the covered entrance is a tunnel only 5 feet 4 inches high, and the Court is below the level of the street, there are water closets under the footway.
there is a division wall separating them from the Court in the adjoining street. Whatever amount of success has attended the enforcement of cleanliness is due in a great measure to the periodical inspections of the Sub-Committee, a duty often disgusting, and always disagreeable, but attended with excellent results. These visits give the Inspectors an invaluable moral support, and show the people that the operation is one of sympathy and kindness, not of punishment.

The Bye-laws were passed by the Council on the 9th March, 1859, and are as follow:—

- 1. Whenever tenants or occupiers of several houses in courts, alleys, streets, and other places within the Borough have the right to use in common any middenstead or privy, the several persons having such right shall be and they are hereby required to keep the internal walls, floors, seats, and fittings of such middenstead or privy thoroughly clean, so that the same is not a nuisance or annoyance to any inhabitant of the said Borough.
- 2. That if any privy or middenstead so used in common, or the walls, floors, seats, or fittings thereof, or any of them, shall be in such a state or condition as to be a nuisance or annoyance to any inhabitant of the Borough for want of proper cleansing thereof, as aforesaid, then the persons having the use in common as aforesaid, shall severally be liable to a penalty not exceeding forty shillings, and a further penalty not exceeding five shillings for every day during which the same shall remain in such state or condition.

All the courts of the Borough have been periodically inspected, some more than once a day. The following is a return of the parties summoned for infraction of the Bye-laws from April, 1859, to 31st December, 1862, with the result:—

Summoned.	ACQUITTED.	Fined.	War- rants issued.	Paid.	Sent to gaol.	Left.
541	137	1/-     2/-     2/6     3/6     4/-     5/-     5/6     9/6     14/6       4     178     80     1     3     126     2     9     1	66	19	12	35

The cost of the Staff from its appointment in 1858 to the 31st December, 1862, has been as follows:—

· · · · · · · · · · · · · · · · · · ·		II COO I	OLLO	. ~ .			
1858	-	-	-	-	£16	16	0
1859	_	-	-	-	124	16	0
1860	_	-	-	-	124	16	0
1861	_	-	-	-	219	0	0
1862	-	-	-	-	270	0	0
		Total	_	_	£755	8	0

But although this new staff under the directions of the Committee have unquestionably done good, the real source of the evil is not reached by it. The middens still exist to pollute the air of the place.

In some of the courts, as the returns show, water closets have been substituted for the common privy; and, although in some instances with good effect, yet in the majority of cases, arising from abuse, from ignorance, or from intermittent or deficient supply of water, they have proved failures.

In my Report to the Health Committee in 1848 I advocated the introduction of water closets to courts and small dwellings, but remarked that the closet should be adapted to the place it is to occupy and to the habits of the users. I there described a kind of closet adapted for back yards, courts, and public necessaries. These have been largely introduced into public institutions, schools, &c., and an experience of their working of nearly sixteen years' duration warrants the conclusion that they admirably serve their purpose.

But in order that they may effectually do so, it is requisite, as stated in my report of 1848, that the control of them should not be left to the persons using them, but that they should be managed by servants of the Corporation.

With this view, I have at page 21, proposed an alteration in the organization of the scavenging staff, whereby this duty could be accomplished in combination with the scavengers ordinary work; securing economy in the use of the water and preventing injury to the apparatus, without entailing additional expense.

There is another point, too, on which some improved course of action is required. The flagging of courts and passages is laid and maintained by the owner or owners, but it often happens that the surface of a court gets out of order, particularly in courts occupied by oakum pickers and chip dealers, who use the flagged area as a workshop, and speedily contrive to break or displace the stones in cutting old ropes or in cleaving large billets of wood.

Now, the displaced or broken flags too frequently have a most prejudicial effect on the health of the inhabitants directly by forming pools of filth, and indirectly by so disarranging the surface that the liquids cannot find their way into the drains, and the whole place becomes filthy. So long as the process of repair has to be effected by serving notice on the owers—and there are many owners in a court—and so long as property changes hands in these places as frequently as at present, we must expect a continuance of the evils arising from broken and disarranged flagging above spoken of The remedy appears to be to regard these places as ordinary streets subject to repair by the authorities. They would then, after being put in perfect order by their owners, or by the Committee at the expense of the owners, be adopted and maintained as streets by the public.

The above remarks and suggestions as to the improvement of courts, apply only to such as are susceptible of improvement. An investigation of the Table No. 11, will show to the Committee that in very many cases demolition is the only cure.

The works which have been enumerated and described are comprehended in the ordinary duties of the staff of the Health Committee. But a great amount of work for other Committees of the Council has been done, some of which is here mentioned.

- 1. Plans for the various Improvement Committees, including one showing the projected Boulevards on a scale of six inches to the mile, and detailed reports and estimates to accompany the plans.
- 2. Detailed survey for the Parliamentary plans of the improvement in Dale-street.
- 3. Detailed plans and models of the projected improvement of the approaches to the Landing Stages.
- 4. Report to the Special Improvement Committee by the Borough Engineer in April, 1859, accompanied by plans and documents, and the detailed survey for the Parliamentary plans of the improvements recommended by that Committee for Session 1860.
  - 5. Report on Tramways, with plans, estimates, and models.
  - 6. Plans for the proposed Public Offices.
- 7. Various plans for the Baths Committee. 1. For Bath at Old Reservoir, Everton Valley. 2. For Baths at Margaret-street, including working drawings, specifications, &c. These Baths are now in process of erection.
- 8. For the Watch Committee. 1. The usual work of inspector of lighting, including reports on application for lighting; also, for the lighting of new streets, all of which are accompanied by plans.

  2. Designs for large lamps for places of refuge. 3. Plans, specifica-

tions, &c., for fitting up testing-room and apparatus, and subsequently plans and specifications for the erection of an independent building for the accommodation of this branch of the public service.

In conclusion, I may be permitted to congratulate the Committee on the fact that, notwithstanding the enormous amount of work executed, the greater portion of which has interfered with private rights, no unfriendly feeling has been manifested by any of the parties affected; but, on the contray, your operations have been rightly appreciated, and not a single claim for compensation has arisen either in respect of damage to property or injury to the person.

I have the honour to be, Sir,
Your most obedient Servant,
JAS. NEWLANDS,
BOROUGH ENGINEER.

Liverpool Public Offices, February, 1863.

## TABLE No. 1.

## LIST OF SEWERS CONSTRUCTED IN THE BOROUGH OF LIVERPOOL $$F_{\rm ROM}$$ 1856 to 1862 Inclusive,

SHEWING THEIR DIMENSIONS, LENGTH, COST, AND AVERAGE COST PER LINEAL YARD.

FER LINEAL	IAILD.		
PARISH OF LIVER	POOL, 18	856.	
No. 2 Sewe	R.		
NAMES OF STREETS.	LENGTH IN YARDS.	COST.	AVERAGE COST PER LINEAL YARD.
Parliament-street	53	£ s. d. 54 2 1	£ s. d. 1 0 5
No. 3 Sewe	R.		
Chapel-street	78	1 . 123 9 10	1 11 8
No. 4 Sewe	R.		
Ascot-street Athol-street Back Little Canning-street , Peach-street , Sandon-street Blenheim-street Challinor-street Challinor-street Charlotte-street Cross-street Evans-street Fairhurst-street Greenland-street. Henry-street Lawson street Lightbody-street Little Canning-street , Huskisson-street , Walnut-street London-road, Branch on South Side Mathew-lane. Melville-place Menai-street Myers-street Newport-street Newport-street Parr-street Queen Anne-street Parr-street Queen's Dock, East Side Rossoe-street Stanley-place Steele-street Turner-street Turner-street Turner-street Union Dock, East Side Walnut-street Turner-street Turner-street Turner-street Union Dock, East Side Walnut-street	22 98½ 44½ 27⅓ 31 314 41 42 22 11 73¾ 147½ 137 13 202⅓ 111 105 46½ 27 43 200⅓ 96 8 11 19 14⅓ 12 17 13 14⅓ 12 17 14⅓ 14⅓ 14⅓ 14⅓ 14⅓ 14⅓ 14⅓ 14⅓	17 10 2 9; 12 3 33 12 0 24 2 2 23 0 5 217 6 2 23 7 8 41 10 9 18 5 6 11 18 7 77 15 7 135 5 7 125 5 0 10 15 5 182 11 2 116 2 0 82 17 3 41 9 2 28 12 6 33 4 1 179 7 6 63 14 0 12 3 4 12 17 3 14 5 3 95 3 7 11 5 4 27 3 0 96 2 2 41 16 10 31 17 4 27 3 0 9 8 9 82 9 10 11 18 7 42 13 7 177 4 4 105 0 4	0 15 11 0 19 0 0 15 1 0 17 8 0 14 10 0 13 10 0 11 5 0 19 9 0 16 8 1 1 8 1 1 1 1 0 18 3 0 16 7 0 18 1 1 0 11 0 15 9 0 17 10 1 1 2 0 15 5 0 17 11 0 13 3 1 10 5 1 3 4 0 15 9 0 17 10 0 13 11 0 15 9 0 17 10 0 17 10 1 1 2 5 0 15 5 0 17 11 0 13 3 1 10 5 1 3 4 0 15 9 0 17 10 0 13 11 0 15 9 0 17 10 0 13 11 0 15 9 0 17 10 0 18 1 1 1 1 1 1 1 1 1 1 1 1 1 1 1 1 1 1

Aintree-street	VANDO AT CONTROL	LENGTH	000*	AVERAGE COS
Aintree-street	NAMES OF STREETS.		COST.	LINEAL YARD
Bolton-street				
Eccles-street	Aintree-street		18 3 9	0 15 10
Lad-lane	Bolton-street			
Mercer's-court				
Millard-street   9   9   8   1   1   0   1   1   1   1   1   1   1				
Wellington-street				
Walmsley-street		-		
No. 8 Sewer.   Sewer.   No. 8 Sewer.   No. 9 Sewe				
No. 8 Sewer.   Back Ranelagh-place   24	warmstey-screet		13 13 8	0 10 0
Back Ranelagh-place   24			239 17 9	
Bolton-street	No. 8 Sewe	₹.		
Colquitt-street	Back Ranelagh-place	24		0 8 4
Hackin's Hey				
Laurel-street Passage				
No. 9   Sewer.				
No. 9 Sewer.   Sidney-street Passage   Sidney-street East (Passage N. of)   17   11   3   11   0   13   2   2   2   3   6   0   7   9   9   17   34   7   5   1   3   1   0   13   2   2   2   3   7   5     2   3   4   7   5     3   4   7   5     3   4   7   5     3   4   7   5     3   4   7   5     3   3   3   3   3   3   3   3	Laurel-street Passage	003		0 11 9
Laurel-street Passage   60   23   3   6   0   7   9		159	81 13 6	1
Township of Everton, 1856.   No. 4 Sewer.	No. 9 Sewe	₹.		
TOWNSHIP OF EVERTON, 1856.  No. 4 SEWER.  Alma-street		60		
TOWNSHIP OF EVERTON, 1856.  No. 4 SEWER.    Alma-street	Sidney-street East (Passage N. of)	17	11 3 11	0 13 2
No. 4 Sewer.   241	•			1
Ann-street       40       34 19 4       0 17 6         Bala-terrace       30       20 17 3       0 13 11         Blythe-street       27       23 5 7       0 17 3         Buckingham-street       16       31 11 8       1 19 6         Elias-street       16       30 6 8       1 17 11         Ellison-street       291       195 14 1       0 13 5         ", " Passage       157       121 7 8       0 15 5         Gordon-street       8       12 3 4       1 10 5         Higham-street       8       12 3 4       1 10 5         Hughes-street       28½       23 4 2       0 16 3         Kilshaw-street       379½       322 18 2       0 17 0         McGregor-street       370½       37 37 13 3       1 0 4         Mount-street       89½       76 1 11       0 17 0         Netherfield-road North       176       182 16 10       1 0 9         Portland-place       33½       16 5 7 0 9 9       9         Roscommon-street       25½       46 14 8       0 11 7         Salisbury-street       66 50 15 6       0 15 5         Sanderson-street       24½       22 5 0       0 18 2         S		77	34 7 5	
Bala-terrace       30       20 17 3       0 13 11         Blythe-street       27       23 5 7       0 17 3         Buckingham-street       16       31 11 8       1 19 6         Elias-street       16       30 6 8       1 7 11         Eliss-street       291       195 14 1       0 13 5         Gordon-street       16       26 14 8       1 13 5         Hill-street       8       12 3 4       1 10 5         Higham-street       8       12 3 4       1 10 5         Hughes-street       28½       23 4 2       0 16 3         Kishaw-street       370½       322 18 2       0 17 0         McGregor-street       37       37 13 3       1 0 4         McOrregor-street       89½       76 1 11       0 17 0         Netherfield-road North       176       182 16 10       1 0 9         Portland-place       33½       16 5 7 0 9 9       9         Roscommon-street       253¼       146 14 8 0 11 7       7         Salisbury-street       66       50 15 6 0 15 6       0 15 5         Sanderson-street       24½       22 5 0       0 18 2         South-street       46½       48 19 7       1 1 0		RTON, 18		
Blythe-street         27         23         5         7         0         17         3           Buckingham-street         16         31         11         8         1         19         6           Elias-street         16         30         6         8         1         17         11           Ellison-street         291         195         14         1         0         13         5           Gordon-street         16         26         14         8         1         3         4         1         13         5           Hill-street         8         12         3         4         1         10         5           Higham-street         8         12         3         4         1         10         5           Hughes-street         28½         23         4         2         0         16         3         1         10         5           Hughes-street         37½         322         18         2         0         17         0         16         3         11         0         4         10         1         0         10         4         0         17         0	No. 4 Sewe	RTON, 18 r. 241	356. 222 18 7	0 18 6
Buckingham-street         16         31 11 8         1 19 6           Elias-street         16         30 6 8         1 17 11           Ellison-street         291         195 14 1         0 13 5           , Passage         157         121 7 8         0 15 5           Gordon-street         16         26 14 8         1 13 5           Hill-street         8         12 3 4         1 10 5           Higham-street         8         12 3 4         1 10 5           Hughes-street         28½         23 4 2         0 16 3           Kilshaw-street         379½         322 18 2         0 17 0           McGregor-street         37         37 13 3         1 0 4           Mount-street         89½         76 1 11         0 17 0           Netherfield-road North         176         182 16 10         1 0 9           Portland-place         33½         16 5 7 0 9 9         9           Roscommon-street         25¾         16 14 8 0 11 7         1 0           Salisbury-street         66         50 15 6 0 15 5         0 15 5           Sanderson-street         24½         22 5 0 0 18 2         0 18 2           South-street         46½         48 19 7 1 1 0	No. 4 SEWE Alma-street Ann-street	RTON, 18	222 18 7 34 19 4	0 18 6 0 17 6
Elias-street       16       30 6 8       1 17 11         Ellison-street       291       195 14 1       0 13 5         ", "Passage       157       121 7 8       0 15 5         Gordon-street       16       26 14 8       1 13 5         Hill-street       8       12 3 4       1 10 5         Higham-street       8       12 3 4       1 10 5         Hughes-street       28½       23 4 2       0 16 3         Kilshaw-street       379½       322 18 2       0 17 0         McGregor-street       37 37 13 3       1 0 4       0 17 0         McGregor-street       89½       76 1 11       0 17 0         Netherfield-road North       176       182 16 10       1 0 9         Portland-place       33½       16 5 7 0 9 9       9         Roscommon-street       253½       146 14 8       0 11 7         Salisbury-street       66       50 15 6       0 15 5         Sanderson-street       24½       22 5 0       0 18 2         South-street       46½       48 19 7       1 1 0         St. George's-street       74       69 14 8       0 18 10         Victoria-street       10       8 10 8 0 17       1	No. 4 SEWE  Alma-street  Ann-street  Bala-terrace	RTON, 18 R. 241 40 30	222 18 7 34 19 4 20 17 3	0 18 6 0 17 6 0 13 11
Ellison-street       291       195 14 1       0 13 5         , , , Passage       157       121 7 8 0 15 5         Gordon-street       16 26 14 8 1 13 5         Hill-street       8 12 3 4 1 10 5         Higham-street       8 12 3 4 2 0 16 3         Hughes-street       28½ 23 4 2 0 16 3         Kilshaw-street       379½ 322 18 2 0 17 0         McGregor-street       37 37 13 3 1 0 4         Mount-street       89½ 76 1 11 0 17 0         Netherfield-road North       176 182 16 10 1 0 9         Portland-place       33½ 16 5 7 0 9 9         Roscommon-street       253½ 146 14 8 0 11 7         Salisbury-street       66 50 15 6 0 15 5         Sanderson-street       24½ 22 5 0 0 18 2         South-street       46½ 48 19 7 1 1 0         St. George's-street       74 69 14 8 0 18 10         Victoria-street       10 8 10 8 0 8 0 17 1         Westbourne-street       278 241 5 3 0 17 4	No. 4 SEWE  Alma-street Ann-street Bala-terrace Blythe-street	RTON, 18 R. 241 40 30 27	222 18 7 34 19 4 20 17 3 23 5 7	0 18 6 0 17 6 0 13 11 0 17 3
"""       Passage       157       121       7       8       0       15       5       5       6       30       14       8       1       13       5       5       5       11       3       4       1       10       5       5       12       3       4       1       10       5       5       12       3       4       1       10       5       5       12       3       4       1       10       5       5       11       10       5       5       11       10       5       5       11       10       5       6       12       3       4       1       10       5       7       12       3       4       1       10       5       2       11       10       5       2       11       0        10       3       2       12       2       0       16       3       3       1       0       4       4       10       1       0       9       9       11       0       10       1       0       9       9       9       10       1       0       9       9       9       11       1       0       1       1       <	No. 4 SEWE  Alma-street Ann-street Bala-terrace Blythe-street Buckingham-street	RTON, 18  241 40 30 27 16	222 18 7 34 19 4 20 17 3 23 5 7 31 11 8	0 18 6 0 17 6 0 13 11 0 17 3 1 19 6
Gordon-street         16         26 14 8         1 13 5           Hill-street         8         12 3 4         1 10 5           Higham-street         8         12 3 4         1 10 5           Highes-street         28½         23 4 2         0 16 3           Kilshaw-street         370½         322 18 2         0 17 0           McGregor-street         37 37 13 3         1 0 4           Mount-street         89½         76 1 11 0 17 0           Netherfield-road North         176 182 16 10 1 0 9           Portland-place         33½ 16 5 7 0 9           Roscommon-street         253½ 146 14 8 0 11 7           Salisbury-street         66 50 15 6 0 15 5           Sanderson-street         24½ 22 5 0 0 18 2           South-street         46½ 48 19 7 1 1 0           St. George's-street         74 69 14 8 0 18 10           Victoria-street         10 8 10 8 0 8 0 17 1           Westbourne-street         278 241 5 3 0 17 4	No. 4 SEWE  Alma-street Ann-street Bala-terrace Blythe-street Buckingham-street Elias-street	RTON, 18 R.  241 40 30 27 16 16	222 18 7 34 19 4 20 17 3 23 5 7 31 11 8 30 6 8	0 18 6 0 17 6 0 13 11 0 17 3 1 19 6 1 17 11
Hill-street       8       12       3       4       1       10       5         Higham-street       8       12       3       4       1       10       5         Hughes-street       28½       23       4       2       0       16       3         Kilshaw-street       370½       322       18       2       0       17       3         McGregor-street       89½       76       1       11       0       17       0         Mount-street       89½       76       1       11       0       17       0         Netherfield-road North       176       182       16       10       1       0       9         Roscommon-street       253½       146       14       8       0       11       0       9       9         Roscommon-street       253½       146       14       8       0       15       5         Sanderson-street       24½       22       5       0       0       18       2         South-street       46½       48       19       7       1       1       0         St. George's-street       74       69       14<	No. 4 SEWE  Alma-street Ann-street Bala-terrace Blythe-street Buckingham-street Elias-street Ellison-street	RTON, 18 R.  241 40 30 27 16 16 291	222 18 7 34 19 4 20 17 3 23 5 7 31 11 8 30 6 8 195 14 1	0 18 6 0 17 6 0 13 11 0 17 3 1 19 6 1 17 11 0 13 5
$\begin{array}{c ccccccccccccccccccccccccccccccccccc$	No. 4 SEWE  Alma-street Ann-street Bala-terrace Blythe-street Buckingham-street Elias-street Ellison-street , , , Passage.	RTON, 18  241 40 30 27 16 16 291 157	222 18 7 34 19 4 20 17 3 23 5 7 31 11 8 30 6 8 195 14 1 121 7 8	0 18 6 0 17 6 0 13 11 0 17 3 1 19 6 1 17 11 0 13 5 0 15 5
$ \begin{array}{c ccccccccccccccccccccccccccccccccccc$	No. 4 SEWE  Alma-street Ann-street Bala-terrace Blythe-street Buckingham-street Elias-street Elison-street , , , Passage. Gordon-street	RTON, 18 241 40 30 27 16 16 291 157 16	222 18 7 34 19 4 20 17 3 23 5 7 31 11 8 30 6 8 195 14 1 121 7 8 26 14 8 12 3 4	0 18 6 0 17 6 0 13 11 0 17 3 1 19 6 1 17 11 0 13 5 0 15 5 1 13 5
McGregor-street         37         37 13 3         1 0 4           Mount-street         89½         76 1 11         0 17 0           Netherfield-road North         176         182 16 10         1 0 9           Portland-place         33½         16 5 7         0 9 9           Roscommon-street         253½         146 14 8         0 11 7           Salisbury-street         66         50 15 6         0 15 5           Sanderson-street         24½         22 5 0         0 18 2           South-street         46½         48 19 7         1 1 0           St. George's-street         74         69 14 8         0 18 10           Victoria-street         10         8 10 8 0 8 0 7         1           Westbourne-street         278         241 5 3 0 17 4	No. 4 SEWE  Alma-street Ann-street Bala-terrace Blythe-street Buckingham-street Ellias-street Ellison-street , , , Passage Gordon-street Hill-street Higham-street	241   40   30   27   16   16   291   157   16   8   8	222 18 7 34 19 4 20 17 3 23 5 7 31 11 8 30 6 8 195 14 1 121 7 8 26 14 8 12 3 4	0 18 6 0 17 6 0 13 11 0 17 3 1 19 6 1 17 11 0 13 5 0 15 5 1 13 5 1 10 5
Mount-street         89½         76 1 11         0 17 0           Netherfield-road North         176         182 16 10         1 0 9           Portland-place         33½         16 5 7 0 9 9           Roscommon-street         253½         146 14 8 0 11 7           Salisbury-street         66 50 15 6 0 15 6         0 15 7           Sanderson-street         24½         22 5 0 0 18 2           South-street         46¾         48 19 7 1 1 0           St. George's-street         7½         69 14 8 0 18 10           Victoria-street         10 8 10 8 0 8 0 17 1           Westbourne-street         278 241 5 3 0 17 4	No. 4 SEWE  Alma-street Ann-street Bala-terrace Blythe-street Buckingham-street Elias-street Elison-street , , , Passage. Gordon-street Hill-street Higham-street Hughes-street Hughes-street	241 40 30 27 16 16 291 157 16 8 8 28½	222 18 7 34 19 4 20 17 3 23 5 7 31 11 8 30 6 8 195 14 1 121 7 8 26 14 8 12 3 4 12 3 4 23 4 2	0 18 6 0 17 6 0 13 11 0 17 3 1 19 6 6 1 17 11 11 0 13 5 0 15 5 1 10 5 0 16 3
Netherfield-road North         176         182 16 10         1 0 9           Portland-place         33½         16 5 7         0 9 9           Roscommon-street         253½         146 14 8         0 11 7           Salisbury-street         66 50 15 6         0 15 5           Sanderson-street         2½½         22 5 0         0 18 2           South-street         46¾         48 19 7 1 1 0         1 0           St. George's-street         7½         69 1½ 8 0 18 10         0 18 10           Victoria-street         10 8 10 8 0 17 1         1         Westbourne-street         278 2½1 5 3 0 17 ½	No. 4 SEWE  Alma-street Ann-street Bala-terrace Blythe-street Buckingham-street Ellias-street Ellison-street ", ", Passage. Gordon-street Higham-street Higham-street Hughes-street Kilshaw-street	241   40   30   27   16   16   291   157   16   8   8   28½   379½	356.  222 18 7 34 19 4 20 17 3 23 5 7 31 11 8 30 6 8 195 14 1 121 7 8 26 14 8 12 3 4 12 3 4 23 4 2 322 18 2	0 18 6 0 17 6 0 13 11 0 17 3 1 19 6 1 17 11 0 13 5 1 10 5 1 10 5 0 16 3 0 17 0
Portland-place.         33½         16         5         7         0         9         9           Roscommon-street.         253½         146         14         8         0         11         7           Salisbury-street.         66         50         15         6         0         15         5           Sanderson-street         24½         22         5         0         0         18         2           South-street         46¾         48         19         7         1         1         0           St. George's-street         74         69         14         8         0         18         10           Victoria-street         10         8         10         8         0         17         4           Westbourne-street         278         241         5         3         0         17         4	No. 4 SEWE  Alma-street Ann-street Bala-terrace Blythe-street Buckingham-street Elias-street Elias-street , , , Passage. Gordon-street Hill-street Higham-street Hughes-street Kilshaw-street McGregor-street	241   40   30   27   16   16   291   157   16   8   8   28½   379⅓   37	222 18 7 34 19 4 20 17 3 23 5 7 31 11 8 30 6 8 195 14 1 121 7 8 26 14 8 12 3 4 12 3 4 12 3 4 23 4 2 322 18 2 37 13 3	0 18 6 0 17 6 0 13 11 0 17 3 1 19 5 0 15 5 1 10 5 0 16 3 0 17 0 1 1 0 1
Roscommon-street.       2534       146 14 8       0 11 7         Salisbury-street.       66       50 15 6       0 15 5         Sanderson-street       244       22 5 0       0 18 2         South-street       463       48 19 7 1 1 0       1 1 0         St. George's-street       74 69 14 8 0 18 10       0 18 10       0 17 1         Victoria-street       10 8 10 8 0 17 1       0 17 4         Westbourne-street       278 241 5 3 0 17 4	No. 4 SEWE  Alma-street Ann-street Bala-terrace Blythe-street Buckingham-street Elias-street Eliss-street Ellison-street , , , Passage Gordon-street Hill-street Higham-street Hughes-street Kilshaw-street McGregor-street Mount-street Mount-street	241   40   30   27   16   16   291   157   16   8   8   28½   379⅓   37   89½	222 18 7 34 19 4 20 17 3 23 5 7 31 11 8 30 6 8 195 14 1 121 7 8 26 14 8 12 3 4 12 3 4 12 3 4 23 4 2 32 18 2 37 6 1 11	0 18 6 0 17 6 0 13 11 0 17 3 1 19 6 1 17 11 0 13 5 0 15 5 1 10 5 0 16 3 0 17 0 1 0 4 0 17 0
Salisbury-street       66       50 15 6       0 15 5         Sanderson-street       24½       22 5 0       0 18 2         South-street       46%       48 19 7 1 1 0         St. George's-street       7½       69 14 8 0 18 10         Victoria-street       10 8 10 8 0 17 1         Westbourne-street       278       2½1 5 3 0 17 4	No. 4 SEWE  Alma-street Ann-street Bala-terrace Blythe-street Buckingham-street Elias-street Elison-street , , , Passage. Gordon-street Hill-street Higham-street Higham-street Kilshaw-street McGregor-street Mount-street Netherfield-road North	RTON, 18 R.  241 40 30 27 16 16 16 291 157 16 8 8 281 3791 37	222 18 7 34 19 4 20 17 3 23 5 7 31 11 8 30 6 8 195 14 1 121 7 8 26 14 8 12 3 4 12 3 4 12 3 4 12 3 4 12 3 4 12 3 4 13 3 1 14 8 15 1 8 16 8 17 1 8 18 1 8 19 5 1 8 10 7 8 10 8 1	0 18 6 0 17 6 0 13 11 0 17 3 1 19 6 6 1 17 11 11 10 5 5 1 10 5 5 0 16 3 0 17 0 0 17 0 0 1 0 9
Sanderson-street     241 22 5 0 0 18 2       South-street     463 48 19 7 1 1 0       St. George's-street     74 69 14 8 0 18 10       Victoria-street     10 8 10 8 0 17 1       Westbourne-street     278 241 5 3 0 17 4	No. 4 SEWE  Alma-street Ann-street Bala-terrace Blythe-street Buckingham-street Elias-street Ellison-street , , , Passage Gordon-street Higham-street Higham-street Higham-street Kilshaw-street McGregor-street Mount-street Mount-street Mount-street Notherfield-road North Portland-place	241 40 30 27 16 16 291 157 16 8 8 28½ 379⅓ 37 89½ 176 33½	222 18 7 34 19 4 20 17 3 23 5 7 31 11 8 30 6 8 195 14 1 121 7 8 26 14 8 12 3 4 12 3 4 12 3 4 23 4 2 322 18 2 37 13 3 76 1 11 182 16 10 16 5 7	0 18 6 0 17 6 0 13 11 0 17 3 1 19 6 1 17 11 0 13 5 1 10 5 1 10 5 0 16 3 0 17 0 1 0 4 0 17 0 9 9 9
South-street       463       48 19 7       1 1 0         St. George's-street       74       69 14 8       0 18 10         Victoria-street       10       8 10 8       0 17 1         Westbourne-street       278       241 5 3       0 17 4	No. 4 Sewe  Alma-street Ann-street Bala-terrace Blythe-street Blythe-street Bluckingham-street Elias-street Ellison-street Hils-street Hill-street Higham-street Higham-street Kilshaw-street Mont-street Mont-street Netherfield-road North Portland-place Roscommon-street	241   40   30   27   16   16   291   157   16   8   8   28½   379⅓   37   89½   176   33½   253¼   253¼	222 18 7 34 19 4 20 17 3 23 5 7 31 11 8 30 6 8 195 14 1 121 7 8 26 14 8 12 3 4 12 3 4 23 4 2 322 18 2 37 13 3 76 1 11 182 16 10 16 5 7 146 14 8	0 18 6 0 17 6 0 13 11 0 17 3 1 19 5 0 15 5 1 10 5 0 16 3 0 17 0 4 0 17 0 9 0 9 0 11 7
St. George's-street       74       69 14 8 0 18 10         Victoria-street       10       8 10 8 0 17 1         Westbourne-street       278       241 5 3 0 17 4	Alma-street Ann-street Bala-terrace Blythe-street Buckingham-street Elias-street Ellison-street Hill-street Higham-street Higham-street Higham-street Hoghes-street Kilshaw-street Mount-street Netherfield-road North Portland-place Roscommon-street Salisbury-street Salisbury-street	241   40   30   27   16   16   291   157   16   8   8   281   3791   37   891   176   331   2531   66	222 18 7 34 19 4 20 17 3 23 5 7 31 11 8 30 6 8 195 14 1 121 7 8 26 14 8 12 3 4 12 3 4 12 3 4 23 4 2 322 18 2 37 13 3 76 1 11 182 16 10 16 5 7 146 14 8 50 15 6	0 18 6 0 17 6 0 13 11 0 17 3 1 19 6 1 17 11 0 13 5 0 15 5 1 10 5 0 16 3 0 17 0 1 0 9 0 11 7 0 15 5
Westbourne-street	Alma-street Ann-street Bala-terrace Blythe-street Buckingham-street Elias-street Eliss-street Ellison-street , , , Passage. Gordon-street Hill-street Higham-street Kilshaw-street Kilshaw-street MoGregor-street Mount-street Netherfield-road North Portland-place Roscommon-street Salisbury-street Sanderson-street Sanderson-street	241 40 30 27 16 16 291 157 16 8 8 28½ 379⅓ 37 89½ 176 33¼ 253¼ 66 24¼ 46⅔	222 18 7 34 19 4 20 17 3 23 5 7 31 11 8 30 6 8 195 14 1 121 7 8 26 14 8 12 3 4 12 3 4 12 3 4 23 4 2 322 18 2 37 13 3 76 1 11 182 16 10 16 5 7 146 14 8 50 15 6 22 5 0 48 19 7	0 18 6 0 17 6 0 13 11 0 17 3 1 19 6 1 17 11 0 13 5 1 13 5 1 10 5 1 10 5 0 16 3 0 17 0 1 0 4 0 17 0 1 0 9 0 11 7 0 15 5 0 18 2 1 1 0
	Alma-street Ann-street Bala-terrace Blythe-street Buckingham-street Elias-street Eliss-street Ellison-street Hill-street Higham-street Higham-street Higham-street Higham-street Hogersor-street MoGregor-street Mount-street Notherfield-road North Portland-place Roscommon-street Salisbury-street Sanderson-street South-street South-street South-street	241 40 30 27 16 16 291 157 16 8 8 28½ 379⅓ 37 89½ 176 253⅓ 253⅓ 266 24⅙ 46⅔ 74	222 18 7 34 19 4 20 17 3 23 5 7 31 11 8 30 6 8 195 14 1 121 7 8 26 14 8 12 3 4 12 3 4 12 3 4 23 4 2 322 18 2 37 13 3 76 1 11 182 16 10 16 5 7 146 14 8 50 15 6 22 5 0 48 19 7 69 14 8	0 18 6 0 17 6 0 13 11 0 17 3 1 19 5 0 15 5 1 10 5 0 16 3 0 17 0 1 0 1 0 1 0 1 0 1 0 1 0 1 0 1 0
william-terrace, Sansbury-street	Alma-street Ann-street Bala-terrace Blythe-street Buckingham-street Elias-street Ellison-street Hill-street Hill-street Higham-street Higham-street Kilshaw-street McGregor-street Mount-street Netherfield-road North Portland-place Roscommon-street Salisbury-street Sanderson-street South-street St. George's-street Victoria-street Victoria-street	RTON, 18 R. 241 40 30 27 16 16 291 157 16 8 8 28½ 379⅓ 37 89½ 176 33½ 253⅓ 66 24⅙ 46⅔ 74 10	222 18 7 34 19 4 20 17 3 23 5 7 31 11 8 30 6 8 195 14 1 121 7 8 26 14 8 12 3 4 12 3 4 12 3 4 23 4 2 322 18 2 37 13 3 76 1 11 182 16 10 16 5 7 146 14 8 50 15 6 22 5 0 48 19 7 69 14 8 8 10 8	0 18 6 0 17 6 0 13 11 0 17 3 1 19 6 1 17 11 0 13 5 0 15 5 1 10 5 0 16 3 0 17 0 1 0 9 0 11 7 0 15 5 0 18 2 1 1 0 0 0 18 10
	Alma-street Ann-street Bala-terrace Blythe-street Buckingham-street Elias-street Eliss-street Ellison-street Hill-street Hill-street Higham-street Kilshaw-street Koergor-street Mount-street Netherfield-road North Portland-place Roscommon-street Salisbury-street Sanderson-street South-street St. George's-street Victoria-street Vestbourne-street Westbourne-street Westbourne-street	RTON, 18 R. 241 40 30 27 16 16 291 157 16 8 8 281 3795 37 891 2534 463 74 10 278	222 18 7 34 19 4 20 17 3 23 5 7 31 11 8 30 6 8 195 14 1 121 7 8 26 14 8 12 3 4 12 3 4 12 3 4 23 4 2 322 18 2 37 13 3 76 1 11 182 16 10 16 5 7 146 14 8 50 15 6 22 5 0 48 19 7 69 14 8 8 10 8 8 10 8 8 10 8	0 18 6 0 17 6 0 13 11 0 17 3 1 19 6 1 17 11 0 13 5 1 10 5 1 10 5 1 10 5 0 16 3 0 17 0 1 0 9 0 9 9 0 11 7 0 15 5 0 18 2 1 1 0 0 18 10 0 17 14

NAMES OF STREETS.	LENGTH IN YARDS.	co	ST.			PER	COST
Anderson street Aughton-street Clegg-street	142 155 12	£ 75 70 10	s. 4 9	d. 10 7 9	0	s. 10 9 17	d. 7 1 6
	309	156	4	2			
No. 8 Sewer							
Blythe-street passage	24 149 45½	10 74 34	10 1	9 0 1		8 10 15	7 0 0
No. 9 Sewer	2181	118	17	10			
Back Clarence-terrace		$ \begin{array}{r} 4 \\ 6 \\ 15 \\ 30 \\ 37 \\ \hline 358 \end{array} $	2 13 0 4 17 0 7 14 18 8 1 0 17	7 11 0 6 10 7 7 7 2 5 2 0 3 3 3 3		11 4 6 12 14 8 13 19 7 8 8 12 14	3 10 0 9 7 7 2 2 4 6 0 0 7 6 2
Back Sterling street Burton street Bury-street John's terrace Milford street Pleasant street Trent street	96 51 20 21 143 12 20	107 55 23 14 144 9 23	$\begin{array}{c} 4 \\ 1 \\ 12 \\ 19 \\ 7 \\ 1 \end{array}$	2 0 10 1 7 3 10	1	2 1 3 13 0 15 3	5 7 1 11 3 7 1
No. 8 Sewen	363	378	2	9	1		
Leekworth-street passage	29	13	1	0	0	9	0
Leekworth-street passage	43 57 62	,25 17 17	9	2 9 10	0 0	11 6 5	11 2 6
	162	60	6	9			

TOWNSHIP OF WEST	DERBY	, 1856.	-
No. 1 Sewe	R.		
· NAMES OF STREETS.	LENGTH IN YARDS.	COST.	AVERAGE COST PER LINEAL YARD
Wavertree-road, Outlet Sewer under Railway	65	£ s. d. 255 3 6	£ s. d. 3 18 6
No. 3 Sewe	R.		
Wavertree-road, Branch for Gasworks	72	172 8 5	2 7 11
29, '99	271	50 11 5	1 16 9
	991	222 19 10	<u> </u>
No. 4 Sewei	₹.	1	
Angela-street Chalmers-street Clarendon-street Edge-vale Elm-grove Forbes-street Garden-street Hume-street. Lord-street Macauley-street Packington-street Palmerston-street Spekeland street Walpole-street  No. 8 Sewer	26½ 29 27⅓ 23 56 25 12 26½ 139 24 29 206 24 696⅓ ::	16 7 4 16 2 1 24 19 2 23 0 7 23 11 4 24 16 11 5 1 0 15 18 0 115 13 2 23 10 2 19 11 9 17 15 11 19 8 2 138 19 2 19 8 1  504 2 10  18 14 7 10 13 1 6 0 0 57 3 5	0 12 4 0 11 9 0 18 3 1 0 0 0 8 5 0 19 11 0 8 5 0 12 0 0 17 9 0 19 7 0 13 6 0 12 3 0 13 5 0 13 6 0 16 2
	1581	92 11 1	
No 9. Sewer			
Cecil-street, passage 3  "" 4  Chalmers-street, 3  Clarendon-street "  "" S  Fairclough-lane 1  "" 2  Forbes-street, N  "" S  Hardwick-square Holt-street, S  "" N  "" N  Hyde-street, 6  "" 7  "" 8	122 58 28 4 528 61 92 27 20 491 89 96 64 64 52	52 14 6 21 19 6 11 9 10 1 9 8 26 8 8 30 0 5 43 14 3 13 7 8 12 14 11 19 16 1 42 5 0 53 11 10 27 15 10 24 16 11 19 18 10	0 8 8 0 7 7 7 0 8 3 0 7 5 0 10 0 0 9 10 0 9 6 0 9 11 0 12 9 0 8 0 0 9 6 0 11 2 0 8 8 0 7 9 0 7 8
Carried forward	879	402 3 11	

Dwens-street,   No.2   28				
Brought forward   S79	NAMES OF STREETS		COST	
Brought forward	Manager of Standards		0051.	
Macauley-street,       7			£ s. d.	£ s. d.
Department   Park   P	Brought forward	879	402 3 11	
Devents-street,   No. 2		311	11 1 7	
Stand-street,	Owens-street, ,, No.2	28	9 17 8	
Stand-street,	Packington-street, ,, 4	23		0 10 10
TOWNSHIP OF TOXTETH PARK, 1856.  No. 3 SEWER.  Park-street		508	19 18 3	0 7 10
No. 3 Sewer.   217   234   5   11   1   1   7		10121	455 11 0	
No. 3 Sewer.   217   234   5   11   1   1   7	TOWNSHIP OF TOXTET	H PARK	1856.	
No. 4 Sewer.   Sewe			-, 20001	
Ann.street	Park-street	217	234 5 11	1 1 7
Blair-street			·	
Blair-street		117	110 0 0	1 0 10 0
Carlton-street				
Clive-street				
Dantzic-street				
Frank-street         150         161 13 0 1 0 4         1 0 4         Grafton-street         12 16 0 0 1 1 6 8         1 6 8 0 15 9         1 6 8 0 15 9         1 6 8 0 15 9         1 6 8 0 15 9         1 6 8 0 15 9         1 6 8 1 1 0 6 14 1 0 18 1         1 1 1 1 0 1 8 1         1 1 1 1 1 1 0 1 8 1         1 1 1 1 1 1 1 1 1 1 1 1 1 1 1 1 1 1 1				
Carafton-street				
Hampton-street				
Llanrwst-street				
Liewellyn-street				
Mann-street       17°       11 15 0       0 13 10         Melbourne-street       92       50 0 0       0 10 10         Napier-street       74       62 3 0       0 16 10         Perrith-street       81       55 5 0       0 13 8         Southwell-street       42       55 9 4       1 6 5         Stanhope-street       21½ 28 4 9 1 6 6       6         " Windsor       52 37 12 10       0 14 6         Tamworth-street       93       88 8 11       0 19 0         Vaughan-street       95 94 15 4       0 19 11         Wood-street       13       9 10 5       0 14 8         No. 5 Sewer.         Clevedon-street       13       9 10 5       0 14 8         No. 8 Sewer.         Grafton-street       28       14 12 0       0 10 5         Windsor-street       28       14 12 0       0 10 5         No. 9 Sewer.				
Melbourne-street		$120\frac{1}{2}$		
Napier-street				
Perrith-street				
Southwell-street				
Stanhope-street       21 g 28 4 9 1 6 6 7 2 37 12 10 0 14 6 6 7 3 12 10 0 14 6 6 7 3 37 12 10 0 14 6 7 3 12 10 0 14 6 7 3 12 10 0 14 6 7 3 12 10 0 14 6 7 3 12 10 0 14 6 7 3 12 10 0 14 6 7 3 12 10 0 14 6 7 3 12 10 0 14 6 7 3 12 10 0 1 1 1 6 1 1 1 1 6 1 1 1 1 6 1 1 1 1		81		
Tamworth-street	Southwell-street	42		
Tamworth-street       93       88       8 11       0 19 0         Vaughan-street       95       94 15 4       0 19 11         Wood-street       57       61 7 9       1 1 6         No. 5 Sewer.         No. 5 Sewer.         Clevedon-street       13       9 10 5       0 14 8         No. 8 Sewer.         Grafton-street       92       73 0 0       0 15 10         Windsor-street       28       14 12 0       0 10 5         No. 9 Sewer.         No. 9 Sewer.         Ann-street, Brunswick-buildings       31       12 2 11       0 7 10         " " Kensington       31       15 10 11       0 10 0         " " Melbourne       31       13 12 11       0 8 10         " " Trevor       31       13 12 11       0 8 10         Bedford-street, Passage 12       35       15 18 9       0 9 1         Blair-street, Blair-place       37       13 0 9       0 7 1         " " Brewery-place       12       7 10 10       0 12 7         " " " Mason-place       13       3 18 10       0 6 1	Stanhope-street	211		
Vaughan-street       95       94       15       4       0       19       11         Wood-street       1519\$       1414       2       1       1       6       1       1       1       6       1       1       1       6       1	" Windsor	52	37 12 10	
No. 5   Sewer   No. 8   Sewer   No. 8   Sewer   No. 9   No.	Tamworth-street	93	88 8 11	
No. 5 Sewer.   Sewer.   No. 5 Sewer.   No. 8 Sewer.   No. 8 Sewer.   No. 8 Sewer.   No. 8 Sewer.   No. 9 Sewe	Vaughan-street	95	94 15 4	0 19 11
No. 5 Sewer.   13	Wood-street	57	61 7 9	1 1 6
No. 8   SEWER.   92   73 0 0   0 15 10		1519	1414 2 1	
No. 8 Sewer.   92	No. 5 Sewer			
Page	Clevedon-street	13	9 10 5	0 14 8
No. 9   SEWER   St.   12   0   0   10   5	No. 8 Sewer	: <b>.</b>		
No. 9   SEWER   St.   12   0   0   10   5	Grafton-street	92	73 0 0	0 15 10
No. 9 Sewer.   St.   12 0				
No. 9 SEWER         Ann-street, Brunswick-buildings       31       12       2       11       0       7       10         " Kensington " 31       31       15       10       11       0       10       0         " Melbourne " 31       31       13       12       11       0       8       10         " Trevor " 31       31       13       12       11       0       8       10         Bedford-street, Passage 12       35       15       18       9       0       0       1         Blair-street, Blair-place       37       13       0       9       0       7       1         " " Brewery-place       12       7       10       10       0       12       7         " " Mason-place       13       3       18       10       0       6       1				-
Ann-street, Brunswick-buildings       31       12       2 11       0       7 10         " " Kensington "       31       15 10 11       0 10 0         " " Melbourne "       31       13 12 11       0 8 10         " " Trevor "       31       13 12 11       0 8 10         Bedford-street, Passage 12 "       35       15 18 9       0 9 1         Blair-street, Blair-place "       37       13 0 9 0 7 1       0         " " Brewery-place "       12       7 10 10 0 12 7       0         " " Mason-place "       13       3 18 10 0 6 1	No 0 Commo		01140	1
" " Kensington "       31       15 10 11       0 10 0         " " Melbourne "       31       13 12 11       0 8 10         " Trevor "       31       13 12 11       0 8 10         Bedford-street, Passage 12       35       15 18 9       0 9 1         Blair-street, Blair-place       37       13 0 9       0 7 1         " " Brewery-place       12       7 10 10       0 12 7         " " Mason-place       13       3 18 10       0 6 1	NO. 9 SEWER	· ·		
""">""">""       Kensington       31       15 10 11       0 10 0         """>""">" Melbourne       31       13 12 11       0 8 10         31       13 12 11       0 8 10         Bedford-street, Passage 12       35       15 18 9       0 9 1         Blair-street, Blair-place       37       13 0 9       0 7 1         """>" Brewery-place       12       7 10 10       0 12 7         """>" Mason-place       13       3 18 10       0 6 1				
" " " Melbourne " " " " " " " " " " " " " " " " " " "	" " Kensington "	31		
""">"" Trevor       31       13 12 11       0 8 10         Bedford-street, Passage 12       35       15 18 9       0 9 1         Blair-street, Blair-place       37       13 0 9       0 7 1         """>" Brewery-place       12       7 10 10       0 12 7         """>" Mason-place       13       3 18 10       0 6 1		31	13 12 11	
Bedford-street, Passage 12       35       15 18 9       0 0 1         Blair-street, Blair-place       37       13 0 9       0 7 1         ", "Brewery-place       12       7 10 10       0 12 7         ", "Mason-place       13       3 18 10       0 6 1	TT .	31	13 12 11	
Blair-street, Blair-place       37       13       0       9       0       7       1         """>""       Brewery-place       12       7       10       10       0       12       7         """       Mason-place       13       3       18       10       0       6       1	Bedford-street, Passage 12	35	15 18 9	
, , Brewery-place	Blair-street, Blair-place	37		
", Mason-place 13 3 18 10 0 6 1	" " Brewery-place	12		
Carried forward 221 95 8 10	" " Mason-place			0 6 1
	Carried forward	221	95 8 10	

NAMES OF STREETS.	LENGTH IN YARDS.	COST.	AOERAGE COST PER LINEAL YARD
	<u> </u>	£ s. d.	£ s. d.
Brought forward	221	95 8 10	
Carlton-street, Passage 1	15	7 3 5	0 9 7
,, ,, ,, 3	49	21 12 1	0 8 10
Castle-street W., Joseph-place	16	7 6 8	0 9 2
,, Charles place	$16\frac{1}{2}$	7 6 10	0 8 11
Passage	571	20 8 0	0 7 1
Clevedon-street, Passage	863	41 11 9	0 9 7
Frank-street, Clynoy-terrace	25	10 17 11	0 8 9
" " Dinorwing-terrace	25	$\begin{array}{cccccccccccccccccccccccccccccccccccc$	0 7 8
" " Jones-place	10 24		0 9 5
" ,, Passage No. 1			0 5 10
, , , , 3	331		0 7 0
,, ,,	19	$\begin{array}{cccccccccccccccccccccccccccccccccccc$	0 4 1
Hampton atreat Popular place	50 22	$\begin{array}{cccccccccccccccccccccccccccccccccccc$	0 8 6
Hampton-street, Berkley-place	22	9 19 2	0 9 1
" Court No. 2	39	16 16 3	0 8 7
,, ,, 4	231	9 9 9	0 8 1
,, Friendship-place	54	18 2 4	0 6 9
	22	$9 \ 19 \ 2$	0 9 1
" , terrace " Jackson-place and Passage	631	27 6 5	0 8 7
Mone terroce	471	17 19 9	0 7 7
Mounington toward	281	13 11 10	0 9 6
Davis and A	22	8 19 2	0 8 3
", "Frinces-terrace" ", Union-terrace	22	8 19 2	0 8 2
,, William-terrace and Passage	51	32 7 10	0 12 8
Llanrwst-street, Belgrave-place	28	12 11 8	0 0 0
" Hope-place	25	11 5 5	0 9 0
" Jordan-terrace	34	16 6 2	0 9 7
" " Mill-place	201	10 15 0	0 8 1
" Passage N Jordan-terrace	291	13 5 3	0 9 0
,, ,, S ,, ,,	32	14 8 0	0 9 0
" " Union-place	261	11 7 6	0 8 7
" Wrexham-place	281	12 4 0	0 8 7
Llewellyn-street, Mona-terrace	37	15 14 6	086
" " Mostyn-terrace	35	14 17 6	086
" Llewellyn-terrace	35	14 17 6	086
" Orchard-place	251	10 17 0	086
,, Park-terrace	35	14 17 9	086
,, Passage S of ditto	35	14 17 9	086
" " Salisbury-terrace	29	12 6 6	086
,, Passage S of ditto	45	19 2 6	086
,, ,, S of Ann-street	42	17 17 0	086
" , Passage W of Mona-terrace	25	10 12 6	086
York-terrace	26	11 1 0	086
Lorton-street, Ann-place	51	24 3 9	0 9 6
" Lorton-place	30	14 0 0	0 9 4
,, ,, George's-place	47	21 10 3	0 9 2
Napier-street, Passage W of ditto	34	26 4 11	0 15 5
" " <u>E</u> "	40	18 13 8	0 9 4
» " " <u>E</u> "	35	17 18 8	0 10 3
Penrith-street, Passage N of ditto	- 39	16 6 0	0 8 4
Southwell street Tones towns	743	33 10 0	0 9 0
Southwell-street, Jones-terrace	25 25	11 11 0	0 9 3 0 8 4
,, Castle-place		10 9 0	
" " Southwell-terrace	32 19	$\begin{bmatrix} 9 & 1 & 0 \\ 8 & 0 & 0 \end{bmatrix}$	0 5 8 0 8 5
,, ,, Passage 4		8 0 0 34 10 3	
Carried forward.	511	04 10 9	0 13 1

	7		
NAMES OF STREETS.	LENGTH IN YARDS	cost.	AVERAGE COST PER LINEAL YARD.
Brought forward Vaughan-street ,, W ,, ,, ,, ,, ,, ,, ,, ,, ,, ,, ,, ,, ,,	2167\frac{1}{3} 34 66\frac{1}{2} 23 34\frac{1}{3}	£ s. d. 950 5 9 16 17 0 23 16 6 12 16 10 9 8 0	£ s. d.  0 16 5 0 6 2 0 11 2 0 5 6
	23256	1013 4 1	1
PARISH OF LIVER No. 3 Sewe	,	357.	
Anson-place Anson-street. Chadwick-street Chapel-street London-road. Oakes-street	$ \begin{array}{r} 59\frac{1}{3} \\ 76\frac{2}{3} \\ 69 \\ 78 \\ 114 \\ 28 \end{array} $	72 1 1 86 14 0 96 8 0 123 9 10 133 6 9 38 10 5	1 4 3 1 2 7 1 7 11 1 11 8 1 3 5 1 7 6
	425	550 10 1	
No. 4 Sewer			
Addison-street Almond-street Amber-street Anson-terrace Atkinson-terrace Atkinson-street Back Almond-street Bagging-entry Bailey-street Back Chatham-street , Peach-street , Sir Howard-street Birkett-street Bispham-street Bond-street Black Dowther-street Blackburne-place Cross-street Cumming-street Cumming-street Date-street Date-street Date-street Date-street Drinkwater-gardens Ellenborough-street Fontenoy-street Fontenoy-street Fortest-street Gibraltar-place Green-street Hart-street Lander-street Little Vine-street London-road Love-lane	109 100 10 52 38 43 11 97 133½ 90 98 107 107 153 229 53 35 32 20 308 310 93 57½ 23888 216 29 108 34 209 39 39 39 39	150 18 7 78 14 11 14 14 7 52 16 4 3 0 2 42 16 9 18 6 5 126 9 1 155 6 7 73 18 5 95 12 10 60 13 7 66 16 7 107 17 11 176 6 9 39 15 1 36 11 11 28 8 1 19 17 4 15 7 2 34 9 11 13 16 4 86 13 9 57 10 6 47 1 7 27 18 8 29 1 1 34 7 7 63 16 0 110 4 5 29 19 0 21 18 11 77 15 1 41 3 3	1 7 8 0 15 9 6 1 0 4 0 16 5 0 19 11 1 1 3 3 0 16 5 0 0 19 16 0 11 4 0 12 6 0 14 1 0 15 0 0 18 7 0 16 3 0 0 12 5 0 15 4 1 2 9 1 7 8 0 18 8 1 0 0 13 4 1 3 7 1 6 10 1 3 8 1 0 0 17 7 0 17 7 0 17 8 1 1 1 1 1 1 3 8 1 1 0 5 0 17 7 0 17 7 0 15 8 1 1 1 1 1 1 1 1 1 1 1 1 1 1 1 1 1
McKee-street Nile-street	$189\frac{1}{3}$	$ \begin{array}{cccccccccccccccccccccccccccccccccccc$	0 15 10 0 18 1
Carried forward	25021	2276 10 11	

NAMES OF STREETS.	LENGTH IN YARDS.	COST.	AVERAGE COST PER LINLAL YARD.
Brought forward Norris-place Oakes-street Oswald-street Palm-street Pilgrim-street Riding-street Scarlet-street Seymour-street Upper Newington Vine-street Walnut-street White-street White-street	2502½ 78 201 11½ 17½ 53½ 66 48 22 69 65 15	£ s. d. 2276 10 11 57 2 0 210 18 7 9 14 3 15 7 3 42 6 8 84 15 9 32 11 8 21 5 2 54 10 4 55 9 6 15 19 7 122 17 1	£ s. d.  0 14 8 1 1 0 0 17 2 0 17 9 0 15 10 1 5 8 0 13 7 0 19 4 0 15 10 0 17 1 1 1 4 1 1 9
	32614	2999 8 9	
No. 5 Sewer	<b>.</b>		
Burlington-street Latimer-street Lowther-street	160 16 127 	155 3 2 15 6 8 122 3 2 292 13 0	0 19 5 0 19 2 0 19 3
No. 7 Sewer		200 20	r
Back Chapel-street	8 <u>1</u> 23	4 13 6 68 1 7	0 11 8 2 19 2
	314	72 15 1	
No. 8 Sewer	₽.		
Back Chapel-street	19 32 16	$\begin{array}{cccccccccccccccccccccccccccccccccccc$	0 10 0 0 10 0 0 7 8
	67	31 12 10	
No. 9 Sewel	₹.		
Back Hope-place	88 <del>1</del> 12	29 8 2 4 16 0	0 6 8 0
	100g	34 4 2	
TOWNSHIP OF KIRK	DALE, 1	1857.	
No. 3 Sewer	₹.		
Barlow-lane Bootle-lane Castle-street Dingle-lane Morley-street Spellow-lane Walton-road	72 356 227 244 129 42 438 46	133 12 8 374 16 5 196 13 7 196 2 7 138 9 4 44 10 0 512 3 11 50 19 2	1 17 1 1 1 1 0 17 4 0 16 1 1 1 6 1 1 2 1 3 5 1 2 2
,, ,, ,, ,, ,, ,, ,, ,, ,, ,, ,, ,, ,,	40	00 20 %	

	LENGTH		AVERAGE CO
Alcock-buildings Back Castle-street "Barlow-street Bootle-lane Christopher-street "" Elizabeth-street Johnson-street King-street Mayfield-street Morley-court Netherfield-road North Pleasant-view Salop-street Summer-gardens	1N YARDS.  598 371 222 1211 222 178 20 471 471 19 98 12 341 3	COST.  £ s. d. 62 2 8 49 3 2 68 2 9 101 10 2 194 9 7 20 14 11 14 13 8 43 12 6 58 17 6 66 10 10 18 1 3 9 4 7 21 7 11 14 17 9 17 5 4 43 17 9	### STATE   FEE   LINEAL YAR    ### S. d.   1 0 10   1 6 3   0 18 11   0 16 8   0 17 6   1 3 6   0 14 8   0 16 2   1 4 10   0 18 0   0 13 5   0 13 2   1 2 6   1 10 10   1 8 9   1 5 6
Tetlow-street Thomaston-street Whitefield-lane	12 40 19	$\begin{array}{cccc} 12 & 12 & 0 \\ 43 & 8 & 11 \\ 14 & 2 & 11 \end{array}$	$\begin{array}{ c c c c }\hline 1 & 1 & 0 \\ 1 & 1 & 9 \\ 0 & 14 & 11 \\ \hline \end{array}$
	9125	874 16 2	
No. 8 Sewei			
Bootle-lane Passage, 1  "" 2  Brunswick-square  Elizabeth-street Passage, 2  "" 3  Gore-street North  Morley-court	18 1 28 50 95 50 33 16 290 1	13 16 1 11 14 5 23 17 10 50 11 6 36 13 9 31 16 6 6 8 0	0 15 1 0 8 4 0 9 7 0 10 8 0 14 8 0 19 3 0 8 0
No. 9 Sewer			
Bootle-lane Passage, 1 , , , , , , , , , , , , , , , , , ,	39 12 33 30 78 <sup>1</sup> / <sub>3</sub> 169 76 24 <sup>1</sup> / <sub>3</sub> 13	23 8 0 5 8 0 13 4 0 12 0 0 38 10 10 76 1 0 41 16 0 9 0 11 5 4 0	0 12 0 0 9 0 0 8 0 0 8 0 0 9 10 0 9 0 0 11 0 0 7 5 0 8 0
	4743	224 12 9	
TOWNSHIP OF EVE No. 3 Sewer		<b>57.</b>	
Everton Valley	42½ 74 27	$\begin{array}{cccccccccccccccccccccccccccccccccccc$	0 19 5 2 3 9 1 10 5

NAMES OF STREETS.	LENGTH IN YARDS.	COST.	AVERAGE COST
		£ s. d.	£ s. d.
Back Field-street	1481	117 2 11	0 15 9
" Exmouth-street	14	$14 \ 5 \ 10$	1 0 5
., Guilford-street	11	15 14 1	1 8 7
Breck-road	89	77 18 11	0 17 6
Brunel-street	27	19 11 3	0 14 6
Canton-street	17	12 10 1	0 14 9
	178	18 14 2	1 1 2
Dover-street	28	21 2 2	0 15 1
Eaton-place	78	59 12 0	0 15 3
Exmouth-street	28	32 15 4	1 3 5
Ellison-street	291	193 6 1	0 13 4
	157	128 15 7	0 16 5
			0 8 0
Congress towards	149		
George's-terrace ,	611	38 16 3	
Guilford-street	11	16 4 7	1 9 6
Hodgson-place	197	262 13 1	1 6 8
", ,, continuation	155	50 18 6	0 6 7
Margaret-street	177	136 19 7	0 15 6
Netherfield-place	52	51 6 8	0 19 9
Netherfield-road South	32	33 1 0	1 0 8
Newlands-street	13	12 10 5	0 19 3
Queen's-road	5	3 12 1	0 14 5
Salisbury-street	401	39 8 4	0 19 6
Salisbury-street Seacombe-street	50	23 3 1	0 9 3
,, ,, Passages	93	50 19 11	0 11 0
St. George's Hill	24	32 10 10	1 7 1
Typomouth street	43	33 10 7	0 15 7
Tynemouth-street	1		
Upper Roscommon-street	231	25 5 10	
Watmough-street	37	25 13 11	0 13 11
Wentworth-street	78	9 18 2	1 5 10
,, Passage	64	27 10 6	0 8 7
Whitefield-lane	272	125 14 0	0 9 3
	24131	1770 11 10	1
No. 5 Sewei	R.		
	104	89 7 0	0 14 5
Brow Side	124		
Brow Side	148	144 2 0	0 19 6
Brow Side Everton Terrace			0 19 8
Brow Side	272	144 2 0	0 19 6
No. 8 Sewer	148 272	233 9 0	
No. 8 Sewer Seacombe-street Passage	148 272 R. 70g	144 2 0 233 9 0 36 12 0	0 10 5
No. 8 Sewer	148 272	233 9 0	
No. 8 Sewer Seacombe-street Passage	148 272 R. 70g	144 2 0 233 9 0 36 12 0	0 10 5
No. 8 Sewer Seacombe-street Passage	148 272 3. 701 25 951	144 2 0 233 9 0 36 12 0 15 0 0	0 10 5 0 12 0
No. 8 Sewer  Seacombe-street Passage Watmough-street.  No. 9 Sewer	148   272   R.   701   25   951   R.	144 2 0 233 9 0 36 12 0 15 0 0 51 12 0	0 10 5 0 12 0
No. 8 Sewer  Seacombe-street Passage Watmough-street  No. 9 Sewer  Belmont-road	$ \begin{array}{c c} 148 \\ \hline 272 \\ \hline R. \\ 701 \\ 25 \\ \hline 951 \\ \hline R. \\ 471 \end{array} $	144 2 0 233 9 0 36 12 0 15 0 0 51 12 0 212 10 11	0 10 5 0 12 0
No. 8 Sewer  Seacombe-street Passage Watmough-street.  No. 9 Sewer  Belmont-road Eaton-place Passage	$ \begin{array}{c c} 148 \\ \hline 272 \\ \hline R. \\ \hline 70\frac{1}{8} \\ 25 \\ \hline 95\frac{1}{3} \\ R. \\ \hline 471 \\ 26\frac{1}{3} \\ \end{array} $	36 12 0 15 0 0 51 12 0 212 10 11 10 19 0	0 10 5 0 12 0
No. 8 Sewer  Seacombe-street Passage Watmough-street  No. 9 Sewer  Belmont-road Eaton-place Passage Ellison-street ,	$ \begin{array}{c c} 148 \\ \hline 272 \\ \hline R. \\ 701 \\ 25 \\ \hline 951 \\ \hline 8. \\ 471 \\ 261 \\ 6 \end{array} $	144 2 0 233 9 0 36 12 0 15 0 0 51 12 0 212 10 11 10 19 0 2 8 0	0 10 5 0 12 0
No. 8 Sewer  Seacombe-street Passage Watmough-street  No. 9 Sewer  Belmont-road Eaton-place Passage Ellison-street ,	$ \begin{array}{c c} 148 \\ \hline 272 \\ \hline 3. \\ \hline 701 \\ 25 \\ \hline 951 \\ \hline 8. \\ 471 \\ 261 \\ 6 \\ 26 \end{array} $	144 2 0  233 9 0  36 12 0  15 0 0  51 12 0  212 10 11  10 19 0  2 8 0  7 16 0	0 10 5 0 12 0 0 0 9 0 0 8 4 0 8 0 0 6 0
No. 8 Sewer  Seacombe-street Passage Watmough-street  No. 9 Sewer  Belmont-road Eaton-place Passage Ellison-street , , , , , , , , , , , , , , , , , ,	148   272   3.   70½   25   95½   8.   471   26⅓   6   26   147	233 9 0  233 9 0  36 12 0 15 0 0  51 12 0  212 10 11 10 19 0 2 8 0 7 16 0 61 17 3	0 10 5 0 12 0 0 12 0 0 8 4 0 8 0 0 6 0 0 8 5
No. 8 Sewer  Seacombe-street Passage Watmough-street  No. 9 Sewer  Belmont-road Eaton-place Passage Ellison-street ,	$ \begin{array}{c c} 148 \\ \hline 272 \\ \hline 3. \\ \hline 701 \\ 25 \\ \hline 951 \\ \hline 8. \\ 471 \\ 261 \\ 6 \\ 26 \end{array} $	144 2 0  233 9 0  36 12 0  15 0 0  51 12 0  212 10 11  10 19 0  2 8 0  7 16 0	0 10 5 0 12 0 0 0 9 0 0 8 4 0 8 0 0 6 0

NAMES OF STREETS.	LENGTH IN YARDS.	COST.	AVERAGE COST PER 'LINEAL YARD.
Brought forward	710\frac{1}{3} 24 35\frac{1}{3} 40 7 816\frac{2}{3}	£ s. d. 306 18 4 9 19 0 13 3 7 14 11 8 3 10 0	£ s. d.  0 8 4 0 7 6 0 7 4 0 10 0
			1
TOWNSHIP OF WEST No. 3 SEWI		1857.	
Chatsworth-street Wavertree-road	348 <del>3</del> 446	$\begin{array}{cccccccccccccccccccccccccccccccccccc$	$\begin{array}{c ccccccccccccccccccccccccccccccccccc$
	7943	838 11 11	
No. 4 Sewe	R.		,
Back Hutchinson-street.  " Mount Vernon-green Clarence-street, Lord-street " , Chatsworth-street Cobden-street Duke-street Ellesmere-street Goulding-street Harbord-street Helena-street Juno-street Leyland-street Lissant-street, E. End " " Lord-street Loval-street Nelson-road Sandon-street Sophia-street Spekeland-street Spekeland-street Spekeland-street Squires-street, Lord-street Squires-street, Lord-street Troughton-street Troughton-street " " Lord-street Troughton-street " " Lord-street Troughton-street " " Lord-street Troughton-street " " Lord-street Wavertree-road Woodside-street	62 59 25½ 213 52 64 53 41½ 212 24 43 11½ 21½ 30½ 83⅓ 40 219 48⅓ 53 58 206 26 11½ 11½ 21½ 11½ 11½ 11½ 11½ 11½	58 6 11 38 10 3 17 19 7 19 4 3 22 12 10 68 12 8 46 1 1 38 19 9 191 8 1 20 10 0 38 17 11 11 4 9 20 16 4 20 12 8 46 3 9 35 7 8 187 2 10 55 15 7 42 0 1 60 19 1 138 19 2 17 19 10 8 14 9 16 18 4 8 17 3 17 19 0 54 19 9 116 1 9	0 18 10 0 13 1 0 14 1 0 17 8 0 8 9 1 1 5 0 17 5 0 18 9 0 18 1 0 18 1 0 19 7 0 19 4 0 13 7 0 11 1 0 17 8 0 17 1 1 2 11 0 15 10 1 1 0 0 13 6 0 13 1 0 15 10 1 1 5 0 18 10 1 1 5 0 18 10 1 1 5 0 17 5 0 18 1 0 19 7 0 19 4 0 10 17 1 1 2 11 0 15 10 1 1 0 15 10 1 1 1 0 15 10
	17481	1421 15 11	
No. 5 Sewei	R.		
Marsden-street	44	33 4 8	0 15 1
No. 8 Sewer	<b>.</b>		
Back Bolton-street	120	28 8 9 68 1 11	0 12 1 0 11 4
	167	96 10 8	

No. 9 Sewe	R.		
NAMES OF STREETS.	LENGTH IN YARDS.	COST.	AVERAGE COS PER LINEAL YAR
Character P. T.	104	£ s. d.	£ s. d.
Chatsworth-street, Passage E	104	52 0 0	0 10 0
Clarence-street, N. S	124 35	59 6 8 17 10 2	0 9 7 0 10 0
Cobden-street, Passage W. S.	25	11 14 5	0 9 5
George's-terrace	211	7 5 10	0 6 8
Gilbert-terrace	221	8 19 3	0 8 0
Goulding-street, Passage 6	881	32 3 7	0 7 3
, , , , ,	231	15 7 6	0 13 2
Helena-street , 4	113	0 11 2	0 8 4
Howhard street	61	$\begin{array}{cccccccccccccccccccccccccccccccccccc$	0 6 8
lune atreat	156	98 8 9	0 12 7
Lovat-street " 2	100	4 0 0	0 8 0
" " Passage	36	18 14 2	0 10 5
Luther-terrace	401	8 13 9	0 4 4
Mount Vernon-terrace and Passage	35	14 1 9	0 8 1
Spekeland-street, Passage S	313	18 3 6	0 11 6
St. Arnaud-street ,, N.	688	43 13 1	0 12 9
137 . 1 . 1	72	$\begin{array}{cccccccccccccccccccccccccccccccccccc$	3 12 1
Woodside-street , 3	87 54	$\begin{array}{cccccccccccccccccccccccccccccccccccc$	0 6 6
,, ,, ,, ,, ,, ,, ,, ,, ,, ,, ,, ,, ,,			0 8 2
	11381	543 18 11	-
TOWNSHIP OF TOXTE	TH PARI	X, 1857.	
No. 3 Sewe	R.		
Bedford-street	14	18 5 10	1 6 2
Mill-street	16	17 11 11	1 2 0
Park-street	3551	392 16 3	1 2 1
	3851	428 14 0	1
No. 4 Sewer	R.		
Aberdeen-street	224	18 9 1	0 16 5
Arthur-street	20	13 8 4	0 13 5
Ball's-court	323	$\begin{array}{cccccccccccccccccccccccccccccccccccc$	$\begin{bmatrix} 0 & 12 & 1 \\ 0 & 15 & 0 \end{bmatrix}$
Back Mill-street West Branch to Pit Lodge-lane	81	$\begin{array}{cccccccccccccccccccccccccccccccccccc$	$\begin{array}{c ccccccccccccccccccccccccccccccccccc$
Brenton-street	24	20 17 0	0.17  4
			0 18 9
	24	22 10 0	
Collins-street	24 24	22 10 0 25 17 6	1 1 7
Collins-street Caple-street Catherine-street		$\begin{array}{cccccccccccccccccccccccccccccccccccc$	0 10 10
Collins-street Caple-street Catherine-street	24 150 95	25 17 6 81 4 3 62 15 4	0 10 10 0 13 3
Collins-street Caple-street Catherine-street Church-street South	24 150 95 12	25 17 6 81 4 3 62 15 4 13 9 4	0 10 10 0 13 3 1 2 5
Collins-street Caple-street Catherine-street Church-street South Cummings-street.	24 150 95 12 25	25 17 6 81 4 3 62 15 4 13 9 4 24 4 0	0 10 10 0 13 3 1 2 5 0 19 4
Collins-street Caple-street Catherine-street Church-street South Cummings-street Exeter-street	24 150 95 12 25 67	25 17 6 81 4 3 62 15 4 13 9 4 24 4 0 47 0 5	0 10 10 0 13 3 1 2 5 0 19 4 0 14 0
Collins-street Caple-street Catherine-street Church-street South Cummings-street Exeter-street Fairview-place	24 150 95 12 25 67 83	25 17 6 81 4 3 62 15 4 13 9 4 24 4 0 47 0 5 59 8 7	0 10 10 0 13 3 1 2 5 0 19 4 0 14 0 0 14 4
Collins-street Caple-street Catherine-street Church-street South "" Cummings-street Exeter-street Fairview-place George's-street	24 150 95 12 25 67 83 1874	25 17 6 81 4 3 62 15 4 13 9 4 24 4 0 47 0 5 59 8 7 143 4 10	0 10 10 0 13 3 1 2 5 0 19 4 0 14 0
Collins-street Caple-street Catherine-street Church-street South "" Cummings-street Exeter-street Fairview-place George's-street Gibson-street	24 150 95 12 25 67 83	25 17 6 81 4 3 62 15 4 13 9 4 24 4 0 47 0 5 59 8 7 143 4 10	0 10 10 0 13 3 1 2 5 0 19 4 0 14 0 0 14 4 0 15 3
Collins-street Caple-street Catherine-street Church-street South  "" Cummings-street Exeter-street Fairview-place George's-street Gibson-street	24 150 95 12 25 67 83 1874 194	25 17 6 81 4 3 62 15 4 13 9 4 24 4 0 47 0 5 59 8 7 143 4 10 14 11 6	0 10 10 0 13 3 1 2 5 0 19 4 0 14 0 0 14 4 0 15 3 0 14 11
Collins-street Caple-street Catherine-street Church-street South  Cummings-street Exeter-street Fairview-place George's-street Gibson-street Haliburton-street High Park-street Jackson-street	24 150 95 12 25 67 83 1874 194 29	25 17 6 81 4 3 62 15 4 13 9 4 24 4 0 47 0 5 59 8 7 143 4 10 14 11 6 20 19 1 11 15 4 26 8 7	0 10 10 10 10 10 13 3 1 2 5 0 19 4 0 14 0 0 14 4 0 15 3 0 14 11 0 19 7 1 5 2
Collins-street Caple-street Catherine-street Church-street South Cummings-street Exeter-street Fairview-place George's-street Gibson-street Haliburton-street High Park-street	24 150 95 12 25 67 83 1874 194 29	25 17 6 81 4 3 62 15 4 13 9 4 24 4 0 47 0 5 59 8 7 143 4 10 14 11 6 20 19 1 11 15 4	0 10 10 0 13 3 1 2 5 0 19 4 0 14 0 0 14 3 0 15 3 0 14 11 0 14 1 0 19 7

Brought forward. Longville-street  "Incy-street Marshall-street Mill-street Mornington-street  Park-road Prince's-park Rhyl-street Rodney-street Roper's-row  "S. S. Toxteth-street Upper Essex-street  "Yere-street Yatos-street  Yatos-street  Yatos-street  "S. S. S	1580 \( \frac{1}{120} \) 14 \( 23 \) 64 \( 53 \) 143 \( 13\) \( 90 \) 214 \( 255 \) 77 \( 99 \) 10 \( 10 \) 138\( \frac{1}{2} \) 12 \( 13 \) 131 \( 73 \) 6	£ s. d. 1500 9 7 82 14 11 14 5 10 22 5 11 87 4 9 32 4 1 112 14 7 14 10 8 68 16 1 170 11 8 287 14 7 58 8 7 51 7 9 17 18 2 17 18 2 212 8 0 18 16 0 18 16 5 122 13 10 53 3 11 8 5 0	£ s. d.  0 13 9 1 0 5 0 19 5 1 7 3 0 12 2 1 0 0 1 1 10 0 15 3 0 15 11 1 2 7 0 15 2 0 11 5 10 1 15 10 1 10 9 1 11 4 1 8 11 0 18 9 0 14 7 1 7 6
No. 5 Sewei	3139	3006 8 6	
Back Chester-street	78 1	48 17 1	0 12 6
No. 8 Sewei		40 1, 1	1 0 12 0
Catherine-street, Passage E Toxteth-street, ,, No. 10	$ \begin{array}{c c} 30\frac{2}{3} \\ 149\frac{2}{3} \\ \hline 180\frac{1}{3} \end{array} $	16 8 10 66 0 5 82 9 3	0 10 9 0 8 10
No. 9 Sewe	R.		
Aberdeen-street Brenton-street. Catherine-street, Passage East Essex-street, , 16 , , , 17 , , 18  Haliburton-street Longville-street, Passage 1 , , , 2 , , , 3 , , , 4 , , , , 5 , , , , 10  Park-street Toxteth-street, Passage 2 , , , , , 4 , , , , 5 , , , , , 4 , , , , 5 , , , , , 10  Park-street Toxteth-street, Passage 2 , , , , , 4 , , , , , 5 , , , , , 6 Upper Essex-street.	6 6 6823 40 11 9 6 6313 16 3623 1913 77 1152 36 16 2813 25 3623 433 433	2 8 0 2 8 0 28 12 0 10 1 0 5 7 7 4 8 0 22 8 0 31 17 1 8 6 10 21 13 5 3 9 11 26 7 3 55 0 6 21 7 3 6 8 0 15 5 7 11 18 10 20 10 4 5 4 18 9	0 8 0 0 8 0 0 8 4 0 9 6 0 9 9 0 9 9 0 8 0 0 10 1 0 10 7 0 11 10 0 3 7 0 6 10 0 9 6 0 10 11 0 8 0 0 10 9 7 0 11 2 1 3 3 1 1 2 0 0 0

## PARISH OF LIVERPOOL, 1858.

No. 1 SEWER.

No. 1 SEWE	R.		
NAMES OF STREETS.	LENGTH IN YARDS.	COST.	AVERAGE COS PER LINEAL YARD
Argyle-street Basnett-street Church-alley Church-street Chorley-street Chisenhale street Cleveland Buildings Cleveland-square Duke-street lane Frederick-street Hanover-street Murray-street Peter's-lane Roe-street. School-lane Seddon-street St. John's-lane Williamson-square	41 ± 137 ½ 137 ½ 10 ± 10 ± 10 ± 10 ± 10 ± 10 ± 10 ± 10	£ s. d. 168 11 8 357 9 10 184 16 9 21 6 0 79 9 10 192 19 4 172 4 11 88 6 1 174 3 1 20 15 9 152 14 0 119 1 1 502 7 2 407 18 10 151 2 2 152 18 3 25 7 5 120 2 11	£ s. d. 4 1 7 2 12 0 2 5 4 2 0 7 1 1 2 1 5 2 4 19 10 2 10 6 3 7 10 0 16 5 2 3 8 1 17 2 2 13 11 2 13 2 2 16 0 3 10 7 1 2 5 2 6 10
	12903	3091 15 1	
No. 2 Sewer			
Duke-street	9	32 1 4	3 11 3
No. 3. Sewe	R.		
Manesty-lane Park-lane Upper Dawson-street.	$ \begin{array}{c c}     7 \\     27 \frac{1}{3} \\     7 \\ \hline     41 \frac{1}{3} \end{array} $	10 2 11 37 6 2 13 12 7	1 9 0 1 7 4 1 19 0
No. 4 Sewer		,,	
Amber-street Back Almond-street , Eldon-place , Gomer-street , Hood-street , Peach-street Barton-street Bennett-street Burlington-street Camden-street Catherine-street Claveland-square, N.S. Branches College-lane Copperas-hill Critchley-court Cross-street, W.S., Gill-street , , , S.S., Athol-street Dalrymple-street	12 60 247 61 13 24 59 11 13 30 30 134 14 10 32 7 31 41½ 54 54	8 0 0 0   53 1 0   261 19 5   28 19 6   13 5 5 21 10 9   79 9 2   10 4 4   15 1 1   41 5 6   29 3 8   106 6 8   18 14 0   14 19 8   32 14 10   10 12 11   22 8 11   32 17 7   55 12 9   97 17 1	0 13 4 0 17 8 1 1 3 0 9 6 1 0 5 0 17 11 1 6 11 0 18 7 1 3 2 1 7 6 0 19 5 0 15 10 1 6 9 1 10 0 1 10 5 0 14 6 0 15 10 1 0 5 1 10 5 1 10 5
Carried forward	938	954 4 3	
Culticu IOI walu (T	000	30± ± 0	

NAMES OF STREETS.	LENGTH IN YARDS.	COST	AVERAGE COST PER LINEAL YARD
Brought forward Dickinson-street Exchange-street East Gerard-street Gilbert-street Gomer-street Gregory-street Green-street Gt. Charlotte-street Harker-street Hare-place Hedley-street Hewitt's-place Houghton-street Hunter-street Leigh-place Leigh-street Louis-street Louis-street Louis-street Marshall-place Mill-lane Prices-street, Soho "" Rose-street Sand-street Scarlett-street Surrey-street Taliesin-street Walnut-place Walnut-street Washington-street Washington-street Washington-street Washington-street Washington-street Washington-street Washington-street Washington-street Weale-street	938 36 4 115 4 42 30 35 15 100 65 35 100 29 7 263 29 75 15 7 221 32 22 5 27 12 15 79 2 15 79 2 15 79 2 15 79 2 15 79 2 15 79 2 15 79 2 15 79 2 15 10 11 13 30 14 15 72 8 161 30 4	£ s. d.  954 4 3 30 1 6 182 0 4 38 8 8 43 7 0 33 2 7 14 7 7 143 7 10 10 9 4 54 15 7 33 8 10 90 15 8 34 6 1 13 15 7 233 3 0 41 15 0 118 14 6 8 2 9 5 2 11 153 8 2 57 7 1 17 18 10 2 17 1 38 7 8 13 9 2 99 16 0 6 10 8 13 10 0 98 14 1 20 17 4 6 16 10 37 2 6 12 4 0 12 7 3 14 17 4 30 5 11 66 6 7 197 7 4 22 3 8	£ s. d.  0 16 6 1 11 6 0 18 4 1 8 11 0 18 9 0 12 6 1 0 2 1 0 11 0 16 10 0 19 1 0 18 2 1 3 8 1 19 4 0 17 9 1 11 6 1 3 3 0 14 8 0 13 10 1 15 10 0 16 4 0 11 5 1 7 11 0 17 11 1 5 1 0 17 11 1 5 1 0 17 11 1 5 1 0 17 11 1 5 1 0 17 11 0 17 11 1 5 1 0 16 6 1 18 9 0 17 5 0 16 6 1 18 9 0 17 5 0 16 6 1 18 9 0 17 5 0 16 6 1 18 9 0 17 5 0 16 6 1 18 9 0 17 5 0 16 6 1 18 9 0 17 5 0 16 6 1 18 9 0 17 5 0 16 6 1 18 9 0 17 5 0 16 6 1 18 9 0 17 5 0 16 6 1 18 9 0 17 5 0 16 6 1 18 9 0 17 5 0 16 6 1 18 9 0 17 5 0 16 6 1 18 9
No. 5 Sewer	28483	3005 16 6	
Benns Gardens	68 1	61 19 9	0 18 3
No. 7 Sewer		01 10 0	
Citron-street	312	18 13 2	0 11 9
No. 9 Sewei	R.		
Green-street	40 25	16 0 0 10 0 0	0 8 0 0 8 0
	65	26 0 0	
TOWNSHIP OF KIRKI	OALE, 18	358.	
No. 3 Sewer.			
Victoria-road	117	266 6 7	2 5 6

No. 4 Sewi	ER.		
NAMES OF STREETS.	LENGTH IN YARDS.	COST.	AVERAGE COS PER LINEAL YARD
Grundy-street Thomaston-street, Passage S.  " " N. Walton-street Johnson-street Passage	245 88 88 60 51	£ s. d. 299 12 10 58 13 8 58 13 8 48 10 2 50 6 6	£ s. d. 1 6 4 0 13 4 0 13 4 0 16 2 0 19 9
No. 8 Sewe	R.		1
Thomaston-street, Passage N	761	25 3 1	0 6 7
No. 9 Sewer			1 0 0 1
Thomaston-street, Passage N	74	16 16 0	0 4 6
TOWNSHIP OF EVE	RTON 1	858	
No. 3 Sewer	•		
Beacon-lane. Breckfield-road, N. ,,,, N. Netherfield-road, N. Sleeper's-hill York-terrace.	$ \begin{array}{r} 343 \\ 334 \\ 230 \\ 1014 \\ 253 \\ 10\frac{1}{2} \end{array} $	521 2 11 398 16 9 217 9 7 1416 17 6 274 5 5 21 9 6 2850 1 8	1 10 5 1 3 11 0 18 11 1 7 11 1 1 8 2 0 11
No. 4 Sewer		2890 1 8	J
Adelaide-street  ", ", Passage Anthony-street Atherton-street Back Belgrave-terrace ", Canning-street Beacon-lane Breck-road Brook-square Brunel-street Cambridge-terrace Canning-street Canton-street Castle-street Clegg-street Devonshire-place Earl-street Edward-street Edward-street Bioucester-place High-street Hughes-street Clinds-street	10½ 79 18⅓ 107 212 10½ 34½ 4½ 306 133⅓ 306 136 136 136 136 136 136 136 136	14 19 5 84 5 6 14 13 7 77 0 5 259 19 6 14 2 7 30 9 7 50 14 9 377 16 1 91 2 4 14 0 1 29 1 11 30 4 10 61 6 7 36 13 10 13 17 5 114 18 7 17 6 1 222 4 3 91 16 6 50 17 8 13 19 5 12 14 5 34 9 11 79 10 6 54 13 2	1 8 6 1 1 4 0 16 0 0 14 5 1 4 6 1 6 11 0 17 8 1 3 5 1 4 8 0 7 9 0 11 1 1 5 11 1 9 11 0 13 0 1 6 5 1 0 0 1 13 0 1 1 3 5 1 4 8 0 7 9 1 1 5 11 1 9 11 0 13 0 1 1 6 5 1 0 0 1 1 3 0 1 1 3 5 1 4 8 0 7 9 0 11 1 1 5 11 0 17 6 1 3 8 1 6 5 1 0 0 1 1 3 0 1 1 3 0 1 1 4 8 0 1 1 8 0 1 1 9 1 1 0 1 1 0 1 0 1 1 1 0 1 0 1 1 1 0 1 0 1 1 1 0 0 1 1 3 0 0 1 4 7 0 1 7 6 1 3 8 1 6 7 1 4 8 1 6 7 1 4 8 1 6 7 1 1 4 2 1 1 6 7 0 14 11

NAMES OF STREETS.	LENGTH IN YARDS.	COST.	AVERAGE CO PER LINEAL YAS
Brought forward  Iliad-street Jersey-street Johnson-street Johnstreet Mc Gregor-street Mary Anne-street Melbourne-street Moss-street Mere-lane Netherfield-road North Napier-street Queen's-road Reservoir-street Rupert-street Rupert-street St. George's-hill  "Tarlton-street ", passage Walton Breck-road	1917 69 18 19 17 69 20 29 112 42 12 20 24 48 16 12 240 52 12 71 140 14 68 383 20 7	£ s. d.  1892 18 11  16 9 6  15 0 6  57 14 4  21 13 8  24 3 4  99 9 2  69 1 6  30 19 4  44 9 2  65 16 0  19 16 6  200 19 3  34 10 10  8 3 2  119 9 2  127 15 0  78 15 4  372 18 1  20 5 8  16 9 7	£ s. d  0 18 0 0 17 8 0 16 9 1 1 0 0 16 8 0 17 9 1 12 6 1 11 0 1 17 1 1 1 5 1 4 0 0 16 9 0 13 2 1 1 9 0 17 0 1 10 5 1 3 2 0 19 6 1 0 3 2 7 1
Walton Dieck-load	33371	3337 0 2	~ 1 1
No. 8 Se	WER.		
Adelaide-street passage Back Belgrave-terrace Britannia-square Edward-street Tarlton-street passage.	80 22 3 123 100	$\begin{array}{cccccccccccccccccccccccccccccccccccc$	0 13 0 0 10 0 0 10 5 0 10 7 0 13 0
	328	194 13 4	
No. 9 Sewei	R.		
Adelaide-street passage Back Belgrave-terrace Brook-square Cambridge-terrace Cyrus-place Edward-street Jersey-street Jones-terrace Menai-terrace Tarlton-street passage Tarlton-terrace Tarlton-view Victoria-street passage, N.S.	16½ 14 113 63 28 50 22 29 42 40 29 27½ 51 525	8 5 0 5 12 0 19 15 6 37 16 0 15 17 8 20 0 0 11 0 0 17 13 5 25 10 0 20 0 0 14 9 10 20 13 11 27 2 1	0 10 0 0 8 0 0 3 0 0 12 0 0 11 4 0 8 0 0 10 0 0 12 2 0 12 2 0 10 0 0 15 0 0 15 1
TOWNSHIP OF WEST	DERBY,	1858.	
No. 1 Sewer	<b>2.</b>		
Street East-side of Botanic Gardens	671 -	1830 2 2	2 14 7
No. 2 Sewer			
Beech-street	$\begin{array}{c c} 591\frac{1}{2} \\ 131\frac{1}{2} \end{array}$	1324 10 9 396 1 2	2 4 9 3 3 0
·	723	1720 11 11	

No. 3 Sewer	R.		
NAMES OF STREETS.	LENGTH IN YARDS.	COST.	AVERAGE COST
Crown-street, S. end	61 135	£ s. d. 53 7 11 216 19 9	£ s. d. 0 17 6 1 12 2
	196	270 7 8	1
No. 4 Sewe	R.		
Albert-street Alice-street Duckworth-street	$\begin{bmatrix} 1 \\ 22\frac{1}{4} \\ 34 \\ 710 \end{bmatrix}$	$\begin{array}{cccccccccccccccccccccccccccccccccccc$	$\begin{array}{c cccc} 0 & 17 & 0 \\ 0 & 18 & 0 \\ 0 & 16 & 5 \\ 1 & 1 & 0 \end{array}$
Edge-lane, N.S	35 20 50 <del>1</del>	$\begin{array}{cccccccccccccccccccccccccccccccccccc$	1 5 0 1 1 2 1 1 1
Rake-lane Rogers-street West Derby-road	4161 29 521	367 0 11 36 3 0 30 3 10	0 17 8 1 4 11 0 11 6
	13703	1346 17 9	
No. 8 Sewe			1,
Albert-street. Edge-mount. Edge-lane, N. S. Elm-grove	17 51 2061 8	10 4 0 3 0 5 196 13 10 8 8 0	0 12 0 0 11 4 0 19 1 1 1 0
	2363	218 6 3	
No. 9 Sewe	R.		
Albert-street	9 10 8 	4 10 3 4 10 0 7 11 8	0 10 0 0 9 0 0 18 11
TOWNSHIP OF TOXTE			1
No. 3 Sewe		x, 1000.	
Mill-street	443	491 11 0	1 2 2
No. 4 Sewe	R.		
Aberdeen-street Brenton-street. Brighton-street Caple-street Clevedon-street Collins-street Combermere-street Cordon-street Cortchley's-court Cummings-street Digby-street. "" Edward-street	7 1 7 1 90 24 19 1 180 24 7 7 1 12 1 196 1 27 1 1	12 3 1 12 3 1 103 0 0 29 10 0 12 19 5 12 3 1 158 4 6 31 0 0 10 12 11 12 3 1 13 2 9 136 15 4 39 19 11	1 13 2 1 13 2 1 2 11 1 4 7 0 13 5 1 13 2 0 17 7 1 5 10 1 10 5 1 13 2 1 1 0 0 13 11 1 9 3
		583 17 2	

NAMES OF STREETS.	LENGTH IN YARDS.	COST.	AVERAGE COS PER LINEAL YARI
Brought forward Essex-street Fletcher-street Fylde-street Haliburton-street Harper-street High Park-street Hughes-street John-street John-street Margaret-street Margaret-street Margaret-street Mill-street Newton-street Prophet-street Russel-street Russel-street Russel-street Sefton-square South-street Upper Harper-street	610 161 101 36 71 933 107 188 201 80 32 201 64 5 15 175 1 80 96 13 77 1 80	# s. d. 583 17 2 163 2 9 127 8 7 29 8 0 12 3 1 99 4 1 102 1 3 195 5 11 21 13 8 196 3 11 110 13 9 77 4 9 30 15 8 27 0 4 189 2 2 70 12 11 21 6 3 149 16 5 93 0 4 88 8 0 13 5 5 46 13 3 52 13 10	£ s. d.  1 0 3 1 5 3 0 16 4 1 13 2 1 1 2 0 19 1 1 0 0 12 4 1 0 4 0 16 11 0 18 10 1 2 1 1 8 5 0 17 1 1 3 3 0 18 5 1 0 5 0 12 1 1 0 2
Victoria-street Wesley-street Wellington-road Windsor-view Woolfe-street Windsor-view, N. S.	$ \begin{array}{c} 25 \\ 139 \\ 11 \\ 31 \\ 197 \\ 95 \\ \hline 3065\frac{1}{3} \end{array} $	12 17 3 148 14 0 16 10 7 27 19 9 174 16 7 65 5 10	0 10 3 1 1 5 1 10 1 0 18 1 0 17 9 0 13 9
No. 8 Sewer			<u> </u>
Brighton-street Fletcher-street Harper-street John-street King-street Margaret-street Prince William-street. Wesley-place.	20 46 25 14 17 12 8 42½ 184½	11 0 0 25 6 0 12 10 0 7 0 0 8 10 0 6 0 0 4 0 0 22 4 9	0 11 0 0 11 0 0 10 0 0 10 0 0 10 0 0 10 0 0 10 0 0 10 6
No. 9 Sewer	t.		
Brighton-street Fletcher-street. Prince William-street.	26 55 75	11 14 0 24 15 0 30 0 0	C 9 0 0 9 0 0 8 0
	156	66 9 0	
PARISH OF LIVERPO No. 4 Sewer		9 <b>.</b>	
Back Clare-street	$\begin{bmatrix} 54 \\ 58\frac{2}{3} \end{bmatrix}$	64 0 0 56 16 3	$\begin{array}{cccccccccccccccccccccccccccccccccccc$
Carried forward	1122	120 16 3	

names of streets.	LENGTH IN YARDS.	COST.	AVERAGE COST PER LINEAL YARD.
Brought forward Back Mansfield-street , Mount-street , Vine-street Caradoc-street Chaucer-street Christian-street Clayton-street Clayton-street Cow-lane Crompton-street Davies-street Downe-street Great Richmond-street Hankin-street Hankin-street Handy-street Holly-street Houghton-street Hutton-street Hutton-street Lithotimer-street Mansfield-street Meadow-street Newsham-street Plumbe-street Plumbe-street Primrose Hill Redmond-place Rose Hill Springfield-street Taylor-street Tomkinson-place Torbock-street Tyrer-street Wakefield-street Wakefield-street Tyrer-street Tyrer-street Wakefield-street Tyrer-street Wakefield-street Walliam Moult-street	1128 79 116 125 79 116 125 21 71 548 132 59 2061 41 10 52 23 628 165 47 2261 101 47 1251 43 73 19 4 71 46 114 8 174 591 242 79 6821 1168 111 60 23 123 25 112 58 611 11 60 23 123 25 112 58	# s. d. 120 16 3 58 7 2 86 14 1 131 19 6 16 17 8 55 16 6 106 10 4 82 7 5 50 1 4 147 15 1 57 14 0 12 13 5 35 12 6 41 6 7 58 14 6 8 19 8 8 35 13 1 166 13 3 95 12 7 21 4 1 128 17 1 72 10 1 12 13 5 40 10 1 39 16 2 79 19 0 3 12 4 147 10 5 40 17 3 281 4 4 17 10 5 40 17 3 281 4 6 13 1 6 149 8 1 90 16 6 87 5 3 16 5 2 83 19 4 17 5 1 10 7 3 49 3 4 27 5 1 68 9 1 10 7 3 49 3 4 27 5 1 68 9 1 26 10 5 88 15 3 57 9 0 20 0 0 23 4 1 19 4 5	£ s. d.  0 14 9 0 14 11 1 1 1 0 16 1 0 15 9 1 19 0 0 12 6 0 17 0 0 14 4 1 8 2 0 13 8 1 15 11 0 18 9 0 14 6 0 15 2 0 14 9 0 18 11 0 10 6 1 13 8 0 10 10 0 13 4 1 4 11 0 11 5 0 17 4 0 14 6 0 15 2 0 14 9 1 13 8 0 10 10 0 13 4 1 1 1 1 0 11 5 0 17 4 0 14 6 0 15 0 0 16 11 0 13 9 1 3 3 0 14 6 1 13 7 1 16 4 1 18 8 0 15 0 0 19 6 0 16 2 0 11 4 0 18 10 0 16 5 1 3 8 0 11 2 1 1 3 0 14 0 1 10 7 0 18 10 0 16 3 0 11 4 0 18 10 0 16 5 1 3 8 1 2 10 1 3 2 1 6 3
	38183	3500 1 6	<u> </u>
No. 8 Sewe	R.		
Back Clare-street	47 18	33 17 7 8 2 0	0 14 5 0 9 0
Carried forward	65	41 19 7	1

NAMES OF STREETS.	LENGTH IN YARDS.	COST.	AVERAGE COST PER LINEAL YARD.
Brought forward	65 12 37 5 6	£ s. d. 41 19 7 6 0 0 22 16 11 3 0 0 3 0 0	£ s. d.  0 10 0 0 12 4 0 12 0 0 10 0
No. 9 Sewe	125   R.	76 16 6	
Clayton-street Lawson-street Mansfield-street Redmond-place Torbock street Wakefield-street	27 16 12 81 20 6	9 9 0 6 8 0 4 16 0 4 3 4 8 0 0 2 8 0	0 7 0 0 8 0 0 8 0 0 10 0 0 8 0 0 8 0
MOMNIGHTD ON KIDKI			
TOWNSHIP OF KIRKI No. 2 Sewe	•	59 <b>5.</b>	
Bank Hall Outlet	567	1622 2 9	2 17 3
No. 3 Sewe			
Walton-lane	211	63 2 8	2 11 11
No. 4 Sewe	R.		
Church-terrace	$ \begin{array}{c c} 82 \\ 118 \\ 37\frac{1}{2} \\ 30 \\ 34 \\ 93\frac{1}{3} \end{array} $	79 14 2 115 7 6 42 1 1 53 4 3 32 15 6 94 6 9	0 19 5 0 19 7 1 2 5 1 15 6 0 19 3 1 0 3
	3945	417 9 3	-
TOWNSHIP OF EVE	RTON 18	159	
No. 2 Sewe	•		
Bank Hall Outlet Boundary-lane	2357 <del>1</del> 63	5772 11 11 19 10 11	2 9 0 2 18 8
	2364	5792 2 10	
No. 3 Sewe	R.		
Anfield-lane Breck-road Gregson-street Sleeper's-hill St. Domingo-grove Walton Breck-road	$ \begin{array}{c c} 15 \\ 13\frac{1}{8} \\ 192 \\ 13\frac{3}{8} \\ 14\frac{3}{8} \\ 10 \\ 46 \end{array} $	40 19 7 35 15 9 227 0 10 24 4 0 25 6 8 32 17 8 54 12 6	2 14 8 2 13 8 1 3 8 1 15 5 1 14 6 3 5 9 1 3 9
Willmott-street		1	1

No. 4 Sewer	₹.		
NAMES OF STREETS.	LENGTH IN YARDS.	COST.	AVERAGE COST PER LINEAL YARD.
		£ s. d.	£ s. d.
Albion-street	$\begin{bmatrix} 12 \\ 22 \end{bmatrix}$	$\begin{array}{cccccccccccccccccccccccccccccccccccc$	1 8 5 1 5 5
Back Guilford-street	170	$\begin{array}{cccccccccccccccccccccccccccccccccccc$	0 9 0
, St. George's-road	116	4 11 3	0 15 2
, street from St. Domingo-rd. to Albion-st.	311	53 5 5	1 14 0
Beresford-street	47	45 15 8	0 19 6
Breck-road	7	6 2 11	0 17 7 1 4 5
	$\begin{array}{c c} 1301 \\ 13 \end{array}$	$\begin{array}{cccccccccccccccccccccccccccccccccccc$	1 13 1
Bright-street	8	15 18 4	1 19 9
); ;;	80	75 9 8	0 18 10
Barrow-street	54	8 7 10	1 11 6
Castle-street	165	177 1 7	1 1 6
Church place	254	$ \begin{array}{cccccccccccccccccccccccccccccccccccc$	$\begin{bmatrix} 0 & 16 & 3 \\ 1 & 5 & 11 \end{bmatrix}$
Church-place	8 155	$\begin{array}{cccc} 10 & 7 & 4 \\ 159 & 6 & 11 \end{array}$	$\begin{array}{ c c c c c c c c c c c c c c c c c c c$
,, street	8	10 17 4	1 7 2
Clifton-street	22	23 18 8	1 1 9
Cobden-street	136	143 4 4	1 1 0
Cornwall-street	129	116 11 1	0 18 1
Deacon-street	52	$\begin{array}{cccc} 48 & 1 & 8 \\ 6 & 2 & 11 \end{array}$	0 18 6
East View	7 24	$\begin{smallmatrix}6&2&11\\25&6&6\end{smallmatrix}$	1 1 1
Everton-road	120	89 17 0	0 15 0
Franklin-place	77	76 6 1	0 19 10
,, ,,	10	18 3 1	1 16 4
Gadsby-street	141	13 4 0	0 18 3
Gregson-street	269	191 9 9	0 14 3
Grecian terrace	$\begin{array}{c} 11 \\ 13 \end{array}$	$\begin{array}{cccc} 12 & 14 & 7 \\ 19 & 8 & 5 \end{array}$	1 3 2 10
Henry-terrace	71	$\begin{smallmatrix} 13 & 3 & 3 \\ 6 & 3 & 2 \end{smallmatrix}$	0 16 5
High-street	372	46 11 11	1 5 2
Hill-street	88	72 13 4	0 16 6
James-street	22	37 19 2	1 14 6
John-street	24	24 19 6	1 0 10
Kermode-street	$\frac{8}{32}$	$\begin{array}{cccc} 6 & 3 & 4 \\ 26 & 15 & 1 \end{array}$	0 15 5 0 16 9
Margaret-street	51	72 11 10	1 6 11
Napier-street	424	56 15 9	1 6 9
"	421	38 11 9	0 18 2
Newlands-street	29	23 17 1	0 16 5
Northumberland-terrace	12	20 5 8	1 13 10
,, ,,	38	53 14 10 470 17 1	1 8 3
Orient-street,	4391 81	$\begin{array}{c ccccccccccccccccccccccccccccccccccc$	1 8 8
Prince Edwin-street	3121	210 12 6	0 13 6
Priory-grove	30	33 3 10	1 2 1
" mount	104	110 1 7	1 1 2
,, road	1113	154 6 1	1 7 9
" street	80	81 10 2	$\begin{array}{c ccccccccccccccccccccccccccccccccccc$
Private-road	30	$\begin{bmatrix} & 3 & 16 & 10 \\ & 21 & 0 & 0 \end{bmatrix}$	0 12 10 0 14 0
Queen's-road, Passage E.S.  Radcliffe-street	3111	309 1 8	0 19 10
Richmond-grove	29	18 6 9	0 12 8
" terrace	352	356 14 7	1 0 3
			-
Carried forward	42571	4128 18 11	

NAMES OF STREETS.	LENGTH IN YARDS.	COST.	AVERAGE COST PER LINEAL YARD.
Brought forward. Richmond-terrace Richard-street Ruth-street Snowdon-terrace Springfield St. George's-road Tegid-street The Willows West View-terrace Whiteford-street. Willmott-street Woodville-terrace "," Passage E. of York-street ,, terrace.	4257\frac{1}{3} 24 52 34 43 191 6 179 31 7 6 35\frac{1}{2} 10 341 35 20 7\frac{1}{2} 237\frac{1}{3} 5516\frac{2}{3}	£ s. d. 4128 18 11 35 0 0 89 14 9 30 10 8 47 9 1 200 5 5 4 11 3 128 15 6 2 11 6 2 11 5 11 2 33 11 0 16 3 2 293 7 1 27 11 4 16 8 4 274 12 9	£ s. d.  1 9 2 1 14 6 0 18 0 1 2 1 1 1 1 0 0 15 2 0 14 5 0 16 3 0 17 6 0 18 6 0 18 11 1 12 4 0 17 3 0 15 9 0 16 5 0 16 5 1 3 2
No. 9 Sewe	R.		
Woodville-terrace	263	10 13 4	0 8 0
TOWNSHIP OF WEST I	•	1859.	
Angela-street Deane-street Dinorbin-street Erskine-street Holden-street Kensington-road Linden-street Lovat-street Oliver-street Pine-grove Troughton-street	59 72\frac{1}{2} 114\frac{1}{2} 53\frac{1}{2} 172 14\frac{1}{2} 23\frac{1}{2} 108 139\frac{1}{2} 23\frac{1}{2}	75 2 1 78 2 11 118 5 11 41 17 8 222 4 0 209 2 10 9 12 7 27 9 1 219 0 6 210 19 7 27 2 1	1 5 5 1 1 7 1 0 8 0 15 8 1 3 2 1 4 4 0 13 4 1 3 4 2 0 7 1 10 3 1 3 1
N- 0 Cover	9713	1238 19 3	
Oliver-street	R. 6	3 6 0	0 11 0
No. 9 Sewe		1 0 0 0	1 0 11 0
Dinorbin-street Oliver-street Pine-grove	18\frac{1}{3} 16\frac{2}{3} 9\frac{2}{3} 44\frac{2}{3}	$ \begin{array}{c ccccccccccccccccccccccccccccccccccc$	0 7 0 0 7 6 0 8 0
TOWNSHIP OF TOXTE	TH PAR	K. 1859.	
No. 3 Sewi			
Grafton-street		364 11 9 141 2 9	0 19 9 0 17 10
	5271	505 14 6	

	•		
NAMES OF STREETS.	LENGTH IN YARDS.	COST.	AVERAGE COST PER LINEAL YARD
		£ s. d.	£ s. d.
Back Chester-street	154	152 1 10	0 19 9
Beresford-road	2423	249 1 2	1 0 7
Calvin-street	$97\frac{1}{3}$	80 12 1	0 16 7
Carter-street	134	113 13 4	0 17 0
Cordon-street	56	47 18 8	0 17 1
Denton-street	71	8 8 2	1 2 5
Egerton-street	981	$96 12 \tilde{7}$	0 19 7
	147	114 3 3	0 15 6
Francis-street	126	144 16 2	1 3 0
	481		0 15 6
Gibson-street			
Greaves-street	73	61 10 5	0 16 10
Holland-place	7	8 2 11	1 3 3
,, street	1081	99 16 0	0 18 5
Malta-street	67	74 11 9	1 2 3
Morton-street	$17\frac{1}{2}$	16 4 8	0 18 7
Thornton-place	$137\frac{1}{2}$	125 14 4	0 18 4
Townsend-street	122	103 16 2	0 17 0
Upper Park-street	1051	83 10 6	0 15 10
Wellington-road	186	188 3 8	1 0 3
William-street	323	39 11 3	1 4 3
Windsor-street	1631	154 19 4	0 19 0
	183	10 13 1	0 11 5
,, view	103	10 10 1	0 11 3
	21498	2011 14 0	
No. 8 Sewer	<b>.</b>		
Holland-street	15	7 10 0	0 10 0
No. 9 Sewer	ł.		
Beresford-road	6	2 8 0	0 8 0
	12		
Francis-street		4 16 0	
Holland-street	3	1 4 0	0 8 0
Townsend-street	8	3 4 0	0 8 0
	29	11 12 0	
PARISH OF LIVERP			
No. 2 Sewel	,	···	
#T II	010	1010 10 0	1
*Lancelots Hey	240	1310 19 8	5 9 3
*^			4 13 10
	21	98 11 4	
	276	858 5 2	3 2 2
*Queen-street *Strand-street	276	858 5 2	
*Strand-street	276 537		
	276 537	858 5 2	
*Strand-street	276 537	858 5 2	3 2 2
*Strand-street	276 537 R. 2363	858 5 2 2267 16 2 770 15 7	3 2 2
*Strand-street	$ \begin{array}{c c} 276 \\ \hline 537 \\ \text{R.} \\ 236\frac{1}{3} \\ 236\frac{1}{3} \end{array} $	858 5 2 2267 16 2 770 15 7 674 3 10	3 2 2
*Strand-street	276 537 R.  236	858 5 2 2267 16 2 770 15 7 674 3 10 118 19 0	3 2 2 3 5 3 2 17 1 3 6 1
*Strand-street  No. 3 Sewel  *Back Goree.  Beacon-street  Blackstone-street  *Canning-place West	276  537  R.  236	858 5 2 2267 16 2 770 15 7 674 2 10 118 19 0 386 18 3	3 2 2 3 5 3 2 17 1 3 6 1 3 1 5
*Strand-street	276 537 R. 236 3 236 3 236 3 126 4 3	858 5 2 2267 16 2 770 15 7 674 2 10 118 19 0 386 18 3 14 17 11	3 2 2 3 5 3 2 17 1 3 6 1 3 1 5 3 3 10
*Strand-street  No. 3 Sewel  *Back Goree.  Beacon-street Blackstone-street  *Canning-place West  *, North James-street	276 537 R.  236 3 236 3 36 126 43 11 5	858 5 2 2267 16 2 770 15 7 674 3 10 118 19 0 386 18 3 14 17 11 36 5 9	3 2 2 3 5 3 2 17 1 3 6 1 3 1 5 3 3 10 3 4 0
*Strand-street  No. 3 Sewel  *Back Goree.  Beacon-street  Blackstone-street  *Canning-place West  *, , , North  James-street  Milford-street	276 537 R.  236 \(\frac{1}{3}\) 236 \(\frac{1}{3}\) 36 126 4\(\frac{2}{3}\) 11\(\frac{1}{3}\) 54	858 5 2 2267 16 2 770 15 7 674 2 10 118 19 0 386 18 3 14 17 11 36 5 9 142 2 3	3 5 3 2 17 1 3 6 1 3 1 5 3 3 10 3 4 0 2 12 8
*Strand-street  No. 3 Sewel  *Back Goree.  Beacon-street  Blackstone-street  *Canning-place West  *, , North  James-street  Milford-street  Newport-street	276 537 R. 2363 36 126 43 113 54 60	858 5 2 2267 16 2 770 15 7 674 2 10 118 19 0 386 18 3 14 17 11 36 5 9 142 2 3 157 13 0	3 2 2 3 5 3 2 17 1 3 6 1 3 1 5 3 3 10 3 4 0 2 12 8 2 12 7
*Strand-street  No. 3 Sewel  *Back Goree.  Beacon-street  Blackstone-street  *Canning-place West  *, , , North  James-street  Milford-street	276 537 R.  236 \(\frac{1}{3}\) 236 \(\frac{1}{3}\) 36 126 4\(\frac{2}{3}\) 11\(\frac{1}{3}\) 54	858 5 2 2267 16 2 770 15 7 674 2 10 118 19 0 386 18 3 14 17 11 36 5 9 142 2 3	3 5 3 2 17 1 3 6 1 3 1 5 3 3 10 5 3 4 0 2 12 8

No. 4 Sewe	R.		
NAMES OF STREETS.	LENGTH IN YARDS:	COST.	AVERAGE COST PER LINEAL YARD
Back Wilbraham-street Benledi-street. Brick-street	68 141 172	£ s. d. 76 8 4 112 16 11 307 9 2	£ s. d, 1 2 6 0 16 0 1 15 9
Challinor-street Clevedon-square , N.E. side Comus-street	74 122 57 32	$\begin{array}{ccccc} 170 & 4 & 10 \\ 57 & 9 & 2 \\ 94 & 17 & 11 \\ 20 & 13 & 6 \end{array}$	$\begin{array}{c ccccccccccccccccccccccccccccccccccc$
Cranmer-street	243½ 7 8 30	304 11 8 12 16 3 14 17 8 36 18 6	$\begin{array}{c ccccccccccccccccccccccccccccccccccc$
Dickson-street Eldon-street Fazakerley-street	228 236 93 19	$\begin{array}{cccccccccccccccccccccccccccccccccccc$	$\begin{array}{ c c c c c c }\hline 2 & 6 & 7 \\ 1 & 15 & 7 \\ 2 & 6 & 5 \\ 1 & 8 & 6 \\ \hline \end{array}$
Forrest-street Gay-street Gerard-street	10 90 156	$\begin{array}{ccccc} 17 & 5 & 11 \\ 56 & 8 & 6 \\ 237 & 17 & 0 \end{array}$	1 14 7 0 12 6 1 10 6
Greetham-street	33 70 12 34	$\begin{array}{cccccccccccccccccccccccccccccccccccc$	$ \begin{array}{c cccc} 1 & 9 & 7 \\ 1 & 17 & 0 \\ 2 & 2 & 3 \\ 1 & 7 & 7 \end{array} $
,, square Lincoln-street Moore-street Myrtle-street, N.	$   \begin{array}{r}     54 \\     10 \\     8\frac{1}{3} \\     104\frac{1}{3}   \end{array} $	$egin{array}{cccccccccccccccccccccccccccccccccccc$	$\begin{array}{c ccccccccccccccccccccccccccccccccccc$
Nelson-street New Hall-street Norfolk-street Oswald-street	35 36 45 32	$\begin{array}{cccc} 54 & 14 & 3 \\ 72 & 6 & 4 \\ 113 & 9 & 0 \\ 48 & 18 & 1 \end{array}$	$\begin{array}{c ccccc} & 1 & 11 & 2 \\ 2 & 0 & 2 \\ & 2 & 10 & 5 \\ 1 & 10 & 7 \end{array}$
Pitt-street Queen-street Redcross-street Shadwell-street	$ \begin{array}{r} 296 \\ 5\frac{2}{3} \\ 10 \\ 17 \end{array} $	458 12 3 15 8 0 27 9 2 51 10 0	$\begin{array}{c ccccccccccccccccccccccccccccccccccc$
Silver-street Sycamore-street Surrey-street	114 59 21	$\begin{array}{cccccccccccccccccccccccccccccccccccc$	1 14 10 1 10 6 1 12 5
Thomas-buildings Union-street Upper Pitt-street ,, Surrey-street	43 143 88 22	$\begin{array}{cccccccccccccccccccccccccccccccccccc$	$\begin{array}{c cccc} 0 & 16 & 0 \\ 2 & 0 & 4 \\ 1 & 15 & 11 \\ 1 & 12 & 5 \end{array}$
Virgil-street	167 $21$	$\begin{array}{cccccccccccccccccccccccccccccccccccc$	$\begin{array}{ c c c c c }\hline 1 & 11 & 11 \\ 2 & 2 & 6 \\ 2 & 0 & 9 \\\hline \end{array}$
No. 5 Sewe	$\frac{3085\frac{1}{2}}{R}$	4881 2 4	-
Tindal-street	79	123 10 5	1 11 3
Back Goree	5	2 10 0	0 10 0
,, Wilbraham-street passage, N.S	221 423 423 713	$\begin{array}{cccccccccccccccccccccccccccccccccccc$	0 15 5 1 1 11 0 12 0 0 10 0
York-street	4 21 3	$\begin{array}{cccccccccccccccccccccccccccccccccccc$	0 10 0
	501	<b>34</b> 10 0	1

No. 9 Sewer	ł.		
NAMES OF STREETS.	LENGTH IN YARDS.	COST.	AVERAGE COST PER LINEAL YARD
Back Wilbraham-street passage, N.S. Back Goree Benledi-street Brick-street Canning-place, W. Clevedon-square, N.E. side. Crowus-street Crooked-lane Eldon-street Gay-street Greetham-street Myrtle-street, North Pitt-street Silver-street Strand-street Tindal-street Watkinson-street Work-street York-street	443 40 25 9 45 9 10 12 81 21 23 50 153 40 12 70 8	£ s. d. 28 18 2 16 0 0 10 0 0 3 12 0 18 0 0 3 12 0 4 0 0 4 16 0 5 4 2 7 6 8 7 7 0 1 6 8 20 0 0 6 2 8 16 0 0 4 16 0 28 0 0 3 4 0 7 10 0 2 10 8	£ s. d. 0 12 11 0 8 0 0 8 0 0 8 0 0 8 0 0 8 0 0 8 0 0 12 6 0 10 0 0 7 0 0 10 0 0 8 0 0 8 0 0 8 0 0 8 0 0 8 0 0 8 0 0 8 0 0 8 0 0 8 0 0 8 0 0 8 0 0 8 0 0 8 0 0 8 0 0 8 0 0 8 0
	458	198 6 0	1
TOWNSHIP OF KIRK No. 3 Sewer	,	860.	
	528 <del>1</del>	860. 628 13 <b>2</b>	1 3 10
No. 3 Sewer	528 <del>1</del>		1 3 10 1 7 4 2 3 0 0 18 9 1 7 6 1 7 10 1 11 7 1 10 4 1 8 11 1 6 1 1 10 8 1 8 9
No. 3 SEWEI  Vauxhall-road  No. 4 SEWEI  Aspinall-street Back Bootle-lane  "Christopher-street Eleanor-street Lancaster-street " " Passage Lodwick-street Mersey-street, North Rake-lane Rockingham-street Salop-street, Passage N.	38 100 135 44 6 57 115 35 106 151 403 321 263 750;	628 13 2 44 4 5 135 1 0 184 10 3 94 13 4 5 12 6 78 5 5 160 1 6 55 6 5 160 14 9 22 3 5 52 12 8 49 17 5 38 7 3	1 3 3 3 1 7 0 0 1 7 0 0 18 9 1 7 60 1 11 7 10 1 10 4 1 8 11 1 10 8
Vauxhall-road  No. 4 Sewer Aspinall-street Back Bootle-lane Christopher-street Eleanor-street Lancaster-street Mersey-street, North Rake-lane Rockingham-street Salop-street, Passage N " S	38 100 135 44 6 57 115 35 106 151 401 261 261 261	628 13 2 44 4 5 135 1 0 184 10 3 94 13 4 5 12 6 78 5 5 160 1 6 55 6 5 160 14 9 22 3 5 52 12 8 49 17 5 38 7 3	1 3 3 3 1 7 0 0 1 7 0 0 18 9 1 7 60 1 11 7 10 1 10 4 1 8 11 1 10 8
No. 3 Sewer  Vauxhall-road  No. 4 Sewer  Aspinall-street Back Bootle-lane Christopher-street Eleanor-street Lancaster-street Mersey-street, North Rake-lane Rockingham-street Salop-street, Passage N " S  No. 8 Sewer  Aspinall-street Rockingham-street	38 100 135 44 6 57 115 35 106 151 403 321 263 7502	628 13 2  44 4 5 135 1 0 184 10 3 94 13 4 5 12 6 78 5 5 160 1 6 55 6 5 160 14 9 22 3 5 52 12 8 49 17 5 38 7 3  1081 10 4	1 3 3 1 7 0 1 7 0 1 7 0 1 7 0 1 7 0 1 1 7 6 1 7 1 1 0 4 1 8 11 1 1 0 1 8 1 8 9
Vauxhall-road  No. 4 Sewer Aspinall-street Back Bootle-lane Christopher-street Eleanor-street Lancaster-street Mersey-street, North Rake-lane Mersey-street, North Rake-lane Rockingham-street Salop-street, Passage N , " S  No. 8 Sewer	38 100 135 44 6 57 115 35 106 151 401 321 261 7501	628 13 2  44 4 5 135 1 0 184 10 3 94 13 4 5 12 6 78 5 5 160 1 6 55 6 5 160 14 9 22 3 5 52 12 8 49 17 5 38 7 3  1081 10 4	1 3 3 1 7 0 1 7 0 1 7 0 1 7 0 1 7 0 1 1 7 0 1 1 1 7 0 1 1 1 1

No. 4 Sew	ER.		
NAMES OF STREETS.	LENGTH	COST.	AVERAGE COST
NAMES OF SILEEIS.	YARDS.	0081.	LINEAL YARD.
		£ s. d.	£ s. d.
Abram-street		19 14 3	1 3 8
lfred-street		17 3 5 60 5 10	1 6 5 2 6 5
therton-street		18 19 2	$\begin{array}{c ccccccccccccccccccccccccccccccccccc$
Avon-street		36 10 2	0 18 3
Back Queen's-road		4 18 9	1 12 11
Banies-place		116 17 10	1 9 3
,, ,, ,,,,,,,,,,,,,,,,,,,,,,,,,,,,,,,,,		18 13 4	2 6 8
Barnes-street	115	221 17 11	1 18 7
Beresford-street	7	26 2 11	3 14 8
Bethesda-street		12 17 9	1 8 7
Breck-road	218	364 18 9	1 13 6
Breckfield-road, South		38 7 11 263 7 10	2 0 5 0 16 6
Boundary-lane		480 12 1	$\begin{array}{c ccccccccccccccccccccccccccccccccccc$
Bute-street	551	75 12 7	1 7 3
Caird-street	30	56 16 10	1 17 11
29 29 ************************		15 4 2	1 10 5
Salmet-street	9	13 3 9	1 9 4
licero-terrace	115	118 2 11	1 0 7
Dawber-street	111	233 0 6	2 2 0
evonshire-place	224	223 11 4	0 19 11
uke's-road	55	55 14 5	1 0 3
unkeld-street		15 14 2	1 10 5
wbank-street	$\begin{vmatrix} 30 \\ 9 \end{vmatrix}$	52 14 6 13 14 2	1 15 2
'ield-street	253	13 14· 2 341 18 7	1 10 5
reenwood-street		311 0 3	1 16 7
Hapton-street		41 3 2	2 18 9
Havelock-street	101	116 15 3	1 3 1
,, ,, 2	63	71 9 8	1 2 8
Iaworth-street		67 15 0	2 6 9
Ieaton-place	11	16 8 7	1 10 9
Knowsley-street	80	171 11 9	2 2 11
ynedock-street	8	7 13 4	0 19 2
eil-streeticholson-street	9 27	$\begin{array}{cccccccccccccccccccccccccccccccccccc$	1 9 4 1 14 0
sborne-grove	35	25 19 3	0 14 10
atmos-street	20	23 13 10	1 3 8
erth-street	10	15 4 2	1 10 5
22 23 **************************	30	54 15 10	1 16 6
ickering-street	33	26 13 9	0 16 2
);	25	44 10 5	1 15 7
riory-terrace	27	55 13 11	2 1 3
yramid-street	9	13 2 10	1 9 2
Cose-vale	124	140 7 5	1 2 8
t. Albans	150 234	$282 \ 12 \ 6$ $193 \ 18 \ 10$	1 17 8 0 16 7

15

124

29

130

2891

6

48

39031

22 8

211 5

83 13

137 12

115 17

508

19 2

12

5766 14

0

4

7

2 7

5

6

Severn-street .....

Severs-street .....

Seville-street .....

St. Domingo-road .....

Strawberry-bank ....

Thompson-street
Tynemouth-street

Carried forward.....

1

1 9 11

1 10

 $\bar{\mathbf{3}}$ 

2 8 3

DS.	•	8 <b>T</b> .			PER	COST
031 87 34 33 41 84 39	£ 5766 398 139 202 70 73 49 28	16 0 7 2 2 12	d. 0 3 7 3 3 3 0	1 1 1 1 1	s. 7 0 10 14 2 5 12	d. 9 9 5 2 10 5 3
191	6728	13	8			
6 3 4 6	3 1 2 3	0 16 8 0	0 0 0 0	0	10 12 12 10	0 0 0
19	10	4	0			
4 12 4 9 20 3 4 9 1 3 6 4 4 3 9 8 8 8 3 1 13 1 13 1	4 1 3 8 1 1 4 1 2 2 1 1 4 3 3 3 1 1	10 10 4 4 10	0 0 0 0 0 0 0 0 0 0 0 0 0 0 0 0 0 0 0	0 0 0	8 8 8 8 8 10 8 10 10 8	0 0 0 0 0 0 0 0 0 0 0 0 0 0 0 0 0 0 0 0
25 10 13 74 52 26 29 19 29 19 30 10 26	127 83 23 422 52 22 159 18	19 14 8 6 14 16 14 8 4	7 4 11 4 8 6 9 7 8 2 8 6	1 0 1 1 1 1 1 1 1 1 1 1 1	17 18 16 3 4 16	3 11 6 1 11 8 5 11 6 6
	26 19 29 19 30	26 23 19 422 29 52 19 22 30 159 10 18 26 25	26 23 6 119 422 14 29 52 16 19 22 14 30 159 8 10 18 4 26 25 4	26 23 6 6 119 422 14 9 29 52 16 7 19 22 14 8 30 159 8 2 10 18 4 8 26 25 4 6	26	26

NAMES OF STREETS.	LENGTH IN YARDS.	COST.	AVERAGE COST PER LINEAL YARD.
Arrow-street Botanic-street Speke-street	6 6 6	£ s. d. 3 0 0 3 0 0 3 0 0	£ s. d. 0 10 0 0 10 0 0 10 0
No. 9 Sewer		0 0 0	
Holborn-street Kensington View	12 31	6 0 0 1 8 0	0 10 0 0 8 0
	151	7 8 0	
TOWNSHIP OF TOXTET No. 3 Sewer		, 1860.	
Croxteth-road	464 52 256	602 2 10 78 16 8 421 3 6	$\begin{array}{ c c c c c }\hline 1 & 5 & 11 \\ 1 & 10 & 4 \\ 1 & 12 & 11 \\ \hline \end{array}$
	772	1102 3 0	
No. 4 Sewer	t.		
Anglesea-street Belvidere-road. Calvin-street Caple-street Passage, N. S. Clevedon-street Devonshire-road. Embledon-street Green's Hey's-road Gregson-street Park-place. Lincoln-street Peel-street Tavistock-street Windsor-street. Wellington-road Woolfe-street  No. 5 Sewe	1	56 16 3 406 8 9 36 3 0 15 9 2 173 2 11 196 19 11 19 13 6 20 12 8 100 0 6 49 1 1 58 8 11 45 0 6 495 3 4 .14 9 10 174 4 4 117 2 1 309 11 7	0 14 2 1 6 5 1 5 10 1 2 1 1 8 5 1 4 0 1 1 10 1 1 10 0 14 3 0 19 3 0 14 5 1 12 2 1 0 7 1 0 8 1 19 2 0 13 3 1 9 9
Rodney-street	$ \begin{array}{c c} 82 \\ 18\frac{1}{3} \\ 65 \\ \hline 165\frac{1}{3} \end{array} $	85 17 0 15 8 11 59 10 8 160 16 7	0 17 5 0 18 4
No. 9 Sewe		1 200 20	
Belvidere-road Calvin-street Gregson-street Rodney-street Passage Windsor-street Woolfe-street Woolfe-street	$\begin{array}{c c}  & 4\frac{1}{3} \\  & 10 \\  & 8 \\  & 13 \\  & 5\frac{1}{2} \\  & 45 \end{array}$	1 19 0 4 10 0 3 4 0 5 17 0 2 15 0 20 5 0	0 9 0 0 9 0 0 8 0 9 0 0 10 0 0 9 0
	155	38 10 0	

## PARISH OF LIVERPOOL, 1861.

NAMES OF STREETS.	LENGTH IN YARDS.	COST.	AVERAGE COST PER LINEAL YARD
Elgin-street	65 22 43 <del>1</del>	£ s. d. 111 11 10 63 12 8 109 12 4	£ s. d. 1 14 4 2 17 10 2 10 7
	130 <del>1</del>	284 16 10	
No. 4 Sewer			
Back Bond-street  , St. Bride-street. , Vine-street, N. Bartlam-street Beau-lane Boardman-place Cases-street Clayton-lane Copperas hill Eccles-street Exchange-street West Fleet-street Fulford-street Heathfield-street Horatio-street Laimer street Little Saint Bride-street Llewellyn-street Market-street Market-street Market-street Market-street Market-street Simms street Upper Milk-street Upper Milk-street Westmoreland-place , passage William Henry-street Worfield-street.	163 83 93 181 203 86 181 203 86 111 49 21 23 424 29 32 24 27 23 131 66 27 52 88 48 48 48 48 48 48 48 48 48 48 48 48	168 10 3 52 4 7 67 13 8 19 11 1 174 10 8 183 18 7 132 0 11 60 17 9 179 9 3 58 14 0 37 10 8 19 8 1 149 19 10 712 16 7 20 2 2 45 13 4 52 11 9 40 14 5 14 9 9 156 19 8 60 15 11 19 6 9 66 1 10 72 18 10 72 18 10 73 16 1 29 18 9 72 15 0 47 14 5 231 13 11 234 1 2 96 6 8 148 15 9 30 9 1	1 0 8 0 12 7 0 14 6 0 13 6 0 19 3 0 18 1 1 10 7 1 9 11 1 12 3 1 3 9 1 15 2 0 16 10 1 8 6 1 13 8 0 13 10 1 9 10 1 9 10 0 12 5 1 4 1 5 3 1 3 11 0 16 9 4 8 7 1 15 6 1 10 1 1 10
	26242	3492 11 2	
No. 8 Sewe	R.		
Back Berry-streetLlewellyn-street	20 25½	9 0 0 12 1 0	0 9 0 0 9 5
<u>,                                      </u>	451	21 1 0,	
No. 9 Sewe	R.		
Back Berry-street ,, Bond-street ,, St. Bride-street	31 21	1 10 0 12 8 0 9 18 9	0 7 6 0 8 0 0 9 6
Carried forward	56	23 16 9	

Brought forward	artlam-street. ieau-lane oordman-place leet-street Ioratio-street awrence-street iill-lane athbone-street eacombe-lane Ipper Milk-street  TOWNSHIP OF KII
TOWNSHIP OF KIRKDALE, 1861.  No. 4 SEWER.    Alexander-street	
No. 4 Sewer.   Alexander-street	
Alexander-street	
Brunswick-street	No. 4 SEW
No. 8 Sewer.	ack Stanley-crescent runswick-street hristopher-street leather-street leather-street leather-street leather-street lajor-street leasant-street leasant-stree
Pleasant street   51   3 4 0   0 19	No. 8 Sev
Treasure Street	easant-street
No. 9 Sewer.	No. 9 Sew
Alexander-street       8       3 4 0 0 8 8         Back Stanley-crescent       4       2 8 0 0 12         Brunswick-street       4       2 4 0 0 11         Christopher-street       6       2 14 0 0 9         Pleasant-street       4       2 0 0 0 10         Rooney-street       3       1 10 0 0 10         Tetlow-street       4       1 16 8 0 9         Toronto-street       3       1 10 0 0 10	ack Stanley-crescent runswick-street nristopher-street leasant-street ooney-street etlow-street
36 17 6 8	
TOWNSHIP OF EVERTON, 1861.  No. 3 Sewer.	
Rokeby-street	

NAMES OF STREETS.	LENGTH IN YARDS.	COST.	AVERAGE COS PER LINEAL YAB
Aber-street Albion-street Back Brandon-street , Whitfield-street Compton-street Court S. S., Upper Beau.street Dover-street Elbow-street Garibaldi-street Garth-street Johnson-street Johnson-street Melbourne-street Melbourne-street Nottingham-street Ogwen-street Priory-hill Rothwell-street St. Domingo-grove St. Domingo-grove St. Domingo-vale Shakespeare-street Spencer-street Steers-street Upper Beau-street	35 35 601 187 35 50 14 6 106 923 25 14 121 337 413 52 16 129 24 328 506 339 8 5	£ s. d. 69 4 0 39 7 7 64 2 6 482 4 1 82 16 5 64 13 4 11 5 1 8 16 10 68 13 7 171 11 4 43 13 5 11 5 1 5 5 3 249 17 11 83 8 9 128 3 7 12 17 2 250 0 3 28 13 7 55 18 4 756 6 4 364 1 3 23 13 4 14 2 1 234 12 7 77 18 11	£ s. d. 1 19 7 1 2 6 1 1 3 2 11 7 2 7 7 1 5 10 0 16 1 1 9 6 0 13 0 1 17 0 1 11 11 0 16 1 0 18 0 1 18 9 1 3 11 1 14 3 1 9 11 1 1 6 2 19 2 2 16 5 1 2 2 1 4 4
Whitefield-lane Whitefield-terrace	211 8 2657#	$\begin{array}{cccccccccccccccccccccccccccccccccccc$	2 10 1 2 15 5
No. 8 Sewer			
Court S. S., Upper Beau-street	3 23 <del>1</del> 4 5	1 14 6 12 19 9 2 8 0 3 0 0	0 11 6 0 11 2 0 12 0 0 12 0
	351	20 2 3	
No. 9 Sewer.			
Albion-street Priory-hill Rokeby-street Steers-street	6 4 10 4	2 14 0 1 16 0 3 19 2 1 16 0	$\begin{array}{cccc} 0 & 9 & 0 \\ 0 & 9 & 0 \\ 0 & 7 & 11 \\ 0 & 9 & 0 \end{array}$
I .	24	10 5 2	
TOWNSHIP OF WEST I	•	1861.	
Kensington-road	218	517 3 9	2 7 5
No. 3 Sewer.			

No. 4 Sewe	R.		
NAMES OF STREETS.	LENGTH IN YARDS.	COST.	AVERAGE COST PER LINEAL YARD.
BackMyers-street Barlow-street Coltman-street Coleridge-street Cottenham-street Denman-street Edge-vale Gilead-street Kensington-road Love-lane Myers-street Patterson-street Penton-street Pollock-street Rolfe-street Smithdown-lane Upper Baker-street	84 30 22 217 156 96 74 65½ 183 107½ 112 *11½ 67 4 121 123	£ s. d.  177 3 9  71 14 4  14 19 3  198 9 8  259 3 3  263 9 3  144 9 9  124 18 11  288 15 3  98 5 11  200 16 8  26 13 11  28 10 7  71 9 4  8 19 1  204 2 9  234 14 5	£ s. d. 2 2 2 2 7 11 0 13 7 0 18 4 1 13 3 2 14 11 1 19 1 1 18 2 1 11 7 0 18 3 1 15 10 2 6 6 1 18 11 1 1 4 2 4 9 1 15 9 1 18 2
Wightman-street	127	180 4 8	1 8 5
No. 8 Sewer	1615	2597 0 9	]
Back Myers-street Barlow-street Kensington-street Penton-street	24 3 9 4	13 2 0 1 16 0 5 8 0 2 0 0	0 10 11 0 12 0 0 12 0 0 10 0
	40	22 6 0	
No. 9 Sewe	R.		
Back Myers-street Coltman-street Coleridge-street Cottenham-street Denman street Edge-vale Gilead-street Love-lane Pollock-street Wightman-street	27 4 11 16 6 3 8 9 3 3	17 9 1 1 12 0 6 14 7 8 11 8 2 16 6 1 10 0 4 0 0 3 12 0 1 4 0 1 4 0	0 12 11 0 8 0 0 12 3 0 10 9 0 9 5 0 10 0 0 10 0 0 8 0 0 8 0
TOWNSHIP OF TOXTET	H PARI	ζ, 1861.	
No. 4 Sewer		•	
Amity-street Carlton-hill Cordon-street Grafton-street Hodges-street Jevons-street Letitia-street North-street	24 29 48 182 31 9 31 168	28 12 9 22 16 1 33 4 6 139 4 8 23 14 0 9 16 0 25 8 0 119 12 8	1 3 10 0 15 9 0 13 10 0 15 4 0 15 3 1 1 9 0 16 5 0 14 3
ŀ	. 522	402 8 8	

No. 8 Sewer	₹.		
NAMES OF STREETS.	LENGTH IN YARDS.	COST.	AVERAGE COS PER LINEAL YARI
Carlton-hill	5 5 5 5	£ s. d. 2 10 0 2 12 3 2 10 0	£ s. d. 0 10 0 0 9 10 0 10 0
	151	7 12 3	
No. 9 Sewei	R.	•	
Amity-street	5 361 5	$\begin{array}{cccccccccccccccccccccccccccccccccccc$	0 8 0 0 7 10 0 8 0
<u>'</u>	461	18 5 2	
PARISH OF LIVERPO	OOL, 186	32.	
No. 2 Sewei	R.		
*Battery-lane *Neptune-street *Regent-road *Saltney-street *Waterloo-road	276 138 346 148 5721	2207 5 3 126 16 2 2198 18 4 170 8 11 3363 15 5	8 0 0 9 5 7 6 7 1 11 9 10 5 17 6
	12223	8067 4 1	
No. 3 Sewei	₹.		
*Carlton-street  *Dublin-street  *Oil-street  *Porter-street  *Regent-street  *Vundries-street  *Vulcan-street  *William-street	143 15 183 15 143 143 243 153	54 1 8 64 2 9 128 11 7 54 16 4 53 17 3 64 15 10 96 1 7 58 18 11	3 13 9 4 5 6 6 17 9 3 13 1 3 13 5 4 8 4 3 19 0 3 16 11
No. 4 Sewei	1321	575 5 11	l
Ashton-street Back Grove-street North , Hood-street , Peach-street , St. East of Lying-in Hospital , Vine-street *Barton-street Bidder-street Birchfield-street Canterbury-street Carver-street Church-street, Soho Dalrymple-street *Dickson-street *Dundee-street *Toundee-street *Formby-street	49 1 128 2 37 40 50 10 16 88 2 22 121 11 160. 28 3 3 11 5 2 3	34 0 7 140 11 9 31 14 11 44 16 9 35 8 10 20 8 1 5 0 4 14 11 11 66 5 9 22 3 6 89 10 8 11 3 7 119 7 9 25 4 2 10 11 4 53 1 4 20 14 7	0 13 10 1 1 11 0 17 2 1 2 5 0 14 2 2 0 10 2 14 9 1 9 2 0 15 0 1 0 2 0 14 10 1 0 4 0 14 11 0 17 7 3 10 5 4 16 6 3 13 2
-		744 15 10	

NAMES OF STREETS.	LENGTH IN YARDS.	COST.	AVERAGE COST PER LINEAL YARD.
Brought forward. Hornby-street James-street Myers-street Raffles-street Roderick-street *Sligo-street *Stewart-street Titchfield-street, South end ,,,,,,,,,,,,,,,,,,,,,,,,,,,,,,,,,,,,	7771 402 42 12 84 21 12 623 9 19 2 41	£ s. d, 744 15 10 676 15 11 93 18 8 2 5 10 89 10 6 28 8 8 33 14 11 22 18 4 27 4 6 26 9 0 63 8 4	£ s. d.  1 13 8 2 4 9 1 7 6 1 1 4 1 6 5 3 12 4 3 8 9 3 0 6 1 6 11 1 11 9
* These are all connected with the relieving cost, which is here stated per lineal yard calso the taking up the old sewers, making constreets abutting on the main line, connecting flows and gullies.	of the ma	for George's basi in line of sewer, and branches fo	includes
No. 7 Sewe	cr.		
Bidder-street James-street Regent-road. Waterloo-road	$ \begin{array}{r} 4\frac{2}{3} \\ 136 \\ 50\frac{1}{3} \\ 9\frac{2}{3} \end{array} $	2 10 8 57 4 8 40 1 2 4 11 0	0 10 10 0 8 5 0 15 11 0 9 5
	2003	104 7 6	
No. 8 Sewi	ER.		
Back Hood-street Birchfield-street Carlton-street Dublin-street Dundee-street Hornby-street	112 5 5 13 25 4 77 231 66 25 4 13 14 26 26 26 4 29 12	0 11 2 2 2 1 3 8 11 2 17 4 2 11 8 40 5 5 120 6 3 34 5 2 2 16 0 23 9 5	0 7 5 0 8 5 0 12 11 0 15 6 0 12 11 0 10 6 0 10 5 0 10 3 0 12 11 0 12 11 0 17 7
MOMNGHID OF KIDE			· .
TOWNSHIP OF KIRE No. 4 Sewi		1862.	
Alexander-street. Back Stanley-crescent Bankfield-street Luton-street Marius-street Rogerson-street	15½ 123 200 197 54 45	29 7 9 398 9 10 991 17 3 269 17 8 121 2 6 221 2 9	1 18 4 3 4 10 4 19 2 1 7 5 2 4 10 4 18 3
	6341	2031 17 9	
TOWNSHIP OF EVE	RTON, 1	862.	

No. 3 Sewer.

Belmont-road .....

240

352 16 3

No. 4 Sewes	R.		
AMES OF STREETS.	LENGTH IN YARDS.	COST.	ANERAGE COS PER LINEAL YARI
		£ s. d.	£ s. d.
Abram-street	73	70 18 1	0 19 5
Allen-street	$\frac{7\frac{1}{2}}{1\frac{1}{4}}$	$\begin{array}{c ccccccccccccccccccccccccccccccccccc$	0 17 9 0 18 6
Back-street, W. S.	8	6 14 4	0 16 9
Bala-terrace	111	19 14 8	1 14 10
Breck-road	245	243 17 10	0 19 11
,, ,, ,, ,,,,,,,,,,,,,,,,,,,,,,,,,,,,,,	10	14 4 5	1 8 5
Breckfield-road North (St. Domingo Pit branch)	27	34 6 3	1 5 5
Christian-street	8	$21 \ 6 \ 0$	2 13 3
Church-street	148	263 15 1	1 15 8
Everton-terrace	161 30	267 13 1	1 13 3
Garden-laneGaribaldi-street	30 30	$\begin{array}{cccccccccccccccccccccccccccccccccccc$	0 18 1 1 2 8
Heber-street	28	54 11 2	1 19 0
Horne-street	121	27 0 2	2 3 10
Jasmine-street	7	5 2 11	0 14 8
Reservoir-street	110	165 19 10	1 10 2
Rothsay-street	182	20 18 9	1 2 5
Rupert-lane	14	$20 \ 1 \ 1$	1 8 8
Sykes-street	$30\frac{2}{3}$	33 5 1	1 1 8
Tooke-street	121	27 11 10	2 4 9
Washington-street	18 g 13	$\begin{array}{c ccccccccccccccccccccccccccccccccccc$	$\begin{array}{c ccccccccccccccccccccccccccccccccccc$
Waterhouse-lane	171 <sub>3</sub>	$\begin{bmatrix} & 17 & 5 & 1 \\ 269 & 2 & 2 \end{bmatrix}$	1 11 5
Wentworth-street	7	5 2 11	0 14 8
West Derby-road	1164	121 1 3	1 0 10
York-street	181	24 12 0	1 6 10
	1337 8	1835 1 5	
TOWNSHIP OF WEST	DERBY,	1862.	
No. 3 Sewer	2.		
Belmont-road	232	329 8 7	1 8 5
Sheil-road	720	998 16 3	1 6 3
West Derby-road	5941	597 15 6	1 0 1
	15461	1926 0 4	
No. 4 Sewe			•
Back Marsden-street	101	54 12 7	0 10 10
Belmont-view	12	5 17 0	0 9 9
Berwick-street	71	5 $1$ $1$	0 13 9
Boundary-lane	123	12 11 3	0 19 10
Butler-street	$22\frac{2}{3}$	$42 \ 11 \ 5$	1 17 7
7 7 7	46	48 19 2	1 1 3
Chatham-place	6	6 2 6	1 0 5
Deane-street	352	388 4 6 9 14 9	$\begin{array}{c ccccccccccccccccccccccccccccccccccc$
Dee-street Division-street	$\frac{7\frac{1}{3}}{8}$	$\begin{bmatrix} 9 & 14 & 9 \\ 6 & 0 & 8 \end{bmatrix}$	$\begin{array}{c ccccccccccccccccccccccccccccccccccc$
Every-street	22	$43 \ 9 \ 2$	1 19 6
Martin-street	88	7 0 11	0 16 3
Norwood-grove	123	8 17 4	0 14 0
Red Rock-street	123	9 7 11	0 14 10
		0.13.70	
Carried forward	631	648 <b>1</b> 0 3	

NAMES OF STREETS.	LENGTH IN YARDS.	COST.			PEB	
		£ s.		£	s.	d.
Brought forward	631	648 10	-	1		
St. George's-road	123	9 11	11	0	15	2
Scott-street	28	41 12	4	1	9	9
Sheil-road	360	327 15	0	0	18	2
Tweed-street	83	6 9	7	0	14	11
White Rock-street	13	11 2	3	0	16	8
Yellow Rock-street	13	10 13	5	0	16	5
York street	61	7 0	0	1	2	1
	1073	1062 14	9			

# TOWNSHIP OF TOXTETH PARK, 1862.

# No. 3 Sewer.

Bentley-road	404	445 17 3	1 2 1
No. 4 Sewei	₽.		
Church-street (Windsor)	433	32 5 9	0 14 9
Embledon-street	16	31 19 11	2 0 (
,, ,,	383	<b>3</b> 6 3 <b>1</b> 0	0 18 9
Graham-street	371	34 2 3	0 18 8
Stanhope-street (Windsor)	35%	25 18 10	0 14 7
	1711	160 10 7	

1856.
RECAPITULATION.

			LIVERPO	OL.	
NO.	SIZE.	LENGTH IN YARDS.	TOTAL COST.	AVERAGE COST PER LINEAL YARD	REMARKS.
1 2 3 4 5 6 7 8 9	Ft. In. Ft. In. 6 0 by 4 0 5 0 — 3 0 3 9 — 2 3 3 0 — 1 10 2 9 — 1 6 18-inch pipe. 15 " 12 " 9 "	53 78 2910 250 <u>1</u> 159 77	£ s. d.  54 2 1 123 9 10 2495 7 3 239 17 9  81 13 6 34 7 5	£ s. d.  1 0 5 1 11 8 0 17 2 0 19 2  0 10 3 0 9 2	
		35271	3028 17 10		
		2	miles 7½ lineal	yards.	1
			KIRKDAL	Е.	
1 2 3 4 5 6 7 8	6 0 by 4 0 5 0 — 3 0 3 9 — 2 3 3 0 — 1 10 2 9 — 1 6 18-inch pipe. 15 " 12 " 9 "	363 29 162	378 2 9 13 1 0 60 6 9	0.90	
		554	451 10 6		
			EVERTO	N.	
1 2 3 4 5 6 7 8	6 0 by 4 0 5 0 — 3 0 3 9 — 2 3 3 0 — 1 10 2 9 — 1 6 18-inch pipe. 15 ,, 12 ,, 9 ,,	2358# 309 218 <del>1</del> 647#	1992 8 4 156 4 2 118 17 10 358 19 1	0 16 11 0 10 1 0 10 10 0 11 1	
		35338	2626 9 5		
			miles 13# lines	l varde	

#### WEST DERBY.

NO.	SIZE.	LENGTH IN YARDS.	TOTAL COST.	AVERAGE COST PER LINEAL YARD.	REMARKS.
1 2	Ft. In. Ft. In. 6 0 by 4 0 5 0 — 3 0	65	£ s. d. 255 3 6	£ s. d. 3 18 6	
3 4 5	$ \begin{array}{cccccccccccccccccccccccccccccccccccc$	991 6961	222 19 10 504 2 10	2 4 10 0 14 6	
6 7 8	18-inch pipe. 15 ,, 12 ,,	1581	92 11 1	0 11 8	
9	9 ,,	$\frac{1012\frac{1}{6}}{2031\frac{1}{3}}$	$\frac{455 \ 11}{1530} \ 8 \ 4$	0 9 0	

1 mile 2711 lineal yards.

# TOXTETH PARK.

1 2 3 4 5 6 7 8	6 0 by 4 0 5 0 — 3 0 3 9 — 2 3 3 0 — 1 10 2 9 — 1 6 18-inch pipe. 15 "	217 15193 13	234 5 11 1414 2 1 9 10 5	1 1 7 0 18 7 0 14 7	
9	9 ,,	2325 1	1013 4 1	0 8 8	
		4255	2758 14 6		

2 miles 675 lineal yards.—Total, 7 miles 15213 lineal yards.

#### ANALYSIS.

No.	Size.	Estimated	AVERAGE COST OF WORKS EXECUTED.				D.
		Cost.	Liverpool.	Kirkdale.	Everton.	West Derby.	Toxteth Park
1 2 3 4 5 6 7 8	Ft. In. Ft. In. 6 0 by 4 0 5 0 — 3 0 3 9 — 2 3 3 0 — 1 10 2 9 — 1 6 18-inch pipe 15 ,, 12 ,, 9 ,,	£ s. d. 2 12 0 2 5 0 1 17 6 1 5 0 0 0 0 0 0 0 0 1 0 0 0 15 0	£ s. d. 0 0 0 1 0 5 1 11 8 0 17 2 0 19 2 0 0 0 0 0 0 0 10 3 0 9 2	£ s. d. 0 0 0 0 0 0 0 0 0 1 0 10 0 0 0 0 0 0 0 0 0 0 0 0 0 7 5	£ s. d. 0 0 0 0 0 0 0 0 0 0 16 11 0 10 1 0 0 0 0 10 10 0 10 10 0 11 1	£ s. d. 3 18 6 0 0 0 2 4 10 0 14 6 0 0 0 0 0 0 0 11 8 0 9 0	£ s. d. 0 0 0 0 0 0 0 1 1 7 0 18 7 0 14 7 0 0 0 0 0 0 0 14 7 0 8 8

		RECAI	PITULATIO LIVERPOO		•
NO.	SIZE.	LENGTH IN YARDS.	TOTAL COST.	AVERAGE COST PER LINEAL YARD.	REMARKS.
1 2 3	Ft. In. Ft. In. 6 0 by 4 0 5 0 — 3 0 3 9 — 2 3	425	£ s. d.	£ s. d.	
4 5 6 7	3 0 — 1 10 2 9 — 1 6 18 inch pipe.	3261 <u>1</u> 303	2999 8 9 292 13 0	0 18 5 0 19 4	02 lines) words ivon nine
8 9	15 ,, 12 ,, 9 ,,	31½ 67 100½	$\begin{array}{cccccccccccccccccccccccccccccccccccc$	0 0 0 0 9 5 0 6 10	23 lineal yards iron pipe
		41881	3981 3 11	l wards	
			miles 6681 linea		
1	6 0 by 4 0		KIRKDAL	Ľ.	-
2 3 4 5 6 7	5 0 — 3 0 3 9 — 2 3 3 0 — 1 10 2 9 — 1 6 18-inch pipe.	1554 912g	1647 7 8 874 16 2	1 1 2 0 19 2	
8 9	15 ,, 12 ,, 9 ,,	2903 4743	174 18 1 224 12 9	0 12 1 0 9 6	
	-	32318	2921 14 8		
		1	mile 1471 glinea	d yards.	
			EVERTON		
1 2 3 4 5 6 7 8	6 0 by 4 0 5 0 — 3 0 3 9 — 2 3 3 0 — 1 10 2 9 — 1 6 18-inch pipe. 15 " 12 "	1434 24133 272	244 0 9 1770 11 10 233 9 0	1 14 0 0 14 8 0 17 2	*
9	,9 ,,	8103	348 2 7	0 8 6	
		37408	2647 16 2		
		2 1	miles 220 lines		
			WEST DERB	Υ.	<u> </u>
1 2 3 4 5 6 7	6 0 by 4 0 5 0 — 3 0 3 9 — 2 3 3 0 — 1 10 2 9 — 1 6 18-inch pipe.	794§ 1748§ 44	838 11 11 1421 15 11 33 4 8	1 1 1 0 16 3 0 15 1	
8 9	13 ".	167 11381	96 10 8 543 18 11	0 11 7 0 9 7	-
		38921	2934 2 1	l	
		2 1	miles 372½ lines	l yards.	

# TOXTETH PARK.

NO.	SIZE.	LENGTH IN YARDS.	TOTAL COST.	AVERAGE COST PER LINEAL YARD.	REMARKS.
1 2	Ft. In. Ft. In. 6 0 by 4 0 5 0 — 3 0		£ s. d.	£ s. d.	
3 4 5 6	$ \begin{array}{cccccccccccccccccccccccccccccccccccc$	385 <u>1</u> 3139 78	$\begin{array}{cccccccccccccccccccccccccccccccccccc$	1 2 3 0 19 2 0 12 6	
7 8 9	18-inch pipe. 15 ,, 12 ,, 9 ,,	180½ 636	82 9 3 301 4 11	0 9 2 0 9 6	
		4418	3867 13 9		

2 miles 898 lineal yards.—Total, 11 miles 112 lineal yards.

#### ANALYSIS.

No.	Size.	Estimated	AVERAGE COST OF WORK EXECUTED.													
1101	C SIZE. C		Liverpool.	Kirkdale.	Everton.	West Derby.	ToxtethPark									
1 2 3 4 5 6	Ft. 1n. Ft. In. 6 0 by 4 0 5 0 — 3 0 3 9 — 2 3 3 0 — 1 10 2 9 — 1 6 18-inch pipe	£ s. d. 2 12 0 2 5 0 1 17 6 1 5 0 1 2 0 0 0 0	£ s. d. 0 0 0 0 0 0 1 5 11 0 18 5 0 19 4 0 0 0	£ s. d. 0 0 0 0 0 0 1 1 2 0 19 2 0 0 0 0 0 0	£ s. d. 0 0 0 0 0 0 1 14 0 0 14 8 0 17 2 0 0 0	£ s. d. 0 0 0 0 0 0 1 1 1 0 16 3 0 15 1	£ s. d. 0 0 0 0 0 0 1 2 3 0 19 2 0 12 6									
7 8 9	15 " 12 " 9 ",	$\begin{array}{ c cccccccccccccccccccccccccccccccccc$	$ \begin{vmatrix} 0 & 0 & 0 \\ 0 & 9 & 5 \\ 0 & 6 & 10 \end{vmatrix} $	$\begin{bmatrix} 0 & 0 & 0 \\ 0 & 12 & 1 \\ 0 & 9 & 6 \end{bmatrix}$	$\begin{array}{ c cccccccccccccccccccccccccccccccccc$	$ \begin{vmatrix} 0 & 0 & 0 \\ 0 & 11 & 7 \\ 0 & 9 & 7 \end{vmatrix} $	$\begin{bmatrix} 0 & 0 & 0 \\ 0 & 0 & 0 \\ 0 & 9 & 2 \\ 0 & 9 & 6 \end{bmatrix}$									

# RECAPITULATION.—1858.

#### LIVERPOOL.

NO.	SIZĖ.	LENGTH IN YARDS, '	TOTAL COST.	AVERAGE COST PER LINEAL YARD.	REMARKS.
1 2 3 4 5	Ft. In. Ft. In. 6 0 by 4 0 5 0 - 3 0 3 9 - 2 3 3 0 - 1 10 2 9 - 1 6	12902 9 411 28482 68	£ s. d. 3091 15 1 32 1 4 61 1 8 3005 16 6 61 19 9	£ s. d. 2 7 11 3 11 3 1 9 7 1 1 1 0 18 3	
6 7 8 9	18-inch pipe. 15	31 <sub>3</sub> 65	18 13 2 26 0 0	0 11 9 0 8 0	
		4354	6297 7 6		

2 miles 834 r lineal yards.

			KIRKDALI	G.	
NO.	SIZE.	LENGTH IN YARDS.	TOTAL COST.	AVERAGE COST PER LINEAL YARD.	REMARKS.
1 2 3 4 5 6 7	Ft. In. Ft. In. 6 0 by 4 0 5 0 — 3 0 3 9 — 2 3 3 0 — 1 10 2 9 — 1 6 18-inch pipe.	117 532	£ s. d.  266 6 7 515 16 10	£ s. d.  2 5 6 0 19 5	
8	15 ,, 12 ,, 9 ,,	76½ 74	25 3 1 16 16 0	0 6 7 0 4 6	
		7991	824 2 6	1	
			EVERTON	•	
1 2 3 4 5	6 0 — 4 0 5 0 by 3 0 3 9 — 2 3 3 0 — 1 10 2 9 — 1 6 18-inch pipe.	2184½ 3337½	2850 1 8 3337 0 2	1 6 1 1 0 0	
7 8 9	15 ,, 12 ,, 9 ,,	328 525	$194 \ 13 \ 4$ $243 \ 15 \ 5$	0 11 10 0 9 3	
		63743	6625 10 7		
		3 m	iles 10943 lines	l yards.	······································
			WEST DER	BY.	
1 2 3 4 5 6 7	6 0 by 4 0 5 0 — 3 0 3 9 — 2 3 3 0 — 1 10 2 9 — 1 6 18-inch pipe.	671 723 196 1370 <sup>2</sup> / <sub>8</sub>	1830 2 2 1720 11 11 270 7 8 1346 17 9	2 14 7 2 7 7 1 7 7 0 19 8	
8	15 ,, 12 ,, 9 ,,	$\begin{array}{c} 236\frac{2}{3} \\ 27 \end{array}$	218 6 3 16 11 11	0 18 6 0 12 4	
		32241	5402 17 8		
		1	mile 14641 line	al yards.	
			TOXTETH P	ARK.	
1 2 3 4 5 6	6 0 by 4 0 5 0 — 3 0 3 9 — 2 3 3 0 — 1 10 2 9 — 1 6 18-inch pipe.	443 3065	491 11 11 2947 5 6	1 2 2 0 19 3	
7 8 9	15 ,, 12 ,, 9 ,,	184½ 156	96 10 9 66 9 0	0 10 6 0 8 6	
		38484	3601 17 2		
	2 miles 32	8# lineal y	ards.—Total, 1	0 miles $1001_{12}^{1}$ lin	eal yards.

#### ANALYSIS.

No.	Size.	Estimated	AVERAGE COST OF WORKS EXECUTED.													
	Cost.		Liverpool.	Kirkdale.	Everton.	West Derby.	ToxtethPark									
1 2 3 4 5	Ft. In. Ft. In. 6 0 by 4 0 5 0 — 3 0 3 9 — 2 3 3 0 — 1 10 2 9 — 1 6 18-inch pipe	£ s. d. 2 12 0 2 5 0 1 17 6 1 5 0 1 2 0	£ s. d. 2 7 11 3 11 3 1 9 7 1 1 1 0 18 3	£ s. d. 0 0 0 0 0 0 2 5 6 0 19 5 0 0 0	£ s. d. 0 0 0 0 0 0 1 6 1 1 0 0 0 0 0	£ s. d. 2 14 7 2 7 7 1 7 7 0 19 8 0 0 0	£ s. d. 0 0 0 0 0 0 1 2 2 0 19 3 0 0 0									
7 8 9	15 ,, 12 ,, 9 ,,	$\begin{bmatrix} 0 & 0 & 0 \\ 1 & 0 & 0 \\ 0 & 5 & 0 \end{bmatrix}$	0 11 9 0 0 0 0 8 0	$ \begin{array}{cccccccccccccccccccccccccccccccccccc$	$\begin{pmatrix} 0 & 0 & 0 \\ 0 & 011 & 10 \\ 0 & 9 & 3 \end{pmatrix}$	$\begin{bmatrix} 0 & 0 & 0 \\ 0 & 18 & 6 \\ 0 & 12 & 4 \end{bmatrix}$	$\begin{bmatrix} 0 & 0 & 0 \\ 0 & 10 & 6 \\ 0 & 8 & 6 \end{bmatrix}$									

# RECAPITULATION.—1859.

#### LIVERPOOL.

NO.	SIZE.	LENGTH IN YARDS.	TOTAL COST.	AVERAGE COST PER LINEAL YARD.	REMARKS.
1 2	Ft. In. Ft. In. 6 0 by 4 0 5 0 - 3 0		£ s. d.	£ s. d.	
3 4 5 6 7	3 9 — 2 3 3 0 — 1 10 2 9 — 1 6 18-inch pipe.	3818 <del>3</del>	3500 1 6	0 18 4	
8 9	12 ,,	$125$ $89\frac{1}{3}$	$\begin{array}{ccccc} 76&16&6\\35&4&4 \end{array}$	0 12 4 0 7 11	
		4033	3612 2 4		

2 miles 513 lineal yards.

#### KIRKDALE.

1 2 3 4 5 6 7 8	6 0 by 4 0 5 0 — 3 0 3 9 — 2 3 3 0 — 1 10 2 9 — 1 6 18-inch pipe. 15	567 24 <del>1</del> 3943	1622 63 417	2 9 2 8 9 3	2 17 3 2 12 0 1 1 1	
		9861	2102	14 8		

-	9		EVERTO	٧.	
NO.	SIZE.	LENGTH IN YARDS.	TOTAL COST.	AVERAGE COST PER LINEAL YARD.	REMARKS.
1 2 3 4 5 6 7	Ft. 1n. Ft. In. 6 0 by 4 0 5 0 — 3 0 3 9 — 2 3 3 0 — 1 10 2 9 — 1 6 18-inch pipe. 15 "	2364 304 <del>8</del> 5516 <del>8</del>	£ s. d.  5792 2 10  441 6 2  5369 19 5	2 9 0 1 9 0 . 0 19 5	
8 9	9 ",	263	10 13 4	0 8 0	
_		8212	11614 1 9	1	
		4.1	miles 1172 lines	·	
			WEST DER	вү. 	
1 2 3 4 5 6	6 0 by 4 0 5 0 - 3 0 3 9 - 2 3 3 0 - 1 10 2 9 - 1 6 18-inch pipe.	971 <del>3</del>	1238 19 3	1 5 6	
7 8 9	15 ", 12 ", 9 ",	6 44 <del>3</del>	3 6 0 16 9 10	0 11 0 0 7 5	
		1022 <del>1</del>	1258 15 1		
		Т	OXTETH PA	RK.	
1 2 3 4 5 6	6 0 by 4 0 5 0 — 3 0 3 9 — 2 3 3 0 — 1 10 2 9 — 1 6 18 inch pipe.	527 <del>1</del> 2149 <del>1</del>	505 14 6 2011 14 0	0 19 2 0 18 9	
7 8 9	15 " 12 " 9 "	15 29	7 10 0 11 12 0	0 10 0 0 8 0	
		27201	2536 10 6		
	1 mile 96	0½ lineal y		miles 1134 linea	l yards.
51			ANALYSIS		
No.	Sizz.	Estimated Cost.		AGE COST OF WOR	West Derby. ToxtethPark
1 2 3 4 5 6 7 8 9	Ft. In. Ft. In. 6 0 by 4 0 5 0 — 3 0 8 9 — 2 3 3 0 — 1 10 2 9 — 1 6 18-inch pipe 15 " 12 " 9 "	£ s. d. 2 12 0 2 5 0 1 17 6 1 5 0 1 2 0 0 0 0 0 0 0 0 15 0	£ s. d. £ 0 0 0 0 0 0 0 2 1 0 0 0 0 2 1 0 18 4 1 0 0 0 0 0 0 0 0 0 0 0 0 0 0 12 4 0	s. d. £ s· d. 0 0 0 0 0 7 3 2 9 0	£ s. d. £ s. d. 0 0 0 0 0 0 0 0 0 0 0 0 0 0 0 0 0 0

#### RECAPITULATION.—1860. LIVERPOOL. LENGTH AVERAGE COST REMARKS. PER LINEAL YARD. NO. SIZE. TOTAL COST. IN YARDS. Ft. In. Ft. In. 1 6 0 by 4 0 0 - 3 0 0 0 - 2 32 5 537 2267 16 2 4 6 4 3 3 9103 2557 13 10 2 16 2 4 30851 4881 2 1 11 8 4 79 123 10 1 11 3 5 5 6 18-inch pipe. 7 15 8 501 34 10 0 0 13 9 12 458 198 6 0 8 9 9 ,, 51201 10062 18 2 miles 16001 lineal yards. KIRKDALE. 0 by 4 0 - 39 - 25 0 3 3 3 5281 628 13 3 10 $3 \quad 0 \ -- \ 1 \quad 10$ 4 750 1081 10 4 1 8 10 5 2 9 - 16 18-inch pipe 6 7 15 ,, 8 1214 7 0 0 0 10 0 ,, 9 9 ,, 12931 1717 3 6 EVERTON. 0 by 4 2 0 388 11 10 3 3 234 1 13 4 5 3 0 - 1 10 46194 6728 13 9 $2 \ 9 - 1$ 18 inch pipe. 6 7 15 12 10 4 0 0 10 9 8 19 ,, 9 9 47 15 6 0 8 5 1131 ,, 4986 7175 5 0 2 miles 1466 lineal yards. WEST DERBY. 0 by 4 1 6 0 2 5 0 — 3 3 9 — 2 3 3 $\frac{4}{5}$ 3 0 -- 1 10 633 986 17 8 1 11 2 $2 \ 9 - 1$ 6 18-inch pipe. 7 15 ,, 8 12 18 0 0 10

0

9

,,

151

6664

7 8

5 8

1003

0

0 9 6

#### TOXTETH PARK.

NO.	SIZE.	LENGTH IN YARDS.	TOTAL	. co	sT.		PER	COST YARD.	REMARKS.
1 2	Ft. In. Ft. In. 6 0 by 4 0 5 0 — 3 0		£	s.	d.	£	s.	d.	
3 4 5	$ \begin{array}{cccccccccccccccccccccccccccccccccccc$	772 2028 1654	$1102 \\ 2288 \\ 160$	8	0 4 7	1 1 0	8 2 19	7 6 8	
6 7 8	18-inch pipe. 15 " 12 "								
9	9 ,,	85 8	38	10	0	0	9	0	
		30511	3589	17	11				

1 mile 1291; lineal yards.—Total, 8 miles 1037; lineal yards.

#### ANALYSIS.

No.		Estimated		AVERAGE COST OF WORK EXECUTED.														
	Size.	Cost	Cost.		Liverpool.		Kirkdale.		Everton.		on.	We	st D	erby	Tox teth Park			
	Ft. In. Ft. In.	£ s.	d.	£	s.	d.	£	s.	d.	£	s.	d.	£	s.	d.	£	8.	d.
1	6 0 by 4 0	2 12	0	0	0	0	0	0	0	0	0	0	0	0	0	0	0	0
2	$5 \ 0 - 3 \ 0$	2 5	0	4	4	6	0	0	0	0	0	0	0	0	0	0	0	0
3	3 9 2 3	1 17	6	2 1	16	2	1	-3	10	1	13	3	0	0	0	1	8	7
4	3 0 - 1 10	1 5	0	1 1	11	8	1	8	10	1	9	2	1	11	2	1	2	6
5	29 - 16	1 2	0	1 1	11	3	0	0	0	0	0	0	0	0	0	0	19	6
6	18-inch pipe	0 0	0	0	0	0	0	0	0	0	0	0	0	0	0	0	0	0
7	15 ,,	0 0	0	0	0	0	0	0	0	0	0	0	0	0	0	0	0	0
8	12 ,,	1 0	0	0	13	9	0	10	0	0	10	9	0	10	0	0	0	0
9	9 ;,	0 15	0	0	8	8	0	0	0	0	8	5	0	9	6	0	9	0

# RECAPITULATION.—1861.

#### LIVERPOOL.

NO.	SIZE.	LENGTH IN YARDS.	TOTAL COST.	AVERAGE COST PER LINEAL YARD.	REMARKS.
1 2 3 4 5 6 7 8 9	Ft. In. Ft. In. 6 0 by 4 0 5 0 - 3 0 3 9 - 2 3 3 0 - 1 10 2 9 - 1 6 18-inch pipe 15 " 12 " 9 "	130 <del>1</del> 2624 <del>2</del> 2	284 16 10 3492 11 2 21 1 0 88 0 3	1 3 9 1 6 7 0 9 3 0 8 7	
		30051	3886 9 3		
1.	1	mile 1245	i lineal yards.		

			KIR	KD	ALI	ı.							
NO.	SIZE.	LENGTH IN YARDS.	TOTAL	cos	ьт.		PER	COST YARD.	REMARKS.				
1 2 3 4 5 6	Ft. In. Ft. In. 6 0 by 4 0 5 0 — 3 0 3 9 — 2 3 3 0 — 1 10 2 9 — 1 6 18-inch pipe	1546g	£ 2511	s. 11	d.		s. 12	d.	,				
7 8 9	15 ,, 12 ,, 9 ,,	5½ 36	3 17	<b>4</b> 6	0 8	0	12 9	0 8					
		15881	2532	2	3								
	EVERTON.												
1 2 3 4 5 6	6 0 by 4 0 5 0 — 3 0 3 9 — 2 3 3 0 — 1 10 2 9 — 1 6 18-inch pipe	33 2657 <b></b>	52 3953	3 2	<b>4</b> 6	1 1	11 9	8 9					
7 8 9	15 ,, 12 ,, 9 ,,	$\begin{array}{c} 35\frac{1}{3} \\ 24 \end{array}$	20 10	2 5	$\frac{3}{2}$	0 0	11 8	5 6					
		27501	4035		3								
		1	mile 99	01 1	linea	l yard	ls.						
			WES'	r r	ERI	BY.							
1 2 3 4 5 6	6 0 by 4 0 5 0 — 3 0 3 9 — 2 3 3 0 — 1 10 2 9 — 1 6 18-inch pipe	218 173 1615 ±	517 306 2597	3 °6 °0 °0 °0 °0 °0 °0 °0 °0 °0 °0 °0 °0 °0	9 6 9		7 15 12	5 5 2					
7 8 9	15 ,, 12 ,, 9 ,,	40 90	48	6 13	10		11 10						
		21361	3491 mile 37	-		l yar	ds.		I				
			TOXTI										
1 2 3 4 5 6	6 0 by 4 0 5 0 — 3 0 3 9 — 2 3 3 0 — 1 10 2 9 — 1 6 18-inch pipe	522	402	8	8		15	5					
7 8 9	15 ,, 12 ,, 9 ,,	15 <del>1</del> 46 <del>1</del> 1	7 18	12 5	3 2	0	9 7	11 11					
		583 <del>3</del>	428	6	1	<u> </u>							
-1		Total,	5 miles	126	3∰ li	neal	yar	ds.					

			ANALY	rsis.							
	S	Estimated	AVERAGE COST OF WORK EXECUTED.								
No.	Size.	Cost.	Liverpool.	Kirkdale.	Everton.	West Derby.	Toxteth Park				
1 2 3 4 5 6 7 8 9	Ft. In. Ft. In. 6 0 by 4 0 5 0 3 0 3 9 2 3 3 0 1 10 2 9 1 6 18-inch pipe 15 " 12 " 9 "	£ s. d. 2 12 0 2 5 0 1 17 6 1 5 0 1 2 0 0 0 0 0 0 0 1 0 0 0 15 0	£ s. d. 0 0 0 0 0 0 1 3 9 1 6 7 0 0 0 0 0 0 0 0 0 0 9 3 0 8 7	£ s. d. 0 0 0 0 0 0 0 0 0 1 12 6 0 0 0 0 0 0 0 0 0 0 12 0 0 9 8	£ s. d. 0 0 0 0 0 0 1 11 8 1 9 9 0 0 0 0 0 0 0 11 5 0 8 6	£ s. d. 0 0 0 2 7 5 1 15 5 1 12 2 0 0 0 0 0 0 0 0 11 2 0 10 10	£ s. d. 0 0 0 0 0 0 0 0 0 0 15 5 0 0 0 0 0 0 0 0 0 0 0 11 0 7 11				
		RECAP	PITULA'		-1862.		•				
NO.	SIZE.	LENGTH IN YARDS.	TOTAL COS	T. P	GE COST PER L YARD.	REMAI	RKS.				
1 2 3 4 5	Ft. In. Ft. In. 6 0 by 4 0 5 0 — 3 0 3 0 — 2 3 3 0 — 1 10 2 9 — 1 6	1222# 132 <del>1</del> 1414#	£ s.  8067 4 575 5 1809 10	$\begin{array}{c c}1&6&1\\11&4\end{array}$	s. d. 2 0 7 0 5 7						
6 7 8 9	18-inch pipe. 15 ,, 12 ,, 9 ,,	200g 429g	104 7 235 9	6 0 1 5 0 1							
		33391	10791 17	5							
		1 r	nile 1639 1		S.						
1	6 0 by 4 0	1	KIRKD.	ALE.	1	· · · · · · · · · · · · · · · · · · ·					
2 3 4 5 6 7 8 9	5 0 — 3 0 3 9 — 2 3 3 0 — 1 10 2 9 — 1 6 18-inch pipe. 15 " 12 " 9 ",	63 <del>1</del> 3	2031 17	9 3	4 1						
2	٠	6313	2031 17	9		1					
			EVER	ron.							
1 2 3 4 5 6 7 8	6 0 by 4 0 5 0 — 3 0 3 9 — 2 3 3 0 — 1 10 2 9 — 1 6 18-inch pipe. 15 ,, 12 ,, 9 ,,	240 1337§	352 16 1835 1		9 5 7 5						
		1577₽	2187 17	8							

	WEST DERBY.									
NO.	SIZE.	LENGTH IN YARDS.	TOTAL COST.	AVERAGE COST PER LINEAL YARD.	REMARKS.					
1 2	Ft. In. Ft. In. 6 0 by 4 0		£ s. d.	£ s. d.						
3 4 5	$ \begin{array}{cccccccccccccccccccccccccccccccccccc$	1546 <del>1</del> 1073	1926 0 4 1062 14 9	1 4 11 0 19 10						
6	18-inch pipe. 15 ,,									
8 9	12 ,, 9 ,,									

2988 15 1 mile 859\frac{1}{3} lineal yards.

 $2619\frac{1}{8}$ 

### TOXTETH PARK.

1   6 0 by 4 0 2   5 0 - 3 0 3   3 9 - 2 3 4   3 6 - 1 1 0 5   2 9 - 1 1 6 6   18-inch pipe. 7   15 " 8   12 " 9 "	404 1711	445 17 3 160 10 7	1 2 1 0 18 9	
	5753	606 7 10		

Total, 5 miles 61 lineal yards.

#### ANALYSIS.

No.	Size.	Estimated	AVERAGE COST OF WORK EXECUTED.								
		Cost.		Kirkdale.	Everton.	West Derby.	Toxteth Park				
	Ft. In. Ft. In.	£ s. d.	£ s. d.	£ s. d.	£ s. d.	£ s. d.	£ s. d.				
1	6 0 by 4 0	$2 \ 12 \ 0$	0 0 0	0 0 0	0 0 0	0 0 0	0 0 0				
2	5 0 - 3 0	2 5 0	6 12 0	0 0 0	0 0 0	0 0 0	0 0 0				
3	3 9 — 2 3	1 17 6	4 7 0	0 0 0	1 9 5	1 4 11	1 2 1				
4	3 0 - 1 10	1 5 0	1 5 7	3 4 1	1 7 5	0 19 10	0 18 9				
5	2 9 — 1 6	1 2 0	0 0 0	0 0 0	0 0 0	0 0 0	0 0 0				
6	18-inch pipe	0 0 0	0 0 0	0 0 0	0 0 0	0 0 0	0 0 0				
7	15 ,,	0 0 0	0 0 0	0 0 0	0 0 0	0 0 0	0 0 0				
8	12 ,,	1 0 0	0 10 5	0 0 0	0 0 0	0 0 0	0 0 0				
9	9 ,,	0 15 0	0 11 0	0 0 0	0 0 0	0 0 0	0 0 0				

TABLE No. 2, COURT AND PASSAGE DRAINS CONSTRUCTED BY THE HEALTH COMMITTEE, FROM 1856 TO 1862, INCLUSIVE.

	YEAR.		1856	1857	1858	1859	1960	1000	1861	1862			YEAR.	1856	1857	1858	1859	1860	1861	1862	
	12" Pipe.		1461	1823	157	28:11	8003	000	420	77	1344		12" Pipe.	<u>د</u>	314	5831	418	341	2072	133	1725
LIVERPOOL.	9" Pipe.		4643	4471	23	547	104	104	1128	4623	3207	WEST DERBY	9" Pipe.	706	1008	1010	15731	537	15928	319	67383
POOL.	A.	4	230	279	104	010	210	110	780	296	2156	DERBY.	Ax	360	755	817	1105	261	1108	381	4791
	AMOUNT.			11 0		7				4 2	17 3		Амочит.	15. p	<u>س</u>	12 &	17 7	17 7	5, ! O !	15 1	4 8
		-	_	_	_	_	_		-	-					_	_	_	_	_	_	-
	2" Pipe.		17	109	293	200	200	451	1891	509	18581		12. Pipe.	100	112	594	558	3981	2541	1533	2019
KIRKDALE.	9" Pipe.		155	269	3921	1602	FOOT	7/2	7921	0553	26061	TOXTETH PARK	5" Pipe.	1737	23831	2695	2359	11602	760	7013	117991
DALE.	Α	200	90	164	378	700	000	347	580	696	2317	H PARK	<b>A</b>	710 £	1154	1527	1431	779	7.70	478	6646
	Амовиг	8	7	19	1	- 4	, -	2	17	18	12		AMOUNT	- s		7	<b>9</b>	<b>20</b> 0	<b>9</b>	41	44
	,	Þ	_	4	20 1	50	ī	-	6	10	4		7	ه با	<b>2</b> 2	ဗ	<b>7</b>	<b>3</b>	ه د	0.0	0
	12" Pipe.		13	409	5362		001	90311	1397	4413	45827		12" Pipe.	990	11261	21641	9167	178011	97471	1315	1152911
Everton.	9" Pipe.		1520	11064	14991	\$22#T	10806	29683	49841	2418	181131	Total.	g" Pipe.	46491	59151	54732	83361	4000	09571	45578	424641
TON.	<u></u>	اج	2	704	070	808	2113	1797	3021	1303	10541	TAL.	Δ.	300	3058	3786	7054	2000	#420 #420	3157	26453
	AMOUNT	ça	<u>ت</u> :	7 0	٠.		٧.	15	S)	18	ယ		AMOUNT	, ce	10	10		3 0	1 5	<u>ه</u> ۲	-
	.7	9	٠.	ء د	<b>ə</b> c	ķ	Ü	9	7	0	ಎ			ΡĖ	1,	<b>5</b>	5 5	1	> -	6	6

Total, 30 Miles, 1194, Lineal Yards.

TABLE No. 3.

# LIST OF STREETS, WITH THE NUMBER OF HOUSES, COURTS AND COURT HOUSES, &c. DRAINED,

From March 1st, 1856, to December 31st, 1862, Inclusive.

211012 12111012 1201, 120				ST, 1802, INCLUSIVE.
	LIV	ERPO	)L.	
Names of Streets.	Houses.	Courts.	Court Houses.	Miscellaneous.
Ashfield-street Ashton-street Albion-street Abercromby-square Audley-street Ashton-place	6 5 2 2 1 1	1	3	Stable and Yard.
Anson-terrace	5 6 19	3	7	
Aintree-streetArley-streetAtherton-street	$egin{array}{c c} 1 & 4 & 4 & 4 \\ \hline 4 & 4 & 4 & \end{array}$	2	8	Stable.
Addison-street	$\frac{4}{21}$	1	6	
Ansdell-street. Addington-street Argyle-street Athol-street. Alfred-street Arrad-street	1 5 120 9 2	1	4 8	Warehouse, Yard.  5 Warehouses, Bridewell. Office, Land, Yard.
Arden-street Ascot-street Anson-street Augustine-street Amber-street Abercromby-terrace	$\begin{bmatrix} 3 \\ 30 \\ 13 \\ 4 \\ 11 \\ 3 \end{bmatrix}$			Schools.
Back Queen Anne-street  "Bridport-street.  "Little Canning-street  "Berry street  "Nile-street  "Eldon-place	3 6 4 2		12	Stable and Coach-house.
, Leece-street , Rathbone-street , Colquitt-street , Pickop-street , Eldon-street	$\begin{bmatrix} 7 \\ 2 \\ 7 \end{bmatrix}$	1	3	Stables.
" Parliament street " Goree	$\begin{bmatrix} 5 \\ 1 \\ 2 \end{bmatrix}$	1		2 Warehouses.
, Lime-street , Russell-street , Nelson-street , Mount-street	4 1 2 1	1	7 2	Stable.
Carried forward	329	12	65	

Names of Streets.	Houses,	Courts.	Court Houses.	Miscellaneous.
Brought forward	329	12	65	20
Back Chatham-street	1			Stables.
" Mansfield-street	1	4	7	
" Clare-street	6	1		
, Castle-street				Bank, Warehouse.
" Almond-street				Stable.
" Bedford-street				Stables.
" Roe-street	1			
Dand street	16	. 1	6	2 Stables.
Domiland stucet	29	4	7	Subjects.
Milton atmost	7	-		l .
Decomplement of the sale	i			
0.1	_ *			Stables.
Byrom-street	14			Staties.
	15	4	14	Stable and Yard.
Brick-street	20	3	12	
Bailey-street			10	Stable.
Bostock-street	8	2	10	
Bent-street	1		}	
Blackstone-street	10			
Barton-street	1			Smithy.
Blake-street	2	1	4	School.
Baptist-street	28	1	5	
" lano	3	1	4	
Boundary-terrace	1			
Bispham street	28	13	59	
Beacon street				Stable and Yard.
Brooks-street	9	1		Stables.
Bennett-street	5			•
Boundary-street	26	1	5	3 Stables, &c.
Blackburn-place	1	•		School.
Bolton-street	4	4		15011001.
Bloom-street	3	*		
Diooni-street		į		(Shed, Warehouse, Soap Works,
Blackstock-street		2	10	Oil Mill, Boiler House, School, Foundry.
Bridgewater-street	10			
Brunswick-street	3			Warehouse, 3 Offices.
Blundell-street	29	9	24	Stable.
Bury-street	11			
Birchfield-street	2			
Button-street	1	- 1		
Basnett-street	21	1		Offices.
Bachelor-street	9	1	7	Engine-house, Office.
Bow-street	3	- 1		==g==o nouse, onice.
Black Diamond-street	ĭ			
Brownlow-street	11	- 1		Infirmary.
		1		Immuary.
Bevington Bush	13 1	- 1		
Bath-street				D C. 11 1 1 1
Benson-street	14	- 1		Brewery, Stable, and Yard.
Beckwith-street	1			Warehouse.
Brook's-alley	1			G. 11
Blenheim-street	4	6	92	Stable.
Bevington	10		5	
_ ,, hill	12	1	14	North Schools, Chapel.
Beau-street	12	2	9	
Banastre-street	9			Stables.
Benn's-gardens	11			2 Warehouses, Chapel.
Birkett-street	18	2	1	
Blackburn-street	8		1	Cellar.
Bridport-street	5	1		
Carried forward	790	77	360	66

Names of Streets.	Houses.	Courts.	Court Houses.	Miscella neous.
Brought forward  Bedford-street  Burgess-street	790 46 5	77	<b>36</b> 0	66 Church, Schools.
Bittern-street	3 19 1	3	8	
Brown-street	4 55	15	96	3.5
Bixteth-street	1 7			Stable & Yard, 2 Warehouses. Brewery.
Bold-street	21 41	1	8	Savings Bank, Lyceum. Shippon.
Burlington-street	65	15	95	
Benledi-street	8	2 3	3 12	Schools, Stable, Foundry, Yard
Beau-lane Birtles-place Barton-lane Barton-lane	4	3	26	Workshop.
Bangor-street	. 19		,	
Cook-street				
Chadwick-street	6	4	26	Warehouse, Cork Manufactory
Crosshall-street	2 7	1	1	Cotton-kiln.
Cartwright-place	1 2	3	14	Stable and Yard.
Carver-street	6 3 6	1 2	3	- 3
Croston-street	6 1 3			- 4
Charlotte-place	3			
Chapel-yard Crump-street Cockspur-street	2 8	4	14	Stable.
Canning-place	15	_		Arcade.
Christian-street	57 5 6	1	19	Theatre.
Clare-street	35 12 44	2	9	Stable. Chapel.
Chatham-street	1 7	5	16	Circus, Urinals, Schools.
Concert-street Chapel-lane Cherry-lane	$\begin{bmatrix} 51 \\ 2 \\ 16 \end{bmatrix}$	1		Cotton Sheds.
Oncin-tano	10			COLOR CACADI

Names of Streets.	Houses.	Courts.	Court Houses.	Miscellaneous.
Brought forward	1472	143	714	93
Chapel-street	3	1		Offices.
Clarence-street	14			
Cookson-street	4			Stable, &c.
Cable-street	7	1	3	Offices, Printing-office.
Cleveland-square	10			Slaughter-house.
Cambridge-street	6	1		Almshouses.
College-lane	5	1	4	Yard, &c. Bank, Workshops.
Colquitt-street	3		3	Stables, Warehouse.
Clay-street	i	1	5	Buddles, Warehouse.
Chaucer-street	15	6	15	Stable.
Carpenter's-row	3			
Cunliffe-street	17			Bakery, Stables.
Cases-street	7	1		
Camden-street	2		10	Timber-yard, Stores.
Charters-street	1	3	10	Yard, Horse-midden.
Cranmer-street	32			Land, 6 Stables, Warehouse, Workshops, Boiler Works.
Clayton-street	7	5	18	Horse-midden, Shippon.
Cuerdon-street	2	2	6	110180-mauch, onippon.
Currie-street	16	3		
Crown-place		1		
Crooked-lane			1	Warehouse.
Cow-lane		1	3	Stables.
Comus-street		1	16	Warehouse, Brewery.
Clifford-street	1 18	1		Stable.
Church-street		1	1	Saw Mills, Stables.
Castle-street				3 Offices.
			ì	(2 Cotton-sheds, 2 Warehouses,
Cheapside	. 12			Sugar-house.
Copperas-hill	. 30	1	16	
Circus-street	. 24		3	Schools.
Crown-street				Yard, Church.
Chisenhale-street	• 1 11	16	63	Bridewell.
Canning-street		-		Schools, Land! Office, Carpenter's Yard.
Collingwood-street		1	1	Omce, Carpenter's Tard.
Crompton-street				
Chapel-walks			1	Office.
Caradoc-street			1	
Church-street, Soho				
Covent-garden	. 1		1	
: Dangie street	. 10	1		
Danzie-street	-			
Dawson-street		,	1	
Deane-street	•   -			
Dickston-street	. 1		1	1
Derby-place	. 1			
, square	. 1			
Drinkwater's-gardens			1 0	
Date-street	. 2	1 3	29	
Dryden-street	11	3	16	
Daulby-street		"	10	
Dickenson-street			1	
Derby-street	. 3		6	Stables.
Denbigh-street				
1		000	002	140
Carried forward	.   2113	200	936	147

Names of Streets.	Houses.	Courts.	Court Houses.	Miscellaneous.
Brought forward Duncan-street	. 3	200	936	147 Stable and Yard.
Drury-lane Devon-street	2			Printing Office.
Dalrymple-street	. 10	4	64	Stables. Cellar, Midden.
Duke-street	42			Stables.  [Hotel, Timber Yard, Police
Dale-street		1		Offices.
Doncaster-street Dickson-street		1		4 Warehouses.
Darwen-street  Dundee-street  Dublin-street	. 1			
Earle-street	. 6 i1			Warehouse.
East side of George's Dock Edward-street				Warehouse.
Eaton-street Exchange-street West	. 17	3	2	Fire Office.
Eldon-street Elizabeth-street	. 30	8	6	Lecture-room. Stable and Office.
Exchange-street East Eagar-street	. 11	1	12	Office. Soapery, Stable.
Emma Ann-street Edmund-street Eccles-street	. 4	$\begin{array}{c c} 2 \\ 1 \\ 1 \end{array}$	12	Tan-pits, Stable.
Elliott-street	. 4	3	10	Stable and Yard.
Ellenborough-street Egypt-street Elgin-street	. 4	1	2	Sugar-house, Boiler-house. Almshouse.
Eldon-place East-street	36	10		
Epsom-street	14	1		
Ford-street	2			Stable and Yard.
Finney-lane Forrest-street Franceys-street	4			2 Warehouses.
Fox-street	13	1		Warehouse, Brewery.
Freemason's-row	1 .		7	Stables.  Stable and Yard, 2 Foundries Warehouse, Sheds.
Florist-street	12			Warehouse, Smiths'-shop.
Formby-street Fairhurst-street Finch-street	17	'		Church.
Flint-street	- 1	1		Smithy, 5 Warehouses, Engine-house.
Frederick-street	70	5	27	(Engine houge Shinnen
Falkner-street	88		_	
Carried forward	2760	234	1066	198

Names of Streets.	Houses.	Courts.	Court Houses.	Miscellaneous.
Broughtforward Falkner-square	2760 1	234	1066	198
Great Oxford-street North	7	3		
" Orford-street	10	1		Shed.
" Charlotte-street	8			Shop, Parthenon.
" Nelson-street	21	1		Starch-works.
" Crosshall-street	18 25		4	Chapel.
" " " place	12	1	16	
" George's-square	14			
, Newton street	28			Cabaal a Caablaa
,, Richmond-street	95	5 2	28	School, 2 Stables. Land, Stable, School.
		1	-	Hospital, Land, Warehouse,
" Howard-street	32	3		Schools.
Glegg-street	2			
Gibralter-street	7			2 Warehouses.
Gradwell-street	2			w warehouses.
Glasgow-street			1 1	Warehouse.
Greek-street	10			
Gladstone-street Green-lane	2 5	1		
Gregory-place.	2			
Gomer-street	18	1	12	
Gilbert-street	17	2		Stables, Foundry.
Gildart-street	15			Shippon and Yard, Church.
Gascoyne-street		1	3	Shed.
Gildart's-garden's	35	6	12	Stable and Yard.
Goree-piazzas	1			Warehouse.
Greenland-street	24 13	1		Timber-yard, Shed.
Greetham-street			1	
Grenville-street South	2	2		
" North	8		12	
Grosvenor-street	19 15	2	8	
Gill-street	13		1	
Green-street	20			
Grove-street	59			Chapel.
Gerard-street	73 16	3 3	15	
Gardner's-row	1		-	
Hotham-street	2	1		Bridewell.
Hewitt's-place	3	2	7	
Hill-street	8	î	6	
Harford-lane	5	ĩ	2	
Hanover-street	14			2 Warehouses.
Houlgrave-street	6		[ ]	Stables.
Hedley-street		7	36	Dianies.
Hare-place	1	1		
Hood-street	5			Timber-yard, Warehouse.
Hardy-street	30	4	5	Church, Stable. Warehouse, Meeting-house.
Heath-street		1	"	, arenouse, meening-nouse.
`				
Carried forward	3570	287	1240	237

Names of Streets.	Houses.	Courts.	Court Houses.	Miscellaneous.
Brought forward	3576	287	1240	237 Yard.
Hatton-garden	Q	1	4	2 Stables, Police Office.
Horatio-street	41	2	10	2 Station, I once o Mee.
Henry-street	9	ĩ	10	2 Warehouses, Stable, Mill.
Hodson-street	5	1	4	2 (1 42 512 5 43 5 5 )
Hornby street	5	5	60	
Hope-place	8			Synagogue.
Harrison-street	17	2	6	
Harrington street	5			2 Warehouses.
Holly-street	24	3	11	2 Breweries.
Hawke-street	3	1	3	Chapel.
Hackins-hey	1			Office, Warehouse.
Hope-street	8			
Harford-street	8	_		
Hanley-street	5	5	4	
Hopwood-street	66	8	<b>2</b> 0	
Huskisson-street	64			Di
Hardman-street	40	2	4	Dispensary, Asylum.
Highfield-street	14	2	4.	
Hart-street	24			
Hook-street	25	3	23	
Harker-street	20		20	Carriage Manufactory.
Hutton-street	8			Oairiage mandiactory.
Houghton-lane	ĭ			
Take stores				0 W
Idris-street	8 39			3 Warehouses. School, Joiners' Yard.
,	1	1		Stables.
" place	1	ļ		Stables.
James-street	2	1	4.	Offices.
Juvenal-place		1		
Jackson-lane	1			Stable, &c.
Jamaica-street	8	4	15	
Johnson-street	13			Brewery.
Jervis-street	2	1	2	Stable, Yard, Schools,
Juvenal-street	4			
Jasper-street	15	}		
Jones-street	1	1		D-11
Jordan-street	20	1	1	Bridewell, Schools.
Kew-street	16			Yard
King-street	2	l		9 Warehouses.
ŭ	14	3	10	Stable, Cooperage, Soapery
Kitchen-street			10	Engine-house.
Key-street	6	1	6	
Knight-street	4	3		
Kent-street	28			
Kent-square	10			Warehouse.
Kelvington-place				Yards and Sheds.
Leigh-street	3	1	'	
Litherland-alley	i			Stable, Yard.
Lace-street	1	1		· · · · · · · · · · · · · · · · · · ·
Lauder-street	2			
Lionel-street	28	2	18	
Laird's-place	1			
Leander-street	11	_		
Lincoln-street		1		

Names of Streets.	Houses.	Courts.	Court Houses.	Miscellaneous.
Brought forward	4212	340	1445	287
Leight-street	16			
Leigh-place	9			Shahla and Yand
Lawton-street	5	1		Stable and Yard. Yard.
Lowther-street	22	•		Tatu.
Lancelot's-hey	10			10 Warehouses.
Lord-street	20			
Lonsdale-street	11			
Leece-street	9 5	1 2	12	5 Warehouses.
Love-lane Liver-street	1	78	14	5 Warehouses.
Lawson-street	11		8	
Lightbody street				\$\ \frac{2}{2}  \text{Warehouses, Cooperage,} \ \text{Offices, Boiler-yard.} \end{array}
Latimer-street	67			,
Limekiln-lane	18	1	16	
Lydia Anne-street	6		10	Cooperage.
Lambert-street Lower Myrtle-street	11 5	4 2	16	
Lord Nelson-street	4	2		
Llewellyn-street	-	1		-
Leather-lane	1	_		
Lad-lane	3	3	5	Passage.
Lawrence-street	8	3	3	77 1.
London-road	57 22	5	20	Vaults.
Lumber-street	5	,	•0	
Leycester-street	9			Boiler-house.
Lithotomer-street	8			
Little St. Bride-street	1			
Louis-street	77			
Mount-street	2			Mechanics' Institution.
Midghall-street	7	3	5	
Matthew-street		1	5	Warehouse.
Mulberry-street	16			Workshop.
Maghull-street	$\begin{array}{c c} 2 \\ 1 \end{array}$			
Moore-place	18			
May-street	1			
Mona-street	4			
McVicar-street	2			
Mason-street	4			,
Murray-street	8			
Mill-street East	2	1		
Marquis-street	ĩ	-		
Maddox-street	11	1	12	
Mary Ann-street	15			
Moore-street	19			
Molyneaux-street	19			Stable
Monument-place	5		- 1	Statie
Marshall-place	-	3	3	
Manesty-lane	2	1		3 Warehouses, Bakehouse.
Mould-street	23	1		Stable.
Marlborough-street	5	5	14 19	Wanshanga Chanal
Maguire-street	15	6	19	Warehouse, Chapel.
Carried forward	4811	384	1592	324

Names of Streets.	Houses.	Courts.	Court Houses	Miscellan eous.
Brought forward	4811	384	1592	324
Moss-street	10			
Melville-place	15			School, Orphan Asylum.
Market-street	3			St. John's Market.
Manchester-street	12			Offices.
Mersey-street	16	3	4	Warehouse, Smiths' Shop.
Marble-street	2			
Moon-street	12			
Moorfields-street	1			
Mason-place	12			
Mona-street	4			
McKee-street	21	4	19	Horse Midden.
Mile-end	2			2 Stables.
Marybone	13			
Myrtle-street	48			Orphan School.
Meadow-street	8			orphian someon
Mount-pleasant	29		1	Infirmary, School.
Menai-street	14	1	8	innimary, benedi.
Mansfield-street	23	2	21	Brewery.
Muono atmost	1	$\frac{2}{2}$	~1	Victoria Mills.
Myers-street	6	7	38	
Milk-street	13	'	30	Stables, Yard.
Mann-island	1			
Mill-lane		3		
Nursery-street	16			
Norbury-street	2	1	5	
Nicholas-street	4	-		
Norris-place	13	1	1	Stable.
Nelson-dock	• •		-	Stable.
Nolwille atmost	1		1	
Nelville-street	4		11	4 Wanshamaa Wankahana
New Bird-street	16	3	11	4 Warehouses, Workshops.
North-street	3	1		
Norton-street	4			
Nelson-street	17	2	11	
North John-street	4			Warehouse, Yard.
Newsham-street	29	7	40	
Newington	14			Stables,
Nash-grove		2	1	
Newhall-street	12			Stables, Yard, Shippon.
Naylor-street	8	2	8	
Northampton-street	9	4		
Neptune-street	2			Timber-yard, Manufactory.
Norman-street		1		
Nile-street	18			
Newport-street				
New Quay				5 Warehouses, Offices.
Norris-street	5	1	1	
Norfolk-street	28	1	î	2 Stables, Shed.
Oil-street	1	l		Saw Mill, Oil Mill.
Oriel-street				Soapery.
Oakes-street	17	2	5	Schools, Timber-yard.
Orange-street	2	1	4	
Olive-street, (Pellew-street)		1	9	
Orry-street	18	1		†
Ogden-street	2		1	
Old-hall-street	11		1	Offices, Stable.
Olive-street	9	1	16	School.
Ormond-street	18	1	3	Shed.
Old Haymarket	1			Weighing Machine.
		100	1500	000
Carried forward	5394	438	1798	373

	1	1	T	I
Names of Streets.	Houses.	Courts .	Court Houses.	Miscellaneous.
Brought forward	5394	438	1798	373
Oldham-street	1			
Oswald-street	1	l		Saw Mill.
Old Ropery	2			
Orphan-street	1			
Oxford-street	9			
Penrhyn-street	10	4	31	
Percy-street	2			
Peter's-street	1			
Parker-street	5			
Prison-wient	_	l		Offices.
Pleasant-street	7	ŀ	3	
Pomona-street	8			
Prudhoe-street	4	١.	5	
Pepper-street	16	1		
Pine-street	4	1	1	
Poynton-street	9	2	8	
Price-street.	11	۔ ا		Warehouse.
Pall Mall	4	1	3	warenouse.
Preston-street	6	i	2	-
Peach-street	28	•		
Pownall-square	1			
Parr-street	3	3	9	2 Warehouses.
Preeson's-row.	1			
Pilgrim-street	9			Stable, Schools.
Princes-street	12			
Portland-street	44	1		
Plumbe-street	11	1	4	Warehouse.
Prussia-street	1	1	6	Shed.
Pickop-street	2			Brewery.
Pownall-street	10	2	4	Stable, Warehouse.
Pembroke-street	6			
Pontack-lane	1			
Pembroke-gardens	1			
Park-lane	35	2	3	
Parliament-place	1			
Paget-street	4 7		12	
Primrese-hill	16	8	12	Stable, Warehouse, Yard.
Peter's-lane	5	1		Stable, Warehouse, Iaru.
Poplar-lane	16	2	1	
Peover-street	8	~	-	Bridewell.
Portland-place	6	2	8	Dilac well.
-	79	~		Land, Shed, Church, Offices,
Parliament-street	19			Stable.
Paul-street	9	9	48	Sugar-house, Warehouse, Yard.
Pembroke-place	27	3	25	Chapel.
Pitt-street	59	1		W
Peckover-street				Weighing Machine.
Paradise-street	24			Arcade.
Queen Ann-street	21	5	38	
Queen-street		_		2 Warehouses, Land.
				· ·
Rupert-street	5			
Rumford-street				Warehouse.
Runcorn-street	1			
Carried forward	5952	489	2010	404
Carried for ward	0000	#00	~010	ZV#

Names of Streets.	Houses.	Courts	Court Houses	
Brought forward	5952	489	2010	404
Rice-street	1	1	4	
Rose-street	6	}		
Rock-street	4	1		
Riding-street	6	}		
Rushton-court	2			
Ridley-street	4	2	36	
Regent-street	6 7	1		
Renshaw-street				
Ranelagh-street		2		
Richmond-street	8	_ ~		
Ray-street		İ		Schools.
Redcross-street		1		2 Warehouses.
Regent-road		_	1	Timber-vard.
Roscoe-street	10	1	12	Stables, Shippon.
Roe-street	2			Show-rooms.
Rigby-street	4		1	4 Stables, Warehouse.
Rainford-gardens	1			Warehouse.
Rose-hill	3	3	16	Brewery.
Robert-street North	10			Warehouse.
Rodney-street	12			Warehouse.
Rainford-square	5		1	warehouse.
Russell-place	22		1	Chapel.
Richmond-row.	39	4	53	Chapor.
Richmond-place	4	2	12	
Rose-place	18	$\tilde{z}$	19	Soap Works, Stable.
Roscoe-lane	14	3	50	,
Rathbone-street	21	4	13	Workshops.
Roderick-street	. 24			_
Raffles-street	8	1		
Seddon-street	3			
Shaw-hill	1	1		Foundry.
Slater-street	1			
Simpson-street	10		į	
Smithfield-street	1	1	- 1	Stable.
Stanley-street	12			Stable.
Summer-street	2	3	11	
Slade-street	12	ı ı	**	
Skelhorne-street	ê	2	6	
Silver-street	12	ĩ	8	
Suffolk-street	1	- 1		
Spitalfields	2	1		
Standish-street	10	1	5	
Sidney-street	19	- 1		Cigar Manufactory.
Seacombe-lane	6	- 1		
Salthouse-lane	2	1		
Shadwell-street	8		1	
Salisbury-street, Islington	1	1		•
Stone-street	1 5			
Sands-street South	8			
Sligo-street	î			
Stanley-place	15			
Scarlett-street	10	- 1		
Slate-street	2		1	
	0	- 1		
Sun-street	8	- 1	1	

Names of Streets.	Houses.	Courts.	Court Houses.	Miscellaneous.
				42
Brought forward Springfield-street	6379	525	2253	426
Saltney-street	12	1	8	
Sparling-street	14	2	7	Warehouse.
Seel-street	10	~		Schools, Foundry, Engine- house, two Warehouses,
				Stables, Distillery.
Stafford-street	14 35	,	6	
Soho-street. Shaw's-alley	10	1 1	2	
School-lane	ii	•	~	
Strand-street	5			Warehouse.
Sir Howard-street	12			
Sir Thomas's-buildings	4			77 1
Sand-street	8 5			Yard.
Summer-seat	37		/	
Sandon-street	16			
South John-street	5			Offices.
Surrey-street	3		1	21.1
Shannon-street Stephen's-lane	8			Shippon.
Sprainger-street	1		1	Stable, &c., Warehouse.
Sawney-pope-street	8		. 1	,
Soho-square	13	1		G1 A
Springfield	14		38	Church.
Sheppard's-place	27	12	45	
Seymour-street	24	12	40	
Scotland-road	112	4	8	Yard.
Stanley-place	20		İ	
Sea-brow	1		ļ	
Simms-street	31	1	12	Model Lodging-houses, Stable
St. Paul's-square	2	1		into del modelli gi modelli, etable
St. Martin-street	6		- 1	Church.
St. James's-road	25	1	1	Schools.
St. Bride-street	16		1	Stable and Yard.
St. John's-lane	8			
St. James's-street	41	2	8	Stable, Brewery.
St. Andrew-street	10	ĩ		Mill, Stable-yard.
St. Ann's-place	2			
St. James's-mount	1			0.00
Silkhouse-lane				Offices.
Thornton-street	1	1		
Tarleton-street	3			
Tobin-street		- [		Coach-house.
Tyrer-street	2	- 1		Shippon.
Temple-buildings	1		- 1	
Turner-street	6	3	24	Milkhouse.
Tithebarn-street	9			Offices.
Temple-court	2			Offices.
Titchfield-street	15 3	3	11	
Thomas-street	9	3	15	Baker's Shop.
Tatlock-street	4	6	18	
Thurlow-street	28	6	24	
Carried forward	7045	575	2483	459
Callied for ward	1040	310	~=00	100

Names of Streets.	Houses.	Courts.	Court Houses.	Miscellaneous.
Brought forward	7045	575	2483	459
Tempest-hey	5			
Tindal-street	5			
Torbock-street	28	5	17	
Trowbridge-street		2	1 1	
Townsend-street	6			
Tabley-street				4 Warehouses.
Tomkinson-place	2		i i	Offices.
Taylor's-street				Offices.
Tower-gardens			1 1	Warehouse.
Taliesin-street				
Trafford-wient	1			
Union-street	2		-	
Upper William-street	2	1	14	2 Warehonses.
Vernon-street	1			
Virginia-street	6			0.117 1
Vulcan-street Vandries-street				2 Warehouses. 2 Warehouses.
Villiers-street				2 Warehouses.
Vine-street	73	1	2	
Virgil-street	23	2		Stable.
Vauxhall-road	. 70	4	13	India-Rubber Works, Stables, Chapel, Dispensary, Bride-
Wapping	. 9			( well.)
White-street				
Wigan-street		2	13	
Woodstock-street		1	6	
Wellington-street				
Worfield-street			1	
Wilton-street		1		
Walmsley-street	. 1			
Waterloo-place	. 2	1		
Wilbraham-place				
Wilbraham-street				
Wood-street	. 14	1	6	Foundry, Workshop.
Waterloo-road	. 13			Warehouse.
Water-street		1		0.0011 0.11
Watkinson-street		. 4	17	2 Stables, Bakehouse, Land.
William Brown-street			1,	
Williamson-street	. 5			Warehouse.
William-street	1	1 -	6	Foundry.
Warren-street	. 21			Water alasata
Wright-street	. 5	4	6	Water-closets.
Wolstenholme-square		_	1	
Williamson-square	. 4			Theatre.
White-mill-street	1 20			
Webster-street				
Whitechapel	2.2	1		Cellar.
Wakefield-street	6	2		Conner.
Washington-street	12 12			
Carried forward	. 7642	607	2588	489

Names of Streets.	Houses.	Courts.	Court Houses.	Miscellaneous.
Brought forward	7642	607	2588	489
Veale-street	2	3	11	
Valker's-place	2			
Vestmoreland-place	27			Stable.
Villiam-st., Great Howard-st Villiam Moult-street	6			Yard.
Whitley-street	10	4	1	Taru.
Cork-street	10	-		Foundry.
Total	5000	-014	2500	
Total	7690	614	2599	492
	EV	ERTO	N.	
anthony-street	83			Shippon.
nn-street				
lbert-street	31			
udley-street	16			
Anderson-street			1	
Aughton-street		4	23	
Atherton-street		4	32	
Adelaide-street		-	0~	_
Amelia-street		1		Stables.
Albion-street	20			
Avon-street				
Abram-street				
Aber-street			1	
Alma-terrace	7		1	
Back Salisbury-street	. 46	1		
" Roscommon-street		1		
" Canterbury-street			1	0.1
" College-street		1	1	
" Sackville-street		1		
" Field-street		1	8	
Breck-road		1		Schools, Stable.
Brougham-terrace				
Blythe-street		1	1	
Breck-place	-			
Belgrave-terrace				
Beresford-street				
Bute-street	. 14	3	14	
Brunel-street	. 31			(Atheneaum, Coal-yard, Shippon.
Beacon-lane	. 47			Catholic Orphanage.
Breckfield-road North		2	8	Ostnone or phanage.
Breckfield-place		-	'	200
Breckfield-road South :				CEC.
Bright-street	. 22			No. 20 10 10 10 10 10 10 10 10 10 10 10 10 10
Bebbington-street				
Belmont-road		1		-
Bethesda street				Duamana
Boundary-lane	. 30	1	9	Brewery.
Barwise-street		1	3	•
Baines-place			1	
		1 -	1195	

Names of Streets.	Houses.	Courts.	Court Houses.	Miscellaneous.
Brought forward Burnley-street Birchfield-street Blackfield-place	11:9 22 8 4		88	10
Christian-street North	10 6 23	2	4	
Church-street	40 8 7			Cellar Areas.
Conway-street	16 25 26			Yard.
Canton-street	33 126 38			
Cobden-street	33 62 63	2	5	Shippon, Stable.
Canning-street Caird-street Calmet-street	23 50 14			_
Cicero-terrace	12 40 24	- 2		
Dover-street	55 15 14	1	9	
Dunkeld-street Deacon-street	13 36			
Exerton-village Eaton-place Exmouth-street	5 9 40	1	7	7
Everton-crescent Everton-brow Everton-road Everton-road	23 10 43 23	,	3	
Everton-valley Eastbourne-street Everton-terrace Ellison-street	9 37 30	1	9	
Edinburgh-street Earle-street. Edward-street	57 61 21	3	15	
Elias-street	101 22 4	1	6	Stable and Shippon.
Elbow-street Edwin-terrace Ellenborough-street	24 2 5			Shippon.
Field-street  Franklin-place Franklin-terrace	95 8 5			
Fox-street	5 4			
Gleave-street	28 8			
Carried forward	2714	27	137	16

Names of Streets.	Houses.	Courts.	Court Houses.	Miscellaneous.
Brough't forward	2714	27	137	16
Garden-lane	9			
Guilford-street	25		1	
Gordon-street	76	ĺ	!!	Workshop.
Gadsby-street	108			
Gregson-street	32	2	13	
Grecian-terrace	4		1	a
Greenwood street	43			Shippon.
Greenwood-terrace	6	l		
Garibaldi-street				
George's-terrace	5			
Hughes-street	42			
Heaton-place	1			
Holford-street	20	l		
Hodson-place	35			
Haigh-street	7		1 1	
Howarth-street	21		1	
Hygeia-street	24	5	29	Yard.
Hill-street	13			1414
Howe-street	63	-		
High-street	26			
Havelock-street	24			
Hapton-street	11			
Henry-terrace	5			
Harewood-street	1			
Iliad-street	13	2	10	Stable and Yard.
India-street	29			
Jersey-street	3	_		
Johnson-street	9	1	4	
John-street	24		1	0.54-11-
Jenkinson-street	17	1	!!!	2 Stables.
Jasmine-street	13			
Kermode-street	4 12		1 1	
Kilshaw-street	85			Chapel.
Kirby-street	59			
Knowsley-street	15			
" place	3			
5-13				
Luther-street	53			
Lyndock-street	8			
Lavan street	42			Stable and Yard.
Daich-lea			1	Stable and Tard.
Margaret-street	9			
Mary Ann-street	i			
McGregor-street	16			
Mill-lane	66	-		Shippon.
McKenzie-street	42			
Mount-street	21	1		
Melbourne-street	66			
Moss-street	7			
Newlands-street	34	1		Land.
Vapier-street	24			Shippon.
Vetherfield-road	177		1	- L E
	57	1	14	
Northumberland-terrace	٠, ١	- 1	,	

Names of Streets.	Houses.	Courts.	Court Houses.	Miscellaneous.
Brought forward Nicholson-street Niel-street Nottingham-street Netherfield-place	4254 36 13 28 3	39	207	27
Orient-street	12 10 40 1		9	
Poplar-street	23 50 6 49	5	24	Shippon, Schools.
,, lane	29 6 7 19	2	14	•
Potter-street Priory-terrace ,, road. Pyramid-street Perth-street	10 3 10 12 19			
Priory-hill, mount	2 6 13 7			
Queen's-road	58	1	6	
Rokeby-street	53 105	1 3	13 41	Church.
Rupert-lane	1	-		Artillery Stores.
Roscommon-street. Rupert-street Radcliffe-street Ruth-street. Reservoir-street.	55 10 118 15 16	2	14	Stable. Shippon.
Richmond-terrace Richard-street Richmond-grove Reynolds'-street.	31 9 9			
Rigby-street	7 2			
Sheridan-street Salisbury-street Shaw-street. Spencer-street	5 74	5	46	2 Yards. Schools. Chapel, Land.
Springfield-street ,Short-street ,Sackville-street ,Snowden-terrace	15			
Sheriff-street	8 11 3			
Seville-street	22 14 34			
Carried forward	5408	56	365	37

Names of Streets.	Houses.	Courts.	Court Houses.	Miscellanesus.
Brought forward Sanderson-street Severn-street St. George's-hill Strawberry-bank South-street	5408 5 4 48 6 13	56	365	37
Sparling-place Seacombe-street St. Domingo-road , street St. Albans	5 79 82 2 25	2	5	College
Sparling-street Steers-street Sykes-street Shakspeare-street	10 46 14 2	1		
Tarleton-street Tynemouth-street The Willows Thomson-street Tooke-street Tegid-street	116 21 39 39 9 15	5	38	i
Upper Beau-street  Valley-view  Victoria-street	60 4 120	1	3	Milk-house, Coal-yard.
Wentworth-street Walton Breck-road William-terrace William Henry-street Windsor-grove Westbourne-street Washington-street Whatmough-street Whitefield-road Woodville-terrace Whitefield-lane Wren-street Webster-street Webster-street Webster-street Whitefield-place West Derby-road Wye-street Whitefield-terrace	24 1 7 33 6 555 27 8 102 34 102 45 8 28 10 33 38	2 1 1	13	Milk-house.
York-terrace, street	26 10			
Total	6690	69	428	41
	WES	r der	BY.	
Albert-terrace	17 2 12 11			
Carried forward	42			

Names of Streets.	Houses.	Courts.	Court Houses.	Miscellaneous.
Brought forward Angela-street Alice-street Ash-street Arrow-street	42 6 2 14 5			
Boundary-place Blucher-street Bamber-street Bolton-street Brunswick-road Back Myers-street , High-street , Vernon-green , Gloucester-street , Erskine-street , Chatham-place Barton-street Botanic-street Barton-lane Beech-street Barlow-street Belgrave-street Brearley-street Butler-street Boaler-street Boaler-street	48 5 46 18 1 2 1 1 9 17 9 4 20 8	1 1 5	10 4 4 20	Shippon. Stables.
Croft-street Clarence-street Chapel-place Chatham-place Corlett-street Cobden-street Clarendon-street Carlisle-street Chatsworth-street Uhalmer-street Coleridge-street Cottenham-street	18			Schools.  Shippon.  Stables. Stables. Yard, Milk-house, Stable.
Duke-street Dalton-street Deane-street Derby-street Dinorbin-street Denham-street Dee-street		5	27	
Elm-road ,, terrace Edge-mount Erskine-street Elm-grove Eustace-street Epworth-street Edge-lane ,, vale Elm-street	$ \begin{array}{ c c c } \hline 16 \\ 30 \\ 9 \\ 4 \\ 7 \end{array} $	1		Yard. Brewery.
Carried forward	985	14	66	11

Names of Streets.	Houses.	Courts.	Court Houses.	Miscellaneous.
Brought forward Ewart-street Every-street	985 8 21	14	66	11
Forbes-street	4 24			
Gloucester-place. Garden-street. Grinfield-street Green-street Grove-square Gloucester-street Gerald-street George's-street Goulding-street Gilead-street	5 10 1 6 7 1 17 12 2			Stables
Hyde-street. Hardwick-square Huthersell-street Holt-street. Hutchinson-street. Hope-place Hope-street. Hardwick-street. Hardwick-street Harding-street Harbord-street Harbord-street Hatheld-street Holt-street Holtord-street Holden-street Holden-street Hume-street Holborn-street	5 7 4 28 28 17 7 5 8 25 28 49 18 24 32 14 65 8 42	5 1 1 2	15 8 6 12	Stable. Schools. Brewery.
Harper-street Irvine-street Juno-street	6 31			
Knight-street Kensington-street , view Kensington Kinder-street King-street	8 1 24 65 14 14	3	22	Land.
Low-hill Lord-street Lowndes-street Lea-street Leyland-street Lovat-street Lissant-street Linden-street	17 68 3 9 23 83 47 27	1	4	Shippon. Milk-house.
Carried forward	1936	27	133	18

Names of Streets.	Houses.	Courts.	Court Houses.	Miscellaneous.
Brought forward	1936 11 6 11	27	133	18
Myers-street Minshull-street Moira-street Malt-street	14 12 4 4		2	Milk-house.
Mount Vernon-street ,, road Manfred-street Mount Vernon Milk-street Mount Vernon-view ,, green Marsden-street	4 10 12 10 8 11 1	1 4	39	House of Refuge.
Newsham-street	4 4			
Oxford-street EastOliver-street Oswald-streetOwen-street.	11 45 23 16	-		
Plan-street Pine-street ,, grove Prospect-street Portwood-street Packington-street Prescot-street Parron-street Paddington Prince's-terrace Palmerston-street	12 1 7 11 15 19 19 4 60 16			Brewery.
Pollock-street. Pattison-street Penton-street. Queen-street	6 10 8 64			
Rake-lane	7 12 13 14			
Stand-street Stancliffe-street St. Jude's-place South Sidney-place Spekeland-street Squires-street Smithdown-lane	6 18 1 7 15 103 50			Slaughter-house, Chapel. Foundry.
Sophia-street	36 12 8 12 6	4	5 21	
Carried forward	2743	37	200	24

Names of Streets.	Houses.	Courts.	Court Houses.	Miscellaneous.
Brought forward	2743	37	200	24
Troughton-street	105			
Talbot-street	16	1		Stable.
Telford-street	3			
Upper Baker-street	8			
West-street	15			
Water-street	3			
William-street	6	1		
West Derby-road	41			
Walker-street	2 52	1	6	Stable and Yard.
Wavertree-road	52 7	1	0	Stable and lard.
Wood-street	9			
Wide-street	45			
Woodside-street	12			
West Derby-street	16			
Weightman-street	21		1 1	
Total	3104	38	206	26
ŗ	TOXTE	TH P	ARK.	
Aberdeen-street	39			
Abstinence-street	3		1 1	
Ashton-street	14	. 2	10	Shippon.
Ann-street	46	3	10	
Arthur-street	10			
Albert-street	6	2	16	Stable and Yard.
Ashby-street	14	7	43	Workshop.
Amity-street	38			-
Back Mill-street	1			
" Parliament-street	4			Stable and Yard.
" Chester-street	22	2	6.	Stable.
,, Whitfield-street	4			
Blair-street	7	3	30	
Branker-street	2			
Brougham-street	3			
Baragtard place	6	1		
Beresford-place	-		!	
Buttermere-street	4			0. Chamala
Buttermere-street	4 11			2 Chapels.
Buttermere-street	11 33	,		2 Chapels. Chapel, Stable, and Yard.
Buttermere-street Belvidere-road Berkley-street Bell-street	11 33 5	1	5	Chapel, Stable, and Yard.
Buttermere-street Belvidere-road Berkley-street Bell-street Bolton-street	11 33 5 11	3	17	
Buttermere-street Belvidere-road Berkley-street Bell-street Bolton-street Brookes-street	11 33 5 11 6			Chapel, Stable, and Yard.
Buttermere-street Belvidere-road Berkley-street Bell-street Bolton-street Brookes-street Brenton-street	4 11 33 5 11 6 32	3 1	17 4	Chapel, Stable, and Yard.
Buttermere-street Belvidere-road Berkley-street Bell-street Bolton-street Brookes-street Brenton-street Bedford-street	11 33 5 11 6 32 106	3 1 2	17 4 7	Chapel, Stable, and Yard.
Buttermere-street Belvidere-road Berkley-street Bell-street Bolton-street Brookes-street Brenton-street Bedford-street Beresford-road	11 33 5 11 6 32 106 19	3 1	17 4	Chapel, Stable, and Yard.
Buttermere-street Belvidere-road Berkley-street Bell-street Bolton-street Brookes-street Brenton-street Bedford-street Beresford-road Brighton-street	11 33 5 11 6 32 106 19 20	3 1 2	17 4 7	Chapel, Stable, and Yard.
Buttermere-street Belvidere-road Berkley-street Bell-street Bolton-street Brookes-street Brenton-street Bedford-street Beresford-road Brighton-street Bright-street	11 33 5 11 6 32 106 19 20 9	3 1 2	17 4 7	Chapel, Stable, and Yard.
Buttermere-street Belvidere-road Berkley-street Bell-street Bolton-street Brookes-street Brenton-street Bedford-street Beresford-road Brighton-street Bright-street Brunswick-street	11 33 5 11 6 32 106 19 20	3 1 2	17 4 7	Chapel, Stable, and Yard. Warehouse.
Buttermere-street Belvidere-road Berkley-street Bell-street Bolton-street Brookes-street Brenton-street Bedford-street Beresford-road Brighton-street Bright-street Brunswick-street Baffin-street	11 33 5 11 6 32 106 19 20 9	3 1 2	17 4 7	Chapel, Stable, and Yard.
Buttermere-street Belvidere-road Berkley-street Bell-street Bolton-street Brookes-street Brenton-street Bedford-street Beresford-road Brighton-street Bright-street Brunswick-street Beffin-street Bentley-road	111 333 5 111 6 32 106 19 20 9 4	3 1 2	17 4 7	Chapel, Stable, and Yard.  Warehouse.  Workshop.
Buttermere-street Belvidere-road Berkley-street Bell-street Bolton-street Brookes-street Brenton-street Bedford-street Beresford-road Brighton-street Bright-street Brunswick-street Baffin-street	11 33 5 11 6 32 106 19 20 9	3 1 2	17 4 7	Chapel, Stable, and Yard. Warehouse.

Carried forward.....

Names of Streets.	Houses.	Courts.	Court Houses.	Miscellaneous.
Brought forward	583	29	151	12
Castle-street South	12	1	2	
Carlton-street	17			
Cordon-street	6			Shippon.
Croston-street	21	5	10	Warehouse, Stable.
Chapel-lane	15	1	9	
Cooper-street	4		2	
Cotters-place	2			
Chesney-street	11			
Cromwell-street	10			
Carter-street	39			
Clive-street	25	10	52	Warehouse.
	33	10	"	Walchouse.
Cumming-street	3		1	
Cotter-street	44		- 1	
Collins-street	9	3	29	
Chesterfield-street	12	9	20	
Church-street				
Catherine-street	16			
Caple-street	78			
Combermere-street	49	17	90	Shippon, Bakehouse.
Croxteth-road	6			
Chester-street	70	1	3	
Carlton-hill	9			
Carlisle-street	3		1	
Dingle-terrace	6		İ	
,, -lane	2			
Devonshire-street	13			
Dwerryhouse-street	14		1	
Dixon-street	15			
Dover-street	13	1		
Dexter-street	8	1	4	Chapel, Stable, Coach-house.
	16	1	*	Onapei, Stable, Coach-House.
Dolling-street	5		1	
Digby-street	38			
Denton-street	42	1	1	
Devonshire-road	42			
Erohanga atmast	15	- 1		
Exchange-street	iil	1		Milkhouse.
Edmund-street	14			Milkhouse.
Elton-street		1	1	
Embledon-street	10		11	25'11 1
Eaton-street	6	2	11	Milkhouse.
Essex-street	78	- 1		
Exeter-street	16			
Edward-street	11		- 1	
Egerton-street	41	ĺ		
			1	
Fairview-place	54		_	
Fletcher-street	50	4	12	
Frank-street	19	3	18	Yard.
Fisher-street	14	2	21	
Fylde-street	4			
Francis-street	31		- 1	
	İ	1		
Grey-street	19			
Gore-street	27	9	52	
George-street	27	1		Horse Midden.
Gibson-street	15			
Grafton-street	55	12	51	Stables.
Green Heys-road	4	-~	-	
Older Liejs-load				
Carried forward	1770	99	518	27

Names of Streets.	Houses.	Courts.	Court Houses.	Miscellaneous.
Brought forward	1770	99	518	27
Gregson-street	9			
Greaves-street	18			
George-place	8	1		
Graham-street	43		l.	
Harper-street	54	1	4	
Hawkstone-street	20	1		
Harrington-street		1	7	Tar-yard.
Head-street	15	1	1	•
Heath-street	34	5	19	Schools, Warehouse, Brewery.
Henderson-street		3	17	
Hampton-street	37	13	90	
Halliburton-street	53		90	
Hughes-street	33	4	30 12	
Harper-street		3	12	Stables, Schools, Brewery.
Hill-street	15	5	34	Stables, Benedis, Brewery.
High-park	21		0 1	
Hanover-street	_	1		
Harding-street		1	3	
Jackson-street		1		
Jordan-place		l l		a
John-street				Stable, &c.
Jones-street	50	6	38	2 Stable-yards.
King-street	38		1	
Lorton-street	5	1	4	
Landsowne-street		1	1 1	
Longville-street		1	1 1	
Lawton-street		i	1 1	
Luke-street		i		
Llewellyn-street		14	58	Coal-yard.
Llanwrist-street		7	45	·
Lincoln-street	17			
Mersey-place	2			
Mosley-street	5	1		
Menzies-street		1	1 1	
Melbourne-street			1 1	
Margaret-street			1 1	
Miles-street	1			
Mornington-street				
Mann-street	1	26	156	
Mill-street		2	29	Warehouse.
Marr-street		1		
Malta-street				Shallan
Marshall-street				Stables.
				om .
Northumberland-street		2	21	Offices, &c.
North-street		1		
Newton-street		1	1	
Northumberland-place				
Carried forward	3175	194	1087	41

Names of Streets.	Houses.	Courts.	Court Houses.	Miscellaneous.
Brought forward Park-Hill-road Prince's-road	3175 5 2	194	1087,	41
, Park Peel-street Penrith-street	13 10 28			Stables, &c. Stable.
Park-place Prince William-street Prophet-street Park-road ,, street , terrace Poole-street	27 60 15 142 101 24 9	1 17 6 1	56 30	Stables. Chapel.
Queen Anne-street	1			
Robert-street Rock-street Rowland-street Roper-street Rice-place Robertson-street	2 5 6 7 5 4	5	30	
Rhyl-street Russell-street Romily-place Rodney-street	13 24 3	7	44	Milk-house. 2 Stable Yards.
Southwell-street	11 23 4	1		Stable.
South-street	50 13			Manure Tank.
Sussex-street	13			Stable. Stable.
Slater-street	83	2	20	Chapel, Schools.
St. John's-place		4	15	
The Elms Toxteth-street Threlfall-street Tamworth-street Thornton-place Townsend-street Tavistoek-street	6 21 18 29 9	2	15	Stable and Yard.  2 Stables.
Union-street Ullef-lane Upper Harrington-street Vaughan-street Vere-street	29	6	18	Shippon.
Williams-place Watson-street Whitfield-street Wesley-place , street Wood-street	$\begin{array}{c c} 11 \\ 32 \\ 1 \end{array}$	1	4	Stable.
Carried forward	4231	247	1321	59

Names of Streets.	Houses.	Courts.	Court Houses	Miscellaneous.
Brought forward	4231	247	1321	59
Water-street	11			Shippon.
Wellington-road	71			2 Schools.
Walker-street	11 14	12	43	
Wright-street	114	5	20	
Warwick-street	64	i	7	Drill-shed.
Windsor-street	74			Shippon.
William-street	6	2	8	
Wellington-place	9			ļ
Windsor-view	12			
Yates-street	11			Church.
Total	4628	267	1399	65
	KIR	KDAL	E.	
A:11	00			
Aspinall-street	20	i		
Ash-grove	6		-	
6.000		- 1		
Back Claremont-street	4	1		
" Castle-street	77			
Bootle-lane	60	1	2	
Brunswick-square	20	1	-	
,, place	15	- 1		
Blackfield-terrace	3	1		r. G. 11
Beaumaris-street	1		- 1	5 Stables. (Match Manufactory, Mill.
Boundary-street	11			Match Manufactory, Mill, Engine Works.
Brunswick-street	4		- 1	
Blenheim-street	30	-	- 1	Vand for
Blackfield-street	30		- 1	Yard, &c. Warehouse.
Bury-street	6		- 1	The chouse of the choice of th
Barlow-lane	2	1	1	
Buckingham-street	11	1		
Claremont-grove	14	1		
Castle-street	37		1	Brewery.
Croston-street	6			Chapel.
Christopher-street	31	2	11	omapon.
Church-terrace	5			
Carnarvon-street	34	- 1	i	•
Dingle-lane	3		1	(T ) Charal Calcala
Derby-road	49			Land, Chapel, Schools Stables.
Elizabeth-street	8			Yard. 5 Warehouses.
Elm-grove	5	1	- 1	
Ethiopia-street	16			
Eleanor-street	1			Stable.
Inlford-street				Stable and Yard.
	4	i	- 1	
Fore-street		1	1	
Fore-street	15			Yard, Chapel.
Fore-street				Yard, Chapel. 11 Warehouses.

Names of Streets.	Houses.	Courts.	Court Houses.	Miscellaneous.
Brought forward Haddock-street	547 27	3	14	37
Johnson-street	65			
King-street Kensington-row Kirkdale-road	7 13 32			
Luton-street Leekworth-buildings street	5 5 10			
Lancaster-street Luton-grove	23 13			
Morley-street Milford-street Mayfield-street	19 36 8	3	9	
Major-street	32 7			Shippon.
Newby-street	20			3 Warehouses.
Pleasant-street	6 12 6 1	1	27	
Rake-lane River-view Rockingham-street Rooney-street.	11 6 59 17			
Sandhill's-lane Sterling-street Spencer-street	21 6			Shed.
Spellow-lane Sessions-road Summer's-gardens Salop-street Stanley-road Sparling-street	33 6 19 79 2 3	•		Joiner's Shop.
Townshend-street Trent-street Thomaston-street Tetlow-street	8 6 101 84			
Whittle-street Whitfield-lane Walton-road ,, lane	37 11 53 15	3	2	Chapel, Schools,
Total	1471	9	52	45

### RECAPITULATION.

	Houses.	Courts.	Court Houses.	Miscel- laneous.
Parish of Liverpool	7690	614	2599	492
Township of Everton	6690	69	428	41
West Derby	3104	38	206	26
Toxteth Park	4628	267	1399	26 65
,, Kirkdale	1471	9	52	45
Totals	23583	997	4684	669

## STREETS IN WHICH SQUARE SETS HAVE BEEN SUBSTITUTED FOR MACADAM, &c.

#### TABLE No. 4.

	Sets Vice Boulders and Macadam.	Macadam Vice Sets or Boulders.	Caithness, Welsh, or Irish Flags	4 Yorkshir Flags.
Aintree-street, Doncaster-street				38
Albion-street, Gloucester-street	286		1	
Alfred-street, Great George-street				49
Almond-street, Myrtle-street	~00			2
Anson-street, London-road	739 350			
Arden-street	330			40
Arrad-street, Hope-street				193
Ascot-street				47
Athol-street, Great Howard-street	4790			1243
Atkinson-street, Mansfield-street	2130			122
Audley-street, London-road	31			346
Back Berry-street, Wood-street	0.			90
Dl. d. b				10
Dieles street Wannen street			!	60
Clara atmost Chain afald	100		i 1	66
Franton street	44			304
Falkner street Mone street				17
Garag	2292			253
Uona street				50
Toods street I and a street	895		1	
, Mona-street, Mona-street				86
Muntle street Muntle street				34
Panch street Chatham street				48
,, Percy-street, Percy-street	1			14
, Queen Anne-street, Wakefield-street	1			200
, Renshaw-street, Oldham-street	273			
, Vine-street, Falkner-street				350
Bailey-street, Grenville-street South			l i	160
Baltimore-street, Hardman-street	1			47
Baptist-street, Baptist-lane				227
Barton-street North, Great Howard-street	1106		1	
Bath-lane, Bath-street	136			
" street, New Quay				256
Bedford-street South		İ	1 1	543
Ben Jonson-street, Scotland-road	432		1 !	378
Benledi-street, ,,				163
Bennett-street, Gerard-street	49			137
Berry-street, Bold-street				10
Birchfield, Islington				41
Black Diamond-street, Vauxhall-road	168			69
Blenheim-street				69
Bloom-street, Myrtle-street	1		262	•••
Bolton-street, Copperas-hill	0005			32
Bond-street, Vauxhall-road	2835			1600
Boundary-place, London-road	4550			40
street, Scotland-road	4558			1169
Bridgewater-place, Bridgewater-street	900~			50
" street, St. James'-street	3697			•
Brown-street, Rupert-street	9150	2106	842	400
Brownlow-hill	3158	2100	042	400
Carried forward	25939	2106	1104	8959

	1	2	3	4
	Sets Vice Boulders	Macadam Vice	Caithness, Welsh,	Yorkshire
	and	Sets or	or	Flags.
	Macadam.	Boulders.	Irish Flags	
Describe formers	05000	0100	1104	0050
Brought forward	25939	2106	1104	8959
Brownlow-street	4005	004	140	9
Brunswick-street, Castle-street	1805	264	143	200
Burgess-street, London-road	0150	ļ		
Burlington-street	8152			1010
Canning-place	_		10	40
" street, Hope-street	1712		515	
Caradoc-street, Latimer-street		1		149
Catherine-street, Falkner-street	0.00		183	
Cavendish-street, Marybone	379			
Chadwick-street, Great Howard-street	779			265
Chaloner-street, Bridgewater-street	1126			52
Charlotte-place, Mersey-street	296	7.10	1	173
Chatham-street, Brownlow-hill	106	147	132	289
Chaucer-street, Scotland-road	626			147
Cherry-lane, Bevington Bush	987			150
Chisenhall-street, Vauxhall-road	150			38
Chorley-street, Water-street	159			77
Church-lane, Church-street	352		140	48
" street	352		440	48
Clare-street, Islington	804			421
Clay-street, Carlton-street		000	1	100
Clayton-square	171	229	1	
Clifford-street, Islington	177			E~
College lane Danding street	1013			57
College-lane, Paradise-street	607	775		113
Consert street	396	113		45
Concert-street, ,,	933	1		1 20
Cooper's-row, Canning-place	2751			40
Cornwallis-street	~ 701		41	7
Cranmer-street, Vauxhall-road		220	1	843
Craven-street, London-road				200
Cross-street, Hankin-street	1			84
Croston-street, Scotland-road		1		57
Crown-street	3733		56	1631
Custom House-lane, Canning-place	268			64
Dalrymple-street, Scotland-road				248
Denison-street, Great Howard-street	1000		1	
Devon-street, Stafford-street				183
Dickson-street, Great Howard-street	2198			
Disley street, Gloucester-street	26			
Doncaster-street, Scotland-road			1	56
Dover-street, Brownlow-street	109			424
Dublin-street, Great Howard-street	3116	1	1	
Duckinfield-street, Brownlow-hill	694			
Duke-street, Hanover-street	2072		1	150
Dundee-street, Great Howard-street	1916	1		
Dutton street, Oldhall-street	1006			226
Edmund-street, Oldhall-street	297			
Egerton-street, Sandon-street			131	
Eldon-street, Vauxhall-road			101	150
Elizabeth-street, Pembroke-place		324		134
Ellenborough-street, Scotland-road		"~±	*6	1
		<del></del>		-
Carried forward	1 68359	4065	2755	16867

	Sets Vice Boulders and Macadam.	2 Macadam Vice Sets or Boulders.	3 Caithness, Welsh, or Irish Flags	4 Yorkshire Flags.
Brought forward	68359	4065	2755	16867
Elliot-street, Clayton-square  Exchange-street East, Dale-street	1083		511	
Falkner-square	486	2090		466
,, street	438		60	710
Finch-street, Norton-street	1040			3 <b>6</b>
Fleet-street, Hanover-street	1046 1049			27
Ford-street, Vauxhall-road	1460			~ .
Frederick-street	1200			12
Free Library	858		672	
Gascoyne-street, Vauxhall-road	1158			260
George-street, Oldhall-street	457			
George's Pier-head	1252			76
Gerard-street, Byrom-street	131			613
Gibbon's-lane, Queen-street	205		1	66
Gilbert-street, York-street	1605			47
Gildart's-gardens, Limekiln-lane	780			200
Gill-street, Pembroke-place	3216			26
Glasgow-street, Paisley-street	429			
Glegg-street, Great Howard-street	1190			16
Goree Piazzas	2107 3216			99
Gower-street, Salthouse Dock	579			88
Great Charlotte-street	3362			
,, George-street	0002			23
" Homer-street		187		432
" Howard-street	5902		!	1850
" Nelson-street	2313	153		
" Nelson-street			ŧ	333
" Richmond-street, Rosehill				146
Greenland-street, St. James'-street				34
Green-street, Crown-street			ŀ	16
Greenock-street, Paisley-street	900	ļ		040
Grove-street			225	940
Hankin-street, Latimer-street				373
Hanley-street, Lime-street	56			015
Hanover-street	0000			215
Hardwattreet	2363	i		11
Hardy-street, Great George-street			1	28
Harker-place, Springfield	412		4	106
	134			97
Hamson-street, Marybone	345			212
Henry-street, Campbell-street	2690			67
Hill-street, Copperas-hill		7	i	10
Holly-street, Thurlow-street				280
Hood-street, Whitechapel	444		1	
Hook-street, Sumner-street	95	•		570
Hope-place, Hope-street		-	48	198
,, street, Mount-pleasant		ŀ		22
Hopwood-street, Scotland-road		ŀ	1	186
Horatio-street, ,,	867	ł	1	150
Houghton lave Houghton street	62 41	ļ	- 1	18
Houghton-lane, Houghton-street		0.15	-	
Carried forward	111090	6495	4271	25838

	Sets Vice Boulders and Macadam.	2 Macadam Vice Sets or Boulders	3 Caithness. Welsh, or Irish Flags	4 Yorkshire Flags.
Brought forward Houghton-street, Williamson-square Hurst-street, Mersey-street	111090 1148 2137	6495	4271	25838 48
Huskisson-street, Hope-street	1202	692		1277
Islington	873		799	
James-street, Derby-square Jordan-street Juvenal-street	85 1963			199
				100
Kent-street, Duke-street King-street, South Castle-street	124		4	16
,, lane, Soho	1902			204 98
Lad-lane, Prussia-street	115			
Lambert-street, London-road	206 57			$\frac{325}{454}$
Lawton-street, Ranelagh-street	113			404
Leeds-street	1324 500			
Leycester-street, Wilbraham-street. Lightbody-street, Great Howard-street	4215			65 <b>2</b> 88
Lime-street	9635		2335	400
,, at car stand	2786 9953		177	59
,, at car stand	1715		1,,	00
Lord-street, Castle-street	1995		1529	$\begin{array}{c} 10 \\ 641 \end{array}$
Love-lane, Great Howard-street	3233 1720			70
Maghull-street				18
Mansfield-street, St. Anne-street	197 294			140
Market-street, Murray-street	606			0.61
Marlborough-street, Vauxhall-road	685			251 59
Mason-street, Wapping  Mathew-street, North John-street	1089			12
McKee-street	487 240			310
Melville-place, Oxford-street	37		35	212
Midghall-lane	177 792			47
Mile-end, Scotland-road	912			350
Molyneux-street, Almond-street	463			30 <b>164</b>
Morgan-street	100			87
Mould-street, Scotland-road	1179			87 37
" View, Rathbone-street				10
Myrtle-street, Hope-street	156		437	43
Nashgrove, Chaucer-street ,,, street, Scotland-road Nelson-street, Duke-street	726 218 1007			102
Carried forward	167451	7187	9583	31551

	Sets Vice Boulders and Macadam.	Macadam Vice Sets or Boulders.	Caithness, Welsh, or Irish Flags	Yorkshire Flags.
Brought forward		7187	9583	31551
Neptune-street, Great Howard-street				100
New Bird-street, St. James'-street				37
Newhall-street, Brick-street				16
Norbury-street, Gloucester-street	21			
North End, King's Dock	2387			319
	1			
Oakes-street, Anson-place				614
Old Haymarket	1546			
Oldham place			263	910
Oldham-place street, Renshaw-street				316 101
Olive-street, Oxford-street	i			40
Orford-street, Wapping	!!!			169
Ormond-street, Oldhall-street	253		ĺ	120
Oxford-street, Mount Pleasant	~00			11
			j	
Page-street				159
Paisley-street, Great Howard-street	946		1	
Paradise-street, Lord-street	1596			
Park-lane, Canning-place	700			219
Parker-street, Church-street Parliament-street		360		~
Pembroke-gardens	J		1	7 177
,, place		1967	1	111
Pepper-street, Richmond-row	59	1907	1	32
Pickup-street, Vauxhall-road	619			380
Pilgrim-street, Upper Duke-street	010	ĺ		8
Pine-street, Myrtle-street				34
Pitt-street, Cleveland-square				33
Pomona-street, Brownlow-hill		i	İ	18
Pontack-lane, Christian-street	44	- 1	į	66
Portland-place, Bennett-street		-	1	161
Pothouse-lane, Duke-street	356		1	46
Primrose-hill, Fontenoy-street	571			**
Prussia-street, Old Hall-street	298	-	1	50
Queen Anne-street, St. Anne-street	193		1	411
" square, Great Charlotte-street	38	-		29
Ranelagh-place	920		291	
" street	788	i		
Renshaw-street		374		
Rigby-street, Oldhall-street	694			365
Robert-street North, Great Howard-street	2200			
Roe-alley		1		68
" street, Murray-street	400	İ		150
Rose-street, Roe-street	46	1		$\begin{array}{c} 152 \\ 40 \end{array}$
Runcorn-street, Hurst-street	63			40
	00	1		
Salthouse-lane, Wapping	198		1	35
Sand-street, Carlton-street	296			105
Sandon-street, Falkner-square	702	680	163	
Sawney Pope-street, Marybone	1231			
School-lane, Paradise-street	2054		178	
Scotland-road	/			159
Corried forward	0000*		10.00	0.01.50
Carried forward	.90305	10568	10478	36159

	Sets Vice Boulders	Macadam Vice Sets or	Caithness, Welsh,	4 Yorkshire Flags.
	Macadam.	Boulders.	Irish Flags	
Carried forward		10568	10478	36159
Seddon-street, Cleveland-square	453 3007	690		277
Shaw's-alley, Mersey-street	586	000		
,, brow	3368			15
Sidney-street, Hotham-street	2033	ı		177
Smithfield-street, Tithebarn-street	242			
Soho-square	2691			297
,, street	2031		60	
Sparling-street, Park-lane	2377			
Spellow-place, Union-street	1138			$\frac{98}{269}$
Sprainger-street, Great Howard-street Springfield, St. Anne-street	139		192	209
St. Andrew-street, Brownlow-hill	2116			212
" George's-hall Esplanade			112	155
"James'-place, St. James'-street "James'-street			640	27
" Luke's-place	79			
Stone-street, Great Howard-street	1028			140
Sugnall-street, Myrtle street	1131			148
Sun-street, Elizabeth-street	1101			74
m.lltust Dadalas	1551			
Tabley-street, Park-lane Taliesen-street, Scotland-road	1551			790
Tatlock-street, Vauxhall-road				57
Tessera-place, Atkinson-street				90
Tomkinson-place			1	62 60
Trinity-place, Wilton-street	139			00
Trowbridge-street, Brownlow-hill	1189			
Upper Canning-street		274	į	
" Dawson-street	352	~	ŀ	
" Duke-street	0510			$\frac{44}{490}$
,, Frederick-street	2519	353		471
" Milk-street	929			
,, Parliament-street	-	.	300	10
, Pitt-street	1041			$\begin{array}{c} 10 \\ 206 \end{array}$
,, Williams-street	1112			~00
77 1 11 1	0000			7704
Vauxhall-roadVillars-street	8663			$\frac{1164}{22}$
Vine-street	54	i		338
Wlt storet Mannt Dlaggent				~1
Walnut-street, Mount Pleasant	10020			71
Warren-street, Hawke-street	200,00			29
Washington-street, Great George-street	71			140
Waterloo-place, Church-street	ł			$\begin{array}{c} 12 \\ 229 \end{array}$
Williams-street	1752			300
West side Canning Dock	590		1	18
" Queen's Dock	1302			
Brought forward	242027	11885	11782	42511
TYLORD TOT HATALLELLE TO THE				

E AND MENTALLS	1	2	3	4
	Set Vice Boulders and Macadam.	Macadam Vice Sets or Boulders.	Caithness, Welsh, 'r Irish Flags	Yorkshire Flags.
Brought forward Westmoreland-place, Scotland-road	242027	11885	11782	42511 106
Whitley-street, Great Howard-street	435			200
Wilbraham-street, Scotland-road	1		!	924
William-street, Dale-street				100
", Henry-street				268
Williamson-square	1742			
, street	669			16
Wolstenholme-square	892			82
Wood-street	1398			12
Woodstock-street	677			
York-street				151
Total	247840	11885	11782	44170

### KIRKDALE.

	4.			
	Sets Vice Boulders and M cadam.	2 Macadam Vice Sets or Boulders.	Caithness, Welsh, or Irish Flag-	4 Yorkshin Flags.
Back Boundary street ,, Stanley-crescent Bankfield-street, Derby-road Barlow-street Brunswick-place, Derby-road				$   \begin{array}{r}     40 \\     40 \\     40 \\     40 \\     765   \end{array} $
Castle-street, Kirkdale-road. Claremont-terrace. Clyde-street, Derby-road	5022		60	$405 \\ 20 \\ 42$
Derby-road			30	700
Fulford-street				54
Gore-street North, Stanley-roadGreat Homer-street	520	300		$647 \\ 129$
" Mersey-street	133	788		1236
Johnson-street, King-street				45
King-street, Castle-street	79		109	358
Lancaster-street, Stanley-road				$\begin{array}{c} 120 \\ 40 \end{array}$
Major-street, Stanley-road Mersey-street East Milford-street. Morley-street, Kirkdale-road	47			170 30 130 296
Rake-lane, Vauxhall-road	3323 140			70 106 90
Salop-street, Walton-road	1125			880 81 220
Victoria-road	3397 23			315
Total	13809	1088	199	7109
EVERTON	•			
Aber-street, West Derby-road Albert-street, William Henry-street Alma-street Anderson-street Anthony-street				1080 35 382 15 487 319
Atherton-street, Netherfield-road North				2318
Carried forward			1	2010

·	Sets Vice Boulders and Macadam.	Macadam Vice Sets or Bou ders.	3 Caithness, Welsh, or Irish Flags	4 Yorkshire Flags.
Brought forward				2318
Aughton-street				100
Back Field-street				229
" Roscommon-street				259
" Strickland-street				240
Barwise-street		105		000
Beacon-lane, Church-street				$\frac{260}{704}$
Bethesda-street, Northumberland-terrace				188
Beckerstaffe-street, Soho-street			}	12
Breck-place, Breck-road				20
,, road	1724	7228		936
Breckfield-road North Buckingham-street				10 234
Bute-street	50			598
				000
Caird-street				28
Calmet-street				178
China-street				345 385
Cicero-terrace, Patmos-street				161
Clifton-street				126
Conway-street				125
Cornwall-street				195
Cresswell-street				32
Dover-street, Portland-place				30
Duke-street, Great Homer-street				330
Duke's-road	1			131
The state of the s				202
Earl-street, Great Homer-street Edinburgh-street				286 112
Elias-street				315
Ellison-street				20
Everton-crescent	20			353
" road	60		817	945
" terrace				10
Field-street				275
Gadsby-street				72
Gleave-street				77
Gordon-street				60
Great Homer-street	3349			1572
Greenside, Brunswick-road				38
Greenwood-street, Thomson-street				34
Higham-street				81
Hill-street			ļ	118
Hodson-place, Everton Village				115
Howarth-street, Beresford-street				190
Howe-street				926 68
Hygeia-street, west Derby-road				85
Iliad-street, Prince Fdwin-street				220
India-street, Netherfield-road				71
Carried frward	5203	7333	817	14217

·	Sets Vice Boulders and Macadam.	M cadam Vice S ts or Boulders.	3 Caithness, Welsh, or Irish Flags	4 Yorkshire Flags.
Brought forward	5203	7333	817	14217
Johnson-street, Roscommon-street				532
Kermode-street	5			115 34 509
Luther-street				1095
Melbourne-street Mellor-street, Rose-vale Mere-lane, Church-street Mill-road, Everton-road	20 17	1		67 140
Neil-street, Northumberland-terrace Netherfield-road, North ,, South Northumberland-terrace Ogwen-street	)			186 971 94 961
Portland-place, Roscommon-street Priory-mount, Church-street ,, road, St. George's-hill	52		5	377 38 146
Reynolds-street, Hygeia-street Rokeby-street Roscommon-street Rose-vale Rupert-street, Mill-road	21 40			98 969 517 34
Salisbury-street Seacombe-street Severn-street Severs-street		1000		1049 490 146 784
Seville-street, Netherfield-road North Shaw-street. Sleeper's-hill Spencer-street, Everton-road St. Domingo-road Steer-street, Spencer-street	3200	2655		195 600 2160 26 227 165
Thomson-street				416
Upper Beau-street	47			974
Victoria-street				1093
Watmough-street, Everton-crescent Wentworth-street, Church-street Westbourne-street West Derby-road Whitefield-lane, Breck-road , road, Breckfield-road	2763		558	315 392 40 1175 257 60
Total	11439	10988	1375	31754

	1 Sets Vice Boulders and Macadam.	2 Macadam Vice Sets or Boulders.	3 Caithness, Welsh, or Irish Flags.	4 Yorkshir Flags.
Brought forward	11439	10988	1375	31754 160 24
Total	11439	10988	1375	31938
WEST DERB	Y.			
Aigburth-street Albert-street Alice-street Alice-street Arrow-street Ashley-street Ash-street Back Chatham-place , Coslett-street , Erskine-street , High-street , Myers-street Bamber-street Barton-lane , street Beech-street Botanic-view Brunswick-road Butler-street Chalmers-street Chatsworth-street	1652		022 112	662 394 164 117 250 286 36 6153 224 72 1268 145 104 2190 185 296
Clarendon-street Cobden-street Coddington-street Corlett-street Cottenham-street Croft-street, Low-hill , Windsor. Crown-street Dalton-street Denman-street Derby-place , street Dinorben-street Duke-street North , South		912	839	102 131 66 323 575 157 264 238 626 361 34 608 296 653
Edge-lane " mount Ellesmere-street. Elm-grove Elm-street Epworth-street				1419 246 168 669 209

Carried forwar .....

	1 Sets Vice Boulders and Macadam.	2 Macadam Vice Sets or Boulders.	3 Caithness, Welsh, or Irish Flags.	4 Yorkshire Flags.
Brought forward	1652 160	912	1995	16569 740
Falkner-street	2186			67
Garden-street Gerald-street Gloucester-street Gregson-street				336 243 146 272
Harbord-street Harding-street High-street Holborn-street Holden-street Holford-street. Hop-street				748 82 1170 108 477 192 132 120
Irvine-street				12
Kensington Kinder-street King-street Knight-street				1211 194 84 112
Lea-street Linden-street Lord-street Lovat-street Low-hill Lowndes-street	221			220 214 2444 122 95 182
Macauley-street Malt-street Marsden-street Moira-street Mount Vernon , street Myers-street				58 109 143 778 264 402 308
North-view				174
Oliver-street Oswald-street Oxford-street East.				746 633 341
Paddington Palmerston-street Patterson-street Pine-grove Plan-street Pollock-street Portwood-street Prescot-street Prospect-street				55 31 22 264 527 22 404 424 856
Queen-street				270
Carried forward	4219	912	1995	33123

	Sets Vice Boulders and Macadam.	Macadam Vice Sets or Boulders.	Caithness Welsh, or Irish Flags	4 Yorkshire Flags.
Brought forward	4219	912	1995	33123
Rodgers-street		7		100 182
Sandon-street Sidney-place Smithdown-lane Spekeland-street Speke-street Stancliffe-street Swan-street	1566		63	170 623 687 30 154 84 176
Talbot-street				502 102
Upper Parliament-street				284
Walker-street Waterloo-place Wavertree-road Weightman-street West Derby-street William-street	112			78 36 295 122 136 250
Total	5897	2057	912	37134
Aberdeen-street	180			86
Bedford-street Bell-street Berkley-street Blair-street Brancker-street Brenton-street Brighton-street	121 2591 300 507	120		99 121 2514 240 253 840 87 30 30
Bedford-street Bell-street Berkley-street Blair-street Brancker-street Brenton-street	2591 300	120		121 2514 240 253 340 37 30

	Sets Vice Boulders and Macadam.	Macdam Vice Sets or Boulders.	Caithness, Welsh, or Irish Flags	Yorkshire Flags.
Brought forward	5563	120		8946
Fairview-place				456
Fisher-street	300			240
Fletcher-street				38
George-street				672
Gibson-street				234
Gore-street	743			743
Grafton-street	1572			313
				0.0
Hampton-street				33 738
Hawkston-street Heath-street		232		738
High Park-street		202	964	4344
ilight faik-street			002	TOIL
John-street	490			647
Jones-street			1	484
Llanwrst-street				60
Lorton-street	0400			372
Lower Harrington-street	9400			$\begin{array}{c} 698 \\ 64 \end{array}$
Lucy-street			ļ	0.4
Maddox-street	88			55
Mann-street		63		
Miles-street.				984
Mill-street	9526			3464
77 .7			248	715
North-street		i	240	713
Park-road	279			1429
Peel-street				57
Prince William-street	804			464
Rhyl-street	~1			25
Richard-place	71			59 67
Rowland-street	1			٠,
Smithdown-lane	1976			72
Stanhope-street	10.0	144		
Sussex-street	1279	1		418
Threlfall-street	ĺ			414
	1181			991
Upper Harrington-street	2460	498		1845
Derliement street	~100	230	1	158
,, Park-street			1	611
" Stanhope-street		I		163
,, Windsor				670
" Warwick-street			1	66
Warwick-street	1911	İ	}	1461
Whitfield-street				25
Windsor-street	2625	1365	}	$\frac{1493}{1680}$
Woolfe-street				1000

TABLE No. 5.

LISTS OF NEW STREETS IN THE BOROUGH PAVED, WITH A VIEW TO ADOPTION, BY CONTRACT UNDER THE HEALTH COMMITTEE.

	LIV	ERPOOL.
Names of Streets.	length in lards.	Remarks.
Back Little Canning-street	45	Little Canning-street to Southern extremity.
" Hope-street	64	Blackburn-place to Back Canning-street.
", ", place	88	Pilgrim-street to Eastern extremity.
and East of Bedford-st.	156	West-end of No. 35, Egerton-street, to East end of No. 79.
" Egerton-street North ) and Westof Bedford-st.	122	(West-end of No. 1, Egerton-street, te East end of No. 35.
" Egerton-street South) and East of Bedford-st.	125	West-end of No. 2, Egerton-street, to East end of No. 32.
" Vine street	178	Walnut street to Vine-street.
Barmouth-street	128	Boundary-street to Athol-street.
Beacon-street	114	Blackstone-street to ,, ,,
Benledi street	141	Scotland-road to Western extremity.
Catherine-street	131	Myrtle-street to Falkner-street.
Darwen-street	33	Denbigh-street to Bentinck-street.
Denbigh-street		Idris-street to East-side of L. & Y. Railway.
Glegg-street	27	Love-lane to Warehouse 5 yards West of dit
Hankin-street	245	Latimer-street to Gore-street North.
Hedley-street	131	Boundary-street to Athol-street.
Houlgrave-street	140	11 11 11
Idris-street	. 103	Athol-street to Southern extremity.
Little Canning		Bedford-street South to Catherine-street.
" Huskisson-street		, , , , Gandon-street.
Pilgrim-street		Pilgrim-street to Eastern extremity.
Lincoln-street		Shadwell-street to Beacon street,
Love-lane		Stone-street to North-side of Snerwood-street
Louis-street	. 231	Scotland-road to Great Homer-street.
Menai-street		Boundary-street to Athol-street.
Millard-street		Houlgrave street to Steel-street.
Milford-street	. 82	Boundary-street to Great Howard-street.
Newport-street	. 104	,, ,, to Townshend-street.
Neville-street	. 50	Houlgrave-street to Steel-street.
Oldham-place	. 129	Back Renshaw-street to Roscoe-street.
Paget-street	. 119	Boundary-street to Athol-street.
" "	1	Denbigh-street to Bentinck-street.
Raglan-street	. 34	Idris-street to L. and Y. Railway.
Shadwell-street	. 115	Boundary-street to Athol-street.
Sherwood-street		Love-lane to West-side of L. and Y. Ruilwa

Names of Streets.	Length in Yards.	Remarks.
Brought forward Slate-street Steel-street Sycamore-street	3538 18 132 177	Love-lane to West-side of L. and Y. Railway. Boundary-street to Athol-street. Almond-street to Bloom-street.
, , ,		Bloom-street to Western extremity.
Taliesin-street	234 102	Scotland-road to Great Homer-street. Latimer-street to Eastern extremity.
Townshend-street	88 72	Boundary-street to Great Howard-street. Sugnal-street to East-end of No. 57.
, William-street	43	Love-lane to West-side of L. and Y. Railway.
Walmsley-street	121	Boundary-street to Athol-street.
Total	4525	= 2 miles 1005 lineal yards.
7 1 0 1		KDALE.
Back Castle-street, Stanley-crescent	$\frac{88}{151}$	Morley-street to Castle-street. Bankfield-street to Leekworth-street.
Barlow-street	182	Barlow-lane to Elizabeth-street.
Burton-street	89	Townshend-street to Luton-street.
Bury-street	85	",
Elizabeth-street	47	Bootle-lane to Barlow-street.
Grundy-street	243	{ Victoria-road to West-side of Lancashire and Yorkshire Railway.
Johnson-street	284	Walton-road to Walton-lane.
Leekworth-street Luton-street	80 163 •	Derby-road to Stanley-street. Boundary-street to East-side of No. 40.
Milford-street	155	Boundary-street to East-side of No. 20.
Smith-street	113	Back Great Mersey-street to Whittle-street.
Session-road	200	From South-side of No. 58 to entrance gate
Stanley-street	113	to Session-house. Brunswick-place to Leekworth-street.
Thomaston-street	246	Great Homer-street to Netherfield-road North.
Townshend-street	123	Boundary-street to Bury-street.
Trent-street	87	Townshend-street to Luton-street.
,	2452	= 1 mile 692 lineal yards.
		ERTON.
Abram-street	28	28 yards South of Rose-vale.
Anderson street	$\frac{245}{261}$	Westbourne-street to Duckworth-street.
Anderson-street	$\frac{201}{151}$	Great Homer-street to Netherfield-road North. Johnson-street to Mellor-street.
Atherton-street	230	St. Domingo-road to Netherfield-road North.
Audley-street	151	SEast-side of Margaret-street to East-side of
Aughton-street	271	Queen's-road Great Homer-street to Netherfield-road North.
Back Canterbury-street	128	Church-street Soho to Carver-street.
,, Field-street	148	William Henry-street to Barwise street.
" Guilford street	170	Plumpton street to Edward street.
" Pyramid-street	63	Havelock-street to Pyramid-street.
Barwise-street	127	Salisbury-street to Rokeby-street.
Carried forward	1973	
		•

Names of Streets.	Length in Yards.	Remarks.
Brought forward	1973	
Beresford-street	56	Cornwall street to South-side of No. 47.
Belgrave-terrace	- 66	Audley-street to Spencer-street.
Bethesda-street	46	Northumberland-terrace to Cicero-terrace.
Breck-place	43	Breck-road to Southern extremity.
Bright-street	122	Everton-road to Gregson-street.
Brunel-street	179	Breck-road to Whitefield-lane.
Blyth-street	81	" to Southern extremity.
Carson-street	18	Cornwall-street to North-side of No. 8.
Canton-street	110	Everton-road to Necropolis Wall.
China-street	279	Netherfield-road South to Beresford-street.
Clifton-street	28	Sheridan-street to South-side of No. 26.
Calmet-street	48	Northumberland-terrace to Cicero-terrace.
Cicero-terrace	114	Patmos-street to Southern extremity.
Clegg-street	123	Prince Edwin-street to Northern extremity.
Cobden-street	153	Everton-road to Napier-street.
College-street South	100	Shaw-street to Greenside.
" North	165	" to Westbourne-street.
Cornwa'l-street	316	Netherfield-road South to Clifton-street.
Coronation-street	46	Salisbury-street to Haigh-street.
Cresswell-street	290	Everton-road to Margaret-street.
Dawbar street	126	Boundary-lane to Reynolds-street.
Dawber-street	205	
Dover-street	203	Portland-place to Johnson-street.
Edwards-street	35	35 yards South of Atherton-street.
Edward-street	127	Everton-road to Radcliffe-street.
Ellison-street	290	Great Homer-street to Netherfield-road North.
Ewbank-street	69	Northumberland-terrace to Back Pyramid-st.
Exmouth-street	139	Plumpton-street to Guilford-street.
Garden-lane	144	Prince Edwin lane to Everton-brow.
Gleave-street	115	Everton-road to Rupert-street.
Gordon-street	333	Great Homer-street to Netherfield-road North.
Gregson-street	414	Brunswick-road to Eastbourne-street.
Greenwood-street	210	Dawber-street to Southern extremity.
Guilford-street	177	Plumpton-street to Edward-street.
Havelock-street	156	Netherfield-road North to Northumberland-ter.
Haworth-street	65	Greenwood-street to Reynolds street.
Higham-street	16	Cornwall-street to South-side of No. 6.
Hill-street	61	China-street to North-side of No. 13.
Howe-street	313	Great Homer-street to Netherfield-road North.
Hughes-street	167	West Derby-road to North-side of No. 52.
Iliad-street	138	Prince Edwin-street to Sherwood-street.
John-street	33	Radcliffe-street to Gregson-street.
Kermode-street	15	China-street to South-side of No. 11.
Kirby-street	154	William Henry-street to Church-street, Soho.
Leach Hall-street	28	Gordon-street to Conway-street.
Luther-street	298	Great Homer-street to Netherfield-road North.
Mackenzie-street	160	Breck-road to Newlands-street.
McGill-street	30	Conway-street to Gordon-street.
Melbourne-street	237	Netherfield-road North to St. Domingo-road.
Mill-road	157	Kilshaw-street to East-end of No. 145.
Napier-street	114	Cobden-street to Western extremity.
Neil-street	50	Northun berland-terrace to Cicero-terrace.
Newlands-street	106	Breck-road to Mackenzie-street.
Northumberland terrace	162	York-terrace to South-side of No. 89.
Nottingham-street	51	Johnson-street to West-end of Court.
	9251	
Carried forward	8201	

Names of Streets.	Length n Yards.	Remarks.
Brought forward	9251	
Patmos-street	65	Northumberland-terrace to Duke's-road.
Plumpton-street	215	Everton road to Eastbourne-street.
Pyramid-street	69	Northumberland-terrace to Back Pyramid-st.
Queen's-road	321	Breck-road to Whitefield-lane.
,,)	021	(Audley-street to "
Radcliffe-street	420	Brunswick-road to Eastbourne-street.
Reynolds-street	39	Dawber-street to South-side of No. 16.
Richard-street	32	Gregson-street to Western extremity.
Richmond-terrace	350	Breck-road to Whitefield-lane.
Rose-vale	161	Johnson-street to Netherfield-road North
,,	201	Portland-place to Johnson-street.
Rupert-street	23	Canton-street to Passage 23 yards North.
,,	59	∫ Mill-road to Passage 23 yards North of Can-
	00	ton-street.
Severs-street	189	Boundary-lane to Hygeia-street.
Sanderson-street	54	Duke-street to Tarlton-street.
Severn-street	103	St Domingo road to Beacon-lane.
Seville-street	72	Northumberland-terrace to Duke's-road.
Strawberry-bank	30	Thomson-street to Western extremity.
Tarlton-street	362	Great Homer-street to Netherfield-road North
Thomson street	112	Greenwood-street to Sever-street.
Upper Beau-street	85	Garden-lane to Watmouth-street.
Victoria-street	313	Great Homer-street to Sanderson-street.
Washington street	157	Church-street to Fast-end of No. 41.
Westbourne-street	310	Eastbourne-street to Greenside.
Webster-street	75	Greenwood-street to Reynolds-street.
Wentworth-street	152	Church street to Eastern extremity.
Whitefield-terrace	110	Whitefield-lane to Dawber-street.
Willmott-street	85	Gregson-street to Guilford-street.
Woodville terrace	344	Breck-road to Northern extremity.
Wye-street	117	St Domingo-road to Beacon-lane.
York-terrace	250	" to Netherfield-road North.
	14120	= 8 miles 40 lineal yards.
	WES	Γ DERBY.
Albert street	115	Paddington to Southern extremity.
Alice-street	101	to Elm-grove.
Ashley-street	63	Erskine-street to Prospect-street.
Back Bolton-street	52	Gloncester-street to High-street.
" Erskine-street	40	Gerald-street to Talbot-street.
" High-street		High-street to Southern extremity.
Beech-street		Kensington to Edge-lane.
Barton-street	59	Harding-street to Eastern extremity.
_ ,, lane	72	Barton-street to Malt-street.
Belgrave-street	155	Prospect-street to Oswald-street.
Blucher-steet	162	Grenfield to Clarence-street.
Bolton-street	79	Mason-street to High-street.
Chatsworth-street		Footwalk, Smithdown-lane to Sside of R'wa
Cobden-street	56	Lowndes-street to Sandon-street.
		130 1300 State to Constant State of

Name of Streets.	Length in Yards.	Remarks.
Brought forward	1573	
Codrington-street	52	Epworth-street to Shepherd-street.
Corlett-street	115	Falkner-street to Malt-street.
Cottenham-street	217	Kensington to Love-lane.
Croft-street	84 20	Smithdown-lane to Upper Parliament-street. Shepherd-street to Croft-street.
,, ,,	20	onephera-street to oron-street.
Denman-street	105	Kensington to North-side of No. 35.
Derby-street	156	Wavertree-road to Water-street.
,, place Dinorben-street	$\begin{array}{c} 25 \\ 139 \end{array}$	Derby-street to Northern extremity. Upper Parliament-street to Linden-street.
Edge-mount	70	Paddington to Elm-grove.
Ellesmore-street	57	Mount Vernon-street to Cobden-street.
Elm-grove	162	Smithdown-lane to Edge-mount.
Garden-street	102	" " to Albert-street.
Gerald-street	138	Brunswick-road to Erskine-street.
Gloucester-street	55	Mason-street to High-street.
Harbord-street		Footwalks, Lord-street to Chatsworth-street.
Halford-street	86	Duckworth-street to Gregson-street.
Holden-street	237	Upper Parliament-street to Falkner-treet.
Hop-street	40	Malt-street to Northern extremity.
Hutchinson-street	70	Baker-street to Knight-street.
Kinder-street	70	Gregson-street to Duckworth-street.
Lea-street	52	Manfred-street to Ashley-street.
Linden-street	81	Oliver-street to Dinorben-street.
Lowndes-street	77	Mount Vernon-street to Fairclough-lane.
Malt street	44	Corlett-street to Barton-street.
Manfred-street	70	Prospect-street to Erskine-street.
Oliver-street	232	Upper Parliament-street to Corlett-street
Oswald-street	194	Chapel-place to Low-hill.
Pine-grove	130	Crown-street to Dinorben-street.
Plan-street	95	Brunswick-road to Oswald-street.
Portwood-street	118	Upper Parliament-street to Smithdown-lane.
Prospect-street	222	Moria-street to Harper-street.
Roger-street	37	Pine-grove to Linden-street.
Sandon-street	58	Mount Vernon-street to Cobden-street.
Talbot-street	170	Brunswick-road to Erskine-street.
William-street	63	Fairclough-lane to Dalton-street.
	5216	=2 miles 1696 lineal yards.
	TOXTE	ETH PARK.
Aberdeen-street	153	Park-road to South-street.
Berkeley-street	189	Upper Warwick-street to Upper Hill-street.
Brenton-street	117	Digby-street to East-end of No. 34.
Calvin-street	119	Berkeley-street to Windsor-street.
Carried forward	578	

Names of Streets.	Length in Yards.	Remarks.
Brought forward Clive-street Collins-street Cumming-street	578 120 153 155	Park-street to Ann-street. Park-road to Melville-street.
Digby-street	207	High Park-street to South-street.
George's-street	188	Park-road to Mill-street.
Haliburton-street	152	,, to Melville-street.
Melville-street	170	High Park-street to South-street.
Rowland-street	43	Miles-street to Threlfall-street.
Threlfall-street	163	Peel-street to Whitfield-street.
Upper Park-street	106 108	Park-road to West side of No. 34. Windsor-street to Berkeley-street.
Victoria-street	38	Embledon-street to Eastern extremity.
	2161	= 1 mile 421 lineal yards.

TABLE No. 6.

# LIST OF STREETS PAVED, WITH A VIEW TO ADOPTION, BY THE HEALTH COMMITTEE'S WORKMEN.

	WEST	DERBY.
Names of Streets.	Length in Yards.	Remarks.
Dalton-street	45	West Derby-street to Stancliffe-street. Fairclough-lane to Dalton-street. Stancliffe-street to Northern extremity.
	173	Lineal yards.

# STREETS PAVED, WITH A VIEW TO ADOPTION, BY THE HEALTH COMMITTEE'S WORKMEN.

TOXTETH PARK.				
Name of Streets.	Length in Yards,	Remarks.		
Clevedon-street	248	{ Park-road to Miles-street, and Hawkstone; street to Rodney-street. Cleveland-street to South-street.		
Elton-street		Cleveland-street to South-street.		
Exchange-street	76	19 19		
Fairview-place	177	Park-road to Miles-street.		
Hawkstone-street	75	Clevedon-street to South-street.		
Miles-street	192	Whitfield-street to South-street.		
	843	Lineal yards.		

#### TABLE No. 7. LEVELS SUPPLIED.

Names of Streets.	No. of Applica- tions for Levels,	Names of Streets.	No. Applitions Leve
Ascor-street	3	Hatton-garden	1
Athol-street	3	Hor wood-street	1
Boundary-street	1	Houlgrave-street	1
Brick-street	1	Huskisson-street	2
Berry-street	1	Latimer-street	]
Back Chapel-street	1	Lime-street	
,, Hope-street	1	Molyneaux-street	
,, Peach-street	1	Neptune-street	
Cazneau-street	1	Neville-street	1
Clare-street	1	Peach-street	
Craumer street	1	Steel-street	1 5
Cross-street	i i	Tindal-street	
Dale-street	î	Tithebarn-street	
Dover-street	î	Walmsley-street	
Exchange-street East	i		
	i	Water-street	
Flint-street	i	Wood-street	
	1	wood-street	
Harford-lane			
	KIRKI	OALE.	
Burton-street	1	Rake-lane	
Bury-street	1	Redfern-street	
Derby-road	1	Salop-street	
Errington-street	1	Spellow-lane	
Grundy-street	1	Tetlow-street	١.
Johnston-street	1	Thomaston-street	
Luton-grove	1	Townsend-street	
" street	1 1	Trent street	l .
Milford-street	2	Walton-road	
	EVER'	TON.	
Adelaide-street	]	Gregson-street	
Anderson-street	1 1	Guilford-street	
Anthony-street	1	Hughes-street	
Aughton-street	1	Johnston-street	
Breck-place	2	Luther-street	
Breckfield road South	1	Mere-lane	
Bright-street	ī	Netherfield-road	
Buckingham-street	1	Phythian-street	
Canton-street	î	Plumpton-street	1
Clarence-street	î	Priory-grove	1
Cresswell-street	î	Radcliffe-street	
Dover-street	i	Rupert-street	
Eastbourne-street	4	St. Domingo-lane	
Edward-street	1	Seacombe-street	1 :
	1		
Elias-street	2	Upper Beau-street	
Ellison-street		Washington-street	
Ellenborough-street Exmouth-street	3	Wentworth-street	3
			1 2
Gordon-street	i	Woodville-terrace	

	No. of		No. o
Names of Streets	Applica- tions for Levels.	Names of Streets.	Applications f
Angela-street	1	Lord-street	2
Arrow-street	1 1	Lovat-street	1
Ash-street	1 7 1	Macauley-street	3
Botanic-street	1 1	Oxford-street East	2
Butler-street	1 7 11	Owen-street	1
Chalmers-street	1 . 11	Packington-street	2
Chatsworth-street	1 1	Palmerston-street	1
Clarendon-street	i	Queen-street	_
Clarence-street	3	St. Arnaud-street	1
Dee-street		Smithdown-lane	1
Edge-lane	1 . 1	Sophia-street	2
Every-street	I - H	Spekelands-street	
Forbes-street	1 . 11	Squires-street	2
Harbord-street	1 11	Troughton-street	3
Helena-street	1	Wavertree-road	1
Holt-street		Walpole-street	4
King street	1	West Derby-road	1
Lissant-street	5		
TO	XTETE	I PARK.	
Beresford-road	2	Greaves-street	2
Berkeley-street	2	Haliburton-street	1
Brenton-street	2	Larrock-bank	1
Calvin-street	1 1	Mill-street	1
Caple-street		Northumberland-street	1
Collins-street		Park-road	ī
Conning-street		Rowland-street	1
Cordon-street		South-street	2
Cumming-street		Thornton-place	2
Denton-street		Upper Hill-street	1
Digby-street		Wellington-road	1
Egerton-street		Whitfield-street	1
George-street			
· LIV	VERPOC	)L.—1857.	
Aintree-street	2	Latimer-street	1
Ascot-street	3	Louis-street	ī
Berry-street	1	Mould-street	2
Birkett-street	î	Newsham-street	1
Bold-street	ī	Orry-street	ī
Canterbury-street	ī	Queen Anne-street	ĩ
Dalrymple-street	- 1	Scotland-road	2
Doncaster-street	1 = 1	Taliesen-street	ĩ
Epsom-street	4	Taylor-street	4
	2	Westmoreland-street	î
Falkner-street		William Moult-street	ī
Falkner-street	1		_
Falkner-street Hankin-street			
Hankin-street	KIRKD	PALE.	
Hankin-street Castle-street	KIRKD	OALE.	1
Hankin-street  Castle-street Christopher-street.	KIRKD	ALE.  Luton-grove	1
Hankin-street  Castle-street Christopher-street Croston-street	KIRKD	Luton-grove	1 1
Hankin-street  Castle-street Christopher-street. Croston-street Dingle-lane	KIRKD	ALE.  Luton-grove Milford-street. Nursery-street River-view	1 1 1
Hankin-street  Castle-street Christopher-street Croston-street Dingle-lane Douglas-street	1	Luton-grove	1 1 1 1
Hankin-street  Castle-street Christopher-street Croston-street Dingle-lane Douglas-street Great Homer-street	KIRKD  1 1 1 1 1 2 1	Luton-grove	1 1 1 1
Hankin-street  Castle-street Christopher-street Croston-street Dingle-lane Douglas-street	KIRKD  1	Luton-grove	1 1 1 1

Names of Streets.	No. of Applica- tions for Levels	Names of Streets.	No. of Applica tions fo Levels.
Adelaide-street	1	Holford-street	3
Anthony-street	3	Howe-street	1
Atherton-street	3	Hughes-street	2
Audley-street	1	Iliad-street	4
Back Canterbury-street	1	Johnson-street	2
" College-street	1	Luther-street	1
" Field-street	1	Melbourne-street	1
,, Salisbury-street	1	Netherfield-road	5
Belgrave-terrace	1 1	Nicholson-street	2
Beresford-street	i	Orient-street	1
Canton-street	2	Poplar-street	2
Curson street	1	Plumpton-street	2
Carson-street	î	Prince Edwin-lane	1
Church-street	1	Priory-grove	1
Soho	i	Queen's-road	1
" Soho Clifton-street	ī	Rokeby-street	2
Clegg-street	2	Rose-vale	1
College-street North	î	St. Domingo-road	3
Cornwall-street	î	sackville-street	5
Dover-street	i	Showler street	2
Duckworth-street	i	Sheridan-street	1
Everton-crescent	i	Spencer-street	
Exmouth-street	2	Tynemouth-street	1
Field-street	2	Whitefield-lane	1 1
Great Homer-street	ĩ	william Hanny street	1
Gordon-street	2	William Henry-street	1 2
Gregson-street	ĩ	York-terrace	1
Guildford-street	î	Street (Breckfield-road North, op-	1
Havelock-street	2	opposite St. Domingo-street)	
Hill-street	ĩ	opposite st. Domingo-street)	1
	VEST :	DERBY.	<u>'</u>
Back Myers-street	1 1	Mount Vernon	1
Burns-street	i	Pollock-street	1
Hutchinson-street	i	Sophia-street	î
Lissant-street	1	Spekelands-street	. 1
Lovat-street	2	West Derby-road	i
	XTET	H PARK.	-
Aberdeen-street	1 1	Melville-street	2
Arthur-street	1	Menzie-street	1
Caple-street	4	Mill-street	. 3
Collins-street	1 1	North-street	. 1
Denton-street	1	Park-road	. 2
Digby-street		South Hill-road	. 1
Egerton-street		,, street	1
Haliburton-street		Threlfall-street	1
Hawkstone-street	1	Wellington-road	2
High Park-street		Whitfield-street	. 1
Malta-street		OT 1050	!
		OL.—1858.	
Aintree-street	1 1	Benledi-street	$  \frac{1}{2}$
Athol-street	1 1	Canterbury-street	
Back Canning-street		Caradoc-street	1
Bangor-street	1	Charlotte-place	

Names of Streets.	No. of Applica- tions for Levels.	Names of Streets.	No o Applications for Levels
Coopers-row	1	Hutton-street	2
Cranmer-street	2	Lithotomer-street	ı î
Crompton street	ı î	Molyneaux-street	ı î
Epsom-street	ī	Rathbone-street	1
Great Homer-street	ı î ll	Rooney-street	ī
Hankin-street	i II	Slade-street	i
Hook-street	i I	Taylor-street	3
Hopwood-street	î	William Moult-street	
Huskisson-street	2	Transit Moute-Street	
1	KIRKI	PALE.	
Brunswick-place	1 1	Johnson-street	1
Derby-road	ī	Luton-grove	î
Douglas-street	ī	Salop-street	î
Errington-street	î	Thomaston-street	4
Great Homer-street	î	Walton-road	1
	EVER'		
Albion-street	1	Hughes-street	1
Amelia-street	2	Jasmine-street	1
Anderson-street	i i	Jenkinson-street	1
Anthony-street	2	John-street	1
Atherton-street	2	Johnson-street	1
Audley-street	1	Kermode street	1
Back Canterbury-street	1	Manor-grove	1
" John-street	2	Margaret-street	2
Back Pyramid-street	1	Mill-road	1
Barnes-street	1	Moss-street	2
Beacon-lane	1	Netherfield-road	2
Beresford-street	2	Newlands-street	1
Bethesda-street	2	Northumberland-terrace	3
Breckfield-road South	1	Osborne-grove	1
Breck-road	2	Patmos-street	4
" grove	1	Potter-street	1
Bright-street	ĩ	Priory-grove	ī
Buckingham-street	1	" mount	2
Burleigh-road, North	1	, road	1
Calmet street	1	Pyramid-street	1
Carson-street	î	Queen's-road	3
China-street	2	Radcliffe-street	ĭ
Church-street	ĩ	Reservoir-street	ĩ
,, Soho	î	Richmond-grove	î
Cicero-terrace	î	Rokeby-street	2
Clifton-street.	î	Rupert-street	2
Cornwall-street	4	Ruth-street	2
Elias-street	ī	St. Chrysostom's-street	1
Everton-valley	2	Sheridan-street	1
Ewbank-street	1	Spencer-street	6
Exmouth-street	ī	The Willows	1
Gadsby-street	3	Tynemouth-street	1
Gleave-street	1	Wentworth-street	1
Gregson-street	1	Whitefield-lane	1
Hill-street	1	Woodville-terrace	1
Howe-street	1	York-terrace	4
, W	VEST D	ERBY.	-
Angela-street	1	Back King-street	1
	î II		1

Names of Streets.	No. of Applica- tions for Levels	Names of Streets.	No. of Applica- tions for Levels.
Chatsworth-street	1	St. Arnaud-street	1
Clarence-street	î	Spekelands-street	î
Holden-street	2	Squires-street	î
Nelson-place	ĩ	Stancliffe-street	î
Oliver-street	i	Talford-street	i i
Palmerston-street	2	Troughton-street	ī
Queen-street	ĩ	West Derby-road	î
TO	XTETH	PARK.	
Berkeley-street	1	Greaves-street	3
Brenton-street	î	Hampton-street	i
Caple-street	3	Haliburton-street	î
Calvin-street	1	Malta-street	î
Carlisle-street	ī	Melville-street	1
Collins-street	ĩ	Moreton-street	2
Cordon-street	î	Park-road	2
Cumming-street	î	Threlfall-street	ĩ
Denton-street	2	Upper Hill-street	1
Digby-street	ĩ	,, Park-street	3
Egerton-street	3	,, Taik-street	
	ERPOO	L.—1859.	
Back Little Canning-street	1	Morgan-street	1
,, Vine-street	1	Page-street	3
Bridgewater-place	i II	Roscoe-lane	í
Canterbury-street	2	,, street	1
	ĩ II	Shadwell-street	1
Chatham-street	i II	Simms-street	1
	1	Springfield-street	1
Dover-street	1	Stafford-street	1
Grove-street	1	Taylor-street	1
Great Homer-street	1		1
Hatton-garden	1	Vine-street	1
Little Hardman-street	3	" street	
	KIRKD		
	0	T.1	
Aspinall-street	3	Johnson-street	1
Baron-street	1	Knight-street	1
Beaumaris-street	2	Mitylene-street	1
Brunswick-place	1	Newby-street	1
street	1	Street north of ditto	1
Candia-street	1	Ottowa-street	
Christopher-street	1	Regent-road	1 3
Commercial-road	1	Rockingham-street	
Crete-street	1	Stanley-road	3
Eleanor-street	1	Thomaston-street	2 -
Fulford-street	1	Toronto-street	1
Gore-street North	2	Zante-street	1
Great Mersey-street East	1	Street for Canal Company	1
Heather-street	EVER	TON.	
	12 / 1216		
1	3	Beresford-street	2
Abram-street		- 1 1	
Albion-street	1	Boundary-lane	1
Albion-street	1	Breck-road	1
Albion-street	1		

Brunel-street. Caird-street Calmet-street. Canton-street China-street, Soho Cicero-terrace Compton-street Cornwall-street Deacon-street Duke's-road Dunkeld-street Eastbourne-street Edinburgh-street Everton-brow Field-street Gadsby-street	5 1 1 6 6 2 4 1 1 3 1	Lynedock-street Melbourne-street Mill-road Netherfield-road Nicholson-street Northumberland-terrace Nottingham-street Osborne-grove Perth-street Plumpton-street Priory-grove ,, mount ,, road	1 1 6 1 5 1 1 1 2 1
Caird-street Calmet-street Canton-street China-street Church-street, Soho Cicero-terrace Compton-street Deacon-street Duke's-road Dunkeld-street Eastbourne-street Edinburgh-street Everton-brow Field-street Gadsby-street	5 1 1 6 6 2 4 1 1 3 1	Melbourne-street Mill-road Netherfield-road Nicholson-street Northumberland-terrace Nottingham-street Osborne-grove Perth-street Plumpton-street Priory-grove , mount	1 6 1 5 1 1 1 2
Calmet-street. Canton-street China-street. Church-street, Soho Cicero-terrace Compton-street Cornwall-street Deacon-street Duke's-road Dunkeld-street Eastbourne-street Edinburgh-street Everton-brow Field-street Gadsby-street	1 1 6 4 6 1 1 1 1 1 1 1 2	Mill-road Netherfield-road Nicholson-street Northumbevland-terrace Nottingham-street Osborne-grove Perth-street Plumpton-street Priory-grove , mount	6 1 5 1 1 1 2
Canton-street China-street Church-street, Soho Cicero-terrace Compton-street Cornwall-street Deacon-street Duke's-road Dunkeld-street Eastbourne-street Edinburgh-street Everton-brow Field-street Gadsby-street	1 6 6 2 4 6 1 1 3 1 2	Netherfield-road Nicholson-street Northumberland-terrace Nottingham-street Osborne-grove Perth-street Plumpton-street Priory-grove ,, mount	1 5 1 1 2 1
China-street Church-street, Soho Cicero-terrace Compton-street Cornwall-street Deacon-street Duke's-road Dunkeld-street Eastbourne-street Edinburgh-street Everton-brow Field-street Gadsby-street	6 6 4 6 1 1 1 2	Northumberland-terrace Nottingham-street Osborne-grove Perth-street Plumpton-street Priory-grove , mount	5 1 1 1 2 1
Church-street, Soho. Cicero-terrace Compton-street Cornwall-street Deacon-street Duke's-road Dunkeld-street Eastbourne-street Edinburgh-street Everton-brow Field-street Gadsby-street	6 6 4 6 1 1 3 1 2	Northumberland-terrace Nottingham-street Osborne-grove Perth-street Plumpton-street Priory-grove , mount	1 1 1 2 1
Cicero-terrace Compton-street Cornwall-street Deacon-street Duke's-road Dunkeld-street Eastbourne-street Edinburgh-street Everton-brow Field-street Gadsby-street	2 6 1 3 1	Nottingham-street Osborne-grove Perth-street Plumpton-street Priory-grove , mount	1 1 2 1
Compton-street Cornwall-street Deacon-street Duke's-road Dunkeld-street Eastbourne-street Edinburgh-street Everton-brow Field-street Gadsby-street	4 6 1 3 1	Osborne-grove Perth-street Plumpton-street Priory-grove ,, mount	$\begin{array}{c} 1 \\ 2 \\ 1 \end{array}$
Cornwall-street Deacon-street Duke's-road Dunkeld-street Eastbourne-street Edinburgh-street Everton-brow Field-street Gadsby-street	6 1 3 1	Perth-street	$\frac{2}{1}$
Deacon-street Duke's-road Dunkeld-street Eastbourne-street Edinburgh-street Everton-brow Field-street Gadsby-street	1 3 1 2	Plumpton-street Priory-grove , mount	1
Duke's-road Dunkeld-street Eastbourne-street Edinburgh-street Everton-brow Field-street Gadsby-street	1 3 1 2	Priory-grove	
Dunkeld-street Eastbourne-street Edinburgh-street Everton-brow Field-street Gadsby-street	3 1 2	" mount	1
Eastbourne-street Edinburgh-street Everton-brow Field-street Gadsby-street	1		
Edinburgh-street Everton-brow Field-street Gadsby-street	2		1
Everton-brow Field-street Gadsby-street	1	terrace	1
Field-street		Rokeby-street	1
Gadsby-street		Rose-vale	2
		Rothwell-street	1
Garden-lane		St. Albans	2
Gregson-street		St. Domingo-road	2
Hapton-street		St, George's-grove	1
Havelock-street	ĩ	Severn-street	1
Higham-street		Seville-street	2
Hill-street		Underhill-street	1
Hobart-street.		Upper Beau-street	1
Holford-street		Washington-street	1
India-street		West Derby-road	4
James-street		Whitefield-lane	2
Jasmine-street	î	. road	3
Johnson-street		Woodville-terrace	2
Kirby-street		Wye-street	2
Larch-lea	i i		
		DERBY.	
Pack Chatham plans	1 1	11 0 1	
Back Chatham-place Deane-street		Owen-street	1
Hume-street		Palmerston-street	1
		Penton-street	1
Lovat-street	1	Squires-street	1 2
Mount vernon view	1	Upper Baker-street	
	TOXTET	H PARK.	
Brighton-street	1	Jones-street	1
Carter-street	ī	Malta-street	2
Conning-street		Moreton-street	i
Fletcher-street	1	Upper Hill-street	1
Gibson-street		Whitfield-street	1
High Park-street	1		1
		OOL.—1860.	
Albies Mill street		1 1	
Albion Mill-place	1	Lime-street	1
Athol-street	1	Oldham-place	$\frac{1}{2}$
Back Vine-street		Oswald-street	1
Catherine street		Street out of ditto	
Catherine-street		Page-street	1 1
Church-street, Soho	1	Rose-street	
Cranmer-street	2	Rumford-street	1
Exchange-street West	1	Simms-street	1
Hankin-street		Soho-square	1
Islington	1	South Chapel-street	1
Jackson's-lane	1	Tariff-street	1

Names of Streets.	No. of Applica- tions for Levels.	Names of Streets.	No. of Applications for Levels
Water-street	1	William Henry-street	1
Westmoreland-place	1	Street east of Lying-in-Hospital	
Wilbraham-place	1	(Myrtle Street)	1
,, street	2		
	KIRKI	KALE.	
Aldams-grove	1	Haddock-street	1
Alexander-street	1	John-street	1
Aspinall-street	1	Kirkdale-road	4
Back Stanley-street	1	Lancaster-street	7
Beaumaris-street	1	Leekworth-street	1
Boundary-street	1	Major-street	3
Burrel-street	1	Marius-street	1
Clyde-street	1	Mayfield	1
Commercial-road	1	Mersey-street North	1
Crete-street	2	Milford-street	1
Florence-street	1	Pleasant-street	1
Forth-street	2	Rogerson-street	1
Gore-street North	4	Rockingham-street	2
Great Homer-street	1	Stanley-street	2
,, Mersey-street	3	Zante-street	1
" " East	5		
Aber-street	EVER	McGregor-street	1
Abram-street	1	Melbourne-street	1
Albion-street	2	Netherfield-road	8
Back Canterbury-street	2	Northumberland-terrace	3
" Street North of Prince Edwin-		Ogwen-street	3
street	1	Orient-street	1
Beacon-lane	1	Perth-street	3
Bethesda-street	1	Prince Edwin-lane	1
Breckfield-road North	1	" Edwin-street	1
Buckingham-street	2	Priory-grove	1
Burnley-street	1	,, hill	1
Caird-street	1	" mount	1
China-street	1	" road	1
Clyde-square	1	Reservoir-street	2
Compton-street	1	Rose-vale	1
Cresswell-street	1	St. Albans	2
Dunkeld-street	1	St. Domingo-grove	1
Edinburgh-street	2	St. Domingo-vale	1
Everton-road	1	St. George's-hill	1
Gadsby-street	1	Seacombe-street	1
Garth-street	1	Seville-street	1
Garibaldi-street	1	Spencer-street	2
Hapton-street	3	Steers-street	2
Hodson-place	1	Underhill-street	1
India-street	1	Upper Beau-street	1
Johnson-street	1	West Derby-road	2
Larch-lea	2	Whitefield-lane	1
Lavan-street	2	York Terrace	2
Lynedock-street	3		
7	VEST I	DERBY.	

10	XTETE	H PARK.	
Names of Streets.	No. of Applica- tions for Levels.	Names of Stre ts.	No. of Applications to Levels
Amity-street	1	Lodge-lane	1
Berkeley-street	1	Malta-street	1
Calvin-street	1	Moreton-street	2
Caple-street	1	North-street	1
Chipping-street	1	Upper Warwick-street	i
Greaves-street	1	Wellington-road	1
LIV	ERPOO	L.—1861.	
Bidder-street	5	Oswald-street	1
Birchfield-street	5	Page-street	3
Bold-street	1	Paradise-street	1
Cable-street		Roderick-street	2
Canterbury-street	i	Rose-street	ĩ
Church-street, Soho	3	School-lane	- ;
Clayton-street	ĭ	Simms-street	1
Dale-street	1		1
Jackson's-lane	1	Soho-square	1
•	- 1	South John-street	1
Lime-street	1	Temple-street	1
Manesty's-lane	1	Thomas-street	1
Myrtle-street	1	Vauxhall-road	1
Oldham-place	1	Wilbraham-street	1
	KIRK	DALE.	
Alexander-street	1	Great Mersy-street East	1
Back Great Mersey-street	1	Gore-street North	5
Brunswick-street	1	Grundy-street	1
Brunell-street	1	Haddock-street	1
Christopher-street	1	Kirkdale-road	1
Crete-street	2	Leekworth-street	1
Derby-road	3	Luton-street	i
Eleanor-street	3	Major-street	
Errington-street	2	Mitylene-street	
Florence-street	ĩ	Kake-lane	î
	2	Rooney-street	l i
Forge-street	î	Stanley-road	
Forth-street	l i		
Great Homer-street		Zante-street	2
	EVER	TON.	1
Aber-street		Pickering-street	
Abram-street	1	Poplar-street	
Atwill-street	1	Priory-mount	
Back Spencer-street	1	Richmond-grove	1
Beacon-lane	1	Rishton-street	1
Street east of ditto		Rivington-street	1
Brandon-street		Rokeby-street	
Breckfield-road South		Rothwell-street	
Buckingham-street		St. Domingo-grove	
Calmet-street		Sparling-place	
Earl-street	- 1	" street	
Elbow-street		Spurgeon-street	
Elias-street		Steers-street	
		Underhill-street	
Lavan-street			
Melbourne-street		Upper Beau-street	
Mill-road		West Derby-road	
Moss-street		Whitefield-lane	
Northumberland-terrace	2	, road	1
Ogwen-street		York-terrace	3

1	No. of	DERBY.	No. o
Names of Streets,	Applica- tions for Levels.	Names of St: eets.	Applications for Levels
Brunswick-road Ewart-street Green-side	1 1 1	Lovat-street	1
		PARK.	
	1		1 0
Amity-street	1	Graham-street	1
Carlton-hill	î	Moreton-street	i
Cordon-street	1	North-street	3
LIV	ERPOO	DL.—1862.	
Back Peach-street East	1	Page-street	1
,, St. Bride-street	1	Roderick-street	1
Bidder-street	3	Scotland-road	1
Birchfield-street	2	Silkhouse-lane	1
Croston-street	1	Skelhorne-street	1
Gore-street North	1	Soho-street	1
Myrtle-street Old Haymarket	1 1	Vauxhall-road	1
	KIRKD	DALE.	
Ach grove			1 -
Ash-grove	1 1	Holme-street	1
Christopher-street	1	Mitylene-street	1
Crete-street	3	Rooney-street	î
Douglas-street	i	Whittle-street	i
Errington-street	1	Zante-street	3
Ethiopia-street	1	Street North of Bankhall-street	1
Great Mersey-street East	1	Ditto, ditto	1
Haddock-street	1      EVER'	TON	·
			1
Abram-street		Marwood-street	2
Albion-street	1	Mazzini-street	1
Barnes-street		Netherfield-road	2
Buckingham-street		Ogwen-street Pickering-street	2 2
Burleigh-road North		Phœbe Ann-street	î
South	1 !!		
,, South		Rendal-street	$\frac{1}{2}$
Calder-street	1	Rendal-street	$\frac{1}{2}$
	1	Rendal-street	2
Calder-street	1 1 1	Rendal-street	$\frac{2}{1}$
Calder-street Christian-street North Compton-street Druid-street Edinburgh	1 1 1 2	Rendal-street Reservoir-street Ribble-street Rishton-street Rothsay-street Rothwell-street	1 1 1 1
Calder-street Christian-street North Compton-street Druid-street Edinburgh Everton-terrace	1 1 1 2 1	Rendal-street Reservoir-street Ribble-street Rishton-street Rothsay-street Rothwell-street St. Alban's	1 1 1 1 3
Calder-street Christian-street North Compton-street Druid-street Edinburgh Everton-terrace Harewood-street	1 1 1 2 1 2	Rendal-street Reservoir-street Ribble-street Rishton-street Rothsay-street Rothwell-street St. Alban's St. Domingo-grove	1 1 1 1 3 1
Calder-street Christian-street North Compton-street Druid-street Edinburgh Everton-terrace Harewood-street Heber-street	1 1 1 2 1 2 1 2	Rendal-street Reservoir-street Ribble-street Ribton-street Rothsay-street Rothwell-street St. Alban's St. Domingo-grove St. Domingo-lane	2 1 1 1 3 1
Calder-street Christian-street North Compton-street Druid-street Edinburgh Everton-terrace Harewood-street Heber-street Hibbert-street	1 1 1 2 1 2 1 2	Rendal-street Reservoir-street Ribble-street Ribton-street Rothsay-street Rothwell-street St. Alban's St. Domingo-grove St. Domingo-lane Shakspeare-street	2 1 1 1 1 3 1 1 1 1
Calder-street Christian-street North Compton-street Druid-street Edinburgh Everton-terrace. Harewood-street Heber-street Hibbert-street Hodder-street	1 1 1 2 1 2 1 2 1	Rendal-street Reservoir-street Ribble-street Ribton-street Rothsay-street Rothwell-street St. Alban's St. Domingo-grove St. Domingo-lane Shakspeare-street Sparling-place	2 1 1 1 3 1 1 1 1
Calder-street Christian-street North Compton-street Druid-street Edinburgh Everton-terrace Harewood-street Heber-street Hibbert-street Hodder-street Horne-street	1 1 1 2 1 2 1 1 1	Rendal-street Reservoir-street Ribble-street Rishton-street Rothsay-street Rothwell-street St. Alban's St. Domingo-grove St. Domingo-lane Shakspeare-street Sparling-place Spencer-street	2 1 1 1 3 1 1 1 1 1 1
Calder-street Christian-street North Compton-street Druid-street Edinburgh Everton-terrace Harewood-street Heber-street Hibbert-street Hodder-street Horne-street Jefferson-street	1 1 1 2 1 2 1 2 1 1 1	Rendal-street Reservoir-street Ribble-street Ribble-street Rothsay-street Rothwell-street St. Alban's St. Domingo-grove St. Domingo-lane Shakspeare-street Sparling-place Spencer-street Sampson-street	2 1 1 1 1 3 1 1 1 1 1 1 1
Calder-street Christian-street North Compton-street Druid-street Edinburgh Everton-terrace Harewood-street Heber-street Hibbert-street Hodder-street Horne-street Jefferson-street Jubilee-street North	1 1 1 2 1 2 1 2 1 1 1 1	Rendal-street Reservoir-street Ribble-street Ribble-street Rothsay-street Rothwell-street St. Alban's St. Domingo-grove St. Domingo-lane Shakspeare-street Sparling-place Spencer-street Sampson-street Sykes-street	2 1 1 1 1 3 1 1 1 1 1 1 1 1
Calder-street Christian-street North Compton-street Druid-street Edinburgh Everton-terrace. Harewood-street Heber-street Hibbert-street Hodder-street Horne-street Jefferson-street. Jubilee-street Kilshaw-street	1 1 1 2 1 2 1 1 1 1 1	Rendal-street Reservoir-street Ribble-street Ribble-street Rothsay-street Rothwell-street St. Alban's St. Domingo-grove St. Domingo-lane Shakspeare-street Sparling-place Spencer-street Sampson-street Sykes-street Tooke-street	1 1 1 1 3 1 1 1 1 1 1 1 1 1 1 1 1 1 1 1
Calder-street Christian-street North Compton-street Druid-street Edinburgh Everton-terrace. Harewood-street Heber-street Hibbert-street Hodder-street Horne-street Jefferson-street Jubilee-street Lavan-street Lavan-street	1 1 1 2 1 2 1 1 1 1 1 1 1 1 1 1 3	Rendal-street Reservoir-street Ribble-street Ribton-street Rothwell-street Rothwell-street St. Alban's St. Domingo-grove St. Domingo-lane Shakspeare-street Sparling-place Spencer-street Sampson-street Sykes-street Tooke-street Upper Bute-street	1 1 1 1 3 1 1 1 1 1 1 1 1 1 1 1 1 1 1 1
Calder-street Christian-street North Compton-street Druid-street Edinburgh Everton-terrace Harewood-street Heber-street Hibbert-street Hodder-street Horne-street Jefferson-street Jubilee-street Lavan-street Lloyd-street Lloyd-street	1 1 1 2 1 2 1 1 1 1 1 1 1 1 1 1 1 1 1 1	Rendal-street Reservoir-street Ribble-street Ribble-street Rothsay-street Rothwell-street St. Alban's St. Domingo-grove St. Domingo-lane Shakspeare-street Sparling-place Spencer-street Sampson-street Sykes-street Tooke-street Upper Bute-street , Potter-street	1 1 1 1 3 1 1 1 1 1 1 1 1 1 1 1 1 1 1 1
Calder-street Christian-street North Compton-street Druid-street Edinburgh Everton-terrace. Harewood-street Heber-street Hibbert-street Hodder-street Horne-street Jefferson-street Jubilee-street Lavan-street Lavan-street	1 1 1 2 1 2 1 1 1 1 1 1 1 1 1 1 1 1 1 1	Rendal-street Reservoir-street Ribble-street Ribton-street Rothwell-street Rothwell-street St. Alban's St. Domingo-grove St. Domingo-lane Shakspeare-street Sparling-place Spencer-street Sampson-street Sykes-street Tooke-street Upper Bute-street	1 1 1 1 3 1 1 1 1 1 1 1 1 1 1 1 1 1 1 1

Names of Streets.	No. of Applica- tions for Levels.	Names of Streets.	Mo. of Applien tions for Levels.
Allcard-street	1	Guthrie-street	1
Ash-street	1	Kilshaw-street South	. 1
Barker-street	2	Moorgate-street	2
Boaler-street		Penton-street	1
Botanic-street	3	Scott-street	2
City-street	1	Tunnel-road	. 1
Dee-street	1	Uxbridge-street	
Edgeware-street	1	Westminster-treet	. 1
Every-street		Street east of Speke-street	. 1
Altairant		Haylock-street	. 2
Alt-street	1	Homer-street	. 1
Amity-street	1	Isis-street	. 1
Arthur-street		Lawrock Bank	. 2
Bouverie-street		Marshall-street	
Bright-street	1	Mountfield-street	
Carlton-hill	1	Nester-street	
Chipping-street	1	North-street	
Cockburn-street		Paulton-street	- 1
Cordon-street		Park Hill-read	. 1
Dove-street		Park-road	
Eden-street	2	Rodney-street	
Egerton-street		Solway-street	- 1
Graham-street		Upper Hampton-street	- 1
Grafton-street	2	Windsor-view	. 1

LIST OF NEW STREETS IN THE BOROUGH OF LIVERPOOL, WITH THEIR LENGTHS AND WIDTHS. 1856,

	Width in Yarde.	0100
RK.	Length in Yards.	45 141 43
TOXTETH PARK.	Names of Streets.	Conning-street Benton-street Rowland-street
	Width in Yards.	8 6 6 6
BY.	Length in Yards.	209 67 149 144
WEST DERBY	Names of Streets,	Angela-street 203 Burns-street 67 St. Arnaud-street 149 Sophia-street 144
	Width in Yards.	100 8 00 100 100 100 100 100 100 100 100
	Length in Yards.	1115 151 151 121 121 82 139 70
EVERTON	Names of Streets.	Abram-street, part of 115 Anthony-st. "151 Breck place 43 College-street, East. 121 Dover-street, part of 82 Exmouth-street 139 Plumpton-st., part of 70
	•ebrak in Yards.	
.;	Length in Tards.	
KIRKDALE	Names of Streets,	
	Width in Yards.	0000000000
-	Length in Yards.	104 58 58 155 50 50 132 246 234
LIVERPOOL	Names of Streets.	Assot-street 104 Cross-street 68 Doncaster-st, part of 85 Epsom-street 155 Millard-street 50 Neville-street 132 Thomaston-street .246 William Moult-street .246

									-		_	-
	Width in Yards.											
RK.	Length in Tards.											
TOXTETH PARK.	Names of Streets.											
	Width in Yards.											
BY.	Length in Yards.							_				
WEST DERBY.	Names of Streets.											
	Width in Yards.	222	10	01	99	201	10	10	53	10		12
	Length in Yards.	137 56	27.0	316		15		97	212	141		
EVERTON	Names of Streets.	Anthony-st., part of 137 Beresford-st., ,, 56	China-street	Cornwall-street 316	Havelock-street 156	Kermode-st.	Nicholson-street	Priory-grove	Queen's-road 242	Rose-vale	Street opposite St.	Domingo Pit 567
	Width in Yards.	22										
e i	Length in Yards.	37 165										_
KIRKDALE	Names of Streets,	Ash-grove 37 Christopher-street 165										
	Width in Yards.	101	i									
ľ.	Length in Yards.	231 221 234										_
LIVERPOOL.	Names of Streets.	Louis-street 231 Taylor-street 221 Tallesin-street 234										

	Width in Yards.	140
RK.	Length in Yards.	127
TOXTETH PARK.	Names of Streets.	Malta-street
	Width in Yards.	
3Y.	Length in Yards.	
WEST DERBY.	Names of Streets,	
	Width in Yards.	0,505,1006,000,000,000,000,000,000,000,000,00
1.	Length in Yards.	000 000 000 000 000 000 000 000
EVERTON.	Names of Etreets,	Back Pyramid-street Back Pyramid-street Bralbury-street Bralbury-street Brek-grove Burleigh-road, N. Calmet-street. Cicero-terrace Compton-street Duke's-road Ewbank street Gadsby-street Manor-grove Neil-street Manor-grove Neil-street Manor-grove Pyramid-street Priory-hill Beservoir-street Priory-hill Buth-street Priory-hill Buth-street Sischmond-grove Reservoir-street Reservoir-street Reservoir-street Sischmond-grove Ruth-street Reservoir-street Reservoir-street Sischmond-grove Ruth-street Sischmond-grove Ruth-street Sischmond-grove Ruth-street Sischmond-street Sischmond-grove Ruth-street Sischmond-street Sischmond-street Sischmond-grove Ruth-street Sischmond-s
	Width in Yards.	000 00000000000000000000000000000000000
	Length in Tards.	2003 200 200 200 200 200 200 200 200 200
KIRKDALE.	Names of Streets.	Aspinal-street 293 Rockingham-street 296 Rockingham-street 77 Street N. of Douglas- street ,, ,, ,, ,, ,, ,, ,, ,, ,, ,, ,, ,,
	Width in Yards.	100 100 100 100 100 100 100 100 100 100
ن	Length in Yards.	O 대 대 대 대 대 대
LIVERPOOL	Names of Streets.	Bangor-street Crompton-street Hutton-street

	Width in Kards.	T T
IRK.	Length in Tards.	55
TOXTETH PARK.	Names of Streets.	Rodney-st., part of.
	Width in Yards.	13
3¥.	Length in Yards.	159
WEST DERBY.	Names of Streets,	Penton-stree!
	Width in Yards.	
	Length in Tards.	94 171 171 188 198 198 198 198 198 198 198 198 19
EVERTON	Names of Etreets.	Allen-street 76  Gaird-street 76  Gaird-street 171  Ulyde-square 48  Dunkeld-street 188  Dunkeld-street 70  India-street 70  India-street 70  India-street 70  India-street 70  India-street 70  India-street 70  India-street 71  Inch Inch Inch Inch Inch Inch Inch Inch
	Width in Yards.	10 10 10 10 10 10 10 10 10
5.5	Length in Yards.	
KIRKDALE.	Names of Streets.	Baron-street 117 Beaumaris-street 162 Cardia-street 234 Crete-street 135 Clyde-street 17 Eleanor-street 122 Forge-street 176 Forge-street 178 Greut Mersey-st. F. 222 Haddock-street 177 Mitylene-street 175 Troonto-street 75 Zante-street 75 Zante-street 75 Zante-street 75 Zante-street 75 Zante-street 75 Zante-street 75 Zante-street 75 Zante-street 179
	Width in Yards.	10 10 10
ľ.	Length in Yards.	40 133 28 28 28
LIVERPOOL	Names of Streets.	Caradoo-street 40 Church-street, Soho, part of

	Width in Yards.	10
RK.	Length in Yards.	98
TOXTETH PARK	Names of Streets.	Amity-street
	Width in Yards.	
3Y.	Length in Yards.	
WEST DERBY.	Names of Streets.	
	Width in Yards.	011040100
	Length in Yards.	240 70 70 108 60 190 217 213
EVERTON	Names of Streets.	Aber-street
	Width in Yards.	10 10 10 10 10 10 10
Fi	Length in Yards.	20 1114 141 141 1579 163 72 88 88
KIRKDALE	Names of Streets.	Aldam's-grove 20 Alexander-street 114 Burrell-street 141 Commercial-road 579 Florence-street 169 Marius-street 163 Marius-street 168 New Road from Con- mercial-road 600 Cacle-ct., Kirkdale, 600
	Width in Yards.	203 203 10
Ŀ	Length in Yards.	124 131 118 118 52
LIVERPOOL	Names of Streets.	Back Grorest, N. 124 Catherinest, part of 131 Tariff-street

	Width in Yards.	100000
RK.	Length in Yards.	399 98 105 98 171
TOXTETH PARK	Names of Streets.	Bentley-road 399 Carlton-hill 98 Graham-street 105 Hodges-street 98 Letitia-street 171
	Width in Yards.	
BY.	Length in Yards.	
WEST DERBY	Names of Streets.	
	Width in Yards.	0 00000000
	Length in Yards.	0. 140 0. 140 0. 141 0. 141 0. 147 0. 188
EVERTON	Names of Streets.	Brandon-street   51     Street West of Brandon-street   140     Elbow-street   140     Rishton-street   141     Rivington-street   141     Rivington-street   141     Rivington-street   141     Rivington-street   185     Rivington-street   187     Rivington-street   188     Upper Beau-street   188
	Width in Yards.	16
	Length in Yards.	220
KIRKDALE	Names of Streets.	Errington-street
	Width in Yards.	10 10 10
ľ.	Length in Yards.	175 176 58
LIVERPOOL,	Names of Streets,	Bidder-street 175 Birchfield-street 176 Roderick-street 58

	1	Width in Yards.	20110100000000000000000000000000000000
	KK.	Length in Yards.	124 124 96 98 316 122 90 775 775 87 838
	TOXTETH PARK	Names of Streets,	Altin-street Alt-street Bouverie-street Bouverstreet Beds-street Windsor-view, partof
		Width in Yards.	10 1130 1130 1100 1100 1100 1100 1100 1
	3Y.	Length in Yards.	90 110 110 110 110 110 110 110 110 110 1
	WEST DERBY.	Names of Streets.	Alleard-street
		Width in Yards.	
		Length in Yards.	158 320 320 321 451 101 1101 1104
1002	EVERTON	Names of Streets,	Abbey-street
		Width in Yards.	113 115 115 115
	r-i	Length in Yards.	70 240 513 40
	KIRKDALE	Names of Streets,	Ethiopia-street 70 Street N. of Sand. hills-lane 240 kills-lane 513 Street N. of Bank. hall-street 533 Street N. of Bank. hall-street 533 hall-street 544
		Width in Yards.	
	ئى ا	Length in Yards.	10
	LIVERPOOL	Names of Streets,	
	I		

	TOTAL.	Yards.	906	1270	809	408	227	865	430	1184
	<b>T</b> 07	Miles.	г	1	જ	က	જ	-	ž.	11
	No. of Streets.		23	18	44	39	23	19	22	223
	OXTETH PARK.		520						214	1693
	TOX	Miles.	:	:	:	:	:	:	_	
	No. of Streets.		က	:	c۷	_	_	ಬ	17	98
	WEST DERBY.	Yards.	299	:	:	159	:	:	234	955
I 0 N	WEST	Miles.	:	:	:	:	:	:	1	-
A T	No. of Streets.		+	:	:	_	:	:	23	z.
RECAPITULATION	EVERTON.	Yards.	721	38.5	1:14	609	.1288	1195	337	906
A P I	BVEI	Miles.	:	-	-	_	:	:	27	T.
S C	No. of Streets.		-	==	S	20	<b>a</b>	9	25	115
<u>~</u>	KIRKDALE.	Yards.	:	505	856	086	176	550	1395	309
	KIRK	Miles.	:	:	:	_	_	:	:	7
	No. of Streets.		:	જ	œ	15	6	_	ಬ	0#
	RPOOL.	Yards.	1154	989	172	365	425	409	:	1451
	LIVEI	Miles.	:	:	:	:	:	:	:	1
	No. of Streets.	_	6	e -	4	#	4	,eo	:	27
,	Ватв.		1856	1857	1858	1859	1860	1861	1862	

SCAVENGING.

Table No. 8-Showing the cost of Scavenging the Borough from 1856 to 1862 inclusive.

Daily Averages of Sweepers.		298		314		358
Inspec- tors.		=		=		13
	. d. 12 4 6 6 10 10 10 10 10 10 10 10 10 10 10 10 10	œ	2040	6 1	8040	8 3
TOTAL.	£ s. 8469 12 3888 12 595 18 148 0	13102 3	9433 2 4360 6 903 13 148 0	14845 1	10282 9 4398 10 950 16 148 0	15779 16
PARK.	0 3 6 6.0 0 3 6 6.0	17 3	0 8 0	4 3	2 6 0 0 13 0 0 0	15 6
WEST DERBY. TOXTETH PARK	£ s. 1033 1 521 3 68 12 18 0	1640	1244 16 592 14 85 14 18 0	1941	1286 341 93 1 18	1738 1
DERBY.	s. d. 5 111 14 8 3 11 0 0	1 6	18 6 7 0 13 2 0 0	18 8	8 8 8 0 6 10 0 0	9 8
West I	85 1	77.1	546 1 257 32 1 9	845 1	698 282 65 9	1055
TON.	s. d. 8 6 0 0 16 8 0 0	5 2	0 10 6 0 16 0 0 0	2 10	15 1 8 0 5 11 0 0	0 6
EVERTON.	£ 437 183 28 1 15	664	477 181 37 1	7111	56± 1 131 30 35	741
Kirkdale.	s. d. 113 7 11 8 14 4 6 0	19 7	8 4 14 0 5 8 0 0	0 8	15 10 13 0 15 5 0 0	4 8
Ківк	£ 196 61. 9	273	257 61 17 6	34.5	393 46 18 6	405
POOL.	s. d. 2 10 2 8 11 8 0 0	17 2	18 9 5 0 0 0	0 8	7 7 1 0 15 5 0 0	0 4
LIVERPOOL	£. 6308 2890 453 1	9751 1	6906 1 3267 730 100	11004	7339 3597 742 100	11779
	I856—7.  Cartage Tools, clothing, &c. Superintendent	Total	Labour	Total	Labour	Total

SCAVENGING.

The cost of Scavenging the Borough from 1856 to 1862 inclusive.

Average of Sweepers.	0	360		360	-	385
Inspec- Av		13		13		16
	-i = 0 = 0	4	9900	6	raso	0
TOTAL.	. 6886	0	100	β	13 0 0 0 0 0 0 0 0 0 0 0 0 0 0 0 0 0 0 0	5
Ĭ	£ 10874 4404 876 148	16303	10601 6124 835 148	17709	11361 4977 779 148	17266
ABK.	d. 7 0 0	œ	1000	c	0940	-
сти Р	8. 5 9 16 3 4 8 0	3 9	5 9 3 11 8 16 8 0	11	3 10 8 4 0 8 0	2 7
TOXTETH PARK.	£ 1295 340 83 18	1736	1225 543 62 62 18	1849	1184 593 66 18	1872
RBY.	9:00x0	2	0000	-	8010	က
West Derby.	s. 1 6 1 14 7 15 9 0	9 16	9 8 6 5 5 16 9 0	0 10	0 0 3 3	8 15
WES	£781 301 57 9	1149	819 406 45 9	1280	900 505 54 9	1468
Эй.	-12020	œ	1010	8	110	10
EVERTON.	0.138 a.s.	5 3	0 10 0 18 0 0 18	2 Je	8 0 0 0 0 0 0 0 0 0 0 0 0 0 0 0 0 0 0 0	3 9
ы	684 143 33 15	875	650 286 36 15	888	748 369 30 15	1163
M.	0 10 8 8 P.	જ	8000	9	1100	-#
KIRKDALE.	8. 7 19 7 8 8 8 9 8 9 9 9 9 9 9 9 9 9 9 9 9 9	7.	100	2 19	8 6 5 3 6 0	9 #
Ku	477 70 170 170	572	504 147 15 6	672	578 275 14 0	874
0r.	£0000	2	0 0 0 0	4	0000	9
LIVERPOOL.	8. 19 6 18 0 0	9 6	0000	7 13	0 10	2 0
Ly	£ 7635 3546 686 100	11969	7401 4741 675 100	12917	7949 3234 613 100	11897
	Labour 1859—60. Cartage Tools, clothing, &c Superintendent.		Labour	Total	Labour 1861—2. Cartage Tools, clothing, &c.	Total

#### STREET WATERING.

Table No. 9-Showing the cost of Watering the Streets from 1856 to 1862 inclusive.

	LIVERFOOL.	KIRKDALE.	EVERTON.	WEST DERBY.	Тохтвтн Рапк.			
Cartage 1856-7. Labour Materials	\$\cup \ \ \subseteq \ \subseteq \ \text{84 19 3} \ \text{22 4 9} \ \text{64 13 1} \end{array}\$	£ s. d. 35 10 6 0 0 0 3 19 3	£ s. d. 60 14 6 0 0 0 7 9 6	£ s. d. 98 3 0 4 9 0 5 19 0	£ s. d. 68 17 0 0 0 0 9 14 7	Total for the Borough.	Total Amount of Water Distributed. Loads.	Average cost
Total	571 17 1	39 9 9	68 4 0	108 11 0	78 11 7	£866 13 5	45,434	4.56d.
Cartage 1857-8. Labour Materials	973 11 2 29 13 4 91 19 6	90 13 6 0 0 0 1 19 9	94 19 6 0 0 0 10 15 9	172 12 6 1 19 0 32 16 6	158 16 0 2 7 8 20 3 6			
Total	1095 4 0	92 13 3	105 15 3	207 8 0	181 7 2	1682 7 8	104,182	3.87d.
Cartage 1858-9. Labour. Materials	900 3 0 67 9 0 129 3 3	95 8 0 0 14 6 4 5 0	100 15 6 0 14 6 11 4 3	187 17 0 1 2 8 9 9 1	174 8 3 3 7 3 18 7 1			
Total	1095 16 3	100 7 6	112 14 3	198 8 9	196 2 7	1704 8 4	132,346	3.088d.
Cartage 1859-60. Labour Materials	912 3 6 121 5 6 189 5 0	96 0 6 8 14 0 11 11 9	105 3 0 8 14 0 17 0 6	191 5 3 17 8 0 34 3 9	190 11 5 20 6 0 39 12 10			
Total	1222 14 0	116 6 3	130 17 6	242 17 0	250 10 3	1963 5 0	144,243	3.26d.
Cartage 1860-1. Labour Materials	597 6 6 78 13 9 94 16 0	88 19 0 6 15 0 9 18 1	78 10 6 8 19 0 19 0 6	131 10 3 15 14 9 26 6 3	130 5 6 15 14 10 38 2 10			
Total	770 16 3	105 12 1	100 10 0	173 11 3	184 3 2	1840 12 9	84,231	3.81d.
Cartage 1861.2. Labour Materials	804 6 4 76 12 0 124 4 6	127 3 0 7 16 9 12 15 2	106 5 6 7 16 9 9 7 2	179 0 9 15 13 6 32 10 2	185 2 1 17 18 3 33 4 9			T
Total	1005 2 10	147 14 11	123 9 5	227 4 5	236 5 1	1739 16 8	116,951	3.739d.

The average of the whole period is 3.72d., or nearly 34d. per load.

TABLE No. 10. URINALS.

	No. c	SLA of Com-	TE. partmen	ts.		RON.	nte
1	+ 2	3	AND DAMPS OF THE OWNER.	5   6	1	2	4
Arden-street	1	"	*	0	*	•	*
Back Goree	-				2		
Back Leeds-street	1	1		1	~		
Baltimore-street	1	1 1		i	1		
Barlow-lane, K	1	1			1		
Barton-street.	i		1		11		
Bath-street	-	2			li .		1
Bayhorse-lane	1	~	1		H		
	1	2			11	l	
Bevington-hill	i	1					
		1			H		
Blackstock-street	2	1		- 1	11		1
Blackstone-street	1. 1			1		1	
Blundell-street					1	1	
Bolton-street	1	1				1	
	1	1		i		1	1
	1		! !			1	
Brownlow-hill		1		1	li	1	
Castle-street, K	1	1		1			
Canning-place		1				2	
Charles-street	1	1			11	1	
Cheapside	1				11	1	1
Cleveland-square		i			- 1	1	
College-lane	1				11		1
Copperas-hill	1	i			11	1	1
Cropper-street	1					1	l
Crosbie-street	- 1					1	
Crown-square	_					1	1
Denison-street	1				11	1	
Dexter-street	1		1 !		1	1	
Dickson-street	1	i			11	1	1
Dryden-street	. 1						
Edinburgh-street	i						
Fishmarket	1	1	1 1			1	
Fontenoy-street	i	i	i 1		1		
Ford-street.	1	1			i		
Gill-street	1	1	1 1	İ		ł	
Goree	î	1			1	1	
Grayson-street	li			1	- 11	-	
Griffiths-street	î		1 1		H		
Great George-place						1	
TT-man an atmosph	1	1	1 1		- []	1	
" Homer-street	1	4			11		
" Howard-street		1					
,, Richmond-street	1	1		- 1		1	
Harford-street	i			ł	11		1
Haigh-street		1			II		
Hill-street	1				H		
Holly-street	1	1	1 1		H		
Hood-street	1				ll .		1
Ilford-street	1	١.					
Juvenal-street		1			.		1
Little Howard-street					1		
Mary Ann-street			1		1		
Mitchell-place	1	1			-		
Moira-street					1		1
Monument-place		- 0	1	1	11		1

·		No. o	SLA f Com	nents.		No. o	SLATI of Com	i. pmts
Netherfield-road New Quay Northumberland-street Oldham-street Pickop-street Plumbe-street Portwood-street Pudsey-street Rathbone-street Regent-road Roscoe-street Sankey-street School-lane Sefton-street St. Anne-street St. Anne-street St. Thomas's Church Scotland-road Market  , place Stanhope-street Temple-court Upper Parliament , Warwick-street Vandries-street Valker-street Walker-street	1	No. 00 2 1 1 1 1 1 1 1 1 1 1 1 1 1 1 1 1 1	1 1 2 1 1 2 1 1 1 2 1 1 1 1 2 1 1 1 1 1	nents.	6	1 1 1 1 1 1 1	SLATI of Coun	pmts 3
Warwick-street Waterloo-road Water-street William Brown-street , Moult-street Walter-street	2	1	1 3 1 2					

In all 105 urinals, with accommodation for 234 persons.

Ten other urinals were also erected in the following places, but afterwards removed, owing to alterations in the adjoining property.

Back Castle-street	Iawke-street
Sweeting-street S	haw's Brow
Cazneau-street N	Velson-street
Lord Nelson-street C	rooked-lane
Cooke-street O	oldhall-street

TABLE No. 11.

SHOWING THE NUMBER AND LOCALITY AND CONDITION OF THE COURTS IN LIVERPOOL.

					_											_						-			_		_	_
	REMARKS.							Wall divides this Court from	( No. 2, Sawney Fope Street																I he Frivy at entrance belongs	to Iront nouses.		
	Court Houses Back to Back or Passage between.																											
LIVERFOOL, NOKIH DISTRICT.	Court Hous			back to back	back to back	back to back	back to back	back to back	back to back	back to back	back to back	back to back	back to back	back to back	back to back	back to back	back to back	back to back	back to back	back to back	back to back	back to back	back to back	back to back	back to back	back to back	back to back	back to back
II DI	n of or or	Entr. Si de. End.		-	ω·	4	જ	೧₹		c	टर	જ	೧₹	က	c≀	cv	ભ	೧≀	જ	ବଃ	CV	≎≀	જ	_	જ	c≀	-	cv.
Ont	Number and Situation of Privies or Water Closets.	Si de				6			_			_		_														_
1, 1		Enti		re: 1	=	-	75		_	T	77	_		_				= =	7.			_	_	1		_	_	_
Nur.	losed on Upper			closed	closed	closed	closed			closed	closed					closed	closed	closed	ciosea	closed	closed	elosed		elosed		elosed	closed	closed
11/1	Court Closed or Open at Upper End.				9000	ohen		open	open			oben	oben	oben	oben								oben		oben			h .
	e of										arched	arched	arched	nrched	arched	arched			_				arched		arched	arched	arched	arched
	Nature of Entrance.				open	open	nedo	open	oben	oben						~		oben	oben	oben	oben	oben		open	-			-
	ith of Ent.	1.911	FtIn.		2 0	0	ಣ	5.6	C.	7: 22		3·10	3.10	: :	s;		0	œ	_		٠ ١٠:		3·10		3.10		3. 9	3. 9
	of Houses n Court.	ı İ	14	_			10	9	67	4	+	+	<del>-1</del> 1 c	_			-	25 0	-		_			-		က	-	25
	the Street.	пi	<u> </u>	- 0	20 ×	) t-	G	11	2	15	17	19	21	 	c1	4	9	σ <u>c</u>	3	2 :	#	16	<u>®</u>	50	55	77	5°	58
	STREET OR PLACE.			Addison-street																								
	No.			0	20	<b>4</b>	2	9	2	<b>∞</b>	G;	2;	1:	2 ;	e ;	₹;	12	21	1	2 5	61	25	177	22	533	77	32	07

REMARKS.																													The Privies are in the lane				
Court Houses Back to Back or Passage between.		back to back	back to back	back to back	back to back	back to back	back to back	back to back	back to back	back to back	back to back	back to back	back to back	back to back	back to back	back to back	back to back	back to back	back to back	back to back	back to back	back to back	back to back	back to back	back to back	back to back	back to back	back to back	back to back	back to back	back to back	back to back	back to back
r and on of s or osets.	e. End.	≎ ≀	7	4	7	+1	7	7	cv	01	31	જ	०≀	2	೧≀	3	2	. 2	<b>∝</b>	≎≀	4	4	÷≀			cs.	c≀	CX.	જ	П	જ		
Number and Situation of Privies or Water Closets.	Entr. Side, End		_								_									_					c2	-					-		≎ —
Court Closed or Open at Upper End.		closed	closed	closed	closed	closed	closed	closed	closed	· closed	closed	closed	closed	closed	closed	closed	$_{ m closed}$	closed	closed	$^{-}$	closed	closed	closed	closed	closed	closed	closed	closed	oben	closed	open	open	el osed.
Nature of Entrance.		arched	arched	arched	arched	arched	arched	arched	arched	arched	arched	arched	arched	arched		arched	arched	arched	arched	arched	arched	arched	arched	arched				arched				-	arched
Nat Ent		٠													oben											oben	oben		oben				
Vidth of Ent.	11	Ft In 2. 9			3.9		3: 0	٠ ن	3.10	2.10	3.10		0	3.	$\overline{}$	: :				2.9	၀ က်	0 :8		.25	_	6.2	÷	: ⊗	13.0	2.10	3.0	2.9	3.10
o. of Houses	-	-#	7	4	4	7	7	4	9	7	<del>-</del> #	4	₩	4	4	x	9	7	#	4			7	က <sup>န</sup>	G	4	#	ಣ	10	က	4	<del>-</del> #	က
No. of Court n the Street.	ĭ		-C	-	6	11	13	15	1,	19	25	23	25	27		4	9	<b>x</b>	10	15	14	9[	- 18 		_	<del>-</del>	9				တ	20	_
STREET OR PLACE.		Addington-street																						Aldersev-street	in the second formation		All Cointel lane	And on otherst	Aulou officet	Alley-surger			
No.		29	30		35	ee :	3	35	36	37	88	33	0#	7	7.5	<del>1</del>	44	45	46	47	84.	4.9	00	10	7.0.		57	55	90	57	8 2	60	09

Open to back street, Open to back street, Open to back street,							/						Senarate varda.	in manage			C The Daire of cotmone holongs	the first at entrance of												
																	passage between	passage between												
	back to back	back to back	back to back	back to back	back to back	back to back	back to back	back to back	back to back	back to back	back to back	back to back	back to back	back to back	back to back	back to back			back to back	back to back	back to back	back to back	back to back	back to back	back to back	back to back	back to back	back to back	back to back	back to back
<b>CP</b> (	२००१		६ ८४	æ	_	•	- P	1 01	e es	CR.	cv 1	<b>-</b>	<b>→</b>		_	г	_	જ	લ	,	<b>-</b>	_	c	₹ CX	-	2 WC	cs.		.e c	. cs
<b>∞</b> ⊢	'	<del>-</del>	_						C.S													_	<del>-</del>			_	_			
											_		C6		e5			_									_			
closed	i					closed	olosed	croscr		closed	closed	closed	olosed	posolo	2007				closed	closed	closed	closed	closed	plosed	closed	closed	closed		posolo	closed
oben	open	oben	open	oben	open			2000	open	•				open	open	open	open	open										oben	nedo	
arohed arohed arohed			arched	arched	arched		1000	archea				arched	arched	Podono	arched					arohed	arched			_				arched		
	open	open	oben			uedo	oben	0000	open	open	open			oben		onen	open	open	open	•		oben	oben	oben	open	open	pend		oben	open
\$ 50 B	0 0 0 0	9:10	3.10	3.4	d-	9 9	ر د د			3.0	9. 5	0. 4		0.0	00	30	$\overline{}$	3.10	9. 1	3		ص څ	9	30	* c		35		5 6	0
441			. e		တ	-	#-		# 4	4	4	C.		2 0		_	. C6	<del></del>	4	9	9	-	City 7	<del> </del>	) <del>-</del>	4	-		_	35 CS
1110	15	13	180	25.5	22	C4	410	9 0	0 0	G	Ŧ	-	7	Ter.	१ च	· c	· <del></del>	တ	1	CQ.	CS.	-+	C6 L	<del>-</del> + c	5 10	7 2-	- 0	CS.	4) 0	= œ
Arley-street											Ashton-place			Atkinson-street			doomstathet	Dool- Dond otwood	Back Commutation-row	Back Eldon-place	:		Back Portland-street							9

	REMABES.							•											Separate yards.	Separate yards. Separate yards,	(The entrance is only 4 ft. 8 in. in height from footway, and 3 steps down; height inside	( 5 feet 8 inches.		Paved court,				
	Court Houses Back to Back or Passage between.																	1	passage between	passage between								
NOT.	Court House		back to back	back to back	back to back	back to back	back to back	back to back	back to back	back to back	back to back	back to back	back to back	back to back	back to back	Dack to Dack	back to back	Dack to Dack		back to back	back to back	back to back	hack to hack	back to back	back to back	back to back	back to back	
1701	and or or esets.	End.	વ્ય	€? :	-	०२ ⊤	٠,	-	-	_	-	c≀	જ	c?	०२ ०	8	<b>०</b> २			¢6		c≀				લ્ય લ		_
리 기	Number and Situation of Privies or Water Closets.	Entr. Side															_					-	4	4			-	
OFF	NI Si	Entr.															cv				es		_	-	०२			_
TIVENTUOL, NORTH DISTRICT.	Court Ciosed or Open at Upper End.						closed	closed	nacoto		closed									pesolo	closed	closed	المقرام	na eora	closed	closed	plosed	
VENE	Court C		ореп	open		oben			oben			oben		oben	oben	oben	oben	open	oben	mado.			mado	open				
3	Nature of Entrance.					arched				arched	arched	arched	arched	arched	arched					arched	arched	arched	owohod	arched		arched	arched	2
	Natu		oben					open								oben				rado			nado		oben			_
	h of Ent-	hiW onsr	Ft In	6.3				ç, ⊖ ⊂			5. 0		2.0		3.0		<del>ય</del> ;	15.0	10.0	2:10 2:10	2.11	3.10	5 0	ာ တ			% i;	_
	of Houses.	.oV ni	જ	c.	જ	લ	<b>–</b>	दर <b>द</b>	४ ८१	-	≎≀	જ	cs.	ς₹	~	9	०२ ०		4 -	# 9	ಣ	cs -					o es	-
	of Courts he Street.	oN int	125	7	16	18	50	33	#2 06	28			-	Þ	. co	cs.	4	Ter.	Ter.	Ter.	ಞ	cs -	H ==	- oc	10	123	16	
	STREET OR PLACE.		Back Portland street					•			Back Queen Anne-st							Beacon-street		Banastre-street								
	No.		101	103	103	104	105	106	108	109	110	111	113	118	114	115	116	1117	118	120	121	122	123	125	126	127	128	1

Paved court.	octor are Janes	(Privy at entrance belongs to front houses.	The privy at enfrance belongs to front house.
3			
back to back back to back back to back back to back back to back back to back back to back	back to back back to back back to back	back to back back to back back to back back to back back to back	back to back back to back
2 1 22 1	€ H	es .	ൽ വെയായ
н н	-	च ०२चच	11 2 2 2 2 2 2 2 2 2 2 2 2 2 2 2 2 2 2
closed closed closed closed closed closed	closed closed closed	closed closed closed closed	closed clos closed clos closed closed closed closed
open	4		open open open open open open open
arched arched arched arched			arched arched
open open open	open open open	open open open open	open open open
14. 9. 9. 9. 9. 9. 9. 9. 9. 9. 9	000	0000 000000000000000000000000000000000	# ####################################
1000000040	r % -	4 ପ୍ରସ୍	
807182849	H 60 20	0420	1 1188784080811884¢
Baptist-street	Batchelor street	Bay-horse-lane	Beau-lañe
130 131 132 134 135 135 136	138 139 140	141 142 143 144 144	140 147 148 149 150 150 153 153 153 153 153 153 163 163 163 163 163 163 163 163 163 16

	Вемавка.														Separate yards open to vard.											Wall divides 2 Court, Addi-	Wall divides 4 Court, Addi-		wall divides o Court, Addi- son-street.
	Court Houses Back to Back or Passage between.									passage between																			
RICT.	Court Hous		back to back	back to back	back to back	back to back	back to back	back to back	back to back	,	back to back	back to beak	back to back	back to back		back to back	back to back	back to back	back to back	back to back	back to back	back to back	pack to back	back to back	back to back	back to back		Dack to Dack	back to back
LIVERPOOL, NORTH DISTRICT.	n of s or losets.	. End.	-	જ લ	26.0	30	२ ०२	Н	cv .	c≀		•	) CX	લ્ય		c≀	ex 	П	_		•	20		ু হ		7		.8	es
3TH	Number and Situation of Privies or Water Closets.	r. Side.									ر د د					<u>ং</u>	_		् र	٦,	<del>-</del>				<b>€</b>				
, NO.	or I	Entr.	<u>ل</u>	<u>ت</u>	<del></del>	pq	p	p,		_			pa	- p												pe	-	-pe	- pe
00L	Court Closed or Open at Upper End.		closed	closed	coro	closed	closed	closed	elosed				closed	closed		closed		-	closed							closed	-	ciosea	closed
VERI	Court Open				oto	o born				open	open	open	L		oben		oben	oben		nado	open	open	open	open	oben				
I	Nature of Entrance.		arched		peropod	ar officer		,	arched	out pod	arched															arched	1	агенец	arched
	Nati Enti			open	nado	open	open	oben		oben		open	open	oben	oben	oben	oben	oben	oben	oben	oben	open	open	open	oben				
	ath of Ent.	W.i.	Ft In 3. 0	12.0			0 0	5.0	2.10	ن 0 ہ		ب ب	. <del>4</del>	3. 1	29. 2	8 ÷	5.0	3. 5	: :			o å		3. 7	5. 1	3.10	-	01.2	2.10
	of Houses n Court.	oN	-	410	.v c	ی د	9	က	೧≀ ;	71 ×	- 10	2 10	10	10	_	14	6	10	24.	٠ ب	01	200	4	10	10	Н	-	<del>-</del>	4
	struco to . testife street	oV ni	-	က	റ c	ν 4	9	œ	C5 1	٦,	- c:	9 6	> →	9	Ter.	-	က	ಬ	<u>~</u>	. ? .	N =	# 65	18	10	12	-	°	•	70
	STREET OR		Bent-street						Bevington-bush		,, sureer					Birkett-street										Bispham-street			
	No.		168	169	121	172	173	174	176	177	178	179	180	181	182	183	187	081	100	200	180	190	101	193	193	194	195	90,	186

Wall divides 18 Court, Addi.	Son-street. Wall divides 20 Court, Addi-	***************************************									Separate yards.							The Privies at entrance belong	to front houses.	The Privies at entrance belong	to front houses.	Ine Frivies at entrance belong	The Privies at entrance belong	to front houses.	The Privies at entrance belong	to front houses. The Privies at entrance helong	to front houses.	The Privies at entrance belong	to front houses.
back to back back to back back to back back to back	back to back	back to back	back to back	back to back	back to back	back to back			_	back to back		back to back	bark to back	back to back	back to back	back to back	_	back to back		back to back	1000	Dack to Dack	back to back	_	back to back	back to back		back to back	_
ଟ ଟ ଟ ଟ	€X		~~ -	4	4 -	7 7		લ્ય	_	cs								4		Cs.	•	v	લ		c≀ —	०१	_	c4	-
		_					_					-	₼.	<del></del>	4	4	જ	જ		<b>c</b> ₹	•	9	ct		લ	ି ୧୧	-	C.6	-
closed   closed   closed   closed		closed	pasora		-		closed	closed	closed	closed	7		closed	-					closed										_
	open		open	open	open	open	•				open	oben		oben	oben	oben	open	oben		oben	0000	nado	oben		oben	open	,	oben	
arched		arched	arched	arched			arched	arched				arched		arched	arched	_	arched		arched					_					_
open open open	open				open	open			oben	oben	oben		oben			oben		oben		open	u ou o	ohen	open		oben	open		oben	
3. 0 4.10 7. 9	0.9		\$ 5.10 5.10	æ :	xo o	0 0 0 0 0 0	3.10	2.10	÷ (	ص ش;	15.0	2.10	ر د د	2.70	5·10	۰ ش	0 ::	<del>↑</del>	2.10	3. 4	c c		3:		÷	3. 4		က်	
4444	4	es x			<u>ه</u>	_	4			_	œ ·		<b>x</b>	20	20	œ	-	77	જ	œ	α	0	00		00	00		00	
111 9	15	cv =	# 0	σ <u>c</u>	3 5	3 7	16	18	- 0		Ter.	<b>–</b>	30 r	o (	- (	3	Ξ:	133	15	-	G.	5	20	-	-	6		=	-
Bispham-street								i i	Black Diamond-street		Blackstone-street	Blackstock-street								Blenheim-street									
197 198 199 200	201	202	208 204 204	202	200	80%	508	210	211	212	213	214	215	210	217	218	219	550	221	222	993	2	224	3	225	226		227	

	Remarks.		The Privies at entrance belong	See non anon o					•								The Privy at entrance belongs	to front houses.	The Privies at entrance belong to front houses.		The Privies at entrance belong	to front houses.	Separate yards.	in a famina					
	Court Honses Back to Back or Passage between.																												
T,	Court Hous		back to back	back to back	back to back	back to back	back to back	back to back	back to back	back to back	back to back	back to back	back to back	back to back	back tc back	back to back	back to back		back to back	back to back	back to back		back to back	back to back	back to back	back to back	back to back	back to back	
LIVERPOOL, NORTH DISTRICT.	and n of r or osets.	e End.	જ	೧೭೦	४ ८१	€र	es c	v	cs.	cs.	જ			-	1	,-	4		4	4			લ્ય						•
H DIS	Number and situation of Privies or Water Closets.	Entr. S ide End	િર	-			ન દર								-		 H				ce				6	5	~	2	
VORT				closed	closed		closed		closed	closed			المممام			closed								closed			_		
ot, 1	Courts Closed or Open at Upper End.			clo	clo	9								posolo	clo clo	clo				п					closed	clo	closed	clo	
ERPO	Cour		open					open	_				oben		pripag		open		oben	open			open						-
LIV	Nature of Entrance.		arched			,	arched	arched	arched	arched	arched	arched	arched		arched						arched								
	Natu Entr			open	open	open							80	open	Todo	oben	open		oben	oben	,		open	open	open	oben	open	open	•
	of Courts	No.	Ft In 3. 3	4 5										11.	; ;;;	3. 4	3. 1		÷	3, 1		,	150	3.5	÷	3.0	9 9	3.6	
	of Houses Court.	ni	oo o	9	> 4	4	9 9	2 9	9	9	9	9	9	۵ د	િ	०२	က		9	9	9		9						-
	th of Ent.	Wid	13	15	13	21	23	5 4	9	00	10	37	#-	<b>4</b> 67	20	67	7		no	20	7		Ter.	2 0	4	9	00	10	
	STREET OR PLACE,		Blenheim-street										Decadmon aloss	Dogramani-prace			Bond-street												
	No.		228	229	231	232	533	255	236	237	238	239	240	010	243	244	245		246	247	248		249	251	252	253	254	255	

																																			Daned and Aril width	Daved and full width	raved and the widen
				•																						mooney proposed	passago between	passage between	passage between	passage perween	passage between	passage nerween					
back to back	back to back	back to back	back to back	back to back	back to back	back to back	back to back	back to back	back to back	back to back	back to back	back to back	back to back	back to back	back to back	back to back	back to back	back to back	back to back	back to back	back to back	back to back	back to back	back to back	back to back	back to back							back to back	back to back	back to back	back to back	Dack to Dack
											-					_	-	_	જ	_	०२	10	œ	বে		-	4	œ ·	4	20 (	07	-		_	-	-	•
26 Cd	c	દર	<u>حر</u>	~	cv.	વ્ય	cr	ce		_	_		_		જ	ડ≀	-				೧₹	_	_		CS.	-#			_				-		cv c		_
olosed	closed	pesolo	closed	closed	pesolo	closed	closed						_	_		closed	pesclo		closed		closed												pasolo		closed	poson	nasora
								oben	open	open	oben	oben	open	open	open			oben	,	oben		oben	oben	cedo	open	oben	oben	oben	oben	open		oben		oben			
							_			arched	arched	arched	arched	arched	arched	arched	arched	arched			arched	arched															_
open	open	open	oben	open	open	oben	open	oben										oben				oben	oben	oben	oben	oben	oben	oben	oben	oben	oben			oben	open	nado	oben
7 C	3 %	2.10			4.0	2.10	÷ 0	4.9	4.0	9	∞ ⇔	က က		3 3	ن ن	2		0 +	3.6	ල ස	3. G		ż	<del>3</del>	2,0	0.61	0.01	0 ::	0.01	0.51	0.61	0.01	0.51		÷ ÷	, à	0 0
9 0	0	9	9	9	9	9	9	9	4	4)	ભ	ĸ	જ	7	4	က	က	4	4	ဗ	œ	38	18	10	œ	œ ·	41	œ (	3	20 9	10	-	2	2.	7;	14	7
26 4	16	18	20	55	77	56	88	30	7	က	n	-	G	Ξ	13	15	17	61	31	23	25	_	က	Š	-	ි [	Ler.	Ter.	Ler.	Ter.	Ler.	Ler.	38 ·	41 (	CP -	4 07	<b>3</b> 1
Bond-street,,,,,,,,,,									Bostockstreet													Boundary-street								,				Boundary-terrace	Bow street	:	TOTO TOTO TOTO TOTO TOTO TOTO TOTO TOT

LIVERPOOL, NORTH DISTRICT.

			1 -												_								_						
	Remarks,		( Separate yards, The Privies	at entrance belong to front	Wall divides 1 Court, Lambert-street.	The Privies at entrance be-	tagenor arrors to great																Full width,	Full width.	Full width,	Full width.	Full width,		Full width,
	Court Houses Back to Back or Passage between.																												
NOT.	Court Hous or Pass		back to back back to back	back to back	back to back	back to back	back to back	back to back	back to back	back to back	back to back	back to back	back to back	back to back	back to back	back to back	back to back	back to back	back to back	back to back	back to back	back to back	back to back	back to back	back to back	back to back	back to back	back to back	back to back
121	nd of or sets.	End.	લ લ		cv.	-	-	≎र	दर द	2 -	1	cs	cs.		٤٤	-		જ			C)								
1	Number and situation of Privies or Water Closets.	Side.		1 wc																									
7177	Nu situ Pr Wat	Entr,	12		0)	C\$			-		c	?		CS.		-	જ		H	-		es.	≎र	જ	বে	CQ.	CQ.	टर	cs.
LIVERIOUE, NOWLIL DISTINCT,	Court Closed or Open at Upper	;	closed			closed	closed									olosed	closed		closed										
TATELY	Court Closed or Open at Upper	i		open	open			oben	oben	open	onon	open	open	oben	open	•	_	oben			oben	open	oben	open	open	open	open	oben	treuo
3	Nature of Entrance.					arohed			arched	arched	orobod	arched	arched		arched			arched	arched	arched	arched								
	Natu Entr		open	open	ореп		open	tiedo						open		oben						open	open						
	h of Ent. to Court.	Widt	Ft In 9. 0 13. 2	10: 9	3.	٠ د د	3.10	3.10	0 0 0	in c		° :		+		3.0		3.	3.0	9	4.0	15.0	15.0	15.0	15.0	15.0	15.0	15.0	15.0
	of Houses Court.	o.o.V ni	80 00	Œ	<b>c</b> ≀	4	တ	œ	on 0	∞ <del>√</del>	H C	2 00	12	13	15	9	25	C6	က	Н	00	œ						00	00
	of Court se Street.	No. in th	200	сs	বং	-	တ	ಬ	2- (	ء ت	12	12	17	19	21	23	25	27	53	31	टर	4	9	00	10	13	Ħ	16	82
	STREET OR PLACE,		Brook-street	Bull-entry ,,	Burgess-street		Burlington-street																						
	No.		296	208	299	300	801	303	303	304 305	808	307	308	309	310	311	312	313	314	315	316	317	318	319	320	321	322	923	324

Full width.  Separate yards.  Separate yards.	Open to back court, and the houses front the Privies in	Paved court.	Separateyardsopen to Lionel- street on one side, and part to yard on other side.	The Privy at entrance be-								•	Open to yards.						The Privy at entrance belongs to front houses.
back to back back to back back to back back to back back to back back to back back to back back to back back to back back to back back to back	back to back	back to back		back to back	back to back	back to back	back to back	back to back	back to back	back to back	back to back	hack to back	back to back	back to back	back to back	back to back	back to back	back to back	back to back
०८ ०५ ०५	cs				_	က	es es	ঞ	०० ०		. cs	೯≀ 1	- 6	_	_				
-	_														_				
4 881 1		_	60 wc		2 wc						I wc					લ્ય	<b>-</b>	N CS	
closed				closed	closed						crosed					closed	-	closea	
open open open open open open open	open	open	open			oben	open	open	oben	oben	open	open	open	open	oben	•	oben	onen	open
arched					arched	arched	arched		arched				parched	arched	arched		_		
15.0 open 3.5 open 3.5 open 15.0 open 3.5 open 15.0 open 3.5 open 3.5 open 3.5 open 3.5 open 3.5 open	open	open	oben	open				open		oben	open	open	oben			oben	oben	open	open
00000000000000000000000000000000000000		0· 0	č ô	0.6	3.0	0	01:5 + 8:10	8 .	0 °		5.10	3	2.10		ے ش	0 4	20 00	4.10	3. 0
		တ	, 00	10	c≀	4	→ ==	4	<u>}-</u> 0	2 2	20	10	4 33	. €5	<u>t-</u>	≈	-# ×	0 4	ଦ
26 28 28 28 32 32 Ter.	4 9	-	Ter.	55	_	e:	20	G	11:	2 1	14	13	<b>→</b> ∞	2	~		30 ×	- ·	1
Burlington.street		Byrom-street		Carlton-street						•			Carruthers-street			Cartwright-place			Cavendish-street
9889 9889 9889 9889 9889 9889 9889	335 336	337	838	339	310	341	845	944	345	270	348	340	93.50	952	353	351	820	957	358

				_		_						_	_	-		_				_		_	_	-	_	_	_	_	_		_			_
	Druinge											Open to passage.									Full width.				Separate yards.	Separate yards,								
	Court Houses Back to Back	or rassage between.																							passage between	passage petween								
tot	Court Hous	or rass	back to back	back to back	back to back	back to back	back to back	back to back	back to back	back to back	back to back		back to back	back to back	back to back	back to back	back to back	back to back	back to back	back to back	back to back	back to back	back to back	back to back		-	back to back	back to back	back to back	back to back	back to back	back to back	back to back	
1011	of of or	End	-	લ્ય	٢	-	-	જ	-					П	7	જ	г	П		જ				ന				જ		CV	C)	-	લ્ય	
1	Number and Situation of Privies or Water Closets	Side, End								CQ 1	-	-	લ								C.S.						4	-						
1	Sit Nu	Ent,					_												_	cs.		₩	4				-		ဓာ					
THE PORT MOVELLE DISTINCT	Court Closed or Open at Upper	ıd.				closed	closed	closed	closed	closed	closed							closed									pasolo	closed	closed			closed		
11111	Court C	<u></u>	open	open	oben	•					_	oben	open	open	oben	open	open	·	open	open	oben		oben	oben	oben	open				oben	oben		oben	
1	Nature of Entrance.		arched	arched	arched	arched	arched	arched	arched	arched	arched	arched	arched	arched	arched	arched	arched	arched				arched	arched									arched		
	Nati																		open	open	oben			oben	oben	oben	oben	oben	oben	open	oben		oben	
	h of Ent- to Court.	Widt	Ft 111 2: 8	3	3 3	3·9	9	3.0	% ₩	0 6	9	3.10	ი :	3.9	æ €2	% 3.	6 6 7	3 3	<del>1</del> 8	0 .₹	15.0	ပ က်	9	13.0	15.0	15.0	:	رن ن	5.10		5.	9÷	18.0	
	f Houses Court,	o .oV ni	cs	લ્ય	೧≀		£-	cs.	_	cs -	# 1	<b>≈</b>	œ	CV.	જ	જ	જ	13	13	13	G	4	4	4	33	œ	12	14	લ્ય	œ	00	લ્ય	01	
	of Court e Street.	o.c.V.		10	<u>-</u>	6	Ξ	13	α₹·	4 0	<b>2</b>	oc.	10	15	14	16	18	30	V-4-	co:	20	જ	4	9.	Ter.	161	_	တ	ž	cs	4	9	લ	
	STRRET OR PLACE.		Cavendish-Street																Cazneau-streat								Chadwick-street ,						Chapel-walks, Scot-	
	No.		359	360	361	365	363	364	305	366	202	368	369	870	371	372	373	374	375	376	377	378	879	380	381	385	383	384	385	386	387	388	389	

and the state of t					-			•	Open to yard.	Open to yard. (The Privy at entrance belongs	to front houses.	to front houses.		(Height at entrance 5 ft. 4 in.	one step down, and 5ft. 7 in. in height inside.	Built in yard of front houses.									Pulled down & was chouses built.
2 back to back 2 back to back 2 back to back 2 back to back 2 back to back		back to back	_		_			book to book	Daca to Daca		back to back	back to back	back to back	back to back	back to back	back to back	back to back		back to back	back to back		2 back to back	_	Dack to back	-
						CX (	C/4 C				CS.					CX			red i	 :\	-		-		
•					-					-	-	-				,	-	<u> </u>		*	٦			_	
closed closed closed	closed	closed	pasolo	closed	closed	closed	closed	closed	closed	chosed			closed	closed		closed	closed								closed
nedo					_	_	_	_	_	GDen	oben	oben		oben	open			open	open	oben	oben	open	open		
									arched	arched			arched	arched	arched	arched	arched	arched	arched	arched	arched				arched
open open open	open	oben	open	open	open	oben	open	oben			open	open	4									open	open	open	
7. 8 9. 1 7. 9 11.7	÷ 00 €	5	1.	1 :	8		% ∞		0 ÷	ට බ ශ ශ		<b>0</b> →	4. 9	2.10	3.	3		ය දුර ආ	÷		٥ ن	ე ი ი	12.0	6.8	÷
2022	801	œ ;	35	2	22	12	10	4	<del>س</del>	<b>—</b> 63	19	9	6	. ⇔ ⊢	જ	20	4	41 KO	4	€ ।		: €	9	9	8
es 4 € ∞	22	7.	9 2	06	22.23	24	36	88	. sc	4 9	00	10	_	( to 10	۲-	6	Ξ		4	-		n ×0	-	6	112
Charters-street						e de la companya de la companya de la companya de la companya de la companya de la companya de la companya de	termine		Chaucer-street				Chemoide	Orcapsido						Cherry-lane	Chisenhale-street				
390 391 392 393	394	396	397	200	100	401	105	403	404	405	407	408	400	410	413	413	414	415	417	418	419	420	499	423	424

																			de de													
	REMARKS																	4 100 mm 100 mm 100 t	steps down, 11 ft. 6 in., inside						E-11 -: 3.1	Full Wiath.						
	Court Houses Back to Back or Passage between.																															
LIVERPOOL, NORTH DISTRICT.	Court Hous		back to back	back to back	back to back	back to back	back to back	back to back	back to back	back to back	l ack to back	back to back	back to back	back to back	back to back	back to back	back to back	back to back	back to back	back to back	back to back	back to back	back to back	back to back	back to back	back to back	back to back	back to back	back to back	back to back	back to back	Dack to pace
DIS	and n of or	End.	೧₹	৹৻	CS.	दर		ý			cs	থ	જ	_	_	_	લ્ય	०२	cs		दर	લ્લ	<b>०</b> २	4			,	1	হে ,	٠,	<del>-</del> -	#
KTH	Number and Situation of Privies or Water Closets.	t. Side.						₹ G																_	410		_					_
, NO	!	Ent.			p					J 72				<del>ت</del>	ر <u>ت</u>		۵.	 ਹੁ	q	رم م	۵.	_ ت:	۵,	<u>.</u>	<del>ت</del> -	ġ,	<b>=</b>	٥,	ੁ ਹ	-		-
200	Court Closed or Open at Upper End,				closed			ويواوا	closed	closed				closed	closed		closed	closed	closed	closed	closed	closed	closed	closed	closed	closed	closed	closed	closed	91000	agora	_
VEK	Court C Open a		open	open		oben	oben	oben			open	open	open	ı		oben														oben	200	поло
7	Nature of Entrance.		arched	arched	arched		arched	arched	arcned	archad			arched	arched						arched				arched	•	arched	arched	arched		arched		
	Nati Enti					open				oben	open	oben			open	oben	oben	oben	open		oben	open	oben		oben						open	oben
	ith of Ent.	Mio rand	Ft In 3. 5	3.0	3.0	10.0	3.0	3.10	o o	ર જ જ	° ⇔	3. 4	9 9	3. 4	%	2.10		6. 5	10.3	3. 7	8	8	က ဘွဲ့	5.10	3.10	15.0	٠ ن		<del>⊙</del>	:- c	7×.0	5
	of Houses n Court,	ıı i	9	4		9	CS .	<del>-1</del> 1 (	≎≀ -	4 (	9	9	જ	က	က	લ્ય	œ	9	œ	9	œ	œ	<u>-</u>	9	ဗ	ဗ	۰.	П.	०२ ।	٠, ١		
	runo lo . tests ed	oN i ni	15	17	19	21	23	25	7 0	2 2	333	33.	37	33	25	#	9	<u>∞</u>	10	13	14	16	18	50	55	77	56	-	က	०२ -	4 0	5
	STREET OR PLACE.		Chisenhale-street																									Christian-street				
	No.		426	10.7	428	439	430	431	433	433	435	436	437	438	439	440	441	443	443	444	445	446	447	448	449	4:50	451	452	453	454	455	4500

	from Clare street and	Christian-street.				The Privies at entrance belong to front houses.	The Privies at entrance be-	tong to mone nonses.							Wall divides 8 Court, Chris- tian-street					•	Separate yards.	Separate yards.		"Il width	Turi Midelle	all wlate.			of consultant to the second of	long to front houses.		
	**																			(	<i>y</i> 0	<u>n</u>		ri L	4 F	4					,	
4   back to back	back to back	back to back back to back	back to back	back to back	back to back	back to back	back to back	back to back	back to back	back to back	back to back	back to back	back to back	back to back	back to back	back to back	back to back	back to back	back to back	back to back	back to back	Dack to Dack	Dack to Dack	back to back	Dack to Dack	Dack to Dack	back to back	back to back	back to back	back to back	back to back	back to back
4	-	-	<u>,                                     </u>			જ	c۷			-	c)		CS.	35	-		c,	C1	<del>- j</del> ı							,	2	cs.		જ		
	9								cv			-				€						_									cv	4
	7	Н	,	25	લ	જ	c≀	cv											(	0		,		₹ -	٠,٠		25			જ		
closed	closed							closed				closed											closed			closed			pesolo		closed	
		open		oben	oben	oben	oben		oben	oben	obcn		open	oben	open	open	oben	open	oben	oben	oben	oben		open	nado		_	oben		oben		oben
		arched	arched	arched	arched	arched	arched	arched	arched	arched	arched	arched	arched	arched													arched	arched	arched			arched open
6. 0 open	open														open	open	open	open					obcu			oben				oben	open	
6.0	10.4	99	2.10	က်	3.0	3.0	3.0	3.0	c c	% ⊗	œ ἀ	5.10	<u>်</u>	% 3. ⊓	6. 7	8.10				ෆ ඨ ,	15.	0.97	i i	2 2	10.01	0.01			တ ဗ	5.6	8	
16	19	H 63	4	œ	30	9	20	4	-	4	4	વ	4	4	9	-14	9	9	-	<u> </u>	00 8	3	41 -	# 0	2 0	9	9	စ	-	œ	က	œ
æ		- 8	ō	2-	6	11	13	15	12	CQ.	4	9	œ	20	-	ဇာ	જ	4	9	ဘ	Ter.	Ter.	- 0	n 0		4	_	က	'n	<b>¿-</b>	cs	4
457   Christian-street	Myrtle-view	Circus-street													Clare-street								Clay-street				Clayton-street					
457	458	459	461	462	463	464	465	466	467	468	469	470	471	472	473	474	475	476	477	478	479	480	481	483	483	484	485	486	487	488	489	490

							-	-	-		_										-				
	Remarks,			The Privy at entrance be-		Separate yards										Wall divides 7 Court, Lam-	( bert-street.	Open to yard.				(The Privies at entrance be-	long to front houses.	The Privies at entrance be-	•
	Court Houses Back to Back or Passage between,					passage between											account of concession	maawaa agassad							
	Court House or Passa		back to back	back to back	back to back	back to back	buck to back	back to back	back to back	back to back	back to back	back to back	back to back	back to back	back to back	back to back				back to back	back to back	back to back	back to back	back to back	back to back
7	nd of r ets.	End	८ऽ	cv	೧೭೮	-	જ	,		4		c	२ ८२	П		c	5 k	<b>ادر</b>		7	જ	က	cv	cs.	C.S
1	Number and Situation of Privies or Water Closets.	Side.		*****					-	-		-	4,445	(	cs		*****								C₹
111	Nur Situ Pr Wat	Entr. Side.						~		_	-		****		c	₹			-			જ		જ	
THE THE COMP WORLD DISTRICTS	Court Closed or Open at Upper End.	-					closed	closed	closed	closed		closed		closed		in the same of the		-		closed	closed	closed			
11177	Court (Open a		open	open	open	open	•				open		open		open	Open	i s	open	open				open	oben	oben
1	Nature of Entrance.						arched	arched	arched	arched	arched	arched		arched	arched	arched		arched	arched		arched				
	Nati Entr		open	open	open							nono					3	nado		oben		open	open	open	oben
	dth of Ent-		Ft Fn 9. 0	7. 4	က် ကိ	15·0 7·0	ري د ده	ب درد در	o 0 0 0 0	3.10	3.0	0 0 2 %	7.0	0 6	ာ ထ ကြေ	> 00			% .;	2.10	က်	3. 7	8	5.6	63
	of Houses.	.o.V.	9	13	12	30	က	eo -	4 63	5 70	13	ۍ 4	4		સ⊆	2 69	•	2 60	00	લ્ય	લ્ય	01	0	10	62
į	of Court.	oV ni	9	80	10	Ter.	જ	40	ο α	10	12	14	400	20	<b>~</b> c	٧ -	4 6	<b>-</b>	જ	4	9	-	က	20	-
- The second sec	STREET OR PLACE.		Clayton street		3	Clegg-streeet						Clifford-street						Cockspur-street	•			Collingwood-street			
	No.		491	493	493	495	497	498	500	501	503	503 504	505	506	508	509	510	511	512	513	514	515	516	517	518

The Privies at entrance be-	The Fivies at entrance belong to front houses, and walldwides 2 Court, Virgil-	The Privies at entrance belong to front houses, and wall divides 4 Court, Virgil-	.1997l8				Ta.11 1341	Full Width.			Separate vards and full width.	Separate yards and full width.	Separate yards. Separate yards and full width.		The Privies at entrance be-	The Privies at entrance be-	The Privies at entrance be-	The Privies at entrance be-	The Privies at entrance be-	tong to more moneces.
											passage between	passage between	passage between							
back to back	back to back	oack to back	back to back back to back	back to back back to back	back to back	back to back	back to back	back to back		back to back	Dack to Dack			back to back	back to back	back to back	back to back	back to back	back to back	back to back
	જ	લ	4000	<b>⊣</b> c8	-	4 4	410	0	,	٦ ،	8			-	€5	8	C6	C.S	65	-
					7			CS	-					_						_
cs	89	cs.	400	S CS	c	<b>e</b> cs				4				7	જ	ং	જ	<b>C</b> 9	cs	
					elosed		closed		closed	closed	closed	closed	ciosca	olosed			-			
oben	open	open	open	open	200	open	noud	open					open	open	open	open	open	open	open	open
		0							arched	arched	ar creed	podono	arcine	arched				-		arched
oben	open	open	open	open	oben	open	open	open			open	oben	open		open	open	oben	open	open	
3.9	8.9	7. 5	12.4 6.0	10.0	 ÷ά	. cv . co	11.0		ကင		15.0	15.0	15.6	ာ ဝ လုံ ကုံ	3.10	3.0	·;>	÷ ÷	3. 7	3.0
00	œ	œ		17	9 9		51		41 6					တမာ	4	4	4	4	4	
6	11	13	≈ 4 €	- oo	010	2 #	16	50	S, c	* 4	. 0	- S	Ter.	<b>-</b> 60	-	က	20	~	G	11
									Comis street				•	Cow-lane	Craven,street					
519	520	521	522	525	526	528	529	531	532	534	535	536	538	539	541	543	543	544	245	246

																									_	
	Remares.			4 in., 3 steps down; height	thstae, o it. to in.			The Privies at entrance long to front houses.	2 of the Privies at entrance	Corone to Home moneys.			Height at entrance 5 feet. Full width.	Full width and wall divides	Court, Bevington-hill.	Full width.	The Water Closets are under	One side faces Privies of	houses in Scotland-road.	Full width.		Separate yards.			Open to yard.	•
	Conrt Houses Back to Back, or Passage between.																						passage between	passage octudent		
RICT.	Court Hous			back to back	back to back	back to back	back to back	back to back	back to back	back to back	back to back	back to back	back to back	back to back		back to bark back to back	back to back		,	back to back	back to back			back to back		1   back to back
SISI	and or sets.	End.		-		<b>-</b> 4 (	38	c,		୧୧		r	-			4		c,		25			_	6,5		7
HI	Number and Situation of Privies or Water Closets.	Entr. Side. End.					_				_				_							-	.6		-	
NOR					_		~	co	4				03		_	4										_
)OL,	Court Closed or Open at Upper End.					closed			closed	closed	closed	closed	crosed			closed	closed			closed	elosed	-	closed	closed	closed	closed
LIVERPOOL, NORTH DISTRICT				oben	oben		oben	open					oben	open				nono	Todo		۰	oben	-			
TI	Nature of Entrance.		arched						arched	arched	arched	arcned				arched						propod	arched	arched	arched	
	Nath				open	open	oben	oben	open				open	open		open open		neno		open	open	oben	oben			
	Width of Ent- nrace to Court.			6	3.0	<del>4</del> €	is is	3.6	3. 4	5.3	∞ •;≀	က်	5.0 15.0	15.0	0	15. 3.	o .€	5.10	1	3.1	3.9	15.0		0 %	0	3. 0
,	No. of Houses			Н	က	9	4	4	4	20	တ		3 -	00	(	ထ ၈၁	4	-	1 0	20		41 2		00		-
	No. of Court in the Street.			13	15	cs .	4	9 .	00		4		4 05	4		9 7	જ			× 4	9	Ter.	<b>⊣</b> c:	20	~	es
	STREET OR PLACE.			Craven-street						Cuerden-street		Cunliffe-street	Currie-street			Dale-street		Dalrymnle-street	The state of the s			:	Demson-street			
	No.			274	2±8	549	000	551	553	553	554	555	557	558	3	559 560	561	569	2 0	564	505	566	268	569	570	221

	The Privy at entrance belong to front houses.	Full width	Full width.	Full width.	Full width.	Full width.		The Privies at entrance belong to front houses.																
passage between	passage between																							
back back back back back		back	back	back	back	back	back	back	back	back	hack	back	back	back	back	back	back	back	Dack	back	back	back	back	back
back to back back to back back to back back to back back to back		back to back	back to back back to back	back to back	back to back	back to back	back to back	back to back	back to back	back to back	hack to hack	back to back	back to back	back to back	back to back	back to back	back to back	back to back	back to back	back to back	pack to back	back to back	back to back	back to back
2000 2000 2000 2000 2000	C4	<b>9</b> 2	مَ مَ	<u>.</u> ق	<u> </u>		ñ ?	2 DE		4 4 d 4	_		، ق	_	_	<u>ت</u>	-	5 .	- A	_	_	20	_	2   bi
H H 88		1			-		_		_		_							T WC		63	-		_	-
- R		<b>ઋ</b> ઋ	4 4	စ	000	4		ce		0		જ	٠٠.	4			_	_				_		-
closed closed closed closed closed	closed													closed				closed	closed	closed	closed	closed	closed	closed
open	nen	open	open	open	open	open	oben	open	oben	open	open	open	oben	oben	open	oben	open							
arched arched closed	closed						_					arched	_	arched		_	- Pode	arched	7	arched	_	arched		-
open a open a	open	open	open	open	open	open	open	oben	open	open	open		oben	open	open	open	open	3 0	open		open	-	open	oben
000000	9 0					0 6	-	0	e c	2 0	1-	0	0,0	00	c	_ ,	0 0	2 8	00		0		0 0	0
80 0 0 0 0 0 0 0 0 0 0 0 0 0 0 0 0 0 0	4	-	12 18 12 18			16 151	-		က် က	 9 #	-	_		် က (၁)	_	÷ c	0 0	* 6	4	9	÷	က် <u>:</u>	17.	3
4000812	4 -	3 7	7 1	6 -	_	15 1	_	જ	4 5	8 16	0				20		* 0	· 6	4	_		G 2	- 0	-
: :		::		_			-					_			~	C4		: :		:	_			-
																+				:				
Devon-street	Dowen-street .															Duckworth-street	Earle-street	East-view		Eaton-street .				
25555555555555555555555555555555555555	579	581	583	586	587	588	300	200	180	593	594	595	507	598	200	900	602	603	604	605	909	909	900	

	, Remares.			VI			,		The Prim of contensor 1.	longs to front houses.					Open to vard.	•	Open to yard.										
	Court Houses Back to Back	- Portuge III		passage between																							
and the property of the property.	Court Hous		back to back	hack to back	back to back	back to back	back to back	back to back	back to back	hoolr to hoolr	back to back	back to back	back to back	back to back	back to back		back to back	back to back	back to back	back to back	back to back	back to back	back to back	back to back	back to back	back to back	back to back
210	and or or sets.	. End.			(	-	4		1	6	२ ०२		-	4-	-	લ્ય		c	२ ०२	Н		લ્સ	જ લ		25 0	N 0	5 63
-	Number and Situation of Privies or Water Closets.	. Side.		<b>-</b>	_	_	_							o:							_						_
1		Ent.			75				d 1			ր -					න <del>-</del>		-	~				_	-	· ·	
	losed on Upper		500	closed	closed	closed			closed		closed	close					closed	closed	closed	closed	closed				ومعمام	close	closed
	Court Closed or Open at Upper End,		open			oben	oben	open	•	open	-		oben	open	open	oben		,				oben	oben	open	naďo		
			Podomo	агспеп	arched	arched	arched	arched		arched	arched	arched	arched	arched	arched	arched	orohod	arcnea			arched						
	Nature of Entrance.		open	open		nado			open								oben	onen		oben			open				
	dth of Ent-	ue.i	Ht In	0 0 0 0 0	٠ د د د	9.01 3.01	ंदं	-1 œ	2.10	3.0				0 C i ii	3.		÷ 6	× ÷	6. 7	0:0	. i.	က်	יי סיר	7. C	5 to	12.2	10.0
	of Houses n Court.	-		ာက	40	စ က	०२	9 II	०२	9	10	ᆌ,		# 9	73 6	77	o	· co					ο α				
	of Court	ui N		12	17	1	( ep 2	2 0	1	०२	-	ന (	ov •	4 9	œ ;	9,	«:		7	ි ;	<b>∃</b> °	₹ ₹	# 60	α	2	13	14
	STREET OR PLACE.		Eaton-street			Eccles-street			Edgar-street		Edmund-street					i	Eldon-street										
	No.		610	612	613	615	616	618	619	620	621	222	69.1	625	626	000	629	030	631	200	63.4	635	636	637	638	633	640

				(The Privies at entrance be-	long to front houses.		-																				Open to vard.			Open to yards.	Open to yards.	Open to yards.		
back to back back to back	back to back	back to back	back to back	back to back	back to back	back to back	back to back	back to back	back to back	back to back	back to back	back to back	back to back	back to back	back to back	back to back	back to back	back to back	back to back	back to back	back to back	back to back	back to back	back to back	back to back	back to back		back to back	back to back	•			back to back	back to back
८४ ८४		7	≈,	-	-			25	જ	G	₹ —		cs		-	≈	_		-	_			-	25							_	-	•	अ ८४
					-				c	5 0	₹							C)		,	-			(	× •	26				ᆊ			೭	
c	२ ०२				cs	-						cs		જ													_	-	-					
closed	nasoro		closed	closed			closed					closed								closed	closed			closed	closed	closed		closed					closed	
	open	oben			oben	oben		oben	open	nado	oben	10.1	open	open	open	open	oben	open	open	,		oben	oben				oben		oben	oben	oben	oben		open
					arched			arched		arched	arcnea							arched	arched		arched			arched		arched	arched	arched	arched	arched	arched	arched	arched	
open	oben	open	open	oben		open	oben		oben			onen	onen	open	open	open	open			obcn	•	obcu	open		oben									open
993	3 ë	5.0	5.0	6.1	·*	5.0		<u>ි</u>	3.7	2 6	۷ ن ن	30	+	4.			5. 1	2.10	3÷ 0	7.0	е е	3.0	14.0		<u>छ</u> इं			٠ ن	ç ç	₹ :0	9 ÷	3.10	3. 0	0 c
200	n =	. 65	œ	တ	10	က	4	-#	<b>x</b>	, c	٧ -	- c:	. =	9	-	2	က	33	cv	တ	7	က	-	જ	က	21	જ	c>	_	œ	-#	_	S	9 a
18	25.5	778	7	က	-	က	_	တ	∾ -	٠ ،	ء 	- O	4	9	00	10	12	_	::	_	oc	r)	-	6	જ	7	9	cv	_	က	25	4	٠. در	
Eldon-street			Elgin-street		Ellenborough-street		Emma Ann-street			Ennerdale-street								Fairburst-street		Fazakerlev-street								Feather-street	Finch-place	•			Finch-street	
642	643	645	010	047	648	649	650	651	652	653	109 100	000	683	220	920	099	99	662	663	199	665	999	667	899	699	670	671	673	673	674	675	929	677	678

	BEMARKS.																	Separate yards.	The Privy at entrance belongs	( to front houses.			Open to yard.										
	Court Houses Back to Back or Passage between.																	passage between															
Ξ.	Court Hous		back to back	back to back	back to back	back to back	back to back	back tô back	back to back	back to back	back to back	back to back	back to back	back to back	back to back	back to back	back to back		back to back	back to back	back to back	back to back		back to back	back to back	back to back	back to back	back to back	back to back	back to back	back to back	back to back	back to back
TRIC	r and on of s or losets.	e End.	-	cs .	35	જ	_	<u>د،</u>	લ	cs	જ	_	_	_	25	લ	લ		e∢ 	cs	<b>ং</b>	_	_	e0 —		7	-	cs	cs	લ	o>	જ લ	9.
H DIS	Number and Situation of Privies or Water Closets.	Ent. Side	<u> </u> 				_					_	-	_			_		_						_	_			,				-
LIVERPOOL, NORTH DISTRICT.	osed or Upper				_															closed	closed		-	closed	closed	closed	closed		elosed	closed		closed	nasoro
\$P001	Court Closed or Open at Upper	ā	oben	oben	oben	oben	oben	oben	oben	oben	oben	open	oben	oben	oben	oben	oben	oben	oben		open	oben					oben			oben			_
LIVE	Nature of Entrance.					,	arched					arched				,	arched	arched	arched	arched	arched					arched							_
	Natu Entr		open	oben	oben	oben		oben	oben	oben	oben		oben	oben	oben	oben					open	oben		oben					oben	oben	oben	open	nado
	ith of Ent-	NiV onst	Ft In	÷ 0	က တ	; ;	2.10	2.2	6.0	0 :9	ر ش			0.9	ر 9					3.0		3.		5.10	\$·10	oo iv	÷,	11.8	10.3	11.7			•
	of Houser in Court.	,oV	ಬ	99	9;	01		œ	<b>20</b> 0	20	œ	20	တ	6	00	<b>cs</b> (	m •		#	જ	4	4	es -	9	_	00	က	7	9	œ (	200	20 OZ	<b>-</b>
	of Court he Street.	oN ni		٠ د د	- '	G ;	-	133	12	17	19	2	83	25	27	≈ .		<del>د</del> ت :	<u>د</u>	_	6	લ્ય —	4	9	œ ;	10	12	_	_		<u>د</u>	- 0	•
	STREET OR PLACE.		Finch-street												:	Falkland-street	rontenoy-street		-								; ;	Ford's-buildings	Ford-street				
	No.		089	681	200	083	180	685	080	180	000	629	690	169	692	693	¥80	CRO	080	697	869	669	33	107	202	703	104	COL	007	101	200	710	

-	(The Privies at entrance he.	long to front houses.	1000								The Privies at entrance be-		The Privy at entrance be-		longs to front houses.					Open to yard.	Paved.										do.						Wall divides 19 Court, Eaton-street.
hook to book	Dack to back	back to back	back to back	back to back	back to back	back to back	back to back	back to back	back to back	back to back	back to back		back to back		back to back	back to back	back to hack	back to back	back to back		hack to hack	hack to back	book to book	back to back	hack to hack	hook to book	hack to hack	hack to hack	back to back	hack to back	back to back	back to back	back to back	back to back	back to back	back to back	back to back
~		c>	cs		CV.	cs	_	<u>م</u>	લ	લ	લ		જ		C.S.	6	) or	-		ce	-	-	•		6	0	2 0		•		C			ce	ce	cs.	
-	_	cv.	CQ.	~		_	જ		_						_	_	-	_	_	· -			_		<del>-</del>					_		_	_	-		_	
7				_	- P	_		P	P	P	°2	_	2		l b	_	-	- 5		1	1 3	7.	3 7	<b>5</b> 7		_			-		-	-	ا ا ح	-	7	7	-p
-	erosed		closed	closed	closed	closed	closed	closed	elosed	closed	closed		closed		closed					Posol	010	closed	cios	closed	nagora		_	_				closed	Posolo	closed	closed	closed	closed
		oben															nada	oben		nodo.					2000	open	oben	nada	nado	nado	obon	Tod o					
				arched					arched								podono	arched	archod	arched	one hod	arched	nenem	arched	arched	arched	arched	arched	arched	arched	arched	arched	orobod	arched	arched	arched	arched
		open	open		open	open	open	open		open	0000	Todo Todo	neuo	i di	open		oben																				
9	OT.R	3. 7	4.4	8.0	₹ •	0	3 .5	00		4	٠.	-	4. 8	,	4.4		0 0	, e		3 .5	1 6	10.0	01.0	0 0	9.10	0 0		2 0		9 6				, c		8	3.
-	<b>x</b> 0	00		cv		_	_	_		000	α	_	œ	-	00	- 21		8 4	H C	2 00	0 0	20 -	1	4 -	# 9		0 0	_	9 0			-			_	cs	က
;	11	13	15	17	Q	4	9	000	10	12	7	K	16	4	18	c	٧ -	ا د	ર ૦	۹ ,-	10	200	٧.	4 -	٦,	2 4	3 0	- 0		11	3 5	14	; 0	₹ →	9	00	10
٠.	Ford-street	8				3		. ~				4	~		8	Township of the same		ROX-Surgetters	Ctune out of Des at	From scon's row	_		0 7		dascoyne-street		# 12	2 0	3 0	- 0	00			- 63	. 65	7	22
- 1	TI,	712	71:	714	71;	710	717	715	715	720	791	ż	799	ì	723	240	200	798	20.	2.5	2 6	2 6	2 6	300	200	2 5	5 6	0 0	200	200	7.0	7.4	7.4	74	74	7.7	745

REMARKS.		Wall divides 2 Court, Rose-	-						Height at entrance, 5 ft. 7 in., 1 step down; height inside	( 8 ft. 4 in.		Separate yards. Separate yards.					f	Faved court.					Full width.
Court Houses Back to Back or Passage between,			passage between passage between	passage between	passage between				`			passage between	passage between	passage between	passage between	)			100	passage netween			
Court Hous		back to back		back to back	hast to hast	back to back	back to back	back to back	back to back		back to back back to back					back to back	back to back	back to back	back to back	1 - 1 - 1 - 1	back to back		
and of or sets.	End.	જ	<b>⊣</b> ≈	က		दर	C6 (	25 -	। दर	,	H 0₹			C.S.		,	٦,	-	•	. 9 -	- o	T A	4
Number and Situation of Privies or Water Closets.	Ent. Side. End.				83				-				ଙ	cs	!		<del>-</del>	,	_				
Sig N	Ent			1	-											22							
Court Closed or Open at Upper			closed	closed	closed	closed	closed	closed			closed closed				closed			closed		closed	closed		
Court C	4	open							open			open	open	open	i olio	oben	oben		oben		Onon	obou	oben
Nature of Entrance.		arched	arched arched	arched	arched	arched	arched	arched	arched		arched arched		arched	arched	arched		arched	arched	-	arched	arched	arched	
Natu Entr				oben								open	4	neuo	To.	oben			oben				oben
th of Ent-	ranc	3.0		÷ ÷ 0				00			6 6 6 6 7	0 9	3. 5	0 0 0 0	7.10	0 .	: :	9 9	٠ ن	- 0	000	9	$\frac{5}{21} \cdot 0$
of House.	ıi	9	- · ·	cs 4		2 +								20 0				25 (			3 5	- 0	2 2-
of Court he Street.		1	≎ ಈ	စ္ဆ	10	१ ०१	4	ဗ္	10		172	Ter.	က	2 2	 . G	<b>≈</b>	410	9	x 5	015	2 -	18	18
STREET OR PLACE.	,	Gay-street				Gibbon's-lane	Olbianal-10"					Gildart-street	)										
No.		746	747	749	751	752	754	755	757		758	760	762	763	765	994	167	768	169	220	771	24.5	774

	Full width.	Full width.	Full width.	Full width. Full width.			Height from footway, 7 feet,	( inside 10 feet.		Open to yards.	Open to yards.	The Privies at entrance be-	tong to mone mores.	Separate yards.	Separate yards.	Separate yards.	Separate yards.	Separate yards.	Separate yards.				
	passage between			passage between										passage between	passage between	passage between	passage between	passage between	passage between	-0-1			
back to back back to back back to back back to back back to back	back to back	back to back	back to back	раск то раск	back to back	back to back	back to back	back to back	back to back			back to back	back to back							back to back	back to back	back to back	back to back back to back
					П с	५ ८५				<b>≈</b>	25	2								٠,	- 0	24 0	.,
H												cs	જ								_		
	ભ ભ	२ ०२	୧୯ ୧	५ ८२	c	₹	c۲	೧೪೦			က										_		2 wc
closed closed closed closed	closed	closed	closed	closed		closed	closed	closed	crosed												closed		
oben					open	oben			oben	open	open	open	open	open	oben	oben	oben	open	open	open		oben	oben
arched arched arched arched					arched	arched				arched	arched	arched	arched										
open	open open	open	open	open			open	open	oben					open	open	open	oben	open	oben	open	oben	open	open
13.8 3.0 3.9 3.8	15.0 15.0	15.0	15.0	15.0	4.6		3.3		0 0 0 0	œ ÷	÷ ÷ 0	0 +	3.8	5.0	15.0	15.0	ر د د د	2	15.0	3· 0	000	o 6	3 6
80000	44.	4 4	4-	# 4	= 7	# 63	9				- 00	10		<del></del>		10		# =		20		# -	10.
10040	छ 4	ဘေ	10	7 7	es -	- cv	-		2 5		4 9	es.		Ter.				Jer.		F-4	က ×	o r	- 6
Gladstone-street	Gomer-street				Graham-place		Great Howard-street			Great Nelson-street		Great Oxford-street								Great Richmond-street.			
775 777 777 778	780 781	783	187	786	787	789	190	791	793	704	796	797	798	200 800	801	805	803	805	806	807	808	000	811

	,																					
	Пемавка.					The Privies at engrance belong to front houses.					Wall divides 4 Court, Dryden-	Wall divides 10 Court, Dryden-street.	Wall divides 12 Court, Dryden-	Wall divides 14 Court, Dryden-street.	Full width, and wall divides		Walldivides 20 Court, Dryden-	Walldivides 22 Court, Dryden-		The Privies at entrance belong to front houses.	The Privies at entrance belong to front houses.	
	Court Houses Back to Back or Passage between.																				•	
Jr.	Court Hou		back to back	back to back	back to back	back to back	back to back	back to back	back to back	back to back	back to back	back to back	back to back	back to back	back to back	back to back	back to back	back to back	back to back	back to back	back to back	
STRIC	and or or sets	End.			લ			Н с	2	-	જ	9				લ્શ	લ	઼લ	લ્સ	જ	67	_
וח ו	Number and Situation of Privies or Water Clesets	Ent. Side. End.	-	ο <b>ર</b>		П	4															
KIL				ର ଦ		P=1							C.S.	1						લ	cs	
LIVERPOOL NORTH DISTRICT	Court Closed or Open at Upper End.			closed	closed		closed	closed	closed	closed						closed			closed	closed		
EKFO	Court (Open a		open			open					open	open	open	open	open		open	open			open	
LIV	Nature of Entrance.		arched				,	arched								arched						_
	Natr Entr				open	open	open		oben	open	oben	open	open	open	oben		open	open	open	open	open	
	the Street,	oN ni	Ft In	÷	9 6	5.4	3.6	3.0	4 7 7 7	9	€	9.	3.	3.	17.7	3.0	5.9	5.9	2.9	3.	÷	
	of Houses n Court.	o <sub>N</sub>	ಣ	cs 4	10	2	4	ಣ ೯	ર ⊢	4	œ	9	9	9	જ	cv	œ	œ	65	00	°00	
	ith of Ent-	Wic	11	જ ર	# 9	00	10	C? =	#	-	တ	2	2-	6	11	13	15	17	જ	4	9	
	STREET OR PLACE.		Great Richmond-street					Green street	Greenock-street	:		-										
	No.		812	813	815	816	817	818	830	821	822	823	824	825	826	827	828	829	830	831	833	_

The Privy at entrance be-	longs to front houses.	The Privies at entrance be-	C tong to iront nonses.				•		Wall divides 2 Court, Bent-st.																				(Wall divides 18 Court, Bis-	pham-street.						
	-4		-4	<u>-4</u> .	14	-M	24		-A		- Y		عد,			- 1			عدم ا		کئے	24	<u> </u>		24	عد	*	*	- A			2	4 .24	24	24	
back to back	back to back	back to back	back to back	back to back	back to back	back to back	back to back	back to back	back to back	back to back	back to back	back to back	back to back	back to back	back to back	back to back	back to back	back to back	back to back		back to back	back to back	back to back	back to back	back to back	back to back	back to back	back to back	back to back	hack to back	back to back	back to back	back to back	back to back	back to back	back to back
ce		cs	ce .	63 (	2	લ		_	63	-	67			2	67	2	23	2	2		-	ಣ	C)	က	67	ci	-	-	2		-		-		2	2
-	C,S	<u>در</u>			_		<u>თ</u>	C3				2	c1			_				-					_		_		_		٥	- 1	· —	2		
closed	closed	closed	closed	closed	closed	elosed	closed	closed		closed	closed	$_{ m closed}$	$_{ m closed}$							$_{ m closed}$	closed	closed	closed	closed	closed	closed	$_{ m closed}$	closed	closed	closed	Posolo	closed	closed	closed	closed	closed
8									open					open	open	open	open	open	open																	
								arched		arched	-	arched	arched	arched	arched	arched	arched	arched			arched	arched	arched	arched	arched	arched	arched	arched	arched	arched	arched	arched	arched	arched	arched	_
open	open	open	oben	oben	oben	open	oben		oben		oben				_,,				open	open									- 63			_ 10				oben
7. 6	3. 1	3	0 (		7 (	9	00	۰ ښ	0	<u>ه</u> ا		0	2.10			3 3		3.	9		5. 4	07	5	ى ن				۰ ن	2.10	2. 7	2. 7		2		3.0	4
80	cs.	00	න <u>අ</u>		_		01	ر د د د	9	7	27 (	27	c <sub>2</sub>	9	9	9	9	9	9	~	c <sub>2</sub>		27		27	c2			64	- 57	2				2	
<u>∞</u>	01	-	<del>တ</del> ်	. 9E	-	-	20		ന ·	<del></del> -		4,	9	c3	4	9	00	10	12	14	-	က	20	_	6	=	13	15	17	19	2	4	9	00	01	12
Grenville-street		Grosvenor-street				,		Hare-place		Harrison-street			:	Hedley-street						_	Henry Edward-street															
833	834	835	836	837	20 0	849	070	841	845	843	844	845	846	847	848	6 <del>1</del> 8	850	851	853	853	854	855	900	857	858	859	098	861	862	863	-864	865	866	867	808	698

	Remarks,																		٠	Paved Court,	(Back to back on the south	Vards on the north	Talus our thic for the	The houses front the Privies in rear of Christian-street.				m 1	The houses front the Frivies in rear of St. Anne-street.	Separate yards.	
	Court Houses Back to Back or Passage between,																														
ICI	Court House or Passa		back to back	back to back	back to back	back to back	back to back	back to back	back to back	back to back	back to back	back to back	back to back	back to back	back to back	back to back	back to back	back to back	back to back	back to back			back to back	back to back	back to back	back to back	back to back	back to back	back to back	back to back	back to back
WTQ1	of of or sets.	End.	67	0	20	67	-	က	-		23	67		-	87	67		-	_	23	,	<b>→</b>	-		87					(	.7
ח	Number and situation of Privies or Water Closets,	Side. End								\$				2				07			•	-									:>
OFF	Sit Sit Pl Wat	Entr.																	-					-			_	-	-		
LIVERFOOL, NORTH DISTRICT	Courts Closed or Open at Upper End.		closed	closed	closed	closed	closed	closed	closed			closed	closed	closed	closed	closed	closed		closed				closed								closed
I V E.N.F.	Courts (									l open	open	·						oben		oben		oben		open	open	open	open	oben	oben	open	
=	Nature of Entrance.							arched	arched	arched	arched		arched	arched	arched	arched	arched	arched	arched				arched								_
	Nat Enti		onen	Onen								oben				_		_		oben		oben		open	oben			oben	open		орец
	of Courts	oN In ni	Ft In 5. 6	100	က်			3.0	4.0	4.6			3.0	2.8		3.	3: 1	4.0		12.8		) 5	3,		4. 7		œ œ		7. 1	15.2	81
	of Houses Court.		6	. 0	1 01	2	-	ಣ	4	6	9	4	ಣ	23	000	00	4	4	9	10	(	xo	ന	-	2	c>	4	4	co	_	∞
	th of Ent-	Wid	=		2 20	30	22	-	<del>م</del>	20	c4	4	67	-	മ	5	<u></u>	87	4	9	-	xo 	-	ಣ	10	7	6	=======================================	13	-	<b>C</b> 21
	STREET OR PLACE.		1	remit remain-space				111 6.14	Highneid-Street				Hockenhall-allev										Holly-street							-	Hopwood-street
	No.		070	001	879	2 2 2	874	875	876	877	878	879	880	881	882	883	884	885	886	887		888	889	890	891	892	893	894	895	896	897

Full width. Full width. Full width. Full width. Full width. Full width.	Separate yards. Separate yards. Separate yards. Separate yards. Separate yards. (The Privies at the entrance of	2, 4, 6, and 8 Courts belong also to front houses.			(The Privies at entrance be-	long to front houses.	belong to front houses.		(The Privice at entrance be-	Full width.	Full width.	Full width.	Full width.	٠		The Privies at entrance be-	I long to mone moreces.
	passage between passage between passage between passage between passage between				,	passage between	passage between	passage between			t						
back to back back to back back to back back to back back to back back to back back to back		back to back	back to back back to back	back to back	back to back	back to back	back to back	back to back	back to back	back to back	back to back	back to back	back to back	back to back	back to back	back to back	Dack to pack
4-4-				81-	-				61					67	- 6		4
84					-	က											
८१ ४५ ४१		2	01010	7 -		64	4	61 6	1 61	<del>-1</del> 1	O 4	4	4 c	)	c	۱ ۵	7
closed closed closed closed				closed	closed										posolo	Ciosca	closed
open	open open open open	open	open	nedo		орен	open	open	oben	open	open	open	open	open	open		
					,				`								
open open open open open		open	open	open	open	open	open		open		open			open			oben
26.0 15.0 15.0 15.0	15:00 15:00 15:00 15:00 15:00	3.			3 <del>4</del>	3. 7	3.	3.	oc ∴ ∴	15.0	15.2	15.3	15.3	3.0			4. 9
**************************************		9	9 9	၁ 9	4 00	7	00	œ	2ο α	) t-	r- 1	. 9	9	x 0x	4	20	œ
4 9 8 0 2 4 5	Ter. Ter. Ter.	64	4 9	8 01	12	-	ന	23	r 0	, =	13	17	13	7.7	22	22	53
,		:				:											
Hopwood-street		Horatio-street				Hornby-street						•					
898 899 900 902 903	904 905 907 908 908	910	1113	913	915	917	010	919	920	921	923	924	956	927	928	930	931

	Remarks.		The Privies at entrance belong to front houses.	The Privies at entrance belong to front houses.	entrance houses.	entrance houses.		The privies at entrance belong to front houses.			Full width.	Full width, and paved.	Full Width.	Full width.		Full width. Enll width					•	Paved court.	Faved court.	ravea court.	
	Court Houses Back to Back or Passage between.				passage between	passage between	passage between	passage between	passage, between	passage petween								-							•
ICI.	Court Hous	•	back to back	back to back	back to back	back to back	back to back			back to kack	back to back	back to back	back to back	back to back	back to back	back to back	back to back	back to back	back to back	back to back	back to back	back to back	back to back	back to back	
SIL	of of or sets.	End	2	23	7	4	2	63	က	23 63							c	1	-	67	7		•	× -	-
H D	Number and Situation of Privies or Water Closets.	Side. End																-							
OKI	Nu Sit P Wat	Entr.	2		61	23	2	73		c≀	67	CJ F	G 0	<b>-</b>	67	40	4	-	-	61	C3	П	က		
LIVERPOOL, NORTH DISTRICT.	Court Closed or Open at Upper End.		closed	closed							closed	closed							closed		closed	closed	pesclo	posolo	20000
VERE	Court C Open a				open	open	open	open	open	open			oben	oben	open	oben	open	open	•	oben				oben	_
]	Nature of Entrance.																	1				arched	arched	arched	arcned
	Natu Entr		open	open	open	open	open	oben	oben	open				open			open		open	open	open				
	th of Ent- e to Court.	hiW ranc	Ft In 4. 9	5. 1	13.2	13.0	13.2	4.	4. 0	: : : :	15.0	15.0	17.6	15.0	15.0	19: 1	2 0	5.5		13.0	12.9	9.6	8.10	14· 0	
	of Houses Court.	.oV ai	10	5	12	12	12	10	2	t~ α	9	က	0 ;	12	20	200	2 5	9 9	9	12	12	-	67	9 -	-
	erruoO to testreet	ui oN	31	33	35	17	89	41	43	24	9	<b>x</b>	10	2 4	16	8 2	020	242	26	28	30	32	34	ဗ္ဗာ ဇ	3
	STREET OR		Hornby-street																						_
	No.		932	933	934	935	936	937	938	939	941	945	943	945	946	947	948	950	951	952	953	954	955	956	200

	Separate yards. Separate yards. Separate yards. Separate yards. Sonarate yards.	Separate yards.  (Wall divides 2 Court, Lionel-	street, back to back on the west side, and back to	Staveyard on the east.	a Courts out of this, with passages between, and se-	Back to yards.											Built in yard of front house.				Open to vard.				The privies at entrance belong to front houses.
					passage between							passage between											0		
back to back		back to back		back to back	back to back		back to back	back to back	back to back	back to back	back to back	Dack to Dack	back to back	back to back	back to back	back to back	hank to hank	back to back		back to back		back to back	back to back	back to back	back to back
2			61	64	-	_	67 -	-	-	٦.	٠.	-		_	_	~ ~	- 6	(n)	1 wc			-	24 0	-	67
_				67	61																83				_
_						-									_			-		~					61
closed									closed	closed	closed	closed		closed					closed	closed					
	open open open	oben	open	open	open	open	open	open					open		_	open							open		open
arched						****			arched	arched	arched	arched		arched	arched	arched	arched		arched			arched	arched	arched	
	open open open		open	open		open	open				-		open	'				open	•	open	open				oben
3.	15.0 15.0 15.0	15.0	6. 1	5. 3 3. 0	10.8	0.9	9 <del>(</del>	5.10	8	3.0		9 69	2.10	2.8	٠ ښ	က်င်	. 6	, eo	3.0	5.	10.2				3.0
		12	61	4.0	24	80	96	1 4	-	61.	4 0	1 00	9	_	~	۰ د	3	18	-	2	4	63 (	23 60	01	9
40	Ter. Ter. Ter. Ter.	Ter.		وية دو	-	-	<b></b> 00	10	0 01	4,0	၁၀	0.0	12	77	9	8 6	22	-	-	က	20	0	20 10		6
Hornby-street			Hunter-street			Ilford-street	Johnson-street											Islington	Juvenal-place			Mew-street			
œ	959 960 961 963	64	965	996	896	696	970	272	973	7.4	976	377	978	979	200	981	983	984	985	986	987	886	066	991	263

													_																	
REBARKS.		The privies at entrance be-	The privies at entrance be-	tong to from houses.																					,		ě	*		
Court Houses Back to Back or Passuge between.																											0			
Court Hous		back to back	back to back	back to back	back to back	back to back	back to back	back to back	back to back	back to back	back to back	back to back	back to back	back to back	back to back	back to back	back to back	back to back	back to back	back to back	back to back	pack to pack	back to back	back to back	back to back		back to back	back to back	back to back	back to back
and of or sets.	End.	8	23	2	21		67					-		27	23	23	2	63	Ġ	83	22	67	23	87	23	2	2	1	2	~
Number and situation of Privies or Water Closets.	Entr. Side.											-	4																	
Siis P Wa	Entr	67	~~~			2		67	67				1 wc				_							_						
losed or Upper	į				closed	closed	closed	closed		closed		closed	closed   1 wc	closed	closed	closed	closed	closed	closed	closed	closed	closed	closed	closed	closed	closed				
Court Closed or Open at Upper End.		open	open	oben					oben		oben																onen	open	open	oper
Nature of Entrance.					arched							arched	arched	arched	arched	arched	arched	arched	arched	arched	arched	arched	arched	arched	arched	arched	arched	arched	arched	arched
Nath Enti		open	open	open	onen	open	open	open	open	open																				
th of Ent-	wid wid	Ft In 3: 0	6. 2		9. 9. 0. 4		9.c	_	6.4		6.2	2.11	3. 4	3.10	2.9	2; 8	3.0	3.0	2.8	2.9	2.9	5. 9	3.	2.10	2.9	60	3.10	2.10	3.0	3. 0
of Houses	,oV ni	٤	9	9	61 9	9 9	9	9	9	9	9	00	9	23	87	83	2	83	2	2	2	8	8	2	22	က	4	63	2	-
of Court he Street.	,oN in ti	=		15	01 4		00	10	12	14	16	31	4	_		.c	2	6	11	13	15	17	19	21	23	25	22	4	9	∞
STREET OR PLACE.		Kew-street										treet		Lace-street																
No. ST		993 Kew-s		95	96	86	66	00	10	02	33	04   Kev-street.	_		-	8(	60	01	-	2	65	4	5	9	2	8	- 6	0	-	
, ž		ő	, či	ŏ; —	966	6	ŏ	10(	100	100	100	100	100	10(	100	100	100	101	101	101	101	101	101	101	101	101	101	102	102	102

							The Privy at entrance belongs	The Privies at entrance be-		The Privies at entrance be-	The Privies at entrance be-	long to front houses.	The Privies at entrance be-	(The Privies at entrance be-		Wall divides 3 Court, Craven	helong to front houses	(Wall divides 5 Court, Craven-	street. Frivies at entrance	(Wall divides 7 Court, Craven-	street. Frivy at entrance belongs to front houses	(Walldivides 11 Court, Craven-	street. Privies at entrance	( Wall divides 13 Court, Craven.	street. Privies at entrance	( belong to front houses. Separate vards.	Separate yards.	Separate yards.
											•															passage between	passage between	passage between
back to back	back to back	back to back	back to back	back to back	back to back	back to back	back to back	back to back		back to back	back to back		back to back	hack to back	Topo on woman	back to back		hools to bools	Oach to oach	hook to hook	Dack to Dack	hoofe to hoof	Dack to Dack		back to back			back to back
- 5	•		-	0	-		-	જ		જ	જ		જ	8	!	≎5		c	≀	e:	•	٠	,		24			
		_		_						_		_							_			_	_					8
	2	2				_	_	cv		CS.	**		ex			2		G	! ——			- C	·					_
		,	closed	closed	closed						closed																	closed
open	open	open			8	nado	oben	open		oben			oben	open	•	open		open	4	open	•	onen	· ·	1	nado	open	open	open
arched	arched	arched	arched	arched	arched									-														arched
					8	nado	oben	open		oben	open		oben	open		open		open	-	open	4	open	4	8	nodo	open	open	
e e	2.10	2.10		2.10			 ဗ်	3.0		 ස	3.0		ت ش	10.01		3.		3. 6		ر چ		3.				15.0		3.0
4 61	2	07 (	20 00	9	۰ -	-	4	4		4	4		ဗ	=		4		4		-41		4		-				8
10	14	16	∞	က	ء م	4	-	က		co	7		G	જ		731		9		20		10		2	?	Ter.	Ter.	-
Lace-street			Lad-lane		Laird-nlace		Lambert-street																			Latimer-street		Lancelot's-hey
1023	1025	1020	1028	1029	1031		1032	1033	1001	*001	1035	9001	0601	1037		1038		1039		1040		1041		1042		1043	1045	1046

٠	Remarks.		(Wall divides 2 Court Horatio- street, and two of the Privies at entrance belong to front houses.	Wall divides 4 Court, Horatio- street, and two of the Privies at entrance belong to front houses.	Wall divides 6 Court, Horatio- street, and two of the Privies at entrance belong to from houses (Woll divides Court House)	street, and two of the Privies at entrance belong to front houses.				•		
	Court Houses Back to Back or Passage between.											•
ICT	Court Hou	٠	back to back	back to back	back to back	back to back	back to back back to back back to back	back to back back to back back to back	back to back back to back back to back	back to back back to back	back to back	back to back back to back back to back
ISTR	and n of or osets.	End.						e: e	٧ ⊢	ଟ	€ द	१०० न
LH D	Number and Situation of Privies or Water Closets.	Side							₹ € ₹			
NOR.		En tr.	4		4					~~	2 04 0	3
)OL, 1	losed or t Upper						closed	closed			closed	closed
LIVERPOOL, NORTH DISTRICT	Court Closed or Open at Upper End.		open	open	open	open	open	uedo	open open	open	oben	nedo
17	Nature of Entrance,						arched	arched arched arched	arched	arched	arched	arched arched
	Natu Entr		open	open	open	oben	open			open		
	th of Ent-	Mid ran	Ft In	4.4	7.10	7. 6	3.0 2.10 2.10	- 0 0 c	2.0 2.10	4 ℃ 11 ° °		0 H
	of Houses n Court.	oV i	9	9	9	9	440	17	ဗေမ	ာဗဟ	∞ ⊆	10
	of Courts.	oN ni	-	ေ	νo	٠.	ex ≠ • • •	100	2400	11	e	200
	PLACE.		eet				•				reet	ne
	STREET ON PLACE.		Lawrence-street				Leeds-street .		٠		Lightbody-street	Lime-kiln-lane
	No.		1047	1048	1049	1050	1051 1052 1053	1055 1056 1057	1058	1061	1063	1065

/ The Water Closets are in the	cellars. Privies at entrance		-			,		Height of entrance, 5 feet.						Wall divides 4 Court, Rich-		Wall divides 8 Court, Rich-	CWALL dinides 10 Course Disk	mond-row.								•	
back to back back to back back to back back to back back to back back to back back to back back to back back to back	back to back	back to back	back to back	back to back	back to back	back to back	back to back	back to back	back to back	back to back	back to back	back to back	back to back	back to back	back to back	back to back		back to back	back to back	back to back	back to back	back to back	back to back	back to back	back to back	back to back	DRCK to Dack
छंञल -		-	.8	-	53	-	_	- (	.v -	_	<del>-</del> 4	*		c,	-	Ç6		c≀	_	_	_	2	-			०२ ०	.5
P4			०२				~					4 WC	_											_	_	Ç.S	_
# # # # # # # # # # # # # # # # # # #	3 4 2	CS.			7	٦,		<b>D</b> -	0 7	p			7		p				q					9	7	7	-
closed closed closed elosed	closed				closed	closed	closed	closed	elosed	closed		-	closed		closed				closed			elosed	closed	closed	closed	closed	crosed
open open open		open	open	oben	•						oben	oben		open		oben	•	oben		open	oben						
arched	arched	arched	parched				arched	arched						arched	arched				arched	arched					arched		_
open open open open			oben	uado	open	open			oben	open	open	oben	oben			open		oben			oben	oben	oben	oben		oben	oben
4.7.4.8.4.7.8. 010000000000000000000000000000000000	35	0 %			3.	9		x	œ o	0			œ	3.6	2.10	8	_	0 6	6	5.6	6		9	9 &	#		?
<b>84854878</b>	જ	લ્ય લ	- n	4 -34	9	9	<del>-</del> # :	-	<b>a</b>	?	20	4,	-	4	cs.	-		9	-	-	-#	ᅰ	cs.	_		č2 .	4
40003418	-	က	±26 ←			ඓ	رن	#	9	7	က	Ter.	-	က	20	1-		ä	25	4	1	_	හ	ū	7	<u>.</u>	11
<u></u>	Lionel-street		Tiveslev-nlace	London-road	Love-lane		Lower Milk-street						Lower Myrtle-street								McViccar-street	McKee-street					
1067 1066 1070 1071 1073 1073	1075	1076	1077	1070	1080	1081	108:5	1083	1084	1085	1086	1087	1088	1080	1090	1001	-	1093	1093	1001	1095	1096	1097	1098	1099	1100	1101

	REMAPKS,						Ileight from footway, 4 feet 2 inches—2 steps down:	height inside, 6 feet 2 in.										Paved court,							Separate vards.			
	Court Houses Back to Back or Pussage between.																								nassage hetween	0		
MICI.	Court Hous		back to back	back to back	back to back	back to back	back to back	back to back	back to back	back to back	back to back	back to back	back to back	back to back	back to back	back to back	back to back	back to back	back to back	back to back	back to back	back to back	back to back	back to back	Dack to Dack	back to back	back to back	1000
101	of or ets.	End.	П	ಣ					2		-			-	-					-				22		-		4
ı	Number and Situation of Privies or Water Closets.	Sice.				٦	H			67		-		1		_	-	,	-		-	67	4	_	#	-		
OKI	Situ Pr Wate	Ent.			01	_		-			(	Ν.						-	•	-			-	-		1		
LIVERFOOL, NORTH DISTRICT.	losed or Upper		closed	closed	closed	closed	closed	closed	closed	closed	closed	closed	closed	closed	closed	closed	closed	closed	closed		closed	closed	closed	605010	closed	closed	closed	•
IVENE	Court Closed or Open at Upper End.																			open	Lodo			oben			onen	
4	Nature of Entrance.				arched		arched	arched	arched	arched	arched	arched	arched			arched	arched	arched	arched	arched	arched	arched	arched	arched	arched		arched	la: caca
	Nati		open	open		open	•							open	open					onen					onen			
	dth of Ent- ce to Court	ran ran	Ft In			3.0	2.8	2.8		3.0			0 0 0 0			3,	4. 0			3.10	2.5		3.0	÷ 3		4. 0	00	5
	of Houses	Į.	35	1	41	~ oo	ಣ	cc	4	12	н.	4 4	4 6	4		2	rO	01	24 1	റ ബ	००	63	4	ണ <del>-</del>	# 66		- 9	2
	JuneOllo c Jaerts eff		===	?≀	П с	0	ಣ	7.0	7	6	64 .	4 4	) oc	10	12	14	16	8 2	020	2 4	26	28	30	27.5	÷	87	4 -	•
						:	:									-	-											:
	STREET OR PLACE.		McKee street .			Maddock street	Maguire-street																		Waiden's oreen	0	Wansfield-street	national and and and and and and and and and and
	ż		11(2	1 ::	111.4	1106	1107	1108	1109	1110	1111	1112	1114	1115	11116	11117	1118	1119	1120	1121	1123	1124	1125	1126	1198	1129	1130	1011

1132		65	œ	3		archad onen	noud	_	-	-	-	Look to Look		(Wall divides 10 Court. Bir.
							Todo					Dack to Dack	,	kett-street.
1133	ı	20	00	3.		arched	open	1	2		-	back to back		Wall divides 12 Court, Bir-
1134	•	69	00	2.10		arched	oben				2	back to back		kett-street.
1135	Marlborough-street	-	-	3.0		arched		closed	8			back to back		{1 privy at entrance belongs
1136		က		2.10		arched		closed			-	back to back		to front houses.
1138		2 5		<del>4</del>	nedo	,	open				67 6	back to back		
1139		6	-	2.10	1	arched	inod o	closed		2	3	back to back		
1140 1141		13 11	တ မ	6.10	open			closed		-	61 0	back to back		
1143		15	9	4.10	open		open				, 61	back to back		Wall divides 18 Court, Midg-
1143		17	8	6.	uouo		·		_		2	back to back		( hall-street. ( Wall divides 20 Court. Mido-
1144					124		nodo							hall-street.
#11			4	01.9	oben		oben				01	back to back		
1145		21	4	6.10	open		open				2	back to back		Wall divides 22 Court, Midg.
1146		23	-	.; ∞		arched		closed				back to back		( hall-street.
1147		<b>∞</b>	22	0 -	oben			closed			Çł	back to back		
1148		4.0	٠. د	99	oben		oben				03 0	back to back		
1150	Members	۹ -	n c	-	oben	-	oben		,		.,,	back to back		
122	trad bone	<b>-</b> 07	0 a	_	0000	arched		closed	_		-	back to back		
1152		000	2 4		nodo	arched	onen	nosoro				back to back		
1163		4	4	3. 5		arched		closed	Ç1		-	back to back		
1164	Meadow-street	-	2	5.		arched	oper		1		67	back to back		(1 privy at entrance belongs
1155		တ	-			arched	open				-	back to back		to front houses.
1156			07 (	<del>6</del>		arched	open				Ç.§	back to back		
1150	Widehall stroop		23 C	ە د ن		arched	oben				01 0	back to back		
001	····· ponsingment	•	3			arcned	olen				:1	back to back		
1159		တ	9	is is	open		open				3	back to back		Wall divides 2 Court, Stock-
1160		22	9	10-10	oben		oben				Ç1	back to back		Wall divides 4 Court, Stock-
1161		~0	မှ	6.10	oben			closed			87.0	back to back		dale street.
1100		-	-1	*			-	closed	-	-	.7	back to back		

LIVERPOOL, NORTH DISTRICT

	,																													_	
	REMARES,							Inis Court now taken down.			٠				Full width.	Open to yards, and full width.	Verds yaids, and open to			Commete monde and once to	Separate yaius, and open to	yaid:									
RICT.	Court Houses Back to Back or Passage between.		hack to hack	back to back	back to back	back to back back to back	Dack to Dack	back to back	back to back	back to back	back to back	back to back	back to back	back to back	back to back			back to back	back to back	back to back		back to back	back to back	back to back	back to back	back to back	back to back	back to back	back to back	back to back	Dack to Dack
ISL	of of ets.	End	-	+		N 6.	3	63	-	co.	C3 -	_	01 0	N 0	24	•		4	- 0	. 70		4	4	4	-	C4	co	87	c3 (	29 0	20
H D	Number and Situation of Privies or Water Closets.	Etr. Side.																	-								_				-
ORT	Nur Situ Pr Wat	Etr.		1 wc											C	:							_				,	20		-	_
LIVERPOOL, NORTH DISTRICT	Court Closed or Open at Upper End.		closed		closed	closed		closed	closed					ومتمام	nagora										ologed	pesolo		pesolo	1000	crosed	-
VERI	Court Open									oben	oben	open	open	open	oper	1	oben	open	open	оры	open	open	oben	oben			oben	1	oben	onon	n north
LI	Nature of Entrance.		arched	arched	arched	arched		arched	arched			La d'and	arched	-				,			arcined				arched	arched				archad	ומו כוומות
	Nati									obeu	nado	ohen		onen	open		пафо	oben	open	Toda Toda		open	oben	oben			oben	open	oben	Todo	
	idth of Ent- itueOourt.	Tan		000		9 0		0 0	3		0 0		9 G	12.0	9 6	6.5	) )	9	7 . 4		o o		0		7.70	01.7		01.0			5
	of Houses.				10 C				4						91		9	4	20 kG	,	4	4	4			_	9 0		_	2 00	>
	the Street.	ni	11	67 7	# 4	000	10	12	4.	10	200	2 6	3 6		۱ –	E			20 10	1	•	63	41 0	0,	<b>-</b> 0	9 ×	3 0	- 0	. <del>.</del>	67	3
	STREET OR PLACE,		Midghall street											Mile-end				Milli-lane				Mill-street East		Wilton-street							
	No.		1163	1164	1166	1167	1168	1169	1171	1179	1173	1174	1175	1176	1177	1178	0 1	1179	1181	1189	7011	1183	1184	1100	1100	1100	1100	1190	1191	1192	

	(Back to back on the west side, and back to passage on the south side.	The Privies at the side belong to front houses.	The Privies at the side be-		Back to back on the east side, and back to passage on the west side.	Wall divides 3 Court, Glad- stone-street.		Back to back on west side, and back to yard on the east side.
back back back back back back back back		Dack	back back	back back back back		back back	back back back back back	pace parameter p
back to back back to back back to back back to back back to back back to back back to back back to back back to back back to back back to back		back to back	back to back	back to back back to back back to back back to back		back to back	back to back back to back back to back back to back back to back	Dack to back
		- 67	જ જ	ର ର ର ର	-	ର ର	ରାଜ୍ୟ କ୍ଷ୍ୟ	N 04
-	- C1		ন্থ	ন				
							∞,	
closed			closed	closed	closed	closed	closed closed closed closed closed	closed
open open open open open open open	open	nado		open open open		open		
arched				arched		arched		arched
open open open open open open open			open	open open	open			nado
4.5.4.6.0.0.0.0.0.0.0.0.0.0.0.0.0.0.0.0.0.0	4.0	4. 6	4 4 6	3. 0 3. 0 10. 3	12.0			r ::
~~~~~~~~~~~~~~~~~~~~~~~~~~~~~~~~~~~~~	17		e 12	10 m co m	œ		23-215	, ro
24 4 8 8 0 2 4 4 8 1 B		9 9	8 01	5,674.0	63	4 9	8 9 2 7 7 9 9 8 9 7 7 9 9 9	50
Milton-street	Nash Grove			Nash-street	Naylor-street			
1194 1194 1196 1196 1199 1199 1200 1201 1203	1204	1206	1207	1209 1210 1211 1212	1213	1214	1216 1217 1219 1220	1222

	,																				
	REMARKS.		Back to back on the east side,	west side.	Taved Court.	long to front houses, and full width.		Faved Court, full width.	Separate yards. Separate yards.			(The Privies at entrance be.	long to front houses.	The Privies at entrance belong to front houses.	The Privies at entrance belong to front houses.	The Frivies at entrance belong to front houses.	The Privies at entrance belong to front houses.	The Privies at entrance be-	· socioni di ci ci ci ci ci ci ci ci ci ci ci ci ci		
	Court Houses Back to Back or Passage between.								Passage between	0	٠			, 1 <sub>2</sub>							
KICT.	Court Hous			1. 1. 1. 1.	Dack to Dack	back to back	back to back	back to back		back to back	back to back	Dack to Dack	back to back	back to back	back to back	back to back	back to back	back to back	back to back	back to back	Dath to dath
TST	of of or eets.	End		c	25	જ	જ				c	₹ (	cs.	દર	०२	≈	7	०२	c	> 01 >	₹
1	Number and Situation of Privies or Water Closets.	Side.					•	.v													
OKI	Situ P. P.	Ent.	6	٠ -	-	જ		Н		Н	C)	०२ ।	cs 	જ	જ	०२	જ	લ્ય	०२ ०	१ दर द	₹
LIVERFOUL, NORTH DISTRICT.	Court Closed or Open at Upper End	!			closed	closed	closed	closed	closed	closed	closed	closed	ومورو	closed	crosed	closed	ciosea	closed			
I V ERF	Court C Open al	i	nego		oben				open	24									onen	open	Toda
3	Nature of Entrance.		Prohod	arched ball	arciied	arched	arched	arched			arched	to to									
	Nate Enti								open	open	•		oben	open	open	open	open	open	open	open	4
	ith of Enr-	ran	Ft In		<b>₹</b>	က က	5.5	5.0	21.2	.÷	ئەن ئەن		۰ ش	3. 0	3.0	3.0	3.0	3.0		00 C	,
	of Houses	i I	α			9	40		တသ		4 00	, ,	9	9	9	9	9	9	12	12	-
	of Court	eN.	22	-	•	က	101	- 6	Ter. Ter.	-	ಲ ಸ	1 1	_	6	Π	13	15	17	19	23	-
	STREET OR PLACE,		Navlor-street						Newport-street	Newsham-street				4							
	No.		1223	1994		1225	1226	1228	1229 1230	1231	1232	1001	1234	1235	1236	1237	1238	1239	1240 1241	1242 1243	

CThe Privies at entrance he.	long to front houses.	Back to back on the east side	and back to yard on the	The Privies at entrance be-	Section of Great			•			Built in yard of house.	· Entrance height from footway	three feet, three steps down,	heigh 5 feet 8 inches inside,	and built in yard of nouse.					No Privies.					Paved Court.					Wall divides 7 Court Vaux-	( nan-road.				
,	back to back	Dack to Dack		back to back	back to back	back to back	back to back	back to back	back to back	back to back			-		1 1 1 1 1 1	Dack to back	back to back	back to back	back to back	back to back	back to back	back to back	back to back	back to back	back to back	back to back	back to back	back to back	back to back	back to back	1. 1. 4. 1. 1.	back to back	back to back	back to back	back to back
_	_	-	જ	જ	-	?/	-	≎≀	-	-	7		-		-		_	∵≀	71		_	જ	77	??	24	ત્ર	-	77	ล	જ	-	-	•		2
_										_						_	_		_								_								
_		-	್≀			_										_	_	_		_				_	_	_					_		_	_	_
				closed	closed	closed	closed	closed	closed	closed	closed		closed			crosed	closed	closed	closed	closed		closed	closed	closed		closed	closed	closed	closed	closed	ومواو	closed	2020		closed
	open	1010	lopen																		oben				open								open	oben	
_					arched	arched	arched	arched	arched	arched	arched		arched		Lorlond	arched	arched	arched	arched			arched	arched	arched	arched	arched	arched	arched	arched	arched	-	arched	arched	arched	arched
	open	1	oben	open																open	open														
-6	9	>	ಣ	<u></u>	3.0						01.		3.0		3	2 5	- (	01.		0	5	ج ت		<del>ک</del> ښښ	0.0		3. 10	0	2	3.10		7 0	3 6		
- 0	0 60	_	90	9		_	<b>₹</b>		_		ે જ		G 3		-	3	· v	.,	-4"	-	_	4		 9	9	21 20	<u>ري</u>	9	4	3	-	4 6		2	
_	# 9	)	<u>∞</u>	જ		: :	5	2		=	οı		4		=	- 0	0 9	9	7.7	_	در	<u>ب</u>		. د	1:			63	<del></del>	9	-	- 67	৽৽৽	-#	2
Morrolana atana	Nowshall-suret			Nicholas-street	North-street														_	Northampton-street											1	TAOLIIS-SILGER			Oil-street
	1245		1246	1247	~	$\overline{}$	_	_	67	1253	4		1255	_		0 1	_	20	ō.	0	=	67	က္သ	7.	55	1366	2	89	6	1270	-	٠.	> 00	1274	1275

	Remarks.		Court removed . weach	built.				de 14						The Privies at entrance be-	Clong to iront houses.				(Paved, and Privy at entrance	c perongs to irone nouses.										
LIVERPOOL, NORTH DISTRICT.	Court Houses Back to Back. or Passage between.			- ele	back to back	back to back	back to back	back to back	back to back	back to back	back to back	back to back	back to back	back to back	back to back	back to back	back to back	back to back	back to back	back to back	back to back	back to back	back to back	back to back	back to back	back to back	back to back	back to back	back to back	back to back
COOL, NORT	Number and Situation of Privies or Water Closets.	End. Side. Entr.			61	दर <i>व</i>			4 63		c?	63	ς×	63	¢,	1	Cs.	67	1 1	c,			C? (	\$2.0	25.0	SN (	25.0	7 C	2 6	2 63
LIVER	Court Closed or Open at Upper End.				oben	open	nedo	open	closed	closed	closed	closed	closed	closed	closed	oben	oben	ciosed	oben	closed	closed	closed	closed	closed	closed	closed	closed	closed	closed	closed
	Nature of Entrance.					arched			arched	arched	oben	open	oben	oben	open			oben	arched	arched	arched	arched	oben	open	oben	oben	open	open	open	open
	of Houses in Court, dth of Ent- ce to Court,	ı l	Ft In	•	က			6 2.10	ió	6 3.4		6.	0 • <del>*</del>	10 8 5	8 -4	5 5 0 0	ю 60	4.0	1 15.8	2 2.10	÷	<u>چ</u> ښ،	o €	5 0	4 -	4 -	10 4. 0	1 · ·	4.0	0
	of Court the Street.	o <b>N</b> ni	-	٦	က	ا ي	- 0	=	13	-	go 1	0		o.	11	23	15	17	19	2	4	9	00 5	91	77	14	10	000	22	24
	STREET OR PLACE.			Orange-street						Oriel-street																				
	No.		1076	1610	1277	1578	1080	1981	1282	1283	1284	1285	1580	1287	1288	1289	1290	1291	1292	1293	1294	1295	1296	1881	1000	1900	1900	1302	1303	1304

Separate yards.	(The houses front the Privies in rear of Pal Mall.		Separate yards, and the houses front the Privies in rear of Prussia-street, and open to yard,		The Frivy at entrance belongs to front houses.
Passage between					
back to back back to back back to back back to back back to back back to back	back to back back to back back to back back to back back to back back to back	back to back back to back back to back back to back back to back back to back	Dack to Dack	back to back back to back back to back back to back back to back back to back back to back	back to back back to back back to back back to back back to back back to back
ଅଷ୍ଟ୍ୟ ଅ	α	- es		<b>ରେ ରେ ରେ ରେ ରେ ରେ</b>	ଟ ଟ ଟ ଟ
es .	લલ	1000			<u> </u>
H		•	??		හ <del>4</del>
closed closed closed closed closed closed	closed closed closed closed	closed	closed	closed closed closed closed closed closed	
open		open open open	open	oben	open open open open
arched arched	arched arched arched arched	arched arched arched	arched		
open open		open	open	open open open open open open open	
40000000 0000000	8. 4. 4. 4. 6. 4. 6. 4. 6. 4. 6. 4. 6. 4. 6. 4. 6. 4. 6. 4. 6. 4. 6. 4. 6. 4. 6. 4. 6. 4. 6. 4. 6. 4. 6. 4. 6. 4. 6. 4. 6. 4. 6. 4. 6. 4. 6. 6. 4. 6. 6. 4. 6. 6. 4. 6. 6. 4. 6. 6. 4. 6. 6. 4. 6. 6. 6. 6. 6. 6. 6. 6. 6. 6. 6. 6. 6.	\$ \$ \$ \$ \$ \$ \$ \$ \$	2· 10	8 : 9 : 9 : 9 : 9 : 9 : 9 : 9 : 9 : 9 :	10.2 11.0 6.10 6.10 10.2 10.2
010004700				444444	0 00000
26 30 30 30 1 3	0 40mm	124000	17 17	1870 450 B	4 9 8 0 2 4
Oriel-street Ormond-street	•			Paul-street	
1305 1306 1307 1309 1310	1312 1313 1314 1315 1317	1318 1319 1320 1321 1322 1323	1324	1326 1327 1328 1329 1330 1331 1333 1333	1334 1335 1336 1337 1338

No.   Street on Place.   Control Each   Miles   Miles   Miles   Miles   Miles   Miles   Miles   Miles   Miles   Miles   Miles   Miles   Miles   Miles   Miles   Miles   Miles   Miles   Miles   Miles   Miles   Miles   Miles   Miles   Miles   Miles   Miles   Miles   Miles   Miles   Miles   Miles   Miles   Miles   Miles   Miles   Miles   Miles   Miles   Miles   Miles   Miles   Miles   Miles   Miles   Miles   Miles   Miles   Miles   Miles   Miles   Miles   Miles   Miles   Miles   Miles   Miles   Miles   Miles   Miles   Miles   Miles   Miles   Miles   Miles   Miles   Miles   Miles   Miles   Miles   Miles   Miles   Miles   Miles   Miles   Miles   Miles   Miles   Miles   Miles   Miles   Miles   Miles   Miles   Miles   Miles   Miles   Miles   Miles   Miles   Miles   Miles   Miles   Miles   Miles   Miles   Miles   Miles   Miles   Miles   Miles   Miles   Miles   Miles   Miles   Miles   Miles   Miles   Miles   Miles   Miles   Miles   Miles   Miles   Miles   Miles   Miles   Miles   Miles   Miles   Miles   Miles   Miles   Miles   Miles   Miles   Miles   Miles   Miles   Miles   Miles   Miles   Miles   Miles   Miles   Miles   Miles   Miles   Miles   Miles   Miles   Miles   Miles   Miles   Miles   Miles   Miles   Miles   Miles   Miles   Miles   Miles   Miles   Miles   Miles   Miles   Miles   Miles   Miles   Miles   Miles   Miles   Miles   Miles   Miles   Miles   Miles   Miles   Miles   Miles   Miles   Miles   Miles   Miles   Miles   Miles   Miles   Miles   Miles   Miles   Miles   Miles   Miles   Miles   Miles   Miles   Miles   Miles   Miles   Miles   Miles   Miles   Miles   Miles   Miles   Miles   Miles   Miles   Miles   Miles   Miles   Miles   Miles   Miles   Miles   Miles   Miles   Miles   Miles   Miles   Miles   Miles   Miles   Miles   Miles   Miles   Miles   Miles   Miles   Miles   Miles   Miles   Miles   Miles   Miles   Miles   Miles   Miles   Miles   Miles   Miles   Miles   Miles   Miles   Miles   Miles   Miles   Miles   Miles   Miles   Miles   Miles   Miles   Miles   Miles   Miles   Miles   Miles   Miles   Miles   Mile							_	-					_		_			-	_									
Paul-street		REMABES.											Full width.	Full width:	Full width.	Full width.	Full width.	Full width.	Full width.	Full width.	Full Width.	Separate vards.	(The Privies at entrance be-	long to front houses. Sepa-	( rate yards.	long to front houses, and	separate yatus.	
Paul-street		es Back to Back age between.																										
Paul-street   Paul-street   Paul-street   Paul-street   Paul-street   Paul-street   Paul-street   Paul-street   Paul-street   Paul-street   Paul-street   Paul-street   Paul-street   Paul-street   Paul-street   Paul-street   Paul-street   Paul-street   Paul-street   Paul-street   Paul-street   Paul-street   Paul-street   Paul-street   Paul-street   Paul-street   Paul-street   Paul-street   Paul-street   Paul-street   Paul-street   Paul-street   Paul-street   Paul-street   Paul-street   Paul-street   Paul-street   Paul-street   Paul-street   Paul-street   Paul-street   Paul-street   Paul-street   Paul-street   Paul-street   Paul-street   Paul-street   Paul-street   Paul-street   Paul-street   Paul-street   Paul-street   Paul-street   Paul-street   Paul-street   Paul-street   Paul-street   Paul-street   Paul-street   Paul-street   Paul-street   Paul-street   Paul-street   Paul-street   Paul-street   Paul-street   Paul-street   Paul-street   Paul-street   Paul-street   Paul-street   Paul-street   Paul-street   Paul-street   Paul-street   Paul-street   Paul-street   Paul-street   Paul-street   Paul-street   Paul-street   Paul-street   Paul-street   Paul-street   Paul-street   Paul-street   Paul-street   Paul-street   Paul-street   Paul-street   Paul-street   Paul-street   Paul-street   Paul-street   Paul-street   Paul-street   Paul-street   Paul-street   Paul-street   Paul-street   Paul-street   Paul-street   Paul-street   Paul-street   Paul-street   Paul-street   Paul-street   Paul-street   Paul-street   Paul-street   Paul-street   Paul-street   Paul-street   Paul-street   Paul-street   Paul-street   Paul-street   Paul-street   Paul-street   Paul-street   Paul-street   Paul-street   Paul-street   Paul-street   Paul-street   Paul-street   Paul-street   Paul-street   Paul-street   Paul-street   Paul-street   Paul-street   Paul-street   Paul-street   Paul-street   Paul-street   Paul-street   Paul-street   Paul-street   Paul-street   Paul-street   Paul-street   Paul-street   Paul-street   Paul-street   Paul-street	RICT.	Court House		back to back	back to back	back to back	back to back	back to back	back to back	back to back	back to back	back to back	back to back	back to back	back to back	back to back	back to back	back to back	back to back	back to back	back to back	back to back		back to back		back to back	back to back	
Paul-street   Nature of Court   Paul-street   Nature of Entrance   Paul-street   Nature of Entrance   Paul-street   Nature of Entrance   Nature of Entrance   Nature of Entrance   Nature of Entrance   Nature of Entrance   Nature of Entrance   Nature of Entrance   Nature of Entrance   Nature of Entrance   Nature of Entrance   Nature of Entrance   Nature of Entrance   Nature of Entrance   Nature of Entrance   Nature of Entrance   Nature of Entrance   Nature of Entrance   Nature of Entrance   Nature of Entrance   Nature of Entrance   Nature of Entrance   Nature of Entrance   Nature of Entrance   Nature of Entrance   Nature of Entrance   Nature of Entrance   Nature of Entrance   Nature of Entrance   Nature of Entrance   Nature of Entrance   Nature of Entrance   Nature of Entrance   Nature of Entrance   Nature of Entrance   Nature of Entrance   Nature of Entrance   Nature of Entrance   Nature of Entrance   Nature of Entrance   Nature of Entrance   Nature of Entrance   Nature of Entrance   Nature of Entrance   Nature of Entrance   Nature of Entrance   Nature of Entrance   Nature of Entrance   Nature of Entrance   Nature of Entrance   Nature of Entrance   Nature of Entrance   Nature of Entrance   Nature of Entrance   Nature of Entrance   Nature of Entrance   Nature of Entrance   Nature of Entrance   Nature of Entrance   Nature of Entrance   Nature of Entrance   Nature of Entrance   Nature of Entrance   Nature of Entrance   Nature of Entrance   Nature of Entrance   Nature of Entrance   Nature of Entrance   Nature of Entrance   Nature of Entrance   Nature of Entrance   Nature of Entrance   Nature of Entrance   Nature of Entrance   Nature of Entrance   Nature of Entrance   Nature of Entrance   Nature of Entrance   Nature of Entrance   Nature of Entrance   Nature of Entrance   Nature of Entrance   Nature of Entrance   Nature of Entrance   Nature of Entrance   Nature of Entrance   Nature of Entrance   Nature of Entrance   Nature of Entrance   Nature of Entrance   Nature of Entrance   Nature of Entrance   Nature of Entranc	DIST	of of	End.	Н										4	4	4	4	. sc	41 4	41 -	# 4	+						
Paul-street   Nature of Court   Paul-street   Nature of Entrance   Paul-street   Nature of Entrance   Paul-street   Nature of Entrance   Nature of Entrance   Nature of Entrance   Nature of Entrance   Nature of Entrance   Nature of Entrance   Nature of Entrance   Nature of Entrance   Nature of Entrance   Nature of Entrance   Nature of Entrance   Nature of Entrance   Nature of Entrance   Nature of Entrance   Nature of Entrance   Nature of Entrance   Nature of Entrance   Nature of Entrance   Nature of Entrance   Nature of Entrance   Nature of Entrance   Nature of Entrance   Nature of Entrance   Nature of Entrance   Nature of Entrance   Nature of Entrance   Nature of Entrance   Nature of Entrance   Nature of Entrance   Nature of Entrance   Nature of Entrance   Nature of Entrance   Nature of Entrance   Nature of Entrance   Nature of Entrance   Nature of Entrance   Nature of Entrance   Nature of Entrance   Nature of Entrance   Nature of Entrance   Nature of Entrance   Nature of Entrance   Nature of Entrance   Nature of Entrance   Nature of Entrance   Nature of Entrance   Nature of Entrance   Nature of Entrance   Nature of Entrance   Nature of Entrance   Nature of Entrance   Nature of Entrance   Nature of Entrance   Nature of Entrance   Nature of Entrance   Nature of Entrance   Nature of Entrance   Nature of Entrance   Nature of Entrance   Nature of Entrance   Nature of Entrance   Nature of Entrance   Nature of Entrance   Nature of Entrance   Nature of Entrance   Nature of Entrance   Nature of Entrance   Nature of Entrance   Nature of Entrance   Nature of Entrance   Nature of Entrance   Nature of Entrance   Nature of Entrance   Nature of Entrance   Nature of Entrance   Nature of Entrance   Nature of Entrance   Nature of Entrance   Nature of Entrance   Nature of Entrance   Nature of Entrance   Nature of Entrance   Nature of Entrance   Nature of Entrance   Nature of Entrance   Nature of Entrance   Nature of Entrance   Nature of Entrance   Nature of Entrance   Nature of Entrance   Nature of Entrance   Nature of Entranc	H	nber and ration vies or	Side.	G	२ दर	01 01	2	cs	es -e	व दर	જ	67	4	4														-
Paul-street   Nature of Court   Paul-street   Nature of Entrance   Paul-street   Nature of Entrance   Paul-street   Nature of Entrance   Nature of Entrance   Nature of Entrance   Nature of Entrance   Nature of Entrance   Nature of Entrance   Nature of Entrance   Nature of Entrance   Nature of Entrance   Nature of Entrance   Nature of Entrance   Nature of Entrance   Nature of Entrance   Nature of Entrance   Nature of Entrance   Nature of Entrance   Nature of Entrance   Nature of Entrance   Nature of Entrance   Nature of Entrance   Nature of Entrance   Nature of Entrance   Nature of Entrance   Nature of Entrance   Nature of Entrance   Nature of Entrance   Nature of Entrance   Nature of Entrance   Nature of Entrance   Nature of Entrance   Nature of Entrance   Nature of Entrance   Nature of Entrance   Nature of Entrance   Nature of Entrance   Nature of Entrance   Nature of Entrance   Nature of Entrance   Nature of Entrance   Nature of Entrance   Nature of Entrance   Nature of Entrance   Nature of Entrance   Nature of Entrance   Nature of Entrance   Nature of Entrance   Nature of Entrance   Nature of Entrance   Nature of Entrance   Nature of Entrance   Nature of Entrance   Nature of Entrance   Nature of Entrance   Nature of Entrance   Nature of Entrance   Nature of Entrance   Nature of Entrance   Nature of Entrance   Nature of Entrance   Nature of Entrance   Nature of Entrance   Nature of Entrance   Nature of Entrance   Nature of Entrance   Nature of Entrance   Nature of Entrance   Nature of Entrance   Nature of Entrance   Nature of Entrance   Nature of Entrance   Nature of Entrance   Nature of Entrance   Nature of Entrance   Nature of Entrance   Nature of Entrance   Nature of Entrance   Nature of Entrance   Nature of Entrance   Nature of Entrance   Nature of Entrance   Nature of Entrance   Nature of Entrance   Nature of Entrance   Nature of Entrance   Nature of Entrance   Nature of Entrance   Nature of Entrance   Nature of Entrance   Nature of Entrance   Nature of Entrance   Nature of Entrance   Nature of Entranc	NOF	Nur Siti Pri Wate	Ent.																					ce		લ્લ		_
Paul-street   Nature of Court   Paul-street   Nature of Entrance   Paul-street   Nature of Entrance   Paul-street   Nature of Entrance   Nature of Entrance   Nature of Entrance   Nature of Entrance   Nature of Entrance   Nature of Entrance   Nature of Entrance   Nature of Entrance   Nature of Entrance   Nature of Entrance   Nature of Entrance   Nature of Entrance   Nature of Entrance   Nature of Entrance   Nature of Entrance   Nature of Entrance   Nature of Entrance   Nature of Entrance   Nature of Entrance   Nature of Entrance   Nature of Entrance   Nature of Entrance   Nature of Entrance   Nature of Entrance   Nature of Entrance   Nature of Entrance   Nature of Entrance   Nature of Entrance   Nature of Entrance   Nature of Entrance   Nature of Entrance   Nature of Entrance   Nature of Entrance   Nature of Entrance   Nature of Entrance   Nature of Entrance   Nature of Entrance   Nature of Entrance   Nature of Entrance   Nature of Entrance   Nature of Entrance   Nature of Entrance   Nature of Entrance   Nature of Entrance   Nature of Entrance   Nature of Entrance   Nature of Entrance   Nature of Entrance   Nature of Entrance   Nature of Entrance   Nature of Entrance   Nature of Entrance   Nature of Entrance   Nature of Entrance   Nature of Entrance   Nature of Entrance   Nature of Entrance   Nature of Entrance   Nature of Entrance   Nature of Entrance   Nature of Entrance   Nature of Entrance   Nature of Entrance   Nature of Entrance   Nature of Entrance   Nature of Entrance   Nature of Entrance   Nature of Entrance   Nature of Entrance   Nature of Entrance   Nature of Entrance   Nature of Entrance   Nature of Entrance   Nature of Entrance   Nature of Entrance   Nature of Entrance   Nature of Entrance   Nature of Entrance   Nature of Entrance   Nature of Entrance   Nature of Entrance   Nature of Entrance   Nature of Entrance   Nature of Entrance   Nature of Entrance   Nature of Entrance   Nature of Entrance   Nature of Entrance   Nature of Entrance   Nature of Entrance   Nature of Entrance   Nature of Entranc	POOL,	losed or t Upper d.												-							وممراه	closed					elosed	
Paul-street	LIVER	Court C Open a		open	nado	open	open	open	open	open	open	open	oben	open	open	open	oben	oben	oben	oben	oben			oben		oben		
Paul-street  Ponrhyn.street  Per Process  Per Process  Ponrhyn.street  Per Process  Per Process  Ponrhyn.street  Per Process  Per Process  Per Process  Per Process  Per Process  Per Process  Per Process  Per Process  Per Process  Per Process  Per Process  Per Process  Per Process  Per Process  Per Process  Per Process  Per Process  Per Process  Per Process  Per Process  Per Process  Per Process  Per Process  Per Process  Per Process  Per Process  Per Process  Per Process  Per Process  Per Process  Per Process  Per Process  Per Process  Per Process  Per Process  Per Process  Per Process  Per Process  Per Process  Per Process  Per Process  Per Process  Per Process  Per Process  Per Process  Per Process  Per Process  Per Process  Per Process  Per Process  Per Process  Per Process  Per Process  Per Process  Per Process  Per Process  Per Process  Per Process  Per Process  Per Process  Per Process  Per Process  Per Process  Per Process  Per Process  Per Process  Per Process  Per Process  Per Process  Per Process  Per Process  Per Process  Per Process  Per Process  Per Process  Per Process  Per Process  Per Process  Per Process  Per Process  Per Process  Per Process  Per Process  Per Process  Per Process  Per Process  Per Process  Per Process  Per Process  Per Process  Per Process  Per Process  Per Process  Per Process  Per Process  Per Process  Per Process  Per Process  Per Process  Per Process  Per Process  Per Process  Per Process  Per Process  Per Process  Per Process  Per Process  Per Process  Per Process  Per Process  Per Process  Per Process  Per Process  Per Process  Per Process  Per Process  Per Process  Per Process  Per Process  Per Process  Per Process  Per Process  Per Process  Per Process  Per Process  Per Process  Per Process  Per Process  Per Process  Per Process  Per Process  Per Process  Per Process  Per Process  Per Process  Per Process  Per Process  Per Process  Per Process  Per Process  Per Process  Per Process  Per Process  Per Process  Per Process  Per Process  Per Process  Per Process  Per Proce		ire of																								-	arched	
Paul-street  Paul-street  Pourhyn.street  Pepper-street  Pickop.street  Pickop.street  Pickop.street  Pickop.street  Pickop.street  Pickop.street  Pickop.street  Pickop.street  Pickop.street  Pickop.street  Pickop.street  Pickop.street  Pickop.street  Pickop.street  Pickop.street  Pickop.street  Pickop.street  Pickop.street  Pickop.street  Pickop.street  Pickop.street  Pickop.street  Pickop.street  Pickop.street  Pickop.street  Pickop.street  Pickop.street  Pickop.street  Pickop.street  Pickop.street  Pickop.street  Pickop.street  Pickop.street  Pickop.street  Pickop.street  Pickop.street  Pickop.street  Pickop.street  Pickop.street  Pickop.street  Pickop.street  Pickop.street  Pickop.street  Pickop.street  Pickop.street  Pickop.street  Pickop.street  Pickop.street  Pickop.street  Pickop.street  Pickop.street  Pickop.street  Pickop.street  Pickop.street  Pickop.street  Pickop.street  Pickop.street  Pickop.street  Pickop.street  Pickop.street  Pickop.street  Pickop.street  Pickop.street  Pickop.street  Pickop.street  Pickop.street  Pickop.street  Pickop.street  Pickop.street  Pickop.street  Pickop.street  Pickop.street  Pickop.street  Pickop.street  Pickop.street  Pickop.street  Pickop.street  Pickop.street  Pickop.street  Pickop.street  Pickop.street  Pickop.street  Pickop.street  Pickop.street  Pickop.street  Pickop.street  Pickop.street  Pickop.street  Pickop.street  Pickop.street  Pickop.street  Pickop.street  Pickop.street  Pickop.street  Pickop.street  Pickop.street  Pickop.street  Pickop.street  Pickop.street  Pickop.street  Pickop.street  Pickop.street  Pickop.street  Pickop.street  Pickop.street  Pickop.street  Pickop.street  Pickop.street  Pickop.street  Pickop.street  Pickop.street  Pickop.street  Pickop.street  Pickop.street  Pickop.street  Pickop.street  Pickop.street  Pickop.street  Pickop.street  Pickop.street  Pickop.street  Pickop.street  Pickop.street  Pickop.street  Pickop.street  Pickop.street  Pickop.street  Pickop.street  Pickop.street  Pickop.street  Pickop.street  Pickop.street  Pickop.st		Nata Enti						open	oben	open	open	open											1					
Paul-street		th of Ent-	Wid	9.10	10.3	10 5	9.	10.0	10.0			9 .8	15.0	15.0 15.0	15.0	15.0	15.0	15.0	0.21	15.0	15.0	15.0	2					
Faul-street  Ponrhyn.street  Pepper-street		of House,	oN i	Па	9	9 8	9	ည	9	0 0	5	9	00	<b>x</b> 0 00	000	on	4	4	00 (	000	000	0 60		9			00	
STREET OR PLACE.  Paul-street  Popper-street		of Court	ui N	!	20	22	56	82	တ္တင္ပ	3 45	98	38	-	20 ×0	- 4	6	Ξ	87	27	17	3 5	Ter.	+			८र		_
STREET OR P Paul-street Pepper-street		LACE.											•											• • • • • • • • • • • • • • • • • • • •				
Pen Peu Piel		REET OR PI		street									nyn-street											er-street				
No. 1340 1341 1342 1343 1343 1344 1346 1346 1346 1350 1350 1350 1350 1360 1360 1360 1360 1360 1360 1360 136		S		Paul-									Penr											Peppe			Picko	
		No.		1340	1342	1343	1345	1346	1347	1348	1350	1351	1352	1353	1355	1356	1357	1358	1320	1360	1361	1363	0001	1364		1365	1366	

The Privies at entrance belong to front houses.										Separate yards.										No Privies.			The Privy at entrance be-	700	The Privies at entrance be-	TOTAL PROTOTOR STOT					street.	Wall divides 7 Court, Regent-	200719
back to back	back to back	back to back	back to back	back to back	back to back	back to back	back to back	back to back	back to back	back to back	back to back	back to back	back to back	back to back	back to back	back to back	back to back	back to back	back to back	back to back	back to back	back to back	back to back	back to back	back to back	back to back	back to back	back to back	back to back	back to back	back to back	back to back	
es.	_	-	1				ce			_		_	CS.	C.S.	cs	જ	cs	0			2	-	જ		C4	G	2	C	00	ce			
- CR	_	જ	6	,	CX	8	_	_	_		2			_				2WC	_				_		2)			_		_	es.	લ્ય	
						-		_		p	_	_		_	_			_	P	p	ð		_	2	es.	_	1			_			
closed		closed		closed					closed	closed									closed	closed	closed			closed	closed	امعمام	2010				closed	closed	
	open		open	oben	open	open	open	open			open	open	open	open	open	open	open	open	•			open	open				open	onen	open	open			
		arched	arched	arched	arched	arched					arched		arched	arched	arched	arched	arched	arched	arched	arched	arched	arched	arched						arched	arched			
open	open						open	open	open	open		open		,										open	open	onen	open	onen	1		open	open	•
0.9	· 6				3.0	3.0	10.0	9. 1	3, 1	18.0	3.0	0 ÷			3· 0	3. 7	÷ 7	4.6		8.8		3.	3.0	3.0	6.9	6.3		4.10	3.0	3.0	3.3	2.10	
4		æ 6		120	4	4	Q	જ	4	20	જ	-	લ્ય	c)	cv	00				cs	_	-	က	10	œ	œ			4	4	4	4	
દ્રષ	4	N =	4 9	00	10	12	7	ಞ	c,	Ter.	_	cv	4	9	œ	ĊŚ	4	9	_	က	cs.	4	9	œ	10	13	14	16	18	50	22	34	
Pickop-street		Flumbe-street					Pontack-street				Portland-place					Portland-street		_	Porter-street					•		س			h-	<i>*</i>			
1367	136	1370	137	1375	137	1374	137	137	137	137	137	100	133	130	138	138	138	38	138	138	138	139	1391	1392	1393	1394	139	139	139	139	1399	1400	

LIVERPOOL, NORTH DISTRICT.

Renars.		Wall divides 9 Court, Regent-	The Privy at entrance be-	C longs to iront houses.		Both courts removed since	return made.																Full width	Back to vards.	Height at entrance 6 feet.	
Court Houses Back to Bick or Passage between,																										
Court House or Passag		back to back	back to back	back to back	back to back		back to back	back to back	back to back	back to back	back to back	hack to back	back to back	back to back	back to back	DUCK TO DUCK	back to back	back to back	back to back	back to back	back to back	book to back	back to back		back to back	Dack to Dack
nd of r sets.	Side. En 1.	વ્ય	Н	-	ન જ		7	લ્શ	(	25 6	35 0	2 03	!		မဲ့		çγ	લ્શ	લ	7	cs L	-	H			_
Number and Situation of Privies or Water Closets.								લ્ય					-		લ									ĊŚ	જ	_
	En .		٦										1 we	_				_	_				7		-	<b>=</b>
Court Closed or Open at Opper	nd.	closed	closed	closed	closed		closed	closed	closed	ciosed	ciose			closed	closed	O CONTRACT									closed	nasoro
Court (	ā .										open	open	open				open	open	oben	oben	open	oren	open	open		
Nature of Entrance.		arched		arched	arched		arched	arched	arched	arched	arched			arched	arched	атопа	-		-					arched	arched	_
Nature of Entrance.				oben								onen	oben	open				oben	oben	oben	open	nodo	open		100	oben
th of Ent-	Wid uran	Ft In	3.	œ 6	2:10	000	; ċ;	2.10	0 ::	ص ر خون	2.10 10.4	8.10	3. 4	3.10	2.10	Y	6.9	& •		9 0	က က တော် တေ	2 6	2.0	3	000	۵. د
of House n Court.		લ	જ		10		4 03				55 70	_			41 x	•		9			9 9	-			40	0
of Court		98	88	H	N 00	-1 c	- H	က	20 1	-	ے ا	500	15	c	.d₁ α	>	H	မဲ့	20	o₹ .	41 %	- -	ı cş	-	6	0
STRRET OR PLACE.		Porter-street		Pownall-square		Prescot-row	Primrose-hill									Prince's - walk. Great	Howard-street					Drift ctnoot	Timesure appropriate	Prudhoe-street	Prussia-street	
No		1401	1402	1403	1404	1406	1,08	1409	1410	1411	1412	1414	1415	1416	1417	1419		1420	1421	1422	1423	1405	1426	1427	1428	422

بمتند			Full width.	Full width and separate yards	Entrance only 2 feet 9 inches in	width. Separate yards.						-							Senarate vard.	Full width.	Full width.	Full width.	Full width.	Full width.	Full width.	Full width.	Full width.	Full width-							
back to back	back to back	back to back	back to back			Shook to hook	back to back	back to back	back to back	back to back	back to back	back to back	back to back	back to back	back to back	back to back	back to back	back to back		back to back	back to back	back to back	back to back	back to back	back to back	back to back	back to back	back to back	back to back	back to back	back to back	back to back	back to back	back to back	back to back
40		4	က က			c	६ ८६	က	cv	_		-			a	લ	CR	4						_					GR.	C.S.	cv	5		cs	7
_	-									_				1 wc									_		_			_	CR.						_
~											cs		C.S							9	_	_		9	9		9			_	_		-		
Plased	-	closed				pland	closed	closed	closed	closed		closed	closed	closed	closed	closed	closed	closed	closed	ciosed	closed	closed	closed	closed	closed	closed	closed	closed	closed	closed	closed	closed		pesolo	
oben	open		open	oben	open						open																						oben		oben
prohod	arche				arched	podowa	arched	arched	arched	arched	arched	arched	arched		arched	arched	arched	arched	arched											arched	arched				arched
5.10 open	open	open	open	oben										open	,					oben	oben	oben	open	open	oben	open	open	open	open			open	oben		
01.			15.0		9-91		300		3	3.0	3. 5	0	4	_	ಣ		3. 9	0 :	4.0									_		3.10		9	9	4.7	9
25.0	# en		31		4	-	16		-	-	4	1	4	4	E-	1-	-	6	-	8	-	_	8	_	-	-	9	9	00	4	4	4	_		4
202	3 4		cs 4		Ter.	-	- 00			ಣ	20	1	6	11	cs	4	9	80	10	П	ဗ	20	-	G	11	13	ce.	4	2	7	က	10	_	-	Ŋ
Prussia-street		Queen Ann-street		7.			dueen-street	4	Rav-street											Raymond-street									Rawsthorne-square	Redmond-place			Regent-street		
1430	1432	1433	1434	1436	1437	1480	1439	1440	1441	1442	1443	1444	1445	1446	1447	1448	1449	1450	1451	1452	1453	1454	1455	1456	1457	1458	1459	1460	1461	1462	1463	1464	1465	1466	1467

Court Houses Back to Back or Passage between.			Privy at entrance belongs to front houses.			VWoll divides & Count I owen	Myrtle-street.	Wall divides 7 Court, Lower Myrtle-street.			Separate yard.			Full width.	Full width and separate yards.		opace of so	Open to yards.	Open to Jaras.		,	Open to yards,
Court Houses Back to Back or Passage betw en.										accounted concern	passage perween				passage between							
Number and Struction f Privies or Water Closets, or Pass		back to back back to back back to back	back to back	back to back back to back	back to back	back to back	back to back	back to back	back to back	back to back back to back		back to back	back to back	back to back		back to back	back to back		1 1 1 1 1	back to back	back to back	
nd f or sets.	End	જ	۲	<b></b> 60		П	ćζ	ેલ્સ		00	,	~			o ¥			2 we	4	-4 0	१०	र दर
Number and Situation f Privies or Water Closets.	Side. End			જ	7									Н	•	4	4					
Nun Situ Pr Wate	Ent.	०२ ⊓	7		G	?			ಣ	ග අ		c.	· en									
	ı, *	closed	closed		closed	closed	1		closed			posolo		closed	nasora					101000	pasora	
Court Closed or	End,	open		open	4		open	open		open		oben	oben		onen	oben	open	oben	oben	oben		oben
Nature of Entrance.		arched arched arched	arched	arched	arched	arched	arched		arched	arched	arched	arched		arched								arched open
Nat Entr				open	onen	To To		open		open	i	oben	open		nado			open	oben	open	oben	1
th of Ent-	ranc I.anc	99 ck	3.6	4· 0 4· 0	9.3	3 %	3.	5. 1	4.10	3· 9 12·3		4 4	5.0	% <del>₹</del>	2 2	11.8	11.8	14.0		. <del>4</del> .	) d	
of House	.oV ni	441	Н	16	<b>લ</b> જ	, 70	00	7	15	113	9	ကထ	11.			20			۲.		# 67	_
of Court.	oN int	r08	4	9	cs 4	9	80	10	12	14	Ter.	∞ -	-	သ <sub>က</sub>	2 6	6	Ξ	cs .	4	<b>9</b> 0	9	23
STREET OR PLACE.		Regent-street		Richmond-row								Rigby-street	Rose-place									,
No.		1468 1469 1470	1471	1472	1474	1476	1477	1478	1479	1480 1481=	1482	1483	1485	1486	1488	1489	1490	1491	1492	1493	1494	1496

back to back 2 back to back 2 back to back 0 back to back	. C.6					open		
es c				4040	2000			Conon
₹ 0				nado	nedo		nado o	de open
c				open	open	oben	oben	4. 0 open
2				oben	open	open	open	5. 0 open
· en				open	oben	open	open	
<b>ং</b>		_	closed	closed	closed	open		0 open
2 back to back 2 back to back			closed	closed	oben	open open	open open	open open
1 back to back 1 back to back				open	arched open open	open	arched	open
hack to back	cv			open	oben	oben oben		0 open
back to back	cv			oben	open	open open		0 open
1 back to back				open	open	open open		open
2 back to back				oben	oben		oben	oben
	,	_		oben	oben	_	open	open
back to back				open	open	open open	open	open
2 back to back		_		open	open			open
1 back to back			closed	nedo		nedo	open arched	open arched
_				oben	oben	oben	arched open	3·10 arched open
			closed	closed	arched closed		arched	3. 0 arched
_	,			open		oben	0 oben oben	0 oben oben
back to back	7	_	closed	closed	closed		8 oben	8 oben
back to back	<b>26</b> C	_	closed	closed	closed		1 oben	3. 7 open
back to back			closed	closed	closed		oben	3. 3 open
Dack to Dack			closed	closed	ciosed	oben		oben

REMARKS.	·		***************************************		· wa da	an arranged						T 11.	Hall Width.												Someto words	Privies under footway.	Separate vards.	(Full width, back to back on	the east, and passage be-	
Court Houses Back to Back or Passages between.																		_									noccore hetwoon	passage permeen		
Court Hous		back to back	back to back	back to back	back to back	back to back	back to back	back to back	back to back	back to back	back to back	back to back	back to back	back to back	back to back	back to back	back to back	back to back	back to back	back to back	back to back	back to back	back to back		Dack to Dack	Leal de Lach	Dack to Dack			1wc back to back
and or or sets.	Side. End.													-	જ	က	લ્સ	લ્ય	જ	1	-	Н	(	. 2	Z W C				જ	1wc
Number and Situation of Privies or Water Closets.	**************************************		- Trans									_	<del>-</del>				1	-		CS.		Н								-
	Ent.	3.7775	-	cs.	ବ	c.	œ	cs.	<b>ে</b>	લ	cs.	87	-										<b>2</b> 5							
Court Closed or Open at Upper End.		closed	closed	closed	closed	closed	closed	closed	closed	closed	closed	closed		closed		closed	closed	closed		closed	closed	closed		closed	closed	a:	u :	ue.	closed	closed
S O O		_		_			_						oben		open				oben				oben		_	oben	oben	obeu		
Nature of																arched	arched	arched		arched	arched		-	arched						arched
Nature o		open	open	open	open	open	oben	open.	open	open	open	open	open	oben	open				open			open	oben		oben	oben	oben	oben	open	
th of Ent-	Mid rand	Ft.In	3.	3.	63	3	3.	3.				3		9.0			3. 7						3.			8	0,0	15.1	15.0	3. 0 3. 10
of House								-		_		œ	-			10			-	00	-	_		20	9	9	4	-	œ	જ જ
of Court		8	1	00	5	10	11	13	13	14	15	16	ce	-	cv	4	9	7	60	70	C.	4	9	00	10	Ter.	Ter.	Ter.	-	H 69
STREET OR PLACE.		Saltney-street											Sand-street	Sawney Pope-street			•	Scotland-road										Shadwell	Sherwood-street	Smithfield-street
No.		529	1530	531	233	533	534	535	536	1537	538	1539	1540	541	543	513	1544	1545	1548	1547	1548	1549	1550	1551	1552	1553	1551	1555	1556	1557

-	•3													_		passage between   Deparate yards.													-					Privy at entrance belongs to	( iront houses. (Privise at entrance belong to	front houses.
back to back back to back back to back	back to back	back to back	back to back	back to back	back to back	back to back	back to back	back to back	back to back	back to back	back to back	back to back	back to back	back to back			back to back	back to back	back to back	back to back	back to back	back to back	back to back	back to back	back to back	back to back	back to back	back to back	back to back	back to back	back to back	back to back	back to back	back to back		back to back
	-		_		-		લ				cv	cv					જ	_	-	cv	જ	c≀	લ્ય	દ≀	_	_	cs.	cs.	cv	જ	જ	જ	જ			જ
दर दर		લ		cs.				ce		cv						_																		7		
					_	-		_	cv	_		_	-	_	_																			-		CS.
closed	closed	closed		closed	closed	closed	closed	closed	closed	closed	closed	closed	closed	closed					closed	closed	closed	closed	closed	closed		closed	closed				closed	closed	closed	closed		closed
			open												open	cedo	open	open	•						oben			oben	open	oben	4					
arched arched	arched	arched	arched	arched	arched	arched	arched	arched	arched	arched	arched	arched	arched	arched				arched		arched	arched	arched	arched	arched	arched	arched	arched	arched	arched	arched	arched	arched	arched	arched		arched
															oben	oben	oben		oben																	
~ m m		10	*	7	#	10		<del>-JI</del>	2	<del>기</del>	0	0	<u>.</u>	0	15.0	50.0	_	_	10	4	00	0		0		<u></u>		0	0	0	0	0	0	0		<u> </u>
<b>80 00 00</b> 00 00 00 00 00 00 00 00 00 00 0	9 60	3	3	e -	<u>د</u>		35	_	<u>م</u>	~	9	<u>ش</u>					<u>ස</u>	3	<u>એ</u>	<u>څ</u>	3	÷	÷	ŝ	က်	<u></u>	en en	÷	÷	3	÷	3	3	: ::		<del>4</del> ښ
20 10 0		~			_	_		_		_	_	7	00			r. 34	~		_	3			CV			~	_				- m	_	~	-		
2000	_	_	15	H		⇒	4	_	00	<u> </u>	13	7	-	4	Ter.	Te	cγ	-41		_	4,	_		72"	_	∞	<u>~</u>	13	_	_	18	50	cs.	24		56
: =													:				:		:				:													
stree													:				:		reet.				eet.													
Smithfield-street													Soho-street				Springfield		Standish-street				Stewart-street													
1559	1562	1563	1564	1565	1566	1567	1568	1569	1570	1571	1572	1573		1575	1576	_		_			1583	1583		1585	1586	1587	1588	1589	1590	1591	1592	1593	1594	1595		1596

	1	-			_			_	_		-	_	_	_	-	-		_				_		_	_	-	-	-	_	_	_	-		_	-
	Remarks,			(Privies at entrance belong	front houses.												Company to mound	Separate yards.		Full width.	Full width.	Full width.	Full width.	Full width.	Full width.	Full width.	Full width.	Full width.	Separate yards.	Separate yards.	Separate yards.				
	Court Houses Back to Back or Passage between.							-									The state of the state of the state of the state of the state of the state of the state of the state of the state of the state of the state of the state of the state of the state of the state of the state of the state of the state of the state of the state of the state of the state of the state of the state of the state of the state of the state of the state of the state of the state of the state of the state of the state of the state of the state of the state of the state of the state of the state of the state of the state of the state of the state of the state of the state of the state of the state of the state of the state of the state of the state of the state of the state of the state of the state of the state of the state of the state of the state of the state of the state of the state of the state of the state of the state of the state of the state of the state of the state of the state of the state of the state of the state of the state of the state of the state of the state of the state of the state of the state of the state of the state of the state of the state of the state of the state of the state of the state of the state of the state of the state of the state of the state of the state of the state of the state of the state of the state of the state of the state of the state of the state of the state of the state of the state of the state of the state of the state of the state of the state of the state of the state of the state of the state of the state of the state of the state of the state of the state of the state of the state of the state of the state of the state of the state of the state of the state of the state of the state of the state of the state of the state of the state of the state of the state of the state of the state of the state of the state of the state of the state of the state of the state of the state of the state of the state of the state of the state of the state of the state of the state of the state of the state of the state of the state of the state of the state of the s	passage oetween																	
RICI	Court Hous			back to back	bush to beat	Dack to Dack	Dack to back	Dack to Dack	back to back	back to back	back to back	back to back	hack to back	hack to back	Land to Dack	Dack to Dack	Dack to Dack	hools to hear	book to back	back to back	back to back	Dack to Dack	Dack to Dack	Dack to Dack	Dack to Dack	back to Dack	book to book	hook to hook	hack to back	hack to hack	back to back	back to back	back to back	back to back	back to back
1101	and of or sets.	End.		cs	9	?₹ ₽	<del>-</del> (	27	<b>≎</b> ≀	≎र	≎₹	2	0	د د	२०	20	:>		q	٥٥	٥	0	۰ د	0 0	0 3	0 0	۵ د	>			©.	c 03		7	જ
1 11	Number and Situation of Privies or Water Closets.	Side.			c	3												G	8																
	Nu Situ Pr Wat	Ent.	-	cs																												a Towns			
, too	osed or Upper			closed	closed		posolo	10000	closed	closed	closed	closed	closed	closed				closed	closed	closed	closed	posolo	posolo	ologod	posolo	closed	closed				closed			closed	pasolo
TI THE COL, WONTH DISTRICT	Court Closed or Open at Upper End.					nono	ore								onen	onen	onen	10.40	-									open	open	open		open	open		
	Nature of Entrance.			arched	arched			Podono	arched	ягспец																									_
	Natu Entr					onen	onen	1040		100	oben	oben	oben	oben	open	open	oren	open	open	open	open	neuo	onen	Onen			open	open				open	open	oben	oben
	dth of Ent- recolonit	W.	Ft In	9 3	::	4	1 70						ર <del>ન</del> ્ય	2.10	0 .9	6	2.0	15.0	15.0	15.0	15.0	15.0	15.0	15.0	15.0	15.0	15.0	15.0	15.0	15.0	0	å	3.6	<u>ဘ</u>	<b>⊹</b> ⊇₃
	of House.	o <sub>N</sub>		4	4	9	· e	. "	0 2	٥ د	٥	9	ဗ	4	4	140	2				00	œ	oc	œ		00				œ		9	ಣ	_ (	n
	o, of Court the Street,	N I		58	30	Г	es	10	3 6	- 0	٦ <u></u>	17	2	15	cs	4	Ter	જ	ÇŞ		9	œ	10	12	4	16	8	Ter.	Ter.	Ter.	7	cs.	4	<b>→</b> <	.6
	STREET OR PLACE.			Stewart-street	Stockdale-street					٠							Stone street														Tempest-hey	Tenterden-street		Teresa-place	Thornton-street
	No.			1597	1598	1599	1600	1891	1000	2007	100.5	1004	1605	1606	1607	1608	1609	1610	1611	1612	1613	1614	1615	1616	1617	1618	1619	1620	1631	1622	1623	1624	1625	1626	1201

		Petties at entrance belong to	tront houses.						Separate yards.						Separate yards.				( Height at entrance four	leet, one step down; height inches.							
****	4 4 4	-14	Ä	<u>بر</u> وي		74	14	ik.	-	4 1	4 -	ونہ او	- 14	Ä		-	4 .	4 -4	-	4	- M-	-d		¥ .¥	, ie	-14	74
o bac	o bac o bac	o bac	o bac	to bac	o bac	o bac	o bac	o bac	-	o bac	o par	o bac	о рас	o bac	-	O Dac	on o	o bac	9	O Day	o pac	o puc	o bac	o bac	o bac	o bac	o bac
back to back back to back back to back back to back	back to back back to back back to back	back to back	back to back	back to back	back to back	back to back	back to back	back to back	Look to Look	back to back	back to back	back to back	back to back	back to back		Dack to Dac	Dack IC Dack	back to back	had to bear	CACA	back to back	back to back	back to back	back to back	back to back	back to back	back to back
000000		_	-		C4	-	en	_	-	1 -	-	-	cs		-	-		24 63	G		-		_	-	_	_	4
Annual Control	-	7						C\$						7												_	_
-		ct						_		_							_			_			-	1			_
closed closed closed closed	closed		_	closed	closed		closed				_				7	neson	nasora	closed				_	hosolo	closed	closed	closed	closed
8888				5 5	<del>දි</del>			_			_	_	_			010	2.	elo elo				_		clo	c <sub>o</sub>	clo	clo
	oben	open	open			open		oben	open	onen	onen	open	open	open	oben				neuo		open	oben	oben				
arched	arched			arched	arched			arched	arched						podomo	arched	arched	arched	grehed		arched	arched	arched	arched			arched
open	open	open	oben			open	open		oben	onen	onen	oben	open	open	oben										oben	oben	
\$ 5.7.9 \$ 0.00 \$ 0.00		9	00 0	o	<u>م</u>	2.6		500	0 0	3	0	9	3	3	N 0				9	_	ဆ ဆ ရ	07	o c		6	0	5
04444	4 co co	3.				3		20 ·	4 6 6 6 6 6 6 6 6 6 6 6 6 6 6 6 6 6 6 6	-	-	_	_		∞ - ∞ -	_	9 9		- cv		ച - ച ദ	4 4	7 F		~	7	2
41856		60		4 L		-	_	4				4			÷ -			- C			-H &	) r	4 02	GV.	2		-
	-	13		-1				- 2	=		_		_	-	=_								:	-			-
• • •					ngs.		:																		:		
43				reet	iblidi	stree.	reet		et.					90	su ee								:		stree		
n-sti «-stre				rn-st	1,8.1	barn	Id-st		-stre					640	n-str							troot.	ינו ככו		Milk-		
Thornton-street Thurlow-street				Tithebarn-street	Hadwen's - building	Tithebarn-street	Titchfield-street		Torbock-street					Townshand street	Trueman-street							Thion street	3-11011		Opper Milk-street		
44 44				Tit	Ha		Ξ_		Tol					E	Ę							11,0	<u></u>		ď		
1628 1629 1630 1631 1632	1633 1634	1635	1636	1638	1639 1640		1641	1042	1643	1645	1646	1647	1648	1649	1651	1652	1653	1654	1655	2	1657	1658	1659	1660	1661	2001	1003

				-	_	_	_	_			_	-										-						-	-		-
	REMARKS.									Iron railing divides 1 Court,	Frince's-walk.	Iron railing divides 3 Court, Prince's-walk.	Iron railing divides 5 Court,		Paved court.																
	Court Houses Back to Back or Passage between.		- k	, k	, K	¥.		N.	X X	, k		**	Ŕ.	- N	k	Y	- X	· k	74	- k	×.		¥	4.	74 7	¥,	¥.	¥ .	귝,	** **	4
	Court II		back to back	back to back	back to back	back to back	back to back	back to back	back to back back to back	back to back		back to back	back to back	back to back	back to back	back to back	back to back	back to back	back to back	back to back	back to back	back to back	back to back	Day to Day	Dack to Dack	Dack to Dack	back to back	back to back	back to back	back to back	Dack to Dac
	of r ets.	End,	दर	જ				,	<b>⊣</b> ≈	લ		જ	જ		cv		7	જ		cs (	25.0	25 0	, c	Š	G	8	≎? r	<b>⊣</b>			<b>.</b>
	Number and Situation of Privies or Water Closefs.	Side.			4	જ	CS :	റ≀ ∙	~					တ		-			લ				,,			•		(	23		•
;	Situ Pr Wate	Ent.											_	-					_					r	7				(	.v c	Q
	losed or Upper		closed	closed	closed	closed	closed	closed	closed					closed		closed	closed		closed	closed	-	closed	closed	resort	closed	closed	closed	closed			
	Court Closed or Open at Upper End.									oben	4	oben	open		oben			oben			oben									oben	uedo
	Nature of Entrance.		archeu		arched	arched	arched	arched	arched							arched	arched	arched			arched	arched	arched	arched	arched	arched	arched	arched	arched		arcnea
	Natu			oben					open			open	open	open					oben	oben										oben	_
j.	ich of Ent se to Cour	Wio rand	Ft In	6.7	ි ද	3.10	0 ÷	0 6	0 0 m m			11.0	9.0	3.	12.4	2.10	3.0	2.10	5.10		: ::	0 0		, c		0T.2	2.10	<del>.</del> 4 ○	0 ÷	ದ ಪೇ -	4
9	of House: Gourt.	.o.V n	4	9	4	က	4	4	9 5	4	4	00	00	4	9	00	9	9	50	ದ	00	4	<del>d</del> (	5		က	4	જ	4	ex :	n n
	, of Court the Street.	oN ni	00	10	12	ŢŢ	16	18	3 2	7 6	4	4	9	_	-	دن ا	20	-	6	cs	4		ದ್ರಾ	ဝ	£- i	೧೪	4	9	œ	01	28
	STREET OR PLACE.		Hanon Mills ofwood	Opper mink-street							Upper William-street				vandries-street	vauxnall-road						Vernon-street									_
	No.		1664	1665	1666	1667	1668	1669	1670	1679	201	1673	1674	1675	1676	1677	1678	1679	1680	1681	1685	1683	1684	1685	1686	1687	1688	1689	1690	1691	1692

	Well divides & Court Green	wan divides o court, oren- ville-street.	One privy at entrance for front houses, and the	houses of 3 and 5 Courts	bount in the yards of front, houses.		Water-closet at entrance be- longs to front houses.	Water-closet at entrance be-	longs to Hone mouses.	Privy at entrance belongs to front houses. Open to	gardens.	There are 9 Courts out of this Court.	Separate yards on north side	side to yards.	Separate yards.	Full width.									
		~~		~					-	~~				_	passage between										
back to back back to back back to back	back to back	back to back		back to back		back to back	back to back	back to back	back to back	back to back	back to back	back to back	-		Jook of dood	back to back	back to back	back to back	back to back	back to back	back to back	back to back	back to back	back to back	back to back
	25				-		G ?	જ		-		6			c	ų		cs.	es .	7		4	લ્ય		-
												??				Н	cv					8		cs	-
•		н		63		67	I wc	I WC	cs	-	Н	П													
	closed	closed		closed												ciosea	closed	closed		closed	closed	pesolo	closed	closed	
oben						oben	open	open	open	open	open	open	onen	1	oben	open			oben						oben
arched arched arched		arched		arched			arched	arched			arched				- deve	arcnen	arched		4	arched	podono	arched	arched	_	arched
	oben					open			open	open		open	4040	Todo	oben	neuo	1	open	oben		oben				
ာ က တော က က က က		es .		80		3. 2	8.8	3.3	15.0	3.0	3. 0	06	15.0			18.0	8. 8.	9		90	0 0	2:10	0	3.0	<del>6</del>
en ⊢ ex		က		20	-	4	10	10	7	20	65	35	10		œ·•	104	-	20	ec.	60		2 4	1 -4		es (
18		က		20		2	€ €	4	Ter.	-	es.		ě		Ter.	× 4	7	Н	C)	7	n •	0 6	· C:	11	≈.
:	Virgil-street									Wakefield-street					Walmsley-street	Walter-street	Waterloo-road	: :		Westmoreland-street .					
	1696	1691		1698		1699	1700	1011	1702		1704	1705	1200			1708					1714	-	2 1		1719

Remarks,					,	Separate yards.	Prince's-walk,   Iron railing divides 4 Court,	(Tron railing divides & Court	Prince's.walk.	Full width.						Open to yard.											
Court Houses Back to Back or Passage between,		back to back	back to back	pack to back back to back		back to back	back to back	Lack to back	back to back	back to back	back to back	back to back	back to back		back to back	back to back	back to back	back to back	back to back	back to back	back to back	back to back	back to back	back to back	back to back	back to back	back to back
of or or sets.	End.	CX:	.,	v		જ	જ	25		o.	र दर	જ	दर (	cs.	1 wc	જ	7	¢6	.⇔	¢4	cs	<b>c</b> ≀	<b>C</b> 2	cs.	જ	61	cs.
Number and Situation of Privies or Water Closets.	Side								4	çs.															_		
Nu Sit P Wat	Ent.			cs														_									
Court Closed or Open at Upper	• 111	closed	closed	closed					closed					closed	closed	closed						_		closed			closed
Court Open	1				open	open	oben	open		open	open	open					open	open	open	open	oben	oben	open		open	oben	
Nature of Entrance.	-	arched	arched		a policy de la constante de la constante de la constante de la constante de la constante de la constante de la constante de la constante de la constante de la constante de la constante de la constante de la constante de la constante de la constante de la constante de la constante de la constante de la constante de la constante de la constante de la constante de la constante de la constante de la constante de la constante de la constante de la constante de la constante de la constante de la constante de la constante de la constante de la constante de la constante de la constante de la constante de la constante de la constante de la constante de la constante de la constante de la constante de la constante de la constante de la constante de la constante de la constante de la constante de la constante de la constante de la constante de la constante de la constante de la constante de la constante de la constante de la constante de la constante de la constante de la constante de la constante de la constante de la constante de la constante de la constante de la constante de la constante de la constante de la constante de la constante de la constante de la constante de la constante de la constante de la constante de la constante de la constante de la constante de la constante de la constante de la constante de la constante de la constante de la constante de la constante de la constante de la constante de la constante de la constante de la constante de la constante de la constante de la constante de la constante de la constante de la constante de la constante de la constante de la constante de la constante de la constante de la constante de la constante de la constante de la constante de la constante de la constante de la constante de la constante de la constante de la constante de la constante de la constante de la constante de la constante de la constante de la constante de la constante de la constante de la constante de la constante de la constante de la constante de la constante de la constante de la constante de la									arched	arched				arched	arched	arched	arched	arched	arched	arched		arched
Natu				open	open	oben	oben	open	open	open	open	open	open	,		oben	oben	open								oben	
dth of Ent	ranc	15. E	<u>.</u>	0 0 0 0	11.7	2 .9	10.5	10.1	15.0	10.0		7.4	0.9	5.10	2.10	6 6		3÷ 0		4.0					8	9	4.4
of House, n Court,		4	_	4 03		63	20	00	10	۲- ۲	21	13	4	ಣ	4	14	7	က	41	₩.	4	4	4	4	4	4	4
of Court be Street,	n u	9	00	22	Ter.	_	65	10	1	જ 🔻	# 10	00	Н	જ	Н	က	-	П	<b>6</b> 2.	Ö	-	ca ca	11	13	15	-	03:
STREET OR PLACE.		Westmoreland-street				Whitley-street							Wigan-street		Williams-street	William - street, Dale -	street	Woodstock-street									
No.		1721	1722	1724	1725	1726	1727	1728	1729	1730	1732	1733	1734	1735	1736	1737		1739	1740	1741	1742	1743	1744	1745	1746	747	1748

	The houses front the Privies in rear of Limekiln-lane.	
2 back to back 2 back to back 2 back to back 2 back to back 4 back to back 5 back to back 6 back to back 7 back to back 8 back to back 1 back to back	1 back to back 2 back to back 2 back to back 2 back to back 2 back to back	2 Dack to Dack 2 back to back 2 back to back 2 back to back 2 back to back 3 back to back 4 back to back 5 back to back 6 back to back 7 back to back 8 back to back 9 back to back 9 back to back
es es		
arched open arched open arched open arched closed arched arched open closed arched open arched open arched	closed closed closed closed	pesolo pesolo pesolo pesolo pesolo pesolo pesolo pesolo pesolo pesolo pesolo pesolo pesolo pesolo pesolo pesolo pesolo pesolo pesolo pesolo pesolo pesolo pesolo pesolo pesolo pesolo pesolo pesolo pesolo pesolo pesolo pesolo pesolo pesolo pesolo pesolo pesolo pesolo pesolo pesolo pesolo pesolo pesolo pesolo pesolo pesolo pesolo pesolo pesolo pesolo pesolo pesolo pesolo pesolo pesolo pesolo pesolo pesolo pesolo pesolo pesolo pesolo pesolo pesolo pesolo pesolo pesolo pesolo pesolo pesolo pesolo pesolo pesolo pesolo pesolo pesolo pesolo pesolo pesolo pesolo pesolo pesolo pesolo pesolo pesolo pesolo pesolo pesolo pesolo pesolo pesolo pesolo pesolo pesolo pesolo pesolo pesolo pesolo pesolo pesolo pesolo pesolo pesolo pesolo pesolo pesolo pesolo pesolo pesolo pesolo pesolo pesolo pesolo pesolo pesolo pesolo pesolo pesolo pesolo pesolo pesolo pesolo pesolo pesolo pesolo pesolo pesolo pesolo pesolo pesolo pesolo pesolo pesolo pesolo pesolo pesolo pesolo pesolo pesolo pesolo pesolo pesolo pesolo pesolo pesolo pesolo pesolo pesolo pesolo pesolo pesolo pesolo pesolo pesolo pesolo pesolo pesolo pesolo pesolo pesolo pesolo pesolo pesolo pesolo pesolo pesolo pesolo pesolo pesolo pesolo pesolo pesolo pesolo pesolo pesolo pesolo pesolo pesolo pesolo pesolo pesolo pesolo pesolo pesolo pesolo pesolo pesolo pesolo pesolo pesolo pesolo pesolo pesolo pesolo pesolo pesolo pesolo pesolo pesolo pesolo pesolo pesolo pesolo pesolo pesolo pesolo pesolo pesolo pesolo pesolo pesolo pesolo pesolo pesolo pesolo pesolo pesolo pesolo pesolo pesolo pesolo pesolo pesolo pesolo pesolo pesolo pesolo pesolo pesolo pesolo pesolo pesolo pesolo pesolo pesolo pesolo pesolo pesolo pesolo pesolo pesolo pesolo pesolo pesolo pesolo pesolo pesolo pesolo pesolo pesolo pesolo pesolo pesolo pesolo pesolo pesolo pesolo pesolo pesolo pesolo pesolo pesolo pesolo pesolo pesolo pesolo pesolo pesolo pesolo pesolo pesolo pesolo pesolo pesolo pesolo pesolo pesolo pesolo pesolo pesolo pesolo pesolo pesolo pesolo pesolo pesolo pesolo pesolo pesolo pesolo pesolo pesolo pe
3. 1 3. 2 3. 7 4. 0 10.0 open 2. 6 3. 0	5. 1 open 5. 6 open 5. 6 open 4. 9 open	5· 10 open 6· 10 open 6· 11 open 6· 12 open 7· 10 open 7· 10 open 8· 12 open 8· 13 open 8· 14 open 8· 14 open
42801040	L 8570	11 E E E E E E E E E E E E E E E E E E
Worfield street	Wright-street	
1749 1750 1752 1753 1753 1754 1755	1757 1758 1759 1760	1762 1763 1764 1765 1766 1767 1769 1770

Ten of the above Courts have been removed since numbered.

		_		_																	_	-	-		_		_	
	REMARKS.							This court now made into a	warehouse.				Open to vard & passage.				The houses front the privies	The houses front the privies	The houses front the privies	( in rear of London-road.								
	Court Houses Back to Back or Passage between.									3												passage between						
SOUTH DISTRICT.	Court Hous		hoole to hool	back to back	back to back	back to back	back to back		back to back	back to back	back to back	back to back	hook to hook	back to back	back to back	back to back	back to back	back to back	hark to hack	hook to book	Dack to Dack	back to back	back to back	back to back	back to back	back to back	back to back	back to back
DIST	and of or sets	End.	0	· -	-	r	→		П	-	cv.	-	.8	1		-	П		6	?	G	₹		Н		-	≎र	
TH	Number and Situation of Privies or Water Clesets	Side,				200					લ્ય		-	4											2			4
800	No. Sign	Ent.		o 03			જ					-			7					•	S.	-	<b>c</b> 4					
	Court Closed or Open at Upper End.		pasolo	closed	closed	closed	closed		closed	closed	closed	closed	posolo	closed	closed	pesolo	closed	closed	pasolo	posolo	CTOSCO	closed	closed	closed		closed	closed	closed
LIVERPOOL,	Court C Open at												nado								onon	Todo A			uedo			
7	Nature of Entrance.				arched	arched	arched		arched	arched	arched		prehad	arched	arched	arched	arched	arched	arched							arched	arched	
	Natu Entr		nono				oben						nado							onon	nodo	open	oben	oben	oben	J		oben
	o of Court the Street.	ni in	Ft In	3.0	÷;	) (	9.4		3.4	2.10	۰ ش	4 \$	3 0	; ;	3÷		જ જ	3.0	÷:	9.0	ر د د	13.0				3.0		က်
	of Houses n Court.	.oN	30	ુ જ	G .	40	၁ ၈၁		2	က	00 (	10 ×	3 0	₹1	લ	Н	C)	cv	67	-	1 2	. 9	9	જ	€.		. 8	4
	dth of Ent- ree to Court	Wi	-	-	က	က္ ေ	٧,٦	က	2	~	(	.v -	4 00	-	တ	ō	7	6	7	G	₹ -	। হং	cs.	જ		cs .	4	9
	STREET OR PLACE.		Albion place	Albion-street		A	Atherton-street				Back Berry-street	Darl Ditterm	Dack Dittern-street	Back Bridport-street							Back Brownlow-street	Back Leece-street	Back Lime-street	Back Mulberry-street	Back Nelson-street	Back Rathbone-street		
	No.		_	०२	œ -	41 x	ာဗ	7	œ	6	2;	10	200	2 #	15	16	17	18	10	30	21	23	233	24	25	35.55	200	NO.

7 Water Closets under footway. 9 Water Closets under footway.				The house fronts the Privies in rear of Copperss-hill.		The bouses front the Privies in rear of Blake-street.	Petties at entrance belong to front houses.	Petties at entrance belong to front houses.	Petties at entrance belong to front houses.		The houses front privies in rear of Brownlow-hill.	The houses front privies in rear of Blundell-street.		front houses.	,	
· — — —	W W W W		* * *	*	- <del>-</del> ×		.41	- M	м	W W W		<u> </u>	<b>y</b>	<u> </u>	<u> </u>	M .44
back to back back to back back to back back to back	back to back back to back tack to back	b. ck to back back to back back to back back to back	back to back back to back back to back	back to back	back to back	back to back	back to back	back to back	back to back	back to back back to back back to back	back to back	back to back	back to back	back to back	back to back	back to back back to back
1 wo	H 68	≈≈नः≈	ल ल न		2 W C		cs	63	જ	લ લ લ	c)			81	ce.	- es
द्ध न्त्र	-			П		cs					,	Н 65	)			
							જ	જ	જ					cs		
closed closed closed closed	closed	nasoro	closed	closed	closed	closed	closed	closed	closed	closed	closed	closed	closed		closed	closed
	oben open	open open open	open											oben		oben
arched	arched	arched arched arched arched	arched		arched					arched arched arched	arched		arched	arched	arched	arched
open open		oben	open	open		open	open	open	open			open				
		. 4 4 8 8 0 8 0 8	00 H	2. 9	2.50	3.0	6.2	8.9	4.10	2:10 2:10 2:9	3.0	4.6	3.0	4.0	-	ç⁄ <del>4</del> € 9
	ත දැ <b>~</b> අ		⊗ 4 H	-	ဗလ	4	જ	4	4	000	က	cs	တ	cv°	2	භ <del>4</del>
3345		8 03 4 5 H	ଚର ସ	-	es 10	2	6	11	13	0.40	00	П	က	20	~	CS +H
Back Renshaw-street BackSeel-street	Back Vine-street Bailey-street	Bakehouse-lane Bartlam-street.	Benn's-gardens	Blake street								Blundell-street				
33 33 33 33	85 85 85 44 75 8	888 788 00 00 00 00	433	44	45	47	48	49	20	52 52 53	54	22	26	22	28	60

Remarks.				The houses front the Privies in	rear of Blundell-street.		No Privies.	The houses front the Privies	C III Icat of IIIII-Stiect.	frivy at entrance belongs to front houses; the houses front Privies in rear of Conners.hill				Privy at entrance belongs to			
Court Houses Back to Back or Passage between.																	
Court Hous		back to back	back to back	hack to back	back to back	back to back back to back	back to back	back to back	back to back	back to back	back to back	back to back	back to back	back to back	back to back		
of of or sets.	End.	6.	-	୧୪	П	r	4		Н	Н	П	П.		-			3 8
Number and Situation of Privies or Water Closets.	Side. End.	લ	લ	2 W C	(	SS 41		9			1				ı	7	
Sitt Pr Wat	Entr.			÷	1					= _	1		-	-	-	4	
Court Closed or Open at Upper End.		closed	closed	closed	closed	closed		cl osed	closed	closed	closed	_	closed	closed	close d	closed	closed
Court C Open at			open	oben	1	open	open				-	open			nono	Tolo	
Nature of Entrance.			arched	arched arched						arched	arched		arched	arched	arched	arched	arched
Nati Enti		open	open	•	open	open	open	open	open		oben	open			onen		
th of Ent.	Wio	Ft In 4. 0		4 4	9:	9 i i i i i i i i i i i i i i i i i i i		3.8	9.3	. · · · · · · · · · · · · · · · · · · ·	00 cs		÷ ÷			000	
of Houses n Court,	.oV i	2000	0 00	<b>o</b> o	લ્ય	16	12	21	4	တ	හ භ	ကက	೧೪೮	9	en -	186	₹ 9
of Courte	oN ni	000	120	14	18	⊣ © ×	-3 6	6	11	13	∞ 4	© 00	10	П	ಣ –	000	٤ 4
STREET OR		Blundell-street				Bolton-street								Bridgewater-street	Brick-street		
No.	-	62	6.03	65	49	200	22	72	7.3	74	75	77	7.0	81	888	4 %	86

		No Privies.	( Hojeth from Cotumes 6th Air	one step down, and height inside 7ft. 2in.	Open to yard.			Open to yard.			Taken down for additions to Bank.								Separate yards.	The houses front the Frivies in rear of School-lane.			(m) Western death Labour to	front houses.	
			passage between																passage between						
back to back back to back	back to back	back to back		back to back	back to back	back to back	back to back	-	back to back	back to back		back to back	back to back			back to back	back to back	back to back		back to back	back to back	back to back	back to back	back to back	
८५ ८५	CS :	.,			Н с	००१	25 25	26	4			cs		1 w c		_	<b>-</b>	-i -	1	_	C.6	જ	-	-	
c	2		П	_					-	S W C														l w c	
					-					П			- 0	9:	લ										
closed	closed	closed	closed	closed	closed	ciosed				closed	٠	closed	closed	closed	closed		closed	closed	closed	closed	closed	closed		closed	
open						oben	open	open	open					oben		open							oben		
arched	виспеп	arched		arched	portono	arched	arched	200	closed	arched		arched	arched	arched			arched	arched	archen	arched	arched	arched	arched		
	open	oben	open		open			open						Onen					open	1				oben	
4 9 9		2, 2, 10, 10	8.8	2: 7	5.6		က က		10.10	3.0		3.2			3. 7		3.3	3: 10	15.0	3.0	÷.	9 6	÷€	4.0	
∞ cv -	# 20	9 -	4	တ	40	9	20 0	-3 0		4 60		20	4	4 4	+ 4	တ	П	co -	15	တ	•	₹ 4	က	4	
986	22	16	-	જ		8 4	စ္	0	2	<b>⊣</b> ന	જ	4	9	∞ -	4 60	C)	#	લ્શ ન	Ter.	Н	G	≥ →	9	Т	
Briok-street			Brokers'-alley	Brooks-alley	Brownlow-hill			Brownlow-street	Brown-street	Cable-street				71	Chapel-tane			Charles-street	Chatham-street			сопеделане		Cookson-street	
88	600	16	38	94	95	96	888	98	12	201 103 103 103 103 103 103 103 103 103 1	104	105	106	107	90	110	111	112	113	115	316	117	118	119	

																		_			
REMARKS.		(The Privy at entrance belongs to front houses; the houses front the Privies in rear of Upper Pitt-street.	Full width					(The houses front the Privies	in rear of Crooked-lane.	Built in yard of front houses. Built in yard of front houses.	Built in yard of front houses.	Built in yard of front houses.	٠					Taken down.			
Court Houses Back to Back or Passage between.			passage between																-		
Court House		back to back	back to back back to back back to back	back to back back to back	back to back	back to back	back to back back to back	back to back	back to back	back to back	back to back	back to back	back to back	back to back	back to back	back to back	back to back	back to back	back to back	back to back	1
nd of r ets.	End.	н	H 67	l w c	१२ ८२	cς	લ્ડ લ્ડ	टर	જ	1 wo		-			CS.	०२ ।	-	-	Н		4
Number and Situation of Privies or Water Closets.	Side   End.							•			7	54 G	-	જ							-
Nun Siti Pr Wat	Entr.	н	cs																		-
Court Closed or Open at Upper End.	_	closed	closed	closed			closed	closed	closed	Posolo	5000	-	nasoro		closed	closed	closed	closed	closed		_
Court C			open	4	open	open				open	open	open	open	open	1					oben	nado
			arched arched arched	arched	arched	arched	arched	arched		arched	arched	arched	arched		arched	arched	arched	arched	arched		archeul
Nature of Entrance,		open		open					open												_
d Gent- dance of the	Widt rance		9. 0. 0. 0 0 4	00	4; ;		 6	3.6	5. 1	9.0	ි ගේ ශ්	3.0	2.10	3.10	3.6	3.0	٠ 0	α		9 %	0
esenoH lo Court.		6	- o ::		10 rc	9	2-9	9	က	ಸ್			25 73							300	_
of Courts ae Street.		ಣ	H 60 67	4 9	8 C	33	14	18	cs	Н с	. ro	7	35 4	9	Н	ಣ	20	- 0	ı,	133	2
			:						:	:											-
STREET OR PLACE.		Cookson-street	Copperas-hill				•		Crooked-lane	Cropper-street.					Crosbie-street						
No.		120	121	124	126	128	130	131	133	133	135	136	137	139	140	141	143	143	145	146	147

Wall divides 14 Court, Blundell-street.		tway	height inside, 7 ft. 7 in.	inch, one step down;	Toronto o to: o to:	(Height from footway 6 feet, two steps down; height inside, 8 ft.; a little further on only 6 ft. 3 in. in height.						Separate yards. The houses front Privies in rear of Crown-street.		(The houses front Privies in	rear of Parliament-street.							Full width.		1 Hoight from footman & foot 9	inches, one step down; height inside, 7 ft. 3 in.
												passage between													١
back to back	back to back back to back	Dack to Dack	back to back	back to back	back to back	back to back	back to back	back to back	back to back	back to back	back to back		back to back	Dack to cach	back to back	back to back	back to back	back to back	back to back	back to back	back to back	back to back	back to back	back to back	back to back
-	нн							-	cs.		G		~	•	_	cs	८४ (	:₹ -	16	-	C.S	cs	_		લ
		1	Н	1	લ્સ	-	63	-		1 wc			- 9											67	
	d	.8											-	2											
	closed	closed	closed	closed	closed	closed	closed	closed	closed				closed	noson	closed	closed	closed	closed	closed	2000	closed	closed			
open										open	oben	open								open	4		open	oben	open
arched	arched	arcned	arched	arched	arched	arched	arched	arched	arched								arched	arched	arched						arched open
						0				oben	oben	open	open	oben	oben	open					oben	open	open	oben	
3. 6	9 7 8		٠ ن	ż	3.0	ė,	0	က က်	<u></u>		÷	12.0	÷ ÷		ာ က်	6	ය ස්	?	) e		0 %		0 ·F	4.10	2.10
80	00 00		-	es	c:			4	_		:- 91	1 98	200		4	e0	<del>-</del> # 1	0	200	_	30	, ,	o.√	4	9
17	19	20		က	20	જ	4	9	<b>o</b>	cs .	_	Ter. 2		•	<u>د</u>	c)	T# :	<b>9</b> ,	٦ ٥	. જ		જ	_	cs	જ
			:						_	:	:		:						:	-		:	:	:	$\overline{\vdots}$
:			:							:	:		:						er ·	; ;		:	:	:	
eet .			treet							:								-	u-str	stre	et.	:	et.	eet.	
ie-str			hall-s							stree	-stre		o-stre					-	erian	ing's	e-stre	street	s-stre	n-str	-stre
Crosbie-street			Crosshall-street							Cross-street	Crown-street		Crump-street					,	ouniberiand-street	Cumming's-street	Dansie-street	Date-street	Davies-street	Dawson-street	Derby-street
148	149		152 —	153	4		9	1		_	_	E4			4	50	9	_	91	_		_	_		175   I
14	777	Ŧ	ï	13	154	155	f	2	2	159	76	191	162	1 1	164	16	₹:	= =	1 2	15	1	1	ä	H	1

							_														_										
Remarks.																						(The Privy at entrance belongs	to front houses.							( Height at entrance 4 ft. 9 in.,	6 feet 10 inches.
Court Houses Back to Back or Passage between.																												passage between			
Court Hous	= -	back to back	back to back	back to back	back to back	back to back	back to back	back to back	back to back	back to back	back to back	back to back	back to back	back to back	back to back	back to back	back to back	back to back	back to back	back to back	back to back	back to back	back to back	back to back	back to back	back to back	back to back		back to back		back to back
of of or sets.	End.	=	বং	cv	0,	<b>c</b> ≀	જ	લ	લ્ય	cv	cv (	२	2 ■	લ્ય	cv	०२	જ	લ	જ	<b>⊙</b> ≀	જ	લ્ય	Н	П	cv	જ	cv	-		(	7
Number and situation of Privies or Water Closets.	Side. End	િ																											०२		4
	Entr.											_											Н								
Courts Closed or: Open at Upper End.		closed	closed	closed	closed	closed	clused	closed	closed	closed	closed	closed	closed	closed												closed	closed	closed	closed	100	
Courts Open a															open	oben	open	open	open	oben	oben	oben	oben	open	open	,					oben
Nature of Entrance.		arched	arched			arched							arched	arched	arched	arched	arched	arched			arch ed							arched	arched	9 !	arched
Natu				oben	open	4	oben	open	open	open	open	oben	9						open	oben		oben	open	oben	open	open	open	•			
th of Ent	Wid	Ft In							5.0			0.0	0.7	3	3.10	7. 0	3.6		0.9		: :	0.9	5.0	4.10	5.0		÷				4.0
of House:	.oV ni	2	G € 5	9	9	9	9	9	9	9	ro.	က	9	4	4	4	4	4	4	4	4	4	લ્ય	c,	4	4	ಬ	-	S		20
of Courts areet.	.oV Iı ni	4	-	-	က	5	7	6	11	13	15	17	67	4	9	00	10	12	14	16	00	20	22	24	26	58	30	Н	က		<u>ه</u>
STREET OR PLACE.		Derhy-street	Dislay street	Duckinfield street																								Duke-street			
No.		17.6	17.7	178	179	180	181	182	183	184	185	186	187	188	189	190	191	192	193	194	195	196	197	198	199	200	201	202	203		204

back to back   Wall divides I Court, Bartlam-	back to back    Wall divides 3 Court, Bartlam-	back to back back to back back to back	back to back (The privy at entrance and the water closet belongs to	back to back front houses.		back to back have a court, Wood-street, back to back back to back to back to back to back to back to back to back to back to back to back to back to back to back to back to back to back to back to back to back to back to back to back to back to back to back to back to back to back to back to back to back to back to back to back to back to back to back to back to back to back to back to back to back to back to back to back to back to back to back to back to back to back to back to back to back to back to back to back to back to back to back to back to back to back to back to back to back to back to back to back to back to back to back to back to back to back to back to back to back to back to back to back to back to back to back to back to back to back to back to back to back to back to back to back to back to back to back to back to back to back to back to back to back to back to back to back to back to back to back to back to back to back to back to back to back to back to back to back to back to back to back to back to back to back to back to back to back to back to back to back to back to back to back to back to back to back to back to back to back to back to back to back to back to back to back to back to back to back to back to back to back to back to back to back to back to back to back to back to back to back to back to back to back to back to back to back to back to back to back to back to back to back to back to back to back to back to back to back to back to back to back to back to back to back to back to back to back to back to back to back to back to back to back to back to back to back to back to back to back to back to back to back to back to back to back to back to back to back to back to back to back to back to back to back to back to back to back to back to back to back to back to back to back to back to back to back to back to back to back to back to back to back to back to back to back to back to back to back to back to back to back to back to back to back to back to back to back to back to b	back to back	back to back Treat of Gilbert, street.	back to back	back to back	hack to back	back to back  No. 8 Court. Height from	back to back inside, 5 feet 8 inches.	back to back back to back back to back back to back
ba	pa	1 ba 2 ba	ba	22 Da	ba	1 ba	ba	l ba	_ o w	1 b	1 b	, a	pa	7777
က			1 * c				C.S.	п	61-4					o 01
			1			থ								લ
closed	closed	closed	closed	closed	closed	closed	closed		closed		closed	closed	closed	closed
		open				oFen		oben		open			open	
	arched		arched							arched	arched	arched	arched	arched
oben		open open		open	open	open open	oben	oben	open				open	
9 .	8	000	2.10	5.10	3. 3		0	÷ 4	3.10	5. 9	3.0	3.0	00 00	\$ \display \display \display \display \display \display \display \display \display \display \display \display \display \display \display \display \display \display \display \display \display \display \display \display \display \display \display \display \display \display \display \display \display \display \display \display \display \display \display \display \display \display \display \display \display \display \display \display \display \display \display \display \display \display \display \display \display \display \display \display \display \display \display \display \display \display \display \display \display \display \display \display \display \display \display \display \display \display \display \display \display \display \display \display \display \display \display \display \display \display \display \display \display \display \display \display \display \display \display \display \display \display \display \display \display \display \display \display \display \display \display \display \display \display \display \display \display \display \display \display \display \display \display \display \display \display \display \display \display \display \display \display \display \display \display \display \display \display \display \display \display \display \display \display \display \display \display \display \display \display \display \display \display \display \display \display \display \display \display \display \display \display \display \display \display \display \display \display \display \display \display \display \display \display \display \display \display \display \display \display \display \display \display \display \display \display \display \display \display \display \display \display \display \display \display \display \display \display \display \display \display \display \display \display \display \display \display \display \display \display \display \display \display \display \display \display \display \display \display \display \display \display \display \display \display \display \display \
00	9	000		9 9	7	∞ <del>–</del> ⇔	જ		16	cs.	જ	-		හට ව <del>4</del>
જ	4	<b>⊣</b> ∞ જ	H	es 10	~	∝⊣ಣ	લ્ય	7	တ	જ	4	9	8 01	15 18 18 18
Edward-street		Egyptstreet	Fleet-street			Flint-street	Forrest-street	Gilbert-street						
202	206	203	210	211	213	214 215 216	<b>.</b> .	818	219	550	221	222	23	226 226 227 228

	1						_								_		_			_									
	Кемавка.											One privy at entrance belongs	· co romanda		Court removed.				;	Full width.		The privy at entrance belongs	C to Hotel houses.					Paved.	
	Court Houses Back to Back or Passage between,																												
RICT.	Court Hou		back to back	back to back	back to back	back to back	Dack to back	back to back	back to back	back to back	back to back	back to back	back to back	back to back	Look of Jook	back to back	back to back,	back to back	back to back	back to back	back to back	back to back	back to back	back to back	back to back	back to back	hack to back	back to back	
LSI	and r of or sets.	End.	જ	જ		c≀		-	-		H		Н	_		જ	જ	જ	०२ ।	_	જ	1		જ	જ લ	<i>S</i> 0	ર	Н	
H.	Number and situation of Privies or Water Closets.	Entr. Side. End			1 wc		_						П		_	-				,	-		જ		•	-			
200	Sit P.P. Wat	Entr.				•		I wc		٢		က										-					1		
LIVERPOOL, SOUTH DISTRICT	Court Closed or Open at Upper End.		closed	closed	closed	closed		closed	closed	closed		closed	closed	closed		closed	closed	closed	closed	closed	closed	closed	closed	closed	closed	closed	olosod	closed	
IVER	Court Closed on Open at Upper End.						oben	open	13.4		oben					oben													
7	Nature of Entrance.		arched	arched	arched	arched		arched	arched	arched	arched		arched	arched		arched	arched	arched			arched	arched		arched	arched	arched	archad	an cried	
	Natu Entr						oben					open				oben					oben		open				пабо	open	
	th of Entited to Court	M.		જ	œ ἀ	4.0	9.0	οίς 13 ές 10 α	₹	2.	3.	4.3	3.0						0 8;		5. B	÷	5.0	3.0	$\frac{2.10}{2}$		3.10	10.01	
	of Houses o Court.	.oV i	2	જ	9	, 10,	97	ත භ	-	အ	Н	cs	භ	က	-	- 4	9	9	9	4 1	ଦ ଦଃ	က	4	9	ကေး	<u>ှ</u>	₹ 07	લ્ય	
	of Court	oN ni	જ	4	9		<b>–</b> (	es es	લ્ય	4	લ્ય	7	9	०२ -	4 -	- cv	4	9	œ ç	9	⊣ દર	Н	Н	တ	ŭ ù	- 0	₹	( CV	
	STREET OR PLACE.		Grayson-street			Great Charlotte-street	Great George-place	Great Orford-street			ane			Greenland-street	Guornillo ottoot	Hanley-street		,			Harford-lane		street						
	No. STRE							236 237   Great O	_		40 Green-lane	241		_				87	49	_	252 Harford-lane	253   Hart-street .	54 Hawke-street	55	256	20,20	59 Henry-street		
	<b>Z</b>		જ	e∢ (	CV.	ον c	. 6	સ લ્ય	લ્ય	cs	લ	es.	०२०	× α	νς ς	५ ८२	જ	00	C (	25.0	א פא	থ	c,	CX (	२ ०	80	≀ દર	લ	

Full width and paved.	This house fronts Privies in		Full width.				1		d				The Privy at entrance belongs	Built in yard of No. 31,	;	Built in yard of No. 45, Jordan-street.		Full width.			Separate yards. The houses in this Terrace are four stories in height. The middle block contains 18 houses on each this, and are back to back, with	the east side abut on work- shops, &co., and on the west on the Oil Mills.
						nassame hetween	Townson Special		passage between													
back to back back to back back to back	back to back	back to back	back to back	back to back	back to back	back to back	back to back	back to back		back to back	back to back	back to back	back to back	hack to back	Dace to cace	back to back	back to back	back to back	back to back	back to back	back to back	*.
-		-	4-	6	CV 1	-	4	4	_	41 (	es -	•		•	2	cs	-	ಣ	જ	ကင	8	
<b>∞</b>	-			0	•	4	7						-					4	•	٦		
		H											-									
closed closed	cl. sed	closed		closed	closed	closed	nagora	closed		closed	closed	2000	closed	closed			closed	closed	closed	closed	closed	- (
			open				open		oben		-	open				open						
arched		arched						arched		arched	arched	arched		arched		arched	arched		arched	arched		
oben	open		open	open	oben	open	open		open				open					oben		Onen		
18.2 12.10 3.2	0.6	5.0	3° 0	0.9	13.0	5 kg	0 10	3.10	نه د	in a	٥ c	0 0	3.6	9.10		3· O	3.0	15.4	÷ 0	 	9.81	
C1 00 00	-	6	_ _ _ _ _ _	39		07.	-	17	က	٥,	4 -	-	က	×C		٥			<b>3</b>		92	
400	-	•	-C CV	-	တ <u>*</u>	o =	-	es .	CX =	-d.0	က ထ	2	-	•	)	مد	2	≎v ·	4	ۍ د.	Ŀ	
Henry-street	Hill-street			Hotham-street		Tours tours	Jamaica-street			Jarvis-street		Jones-street	Jordan-street							Kelvinoton-nlace	:	
261 262 263	264	202	266	208	269	072	27.5	273	274	275	276	278	278	980	2	281	583	200	187 187	282	287	

			_						_								_											
	REMARKS.			(Prive at entrance helping to	front houses.	Privy at entrance belongs to	front houses.	front houses.			السيونا	the most	944	· ·											nake, m		Height from footway 6ft. 7in., two steps down, and height	niside bit. 6in.
NOT.	Court Houses Back to Eack or Passage between.			back to back	back to back	back to back	back to back	back to back	back to back	back to back	back to back	back to back	back to back	back to back	back to back	back to back	back to back	back to back	back to back	back to back	back to back	back to back	back to back	back to back	back to back	Dack to Dack	back to back	1   back to back
177	of of r ets.	End	Ì		c۲	cv	જ	П	-		٦ ٥	v		જ	જ	,	_	CV 1	4	-	। २२	H	7	-	લ્ટ	-		
ח	Number and Situation of Privies or Water Closets.	Etr. Side.		စာ								4	cs		,	ç		-	٦ ۵	6			and He		c		1wc	cv
100	Nar Situ Pr Wat	Etr.		П		_															-	-				ت ×		
LIVERTUOL, SUUTH DISTRICT.	Court Closed or Open at Upper End.			closed	closed	closed	closed	closed	closed	closed	ciosea	closed	closed		ř	closed			المعمام	closed				,	pesolo	nogoro	closed	closed
I V ENE	Court C Open at										nouo	nodo		oben	oben		oben		пабо		oben	open	open	oben				
7	Nature of Entrance.	-					arched			arched	агепеа		arched		arched	arched		arched	arched	arched	arched	arched	arched	arched	arched		arched	arched
	Natu			4. 0 arched	3. 0 arched	0 arched			oben		onen			oben			uedo.								neuo	oben	-	
	ith of Ent- se to Court.	W. ran	Ft In	4.0	3.0	3.0	3.0	3.6				် တေ	જ		က်		3.10	3.10	o e	7.10	3.0	ئ ن	3.0	ن ن ن	o - ⇔ ₹	+	3.10	3.0
	of Houses Gourt.	.o.V.		4	4	4	တ	တ	<u>م</u>	4 -		14	5	က	တေ	က		4,	۰ ح	H OC	9	9	20	9	∞ <	Ħ	4	5
-	of Court he Street.	.oV i ni		П	က	20	7	6	Į,	3 1	o c	₹. <del>4</del>	9	œ	10	?	#	٠ -	2 x	- CV	4	9	00	10	15	4	6	~ ~
	STREET OR PLACE.			Kitchen-street														Knight-street							Lawton-street	יייייייייייייייייייייייייייייייייייייי		
-	No.			288	588	290	291	292	293	762 202	906	297	808	299	300	301	500	303	305	306	307	308	309	310	2 6	770	313	314

		Onen to ward	in in f or mode									een   The Privy at entrance be-		( No Privies. The houses front	Privies in rear of Harford- street.													Full width.			The Privies at entrance be-	The Privies at entrance be-	( long to front houses.	
) <b>k</b> ]	45	Y.	-	1 -2	1 4	<u> </u>	14	, A	4.		, k	passage between	**		'k	- X	- 1		A	, k	**	N.	N.	*	*	74	N.	<b>M</b>	<b>1</b> k	, k	¥	4	4	<b>Ä</b> 'Ä
back to back	back to back	Dack to Dack	hack to hack		back to back	back to back	back to back	back to back	back to back	back to back	back to back		back to back		back to back	back to back	back to back	back to back	back to back	back to back	back to back	back to back	back to back	back to back	back to back	back to back	back to back	back to back	back to back	back to back	back to back	Hood of dood	Dack to sim	back to back back to back
~	જ -	-	1 m		_	_	_			8	_	_				-	6	~	2 WC		<b>ດ</b> ₹	_	cs.	2	4	4	cs	_	cv	-	લ	c		α <del>–</del>
1wc	_	_	_			_	_		_			-				_	1		2					-	_			_	_	_	cs	c		
	closed	n soro	posolo	closed		closed	closed		closed	closed			closed		closed	closed	closed	closed	closed	closed	closed	closed	closed	closed	closed		•	closed	closed	closed	closed	posolo	1000	closed
	5	onen C	_	5 2		_	[0]	oben	_	ि	oben	oben	<u></u>		<u>ਰ</u>		ਿ	<u> </u>	[0]	<u>ਹ</u>	િ	<u>[]</u>	<u>ਹ</u>	<u>ਹ</u>		oben	open	2	<u>ਹ</u>	<u>ਹ</u>	<u>5</u>		; '	open  c
arched open		arched			arched open		arched	arched	arched	arched	•	arched	arched	-		arched	arched		arched	arched		arched	arched	arched	arched	_	_		arched					arched
-	open	-	open	open	-	oben	8	æ	8	æ	oben	- RE	æ		oben	ď	83	open	65	_	oben	8	æ	æ	_	oben	oben	oben	-	oben	open	onen		open a
	200	9	2	4	-	က			0	0	0	00	0	-	20	1-	0		4.0			3.0	30 (		N :	3	00		36.0	0	3.10	3.10		4· 0 0
60	n of	_	9	8 9	<u>ن</u> ا د	_	-	-	3		က်	÷ 8	3		<u>⊹</u>	3.	4	8	5	iv i	8	ر د د		-			4.	0,1	<u>د</u>	÷	11 3			ν <del>(</del> 4
	-	_	_	es.	~		_	~	_	or :	_	જ	_	_	n	_	~		~		n 0		-# 0	0 0	_	2 -	_	0 0		_	7	4	_	
-			:				•	_	4,				:	_		-		:				_		_	_	:	_	_						
Leece-street	Leigh-street	:	lley		Liver-street	Lydia Ann-street	Maghuil-street		1	Manesty-lane	Marquis-street		Mary Anne-street			Mathew-street	1	Mercer-court		Mersey-street			-			TOTAL TERM		-	_		Nelson-street			New Bird-street
315	317	318	319	350	821	357	823	324	370	326	327	328	329	066	000	331	835	833	334	000	994	000	000	840	341	349	373	944	9 4	240	346	347	848	349

	Remarks			Court removed.	The houses front the Privies in rear of Brick-street	MOOTH TOTAL				The Privy at entrance belongs	to front houses. The Privy at entrance belongs	to front houses.													
	Court Houses Back to Back or Passage between,				passage between																			•	passage between
PIOT.	Court Hous		back to back back to back			back to back	back to back	back to back	back to back	back to back	back to back	back to back	back to back	back to back	back to back	back to back	back to back	back to back	back to back	back to back	back to back	back to back	back to back	back to back	
101	and or sets.	End.	cs.			જ	Н		ବ୍ଦ ୮	०२	C.S			ଦ	-	•		,	<b>-</b> -		1 63	4	cs		<b>→</b>
1	Number and Situation of Privies or Water Closets,	Side.	-		က	•	· S	-				9	က	တ		က		.c.							-
000	N. Sir.	Ent.								8	es	-	-		4		_				*				_
LIVERIOUS, SOUTH DISTRICT.	Court Closed or Open at Upper End		closed		closed	posolo	closed	closed	closed	closed	closed		closed	closed	perolo	closed				orosen			_		_
V EAR	Court (					open						open	•		oben		oben	oben	open	onen	open	open			oben
3	Nature of Entrance.		arched			arched	arcited		arched	arched	arched		arched	arched	aroned									arched	arched
	Natu Eutr		open		open		open	open	oben			open	1		neno		open	oben	open	open		oben	open		,
-	th of Ent e to Court	ranc	Ft E		4.0	٠, د د د	0.11	3.0	9 9 9		÷.	12.0	3.0	4. 7	4 %	5.0	4.6	3.10	2.10	3.0	4	4.6		40	o n
	of Houses	ıţ	03 ∞		60	०२०	o 4	1 12	4-	9	9	=	16	14	D 10	0			<b>.</b> •	N 10			4	<b>८</b> १ (	.45
	of Court,	oN O ut	cs 4	ဗေ	-	eD 7	o }.		ಲು ಸ	- <del>-</del>	¢:	×C	-	6	13	15	17	cs .	4 -	-1 00	20	2	6	11	7
	STREET OR PLACE.		New Bird-street		New Hall-street			Norbury-street		Norfolk-street									1	Norman-street					Notris-place
	No.		350 351	355 355 355	354	335	357	358	360	361	362	363	364	365	367	368	369	370	371	373	374	375	376	377	878

		Back on north side to works and south side to Oldham-	Two Privies at the entrance	thought are a Grand					Privy at entrance belongs to	Tout nouses.	Court removed.					Onen on one eide					
2, back to back. 2, back to back. back to back 2 back to back 3 back to back 3 back to back	2 back to back 4 back to back 1 back to back 1 back to back		back to back.	1 wc back to back	back to back	1 back to back	1 back to back	back to back.  1 back to back.  2 back to back.	back to back	1 back to back		1 back to back	Dack to back	1 back to back	2 back to back	1. back to back	1 hack to back	1 back to back		2 Dack to back	2 back to back
							,	-	2			€.	7					9			
61	4 wc		4						1												-02
pesolo	olosed	closed	closed	elosed	closed	closed	closed	closed	closed	closed			pasolo	olosed	closed	closed					
open open open	open open	•						oben			×		oben			ouou		open	oben	open	open
arched open open open open		arched		arched	arched	arched		arched	arched	arched		arched	archad	arched		poropod	2010		-		
open open	open open open		open				oben	oben					oben		open	oben	onen	oben	open	open	open
00000	ဝဝကလ ÷လံတ်ဗ်	8	10.8	0.7	2· 10	3.0	30	4 ÷ ÷	3. 0	3.3			5 6	9	2.0	0 4	0 0 0 0 0 0		3.6	# &:	5.0
	0 17 00 0	16.	10 1	8		10		n n <del>1</del>	4	cs.		တင	o -	9	20 1	-1 %	000	_	<b>60</b> 0	-	
3 2 2 2 2 2	O 87 H 87		જ	-	භ <u>භ</u>	1	-	रंश ल च	9	7	<b>c</b> 8	<del></del>	4 00	10	20	24 4	9	00	10	9 +	-
Norris-place Oakes-street	Ogwens-weint	Oldham-place		Olive-street North			Palm-street	Parliament-street		Park-lane		Paradise-street	rarr-solder								Pellew-street
379 380 381 383	888 885 886 887	888	389	390	305	393.	394	396 396 397	308	399	400	401	403	404	405	406	408	409	1,10	412	413

	-				_																	
	REMABES.			One Privy at the entrance be-	Social Houses								The houses front the Privies	In rear of Brownlow-street.	The privies at entrance be-	long to front houses, Full width.	One Privy belongs to front	Privies at entrance belong to	Privies at entrance belong to	Privies at entrance belong to	Court removed,	
	Court Houses Back to Back or Passage between,	•			passage between					passage between	)											
RICT.	Court Hous			back to hack		back to back	back to back		back to back		back to back	back to back	back to back	back to back	back to back	back to back	back to back	back to back	back to back	back to back	hack to back	back to back back to back
ISI	and of or sets.	End.					२ ०२	-	1 w c	· 63	०२ ।	হং হং	-		ং	લ્ય	વર	લ્ય	cv	cv	-	
H	Number and Situation of Privies or Water Closets.	Ent. Side.			2 w c																	
	Sic P. Wa.	Ent.		€.									-		જ		ଦ	cv	8	cv		
LIVERPOOL, SOUTH DISTRICT.	Court Closed or Open at Upper End.			closed	closed	closed	closed	closed	closed	closed	-	closed		closed	elosed	closed	closed	closed	closed	closed		closed
VER	Court C								open	•	open		open	open							open	open
17	Nature of Entrance.					arched	arched	arched						arched							arched	arched
	Natu Entre			open	open	4040	орец		open	open	oben	open	oben	open	open	open	open	open	open	open		
	dth of Ent.	wer ran	Ft In	3.0	8	÷ ÷	3.0	4.1	3. TO 10. 4	13.0	0 0	2.5	9.6	\$ \$.	0 .8	15.0	5.0	3.0	4.0	3. 9	3.10	0 O
	of Houses	οN		cs.	40	37 YC	००		12				7	6 9	10	10	20	00	œ	9		<b>⊢</b> ≈
	o, of Court the Street			က	1 Cr	- 0	11	०२ र	+	တ. 1	G -	<b>-</b> တ	લ	41	cv	4	9	00	10	12	НН	es #0
	STREET OR PLACE.	-		Pellew-street		,			Pembroke-gardens		Domback who			Pembroke-street							Peter's-lane Peter-street	
	No.			414	415	416	418	419	421	422	423	425	426	427	429	430	431	432	433	434	435	437

Court removed.	The houses front the Privies in rear of Mount-street.	(Height from footway 6ft. 7in., two steps down; height inside 6ft. 6in.	Height from footway 5ft. 3in.,	Paved.	Height from footway, 2 feet 3 inches. Four steps down. Height inside, 6 feet 6 inches. At the end, four steps to get into the court, and the house is taken from front house in	Shaw-alley.		
***	د. د. الا.	4 24	Pale Pale	** ** **	4 .14	* * * * *	· 보 보 보 수	4 14 14 14 14 14 14 14 14 14 14 14 14 14
back to back back to back back to back back to back	back to back	back to back	back to back back to back	back to back back to back back to back	back to back	back to back back to back back to back back to back	back to back back to back back to back	back to back back to back back to back back to back back to back
		- cv		≈ ⊣-		≈⊣⊣		* # # # # # # # #
ন	M C		- ~	-	•		€ •	
	closed 1 wc	closed	closed	closed closed closed	closed	closed closed closed	closed	closed
open open open							open	open open open open
arched arched arched arched	potoso	arched	arched	arched	arched	arched arched arched	arched	arcned
	open			open			open	open open open open
8 % % 0 4 0	œ c		0 00 is is			8 8 8 8 0 0 8 0	00H0	
os co co →	<b>®</b> -		ಬ ಚ	८१ ०० च ०			5 to co co	০ ৰ ৰ ৰ ৰ ফ
4000		4 62	4 9	- ex e	3 4		1004-	110703
Peter street	:	Pitt-street		Pomona-street Post Office-place		Poynton-street Preston-street	Raffles-street	Rathbone-street
439 440 4413 4413	444	440	447	449 450 451	463	454 455 456 456	458 459 460	461 463 465 465

,

1		-				-				***		-				-									
Remarks.				Open to yard.	(29 water-closets under the	( footways.			Full width.		a			Paved court.					Full width.				Full width.	Full width.	
Court Houses Back to Back, or Passage between.					,			<del>!</del>						passage between					passage between						
Coart House or Passa		back to back	back to back	back to back	back to back	back to back	back to back	back to back	back to back	back to back	back to back	back to back	back to back		back to back	back to back	back to back	back to back		back to back	back to back	back to back	back to back	back to back	back to back
and of or sets.	Side, Entr.	2 WC	cs -	(			જ		es 0	<i>18</i> C	v	တ	cs	_	-	०२ ०	× -	4			-	०२ ०	2		-4-
Number and Situation of Privies or Water Closets.	Side.			લ્સ		-	¢	0			_	1	-					Н	œ	લ					
Nu. Sit	End.			જ					જ														1 wc	1 WC	
Court Closed or Open at Upper End.	- 1		closed			closed	closed	closed			closed	closed	closed	closed	1	elosed	closed	closed		closed		pesolo	nosoro		
Court C		open	oben	open	open		\$	nado	oben	open	падо				oben				open		oben	oben	nago.	open	open
Nature of Entrance.				arched		arched	arched		arched	arched	arched	arched	arched			arched	arched	arched		arched					arched
Natr			open		open		ono	open			open				oben				open			open			٠
dth of Ent. 30 Court,	W. 810	Ft In 5. 9	3.10	3 3 3 3	13.9	3.0	5. TO	15.0	ස ආ අ	÷ 60	4. C	÷	2.10	4.6	00 C	9 6	3 65	3.0	12.0	ە ئە	30	0 G	17.9	16.5	ာ က က က
of Houses	oN			∞ ⊱	50		n =		90		_			0			₹ 4					x 0			ဗ
of Court,	oN ni	13	17	८४ ≄।	9	00 (	92	7 7	16	000	223	24	-		n 0	٠ ٩	9	00	-	cv	4	9-	( 00	20	<b>~</b> 0
STREET OR PLACE.		Rathbone-street										F	Redeross-street	Kenshaw-street					Rice-street			Roscoe-lane			
No.		467	460	470	472	473	474	476	477	479	480	481	485	483	484	486	487	488	489	490	491	492	494	495	496

under	4 water-closets under the	Separate yards.	The houses front the privies in Oldham-street.												Full width.									The Privy at entrance be-	tongs to more mores:						The houses front the Privies	( in rear olac, Andrew-street.	Twenty - one water - closets
							passage between																										
back to back	back to back		back to back	back to back		back to back		back to back	back to back	back to back	back to back	back to back	back to back	back to back	back to back	back to back:	back to back	back to back	back to back	back to back	back to back	back to back	back to back	back to back	back to back	back to back	back to back	back to back	back to back	back to back	back to back	back to back	back to back
	cs.			_	cs	I wc		t)	es.	-		-	જ	C)	-	cs	જ		cs	es.	٦	જ	લ્ય.	-	2	લ	_	es.	cs	es .			
	ćś			WC			cs	2 W			7							-		_	_	_			-	_			_		4	<u></u>	to =
	closed			1		closed		closed	closed	closed	closed		elosed	closed		elosed			closed	closed	closed	closed	closed	elosed	closed	closed	closed			-	closed	villa dis	
oben		open	open	open	oben		oben					open			open		open	oben										oben	oben	obeu	-	open!	oben
			arched		_		arched			arched	arched		arched	arched					arched	arched	arched	arched	arched	arched	arched	arched		arched	arched	arched	arched		arched
oben	open	uado		oben	oben	oben		oben	open			open			open	oben	open										oben					open	
14.6	11.0	15.2	2. 7	3.0	0	٠ د	-	0	9	o •	-	3.6	9		00	0	0	4.0	۵ ; ÷ ,	3.10	2.10	5.10	÷	3. 4	2.10	2.10	2.10	2.10		÷	3	10-10	3.10
 %	20 1	14			2	1, (	00.	S (	9	eo (	_	41	_				2		۵,				20	ςγ			_	<b>20</b> , 0	ю.	4	9.	ಣ್ಯ	21
C\$	4	Ter.	ભ	4	<b>o</b> ′ 0	20,0	10 10	55	c4 :	٦,	_	೧೦	<u>م</u>	7	Ç,	#:	e ;	15	36 .	4	3	20	01	13	77	91	8	25	22.5	*	56	હૈ	4,
Roscoe-lane			Roscoe-street					Rupert-place	,, street	Russell-place	St. Andrew-street			-		*						St. Andrew street										St.James-street	
498	400			205	503	₹0¢	_				_	210	211	513	513	514	515	516	219	218	519	250	120	555	523	524	525	526	5.57	258	529	230	531

LIVERPOOL, SOUTH DISTRICT.

1"	-																											
	Remarks.									Height from footway, 5 feet 4 inches, one step down, and beight incide 6 4 6 in.																		
	Court Houses Back to Bick or Passage between:							Printing					and the state of the state of the state of the state of the state of the state of the state of the state of the state of the state of the state of the state of the state of the state of the state of the state of the state of the state of the state of the state of the state of the state of the state of the state of the state of the state of the state of the state of the state of the state of the state of the state of the state of the state of the state of the state of the state of the state of the state of the state of the state of the state of the state of the state of the state of the state of the state of the state of the state of the state of the state of the state of the state of the state of the state of the state of the state of the state of the state of the state of the state of the state of the state of the state of the state of the state of the state of the state of the state of the state of the state of the state of the state of the state of the state of the state of the state of the state of the state of the state of the state of the state of the state of the state of the state of the state of the state of the state of the state of the state of the state of the state of the state of the state of the state of the state of the state of the state of the state of the state of the state of the state of the state of the state of the state of the state of the state of the state of the state of the state of the state of the state of the state of the state of the state of the state of the state of the state of the state of the state of the state of the state of the state of the state of the state of the state of the state of the state of the state of the state of the state of the state of the state of the state of the state of the state of the state of the state of the state of the state of the state of the state of the state of the state of the state of the state of the state of the state of the state of the state of the state of the state of the state of the state of the state of the state of the state of t	Passage Detween	passage between	,												
	Court House or Passa		back to back	back to back	back to back	back to back	back to back back to back	back to back	back to back	back to back	back to back	back to back	back to back		back to back		back to back	back to back	back to back	back to back	back to back	back to back	back to back	back to back	back to back	back to back	back to back	Dack to Dack
1	of or sets.	End.			CX (	જ	-	cv.	CS.	ς×	-	cv -	-	-			-	4			_	-	,	7		-	G	2
2	Number and Situation of Privies or Water Closets.	Side.	. <del></del>															_	-	-			-		ဗ	(		-
1	Situ Situ Pr	En.	G	ų	-		<b>!</b> ~						4	-	CQ (	टर												_
LA VEIN COLD, SOUTH DISTINCT:	Court Closed or Open at Upper	d.		closed	closed	closed	closed	closed	closed	closed	closed		posolo	closed	closed	closed	closed	closed	closed	closed	closed	closed	closed	closed	closed	closed	closed	_
7117	Court C	End.	oben	oben								oben	oben					to to	орен									oben
1.1	Nature of Entrance.		- do	паполя	arched	arched		arched	arched	arched		arched			arched	arched		owohod	ar cree		arched		arched	arched				
	Nati		open	onen	Todo		open	- Log			oben		oben	open	4		oben	oben	onen	oben	•	oben	ı		oben	open	oben	oben
	h of Ent-	Widi	Ft In 6. 0		· 6	3.10	6.10	े रे		3.0				; ;;			ස ස	- - - - -			ري ش		ဆ		3.1	4. 1	5. 7	<del>20</del>
	House Sourt:	o .oM ni	C2 -	4 -	12	<u>~</u>	18	-	cs	ဇာ	1	40	ء <del>-</del>	10	cv	9	တ 1		٦,	က	್	œ	C)	લ્ય	-	લ્ય	<u>}-</u> (	<u></u>
	of Court.	.oV 11 ni		.v -	વજ	7	≈ -	1 00	20	-	-	ಐಸ	o -		€S	4	9	٦ ،	ာလ	4	-	≎र	7	တ	2	લ્ય	₩ (	9
	STREET OR PLACE.		St. Vincent-street	Salthouse-lane	School-talle		Shaw Hill-street	and s-ancy			Shepherd's-place	-		Silver-street				Simpson-street			Skelhorne-street		Sparling-street					_
	No		532	553.4	535	536	537	539	240	541	543	543	5 T	546	272	248	549	550	552	553	554	555	556	557	558	559	560	196

563	Sparling-street	00	4	3. 6		arched		closed	_		cs.	2   back to back	K	
563		10	2.	3.0		arched		closed			cv	back to back	Ŋ	This has been originally one house, and there is an entrance made to the yard in
9	2000	-	G						-		•			which the court is built.
₹0 <b>c</b>	opidaments	4	χo.	.# C		arched		closed	.6		.8	Dack to Dack	<b>14</b>	belong to front houses.
292		ဧာ	œ	0 .₹		arched		closed	≎ર		cv	back to back	<b>A</b>	The Privies at the entrance belong to front houses.
266		2	œ	0 →		arched	-	closed	જ		લ્ય	back to back	ık	The Privies at the entrance
267		०२ (	20 (	13.0	open			closed	_		,	back to back	Ä	Separate yards and paved.
568	Stanley-street	25 4	ນ 4	၁၈ ဘောင်		arched		closed	_		н с	back to back	- A-	
570		# <del>9</del>	4 03			arched	open	10000			. ⊢	back to back	K. K.	
571		œ	4	3.6		arched	open				cs	back to back	ık	
573		10	જ	3.0		arched		closed		_	တ	back to back	, k	
573	t	32	cv .	લ્ડ લ		arched		closed			-	back to back	- N	
274	Summer-street	-	4		oben		oben		_		-	back to back	, k	
275		ာ	4	7.6	oben			closed			-	back to back	N.	
220		લ્ય	CQ :	တိ		arched		closed			cv	back to back	N.	
222	Surry-street	-	-	3	oben			closed			-	back to back	ik	
278	Sydney-street East	-	≎र ।			_	oben		-	_	တ	back to back	*	
279	Tarleton-street	-	C?	er i		arched		closed	-	,		back to back	. Y	
280		တ	cv.	_			oben			_				Open to yards.
281	Temple-buildings	7	CQ.	6 9			_	closed	_	_	-	back to back	Ti.	
282		တ	4	7. 2				closed			7	back to back	**	
583		i O	4 -	2 6			_	closed			-,	back to back	¥.	
400		- 0	di x	, i			oben		_	_	٦,	back to back	* 1	
200	Thomas-street	D r			nada	Lodono	_	crosed	c	_	4	back to back	4 -	
283		- or		10 10 10 10 10 10 10 10 10 10 10 10 10 1			mado	Posolo	8 0		_	back to back	4 -14	
88		10		3.		arched		ploged	?	_	4	hack to back	1.2	
589		2	4	, cs		arched		closed	_	_	-	back to back	i ki	
										_				(Height from footway 5ft. 6in.,
230		6	Н	ဗ ဗ		arched	<u> </u>	closed	-			back to back	. M	one step down, height in-
169	,	11	က	3.0		arched		closed	_			back to back	*	stag out. out.
292		C)	જ	e 30 30 30 30 30 30 30 30 30 30 30 30 30	oben		<u>.</u>	closed	_	_	०२	back to back	N.	
293		4	-	α ÷		arched		losed	-	-	-	back to back	¥	

•

	-	'1																														
REMABRES							Full width.																			D	raved Court.		Comomoto woods	Deparate yains.		
Court Houses Back to Back or Passages between.							passage between																									
Court House or Passag		back to back	back to back	hatte to back	bank to back	back to back		back to back	back to back	back to back	back to back	back to back	back to back	back to back	back to back	back to back	back to back	back to back	back to back	back to back	back to back	back to back	back to back	back to back	back to back	back to back	back to back	back to back	back to back		back to back	DACK TO DACK
nd of r sets	End.	ଟ	-	٠.	20	¢5	က		cs.	-	જ	_	CS.		7						and a second					1	<del>-</del>	cs.	7			0
Number and Situation of Privies or Water Closets	Side. End			4	ł			C3				ೞ		က		-	-			တ		- 1	-1	25	n :	G I	-			•	4	_
Nur Situ Pri Wate	Ent.		CS.																													_
Court Closed or Open at Upper End.	0	closed	Posolo	7000	closed	closed		closed	closed	closed	closed	closed			closed	closed	closed	closed		closed		closed	closed	closed	closed	closed	closed	closed	closed		closed	
Court (Open a			open	onen	Lot		open						open	oben					open		oben									oben		nado
Nature of		arched	arched			arched		arched	arched	arched	arched	arched			arched	arched	arched	arched		arched	arched			arched			arched	arched	arched	arched	arched	arched   open
Nat			uouo	open	open		open						.uado	open					oben			oben	open		oben	oben						
th of Ent-		Ft. In 2. 9	ල ද ස් :		8	3. 1	4.7.	3. 0				6 %	₹ 50	3. 2	3.10		50 ₹		3.0	⊕ 0	6 •≈	3: 7			_	9.0		4.0	9, 10	2, 10	2.10	11: 10
of House,	oN ii	1	\$0 ±	4 4	* 50	80	15	<b>CQ</b>	4	cs.	4	4	4		H	4			-		ණ	-	_	4		11	00	6	4	ဘ	3- 3	G
of Court	oN 1 ti	9	00 0	7	4 (20	FH	-	H	က	Ĉ	4	9	00	Ter.	ř	.co	10	7	6	11	13	15	17	19	21	23	25	27	50	CS.	43	2
STREET OR PLACE.		Thomas-street			Tobin-street		Trafford-weint	Trafalgar-place	:	)					Upper Duke-street	Upper Frederick-street.				,												
No.		169	595	000	598	599	000	109	209	603	₹09	605	909	607	800	600	610	611	613	613	614	615	616	617	618	619	620	631	655	623	469	625

	,			
	Court Houses Back to Back or Passage between.			
The second second second second second second second second second second second second second second second second second second second second second second second second second second second second second second second second second second second second second second second second second second second second second second second second second second second second second second second second second second second second second second second second second second second second second second second second second second second second second second second second second second second second second second second second second second second second second second second second second second second second second second second second second second second second second second second second second second second second second second second second second second second second second second second second second second second second second second second second second second second second second second second second second second second second second second second second second second second second second second second second second second second second second second second second second second second second second second second second second second second second second second second second second second second second second second second second second second second second second second second second second second second second second second second second second second second second second second second second second second second second second second second second second second second second second second second second second second second second second second second second second second second second second second second second second second second second second second second second second second second second second second second second second second second second second second second second second second second second second second second second second second second second second second second second second second second secon	Court Houses Back to Back or Passage between.		back to back	2 w c back to back back to back
1	gr. rg	End.		wc
	ber an ation or vies or Close	ide,		दर
2	Number and Situation of Privies or Water Closets.	Ent. Side, End.		-
	sed or Upper		closed	closed
1	Court Closed or W	End		
	Nature of Entrance.			arched open arched
	Nath		1 9· 0 open	
	o, of Court the Street,	ui N	9.0	<del>4</del>
	of House n Court.	oN i	1	က တ
	dth of Ent- ree to Court	W.i	4	တ္တ
	STREET OR PLACE.		Wood-street	099
	No.		658	600

Ten of the above Courts have been removed since numbered.

KIRKDALE DISTRICT.

	REMARKS,							The Privy at entrance be	Cougs to front houses.			Abuts on back street.	Back on one side to garden	The Privies at entrance be-	tong to front nouses.		Separate yards.	Built in yards of front houses.	Built in yards of front houses.
	Court Hou es Back to Back or Passage between.					٠	passage between	)				passage between					passage between		
	Court House		back to back	back to back	back to back	back to back		back to back	back to back	back to back	back to back			back to back	beck to back	back to back			
2	of of etc.	End.				61		Н	-		61	2 62 2 8	2		7	જ		-	
101	Number and Situation of Privies or Water Cloets.	Side. End.	1		,	-	c≀							87		-			
듹		Ent.			П			-	1		c3			3,		_	c.	,	-
MIKKDALE DISTRICT.	Court Closed or Open, at Upper	pq.		closed		pasoro		closed									closed	clesed	c:cseq
4	Court	4	open	100	open	open	open		open	oben	oben	open	open	open	open	open		1	
	Nature of Entrance.		arched		arched										arched			rehed	
	Nati		0000	open		open	open	open			open	oben	oben	open		cben	cpen		chen
	of Court the Street,	ui	96	8.10		÷ 63	4. 2	7. 0	9. 7	1; 0	÷ 5	10.4	5.0	3. 5	3.0	0;	12.6	ر ن ن	
	of Houses n Court.	ON	ಸಾಣ	4	ᆌ :		œ	લ	4	10	o ÷	# G	13	6	4	71 (	÷ 00	-	#
	th of Ent- ce to Court	Wid		۲.	٦,		က	-	တ	ر د م	ء. ح	101	87	-	н	ુ (	ler.	C? -	#
	STREET OR PLACE,		Back Claremont-street.	Back Stanley-crescent	Bootle-lane	Castle-street.		Fulford-street			Morlow ofweat	Pleasant-street North	Smith-street	Spencer-street	Summer-gardens		w nittle-street		
	No			≀ თ	4,	၀ ဗ	7	œ	6	2;	16	22	14	15	16	17	25	8 5	1,

#### EVERTON.

	Вемавкя,		一 一 一 一 一 一 一 一 一 一 一 一 一 一 一 一 一 一 一		Separate yards & water-closets.	South side back to back, north	side seperate yards. The privies at entrance belong	to front houses.	Back to gardens in rear of	bouses in Soho-street.  Back to back on east side, and	passage on west side.	Back to back on the west and open to Court on the east.	The houses past the privies in	Back to Bounday-place.	Wall divides from 1 Court,	Separate yards & water-closets,		Separate yards. Separate yards.
	Court Houser Back to Back or Passage between.				passage between									passage between		passage between		passage between
	Court Hous			back to back	back to back		back to back	back to back	Dack to Dack				back to back	back to back	back to back	back to back back to back	back to back back to back	
	of of or	End.					¢.	4	6	4 6	73	က			-	0,00	<u>ы</u> — - с	4
	Number and Situation of Privies or Water Closets.	Ent.   Side.   End.	-	2												4 0		
E VENTALOIN	Nur Situ Pr	Ent.			6	. 67	1 6		4								- यां ने म	
7 . 7	Court Closed or Open at Upper	End.			closed	-		closed	70070				closed	closed			closed	
	Court C	<u>ন</u>		oben	oben	open	open	open	Onen	Todo	nado	oben			open	open open open	open	open open
	Nature of Entrance.																arched arched	
	Nat Ent				open							oben	open	open	open	open open open		open
	in of Ent-		Fth	٠ ن	10.0	0.91	4.0	2.0		15.7		16.5	4.	12.0	9.	13.3 13.3 5.7 5.0		15.0 15.0
	osnoH lo	.oV ni		6,	2 22	2	2	9 2	- ∞	4		4	9	10	7.0		6 04 02 02	
	of Court the S.reet	o <b>N</b>			01 01	2	-		1 61	· c	1	4	9	Ter.	23	4 느냐 형	5 to 0, 1	Ter.
	STREET OR PLACE.			Back Beau-street	" Roscommon-street	- 1≥	Beresford-street		Bickerstaffe-street	Bute-street					Clegg-street	Coronation-street Douro-street		Earl-street
	No.			П	ලද ග	4	, 70	91	- 00	0		10	11	12	13	41 15 16 17 18	2002	23 23

Separate yards. Separate yards. Separate yards. Separate yards. Separate yards. Separate yards. Back to stable yard. Separate yards. Separate yards. Separate yards. Separate yards. Separate yards. Separate yards.	Privies at entrance belong to front houses. Separate yards. Separate yards. Separate yards. Separate yards. Separate yards. Frivy at entrance belongs to front house.	Courts No. 1 to 15, the privies at entrance belong to the front houses.
passage between passage between passage between passage between passage between passage between passage between passage between passage between passage between passage between passage between passage between passage between passage between passage between passage between passage between passage between passage between passage between passage between passage between passage between passage between passage between passage between passage passage passage passage passage passage passage passage passage passage passage passage passage passage passage passage passage passage passage passage passage passage passage passage passage passage passage passage passage passage passage passage passage passage passage passage passage passage passage passage passage passage passage passage passage passage passage passage passage passage passage passage passage passage passage passage passage passage passage passage passage passage passage passage passage passage passage passage passage passage passage passage passage passage passage passage passage passage passage passage passage passage passage passage passage passage passage passage passage passage passage passage passage passage passage passage passage passage passage passage passage passage passage passage passage passage passage passage passage passage passage passage passage passage passage passage passage passage passage passage passage passage passage passage passage passage passage passage passage passage passage passage passage passage passage passage passage passage passage passage passage passage passage passage passage passage passage passage passage passage passage passage passage passage passage passage passage passage passage passage passage passage passage passage passage passage passage passage passage passage passage passage passage passage passage passage passage passage passage passage passage passage passage passage passage passage passage passage passage passage passage passage passage passage passage passage passage passage passage passage passage passag	passage between passage between passage between passage between passage between	
back to back back to back back to back back to back back to back back to back back to back back to back back to back back to back back to back back to back back to back back to back back to back back to back back to back	back to back back to back back to back back to back	back to back
	63 - 63 - 63	N H
© 02 → F	N	
84 84	6 - 6	24 64
closed		closed
open open open open open open open open	oben oben oben oben oben oben oben oben	
arched arched		
open open open open open open open open		open
15.00 115.00 115.00 115.00 115.00 110.00 110.00 110.00 110.00 110.00 110.00 110.00 110.00 110.00 110.00 110.00 110.00 110.00 110.00 110.00 110.00 110.00 110.00 110.00 110.00 110.00 110.00 110.00 110.00 110.00 110.00 110.00 110.00 110.00 110.00 110.00 110.00 110.00 110.00 110.00 110.00 110.00 110.00 110.00 110.00 110.00 110.00 110.00 110.00 110.00 110.00 110.00 110.00 110.00 110.00 110.00 110.00 110.00 110.00 110.00 110.00 110.00 110.00 110.00 110.00 110.00 110.00 110.00 110.00 110.00 110.00 110.00 110.00 110.00 110.00 110.00 110.00 110.00 110.00 110.00 110.00 110.00 110.00 110.00 110.00 110.00 110.00 110.00 110.00 110.00 110.00 110.00 110.00 110.00 110.00 110.00 110.00 110.00 110.00 110.00 110.00 110.00 110.00 110.00 110.00 110.00 110.00 110.00 110.00 110.00 110.00 110.00 110.00 110.00 110.00 110.00 110.00 110.00 110.00 110.00 110.00 110.00 110.00 110.00 110.00 110.00 110.00 110.00 110.00 110.00 110.00 110.00 110.00 110.00 110.00 110.00 110.00 110.00 110.00 110.00 110.00 110.00 110.00 110.00 110.00 110.00 110.00 110.00 110.00 110.00 110.00 110.00 110.00 110.00 110.00 110.00 110.00 110.00 110.00 110.00 110.00 110.00 110.00 110.00 110.00 110.00 110.00 110.00 110.00 110.00 110.00 110.00 110.00 110.00 110.00 110.00 110.00 110.00 110.00 110.00 110.00 110.00 110.00 110.00 110.00 110.00 110.00 110.00 110.00 110.00 110.00 110.00 110.00 110.00 110.00 110.00 110.00 110.00 110.00 110.00 110.00 110.00 110.00 110.00 110.00 110.00 110.00 110.00 110.00 110.00 110.00 110.00 110.00 110.00 110.00 110.00 110.00 110.00 110.00 110.00 110.00 110.00 110.00 110.00 110.00 110.00 110.00 110.00 110.00 100.00 100.00 100.00 100.00 100.00 100.00 100.00 100.00 100.00 100.00 100.00 100.00 100.00 100.00 100.00 100.00 100.00 100.00 100.00 100.00 100.00 100.00 100.00 100.00 100.00 100.00 100.00 100.00 100.00 100.00 100.00 100.00 100.00 100.00 100.00 100.00 100.00 100.00 100.00 100.00 100.00 100.00 100.00 100.00 100.00 100.00 100.00 100.00 100.00 100.00 100.00 100.00 100.00 100.00 100.00 100.00 100.00 100.00 100.00 100.00 100.00 100.00 100.00 100		0 0 ÷ ÷
8 2 1 1 1 1 1 1 1 1 2 2 2 2 2 2 2 2 2 2		9 9
######################################	8 10 Ter. Ter. Ter. Ter. Ter. Ter. 1 1	
Earle-street  Bccles-lane  " village  Garden-lane  Garden-lane  Great Homer-street  Howarth-street	Hiad-street	ochkinson-sittet
44 4 4 4 4 4 4 4 4 4 4 4 4 4 4 4 4 4 4	4 4 4 4 4 4 4 4 4 4 4 4 4 4 4 4 4 4 4	57

EVERTON.

	Пхмляка.			- Joseph Charles		front houses.	- X. **(1.6.200)		Separate yards. Separate yards	Separate yards; the houses front the privice in the rear	of Koscommon-street.			Seperate yards.		
	Court Houses Back to Back or Passage between.								passage between passage between	passage between						
	Court Hous			back to back	back to back	back to back	back to back	back to back	back to back back to back		back to back	back to back back to back	back to back back to back	back to back	back to back back to back buck to back	
	and or sets.	End.		-	63	67	ಣ	≎ ==			C)	CS.	I we	1	- 82	
NO.	Number and Situation of Privies or Water Clesets.	Ent. Side. End.										ಣ				
EVERTON.	1			63	¢1	67	63	7.5	, & 1		63	1	-	જ	-	
S	losed or t Upper													closed		
	Court Closed or Open at Upper End.			open	open	oben	open	open	open open open	oben	open	open	open		open open	•
	Nature of Entrance.														arched	
	Natu Entr			open	open	open	open	open	open open open	nedo	open				open	
	o. of Court	ni ni	Ft I	5.10	5.0	4.	.t.		4. 4 4. 4 15.0 15.0	15.0	3. 4	6.8 15.4	; ÷;	9. cg	2.53. 2.53. 2.53. 2.53.	
	of Houses.	oX		∞	80	10	10	10		9	၈၁	တ က ,		2 4 r	o	
	-tnA do Atb. -tnO ot son	Wi rai		5	-	6	Ħ	15.	Ter.	Ter.	<del></del> 63	2020	24 A	1 - Ler.	. ro ca	
	SPREET OR PLACE.			Jenkinson-street				1-1-1	Johnson-street	,	Prince Edwin-lane			Prince Edwin-street		
	No.			53	59	09	61	93	62 66 67	89	60.0	73.2	27.5	22.2	78	

r i	long to front houses.		Full width.	Separate yards.	Separate yards.	Separate yards.	Separate yards.	Separate yards.	Full width.	Separate yards.	Separate yards.	Separate yards.	Separate yards.	Separate yards.		Separate yards.	Separate yards.	Separate yards.	Separate yards.	Separate yards.	Separate yards.	Separate yards.	Separate yards.	Separate yards.	Separate yards.	Separate yards.	Separate yards.	Separate yards.	Separate yards.	Separate yards.	Separate yards.	Separate yards.	Separate yards.	Separate yards.	Separate yards:		
				passage between	passage between	passage between	passage between	passage between		passage between	passage between	passage between	passage between	passage between		passage between	passage between	passago between	passage between	passage between	passage between	passage between	passage between	passage between	passage between	passage between	passage between	passage between	passage between	passage between	passage between	passage between	passage between	passage between	passage between	nassaga hatwaan	passage or enters
back to back	back to back	back to back	back to back						back to back			`			back to back																					back to back	
8	લ્ય	9	~ C?																					_						_					_	2 2	
			က																_									_									
65	cs		4						4																												
										closed	closed	closed	closed	closed	-				closed	closed	closed	closed	closed	closed	closed	closed										elosed	-
open	open	open	open	open	open	open	open	open	open						open	open	open	open	,								oben	oben	open	open	open	open	open	oben	open	uouo	10.1
arched	arched																				_				•	_									•	arched	
		open	open	open	open	open	oben	open	open	open	oben	open	oben	open	open	open	open	oben	oben	open	oben	oben	open	oben	oben	oben	open	oben	oben								
8.5	3.0	15.0	3. 5. 4. 0.	12.0	٠ ا							0					0						15.0					15.0	15.0	15.0					0		,
138	18	=	16	20	2	_	-	<u> </u>	8	s	8	8	00	4	6 1	10 1	ж П	6				 0_		<del></del>	œ						_				7	# 6	٠ ا
4	9	00	120	Ter.	Ter.	Ter.	Ter.	Ter.	2	Ter.	Ter.	Ter.	Ter.	Ter.	Ter.		Ter.	ler	Ler.	Ter.	Ter.	Ter.	Ter.	Ter.	Ter.	Ter.	Ter.	Ter.		•							
Prince Edwin-street									Rokeby-street						Roscommon-street				Rose-vale								Salisbury-street									Sheridan-street	
80	81	83	8 4	85	86	87	88	83	9	91	3	93	94	95	96	9,	98	99	100	101	103	103	104	105	100	107	108	100	110	111	112	113	114	115	116	110	

EVERTON.

1																	
Remarks					Separate vards.		Separate vards.	Separate vards.	Separate vards.	Separate vards.	Separate vards.	Separate vards. The houses		of Tarleton-street.	Separate vards.		
Court Houses Back to Back or Passige between.	•				passage between	•	passage between	passage between	passage between	passage between	passage between	passage between	passage between	passage between	passage between	•	
Court Hous		back to back	back to back	back to back		back to back										back to back	back to back
of of or ets.	Ead.	1	_			_										က	જ
Number and Situation of Privies or Water Closets.	Side. End																
Nun Situ Pr Wate	Ent.	Н															
osed or Upper			10001	nesoro	closed		closed							-			closed
Court Closed or Open at Upper End.		open	open	open		oben		open	open	open	open	open	open	open	open	oben	
Nature of Entrance.		arched	arched	arched		arched open										arched	arched
Natu Entra					open					open	open	open	open	open	oben		
ith of Ent.	iW Wid	Ft. In 6. 3	ن ن ن	- O	15.0	3.0	15.0	5.0	0	15.0	0	15.	15.0	15.0	<u>.</u>	<del>ن</del>	ು ಕ
					-	ಌ	_	-	=	~	15	5	=	=		တ	23
of Houses	.o.V.	દર	<u> 1</u>		80	ಣ	10	2	10	9	00	9		10 15	_	ф Ф	ಣ
of Court the Street. of Houses	ni .oX	દર	4 c				10	2	10	9	00	9	တ	10	2	2 8 3	4 60
the Street.	ni .oX	દર	410	- 9	Ter. 8	t 1 2	10	2	10	9	00	Ter. 6 15	တ	10	Ter. 10	Upper Beau-street 2 8 3	44

WEST DERBY.

	Remarks.											rds.				rds-	rds.	rds.				ه به اامر ه	e centars.	·en.					
	A					Full width.						Separate vards.				Separate yards-	Separate yards.	Separate yards.		Te. 11 144.	Eull width.	W C in the collere	Someroto re	Schaiaic Jains	Full width	Full width.	Full width.		
	Court Houses Back to Back or Passage between,											nassare hetween	Lucaneo ocenecal			•							nessage hetween	passing periodi					
	Court Hous		back to vard	back to back	back to back	back to back	back to back	back to back	back to back	back to back	back to back	Dack to Dack	back to back	back to back	back to back	back to back	back to back	back to back	back to back	back to back	back to back	bark to back	Data to Data	hack to back	hack to back	back to back	back to back	hack to hack	Date to our
	and n of or osets.	End.		-	-	4	П	H	c≀ (	. c	·	1		_	9				-	٦ ٥	₹ 0	•		6	4			2	ŧ
TOUT	Number and Situation of Privies or Water Closets.	Ent. Side End				6.5		_					1	_		_		_		4		_				_			
בות ו			-	_												_		•	es.							9	က		
WEST DEADY.	Osed or Upper	i			pesolo	2000	closed	closed	closed	pascio	closed	2000	closed	closed								closed	200				closed		
	Court Closed or Open at Upper		open	open	oben	open					-	open			obcu	oben	oben	oben	open	nodo	onen	-	onen	nedo	open	open	4	open	
	e of			arched									arched									arched							
	Nature of Entrance.		open		open	oben	oben	oben	open	open	open	oben	_	oben	oben	oben	oben	oben	open	Open	onen		onen	open	open	open	open	open	•
	th of Ent-	uga	20	3 %	0	0	Ct .	-	0 c	2 6		4	œ	en 4	0 .	ت ن ن			ر ر ر			3. 1					15.10		
	Juoo ni	-	63		10	10	-41	က	ت د د	ۍ د -	H 77	, es	Н	6	: ·	<u>۔</u> ن	<u></u>	റ	<b>20</b> 10	> -	1 65	_	_		_	8			
	o. of Court the Street.		-	૦૨ ⊢	4 01	. –	cs :	. s	-H =	) a	20	વર	_	က <sup>န</sup>	٠ ا	ler.	ler.	i.	- c	-	(6)	CS	-	-	œ	20	<b>!</b> ~	cs.	
			: :	:			:	:				:	:							h		:	:	:::::::::::::::::::::::::::::::::::::::					
	STREET OR PLACE.		Back Bolton-street	Back High-street	)	Back Mason-street	Back Myers-street	ar rom-rang				Barton street	Elucher-street					Bolton-street		Castle-street South.		Corlett-street	:	Dalton-street					
			Ã	Ã		Ä,	ų ų	á			1	m i	Ä					ğ	ŀ	<u>್</u>	(	<u>ٽ</u>	<u>ت</u>	<u> </u>					

WEST DERBY.

								-		-										_			_			_
	Remarks,				3	Wall divides I Court, Stan- hone, street.					The Petties at entrance be-	(The Petties at entrance be-	long to iront nouses.		The Petties at entrance be-	Full width.	Open at back to gardens.	Open at Dack to court.								
	Court Houses Back to Back or Passage between.								passage between							passage between	1	nassage between	0							
	Court Hous		back to back	back to back	Dack to back	back to back	back to back	back to back	Dates to back	back to back	back to back	back to back	back to back	back to back back to back	back to back				back to back	back to back	back to back	back to back	back to back	back to back	back to back	
	and or or osets.	Side. End.	્ર	<u>८</u> २ (	35	-	-	cs -		-	दर	cs.	-	-	લ	20	0.		HC	र दर	લ		es -	٦,		
TOU	Number and Situation of Privies or Water Closets.				<b>~~</b>												cs									
7		Entr.									दर	લ		cs				०२								
WEST DENDI.	Court Closed or Open at Upper		closed	closed	closed										closed	closed			closed	closed	closed	closed		closed		
	Court					open	open	open	open	open	open	oben	open	open	1		open	open					oben	Conon	open	
	Nature of Entrance,									arched	arched	arched		arched										orchad	arched	
	Nati Enti		open	open	oben	open	open		open				open	ореп		oben	open		open	open	open	oben	oben	oben		
	ting lo di		Ft.In 7-7		?' 	5. 1	5.10	01.÷	) ÷	က်	3.	3· C	oc ∘		3.0		၀ တ က် က်		3.10	9 :0				4 c.	- <del>သ</del> ကေ	
	of Houses	oN ii	9	9	<u>م</u>	12	00	4-	- 4	Ç1	c-	11	ಬ	0 -2	8	16	04 E	~ ~1	61 5	00	ಣ	က		ာင	4 01	
	of Courts	, ni		rg.	c3	4	9	φ <u>c</u>	2 24	62	4	9	8	25	7	63	01.0	-	Ho		7	24 .	4 :	ο α	10	
	STREET OR		Eaton-street East						Fairclough-lane	Falkner-street						Foundry-lane	Grinfield-street	Green-street	Harding-street					·-		
	No.		33	34	35	36	37	38	40	41	43	43	44	45	47	48	50	51	52	54	55	56	202	200	60	

Water-closets at entrance be-	150500 ATOM OF STORY		Height at entrance is 4ft. 6in., two steps down, height inside 4ft. 6in.	Separate yards. Separate yards. Separate yards. Separate yards.		Separate yards. Full width. Full width. Full width. Full width.	Separate yards. Separate yards. Separate yards.
	• 1			passage between S passage between S passage between S passage between S passage between S		passage between E	passage between spassage between passage between passage between
back to back back to back back to back back to back	back to back back to back back to back back to back back to back back to back back to back	back to back back to back back to back back to back back to back back to back	back to back		back to back back to back back to back back to back	back to back back to back back to back	back to back
HO00 00	- 3	03 03 07			0101 01		21
0	L4				- 67		
3 w c	1 1	7 00			g '9		ਾਹ
	closed	closed closed		,	arched arched	closed clesed closed	closed
open open open	open open open open	open open open		open open open	open	open	open open open
arched arched arched	arched arched arched arched	arched arched	arched				
nedo	open open	open open open		open open open open	cpen open	open open open	open open open open
\$ 4 6 6 4 6 6 4				0000	က်လေးက ကြောင်းကိ	x0000	15.0 15.0 15.0 15.0
405. 0		64545 1			∞ ∞ ⊷ ຕ	20 10 11 10 11 11 11 11 11 11 11 11 11 11	
12 14 16 18	22222	2 0 H 2 4 H 5	, 73	Ter. Ter.	- © ™ %	Ter.	11
Harding street	High-street	Holborn-street Hop-street Jubilee-street	-		Lorton-street	Low-bill	Milk-street
61 63 63 63	65 66 68 68 69 71 71	3445	62	8 8 8 8 8	86.54 87.04	888888	95 95 97

WEST DERBY.

	,																											
	Remarks.		Separate vards.	Separate yards.	Separate yards.			Rull width	Separate vards.	Open to yard at back.			Separate yards. Full width.	Separate yards. Full width.			Separate yards. Full width.		Separate yards.						•	Open to gardens. Senarate wards		
	Court Houses Back to Back or Passege between,		14	~			14	14 1	passage between	0	passage between								passage between	-			passage between	-	ш.		. 14	
	Court Ho		back to back	back to back	back to back		back to back	back to back	one of women			back to back	back to back	back to back	back to back	back to back	back to back	back to back back to back		back to back	back to back	back to back		back to back	back to back	hack to back	back to back	back to back
	and or sets.	End.			c	2 wc	,	- 4	•		_		c	4 es				ର ର			d	N 64			c₹		જ	०२
KBY.	Number and situation of Privice or Water Closets.	Entr. Side. End.													က									၁		n		
	Sis P P	Entr.					07	T WC		CS.									•	٠,	٦ ٥	१०ः	ςγ					
WEST DEKBY.	Courts Closed or Open at Upper End.									_		closed	pasoro	closed	closed	closed	closed		_	-	1 010003				closed		elosed	closed
	Court		oben	oben	open	open	oben	open	open	open	oben							open	open	oben	oben	open	open	oben		open	24	
	Nature of Entrance.																-	arched		arched	arched	ar cure						
	Nat Ent		open		open	cpen	open	open	oben	open	open	oben	open	open		open	oben		oben			open	open	open	oben	open	open	open
	th of Ent-	Mid	Ft In	15.0		ر م م		÷ ±	19.0	10.0	3. 7	15.0	10.4	15.0	15.1	15.2	15.0	4.4 0.0			-	ა. ფ. ფ.		5.	င က (	20.5	, in	6. 1
	of Houses 1 Court.	.oV ii	12			7	0	9 [				9		4 9			-		G.	<b>—</b>	۰ د	0 0	13	co	-#1	25	00	9
	of Courts he Street.	oN I ni	Ter.	Ter.	Ler.	4 00	CV -	4 6	Ter.	લ્ય	-	, c	3 10	ಾ ೧≀	7	9	00	<b></b> ∵	Ter.		<b>→</b> •	• <del></del>	33	C3	<del>-1</del> (	2 2	-	e:
	STRRET OR PLACE.		Winshull-street		1 V V V V V V V V V V V V V V V V V V V	Mount vernon-road	Mount Vernon-view			Myers-street	Prospect-street	Sandon-street			and desired			Smithdown-lane	Sophia-street	Stancliffe-street	Stanhope-street	Toper Dalton-street	17		,	Wavertree-road	Wood-street East	
	No.		86	00	6	103	103	104	106	107	108	109	110	113	113	111	115	116	118	119	120	122	123	124	125	126	128	139

Full width. Full width. Full width. Full width. Separate yards.
passage between
back to back back to back back to back back to back back to back back to back back to back back to back back to back back to back back to back
— 44 — 60
closed
open open open open open open open open
4 5 7 0pen 4 5 7 0pen 1 5 0 0pen 6 15 0 0pen 6 15 0 0pen 6 15 0 0pen 6 15 0 0pen 6 15 0 0pen 9 16 0 0pen
Wood-street East.
130 133 134 135 136 137 138

																			_	_			
	Remarks.		Wall divides 2 Court, Rice-	Wall divides 2 Court, Ashley-street.	Wall divides 4 Court, Ashleystreet.	Wall divides 6 Court, Ashley-street.	Wall divides 8 Court, Ashley-	Wall divides 10 Court, Ashley-street.	Wall divides 12 Court, Ashley-street.	Wall divides 14 Court, Ashley-	Open at back.	Open at back.			b								
	Court Houses Back to Back or Passage between.		back	back	ack	back	ack	ack	ack	ack		100	ack	ack	ack	ack	ack	ack	ack	ack	ack	ack	ack
	Court		back to back	back to back	back to back	back to back	back to back	back to back	back to back	back to back		hack to hack	back to back	back to back	back to back	back to back	back to back	back to back	back to back	back to back	back to back	hack to hack	back to back
1	and of or sets.	End.		H	.63	2	C4	67	2	63	c	00	2 63	07	27 0	1 01	67	67	07	C7 (	24 0	-	
L'A	Number and situation of Privies or Water Closets,	Entr. Side. End.	-								7												-
	Sit P Wad	Entr.																					
LOAIBIR FARD.	Court Closed or Open at Upper End.		closed	closed	closed	closed	closed	closed	closed	closed													
	Court C										oben	open	open	open	open	open	open	oben	oben	oben	oben	uedo	oben
	Nature of Entrance.		arched																				arched
	Natu Entr			open	open	oben	open	open	open	open	open	open	open	open	open	open	open	oben	oben	oben	open	open	
	dth of Ent e to Couri	8nc	Ft In 2 7	0.9	6. 0	5. 4	0.9	0.9	5.10	2. 0		2 -		2.6	2.70			4.6			3 6		
	of Houses		-	9	9	9	9	9	9	4	22 0	0 60				9			_			တ	63
	of Court	ı uj	7	-	ಣ	5	2	6	11	13	15	7 6	4	9	∞ <u>⊆</u>	12	14	16	20 8	2 2	27	26	28
	STREET OR PLACE,	-	Abstinence-street	Albert-street																			
	No.		п	c,	ಣ	4	2	θ	7	œ	6	1	13	<u> </u>	4 5	16	17	00	67	2 2	55 75 75	23	77

Full width. Full width. Full width. Full width.	(The houses front the Privies in the rear of Anne-street.		line Frivy at entrance be-										A. C.	Full width.					Privy at side be longs to front houses.		The Privies at entrance be-	(The Driving of antisance be-	long to front houses.	0		CTIL. Desirad of antrongo be.	long to front houses.	
back to back back to back back to back back to back	back to back		back to back	back to back	back to back	back to back	back to back	back to back	back to back	back to back	back to back	back to back	back to back	back to back	Look to book	back to back	back to back	back to back	back to back	back to back	back to back		back to back	back to back	back to back	back to back	back to back	back to back
<b>~~~</b>	-	_	-	64	_	9 64	2	cs	CX /	35	2	<u>ښ</u>	c∢	_		25 00		-11	C.	_	8		**	-	-	-	ÇŞ	-
	61				64					_		_	_	WC	_		3			_		_			-	-		
			_									_	_	_	-			<b>ন</b>			25		67	70	_	7	C.S.	
closed closed closed closed														-	crosed									closed	closed	closed	· ·	
	open	closed	closed	closed				open	open	oben	nado	oben	oben	oben		open	Open	open	open	open	open	1	open				open	oben
	arched open		0		open	open	oben		*			_	arched	L'org	Brened	arched	arched	-								arched	arched	
open open open		open	open	open	open	орен	open	open	oben	oben	open	open		oben		neno		open	open	open	onen		open	open	open			oben
0023	0	3	0	0	3	n 3	- c	600	5.	0	3	-		25	- 1	- 0	0	0	t-	9	,		ಣ	œ	4	0	9	9
	က်	÷	ò	áo	es c	9 5	2 10	· •	4	9	-	÷	_			÷ ÷	_		Ġ	· ź	+		4	ŝ	*		÷	**
100000000000000000000000000000000000000	4	23	27	4	ap :	9 5	2 OZ.	, <b>3</b>	9	9	<b>∞</b>		9	ॐ ।	_	9 9	- 6	900	10	cs	æ	-	<b>2</b> 0	-	2	 	<b>2</b> 0	4
H 20 10 10	જ	-	ආ	O	c- '	٠, ٠	# =	20	10	12	14	-	ಣ	9	.4	4 %	-	-	ಣ	2	-		G	-	cs	77	**	00
Anne-street		Ashby street				and a section of						Ashton-street			-		Rook Chaster street	Back Grafton-street						Bedford-street		- A de		
		30							38		_							~	49	20	2 2		23		10		56	22

	-						-	-							_															
	REMARKS.		/ II 6 6	one step down. Height	Inside off. lin.											Dutanica of Sudania Lallan	front houses.				***			(The houses front the Privies	in the rear of Bolton-st.	Open to yard.				
	Court Houses Back to Back or Passage between.																									٠				
	Court Hous			back to back	back to back	back to back	back to back	back to back	back to back	back to back	back to back	back to back	back to back	back to back	back to back	back to back	back to back	back to back	back to back	back to back	back to back	Dack to Dack	back to back	Leals to beals	Dack to Dack	,	back to back	back to back	back to back	Dack to Dack
	of of	End.					П с	٧ -	100	જ	જ	C3			01	C)	c3	2	-	67	,	24 (	23	,	-	-	-		67 6	7
	Number and Situation of Privies or Water Closets.	Side	İ	63	4	H 03																	4	н				4	-	<u>-</u>
7 7 7	Nur Siti Pr Wak	Entr.										-	Н	7			cv			_	-									
TOTAL TARGET	Court Closed or Open at Upper			closed	closed	nosoro					closed	closed			closed	closed		closed			closed	closed	pesolo	nagora		closed	closed			Τ.
1	Court Closed or Open at Upper					oben	open	open	oben	open	•		oben	open			open		oben	oben				8	nado			oben	open	oben
	Nature of Entrance,			arched	arched	arched												arched	arched	arched	arched	arched	arched	WI CELCU						_
	Natu Enti							open					oben		open	oben	open								nado		oben			nado l
	h of Ent- e to Court	Widt	Ft In	2. 7		0 6				4.0		_	-	9.9	œ œ	7.6	0 38		3.0		÷ .		2.10		, 4	₹.2	13.0	13.7		
	of Houses.	.oX ui		9	13	2 2	41 0	> 4	4	4	4	∞	က	9	122	12	12	9	4	9	35 5	7 -	<del>4</del> 00	, -	<del>1</del> 4	4	က	2	4 K	-
	of Courts ac Street.	oN in ti		П	cc	- n	CS Z	# %	00	10	13	14	_	ಜ		<u>.</u>	2	7	CS.	4	9,	7 0	S 4	• •	د.	લ્ય	=	တ	os ∠	#
	STREET OR PLACE.			Bell-street									Beresford-road		Blair-street							Dollon-street				Brook-street	Chapel-lane			
	No.			28	59	09	61	2 29	<del>1</del> 9	65	99	67	89	69	02	7.1	7.5	73	7.	2.2	16	- 4	62	9	00	81	83	83	# 16 20 20	90

# ® #«	00 00 00		open	do do		closed	es es	·		back to back back to back back to back	 The houses are built in the yard belonging to front houses. The privies at entrance belong to front houses.  (The houses are built in the yard belonging to front houses. The privies at entrance belong to front houses.
Тег. 1 дет. 1 дет. 1 дет.	8415888881984		open open open open open open open open		open open open open open open open open		п	H	01 0700000	back to back back to back back to back back to back back to back back to back back to back back to back back to back	
	C. 62 62 52 52 44	0 00000 + 0 0 0 0 0 0 0 0 0 0 0 0 0 0 0 0 0 0 0	open open open open open			closed closed closed	≈ .			back to back back to back back to back back to back back to back	One Privy at entrance be- longs to front houses.  One Privy at entrance be-
2 H 3 S C C C C C C C C C C C C C C C C C C		8 8 9 0 0 0 0 0 0 0 0 0 0 0 0 0 0 0 0 0	open arcl open open open	arched open open open open		closed	s ⊣ s s	m	2 2 1 1 5 5 5 5 5 5 5 5 5 5 5 5 5 5 5 5	back to back back to back back to back back to back back to back back to back	Ings to front houses.  (The Privy at entrance belongs to front houses.  I privy at entrance belongs to front houses.  (Privies at entrance belong to front houses.

REMARRS.  (Privies at entrance belong to front houses. (Privies at entrance belong to front houses. (Privies at entrance belong to front houses. (Privies at entrance belong to front houses. (Privies at entrance belong to front houses. (Privies at entrance belong to front houses.)	The houses front the privies in rear of Perry-street.  Full width.  Privies at entrance belong to front houses.  No privies.  The houses front the privies in the rear of Fisher-street and Harrington-street.
	ST A ST AST
Gourt Houses Back to Back or Passage between. k to back k to back k to back k to back k to back k to back k to back k to back k to back k to back k to back k to back k to back k to back k to back k to back k to back k to back k to back k to back k to back k to back k to back k to back k to back k to back k to back k to back k to back k to back k to back k to back k to back k to back k to back k to back k to back k to back k to back k to back	passage between
dourt House or Passi back to back back to back back to back back to back back to back back to back back to back back to back back to back back to back back to back back to back back to back back to back back to back	back to back back to back back to back back to back back to back back to back
	1 5 5 1
Number and Situation of Privies or Privies or Privies or Privies or Privies or Privies or Privies or Privies or Privies or Privies or Privies or Privies or Privies or Privies or Privies or Privies or Privies or Privies or Privies or Privies or Privies or Privies or Privies or Privies or Privies or Privies or Privies or Privies or Privies or Privies or Privies or Privies or Privies or Privies or Privies or Privies or Privies or Privies or Privies or Privies or Privies or Privies or Privies or Privies or Privies or Privies or Privies or Privies or Privies or Privies or Privies or Privies or Privies or Privies or Privies or Privies or Privies or Privies or Privies or Privies or Privies or Privies or Privies or Privies or Privies or Privies or Privies or Privies or Privies or Privies or Privies or Privies or Privies or Privies or Privies or Privies or Privies or Privies or Privies or Privies or Privies or Privies or Privies or Privies or Privies or Privies or Privies or Privies or Privies or Privies or Privies or Privies or Privies or Privies or Privies or Privies or Privies or Privies or Privies or Privies or Privies or Privies or Privies or Privies or Privies or Privies or Privies or Privies or Privies or Privies or Privies or Privies or Privies or Privies or Privies or Privies or Privies or Privies or Privies or Privies or Privies or Privies or Privies or Privies or Privies or Privies or Privies or Privies or Privies or Privies or Privies or Privies or Privies or Privies or Privies or Privies or Privies or Privies or Privies or Privies or Privies or Privies or Privies or Privies or Privies or Privies or Privies or Privies or Privies or Privies or Privies or Privies or Privies or Privies or Privies or Privies or Privies or Privies or Privies or Privies or Privies or Privies or Privies or Privies or Privies or Privies or Privies or Privies or Privies or Privies or Privies or Privies or Privies or Privies or Privies or Privies or Privies or Privies or Privies or Privies or Privies or Privies or Privies or Privies	4 0
Efr. Sing.	69 69
Ourt Closed or Privies or Privies or Privies or Privies or Privies or Privies or Privies or Privies or Privies or Privies or Privies or Privies or Privies or Privies or Privies or Privies or Privies or Privies or Privies or Privies or Privies or Privies or Privies or Privies or Privies or Privies or Privies or Privies or Privies or Privies or Privies or Privies or Privies or Privies or Privies or Privies or Privies or Privies or Privies or Privies or Privies or Privies or Privies or Privies or Privies or Privies or Privies or Privies or Privies or Privies or Privies or Privies or Privies or Privies or Privies or Privies or Privies or Privies or Privies or Privies or Privies or Privies or Privies or Privies or Privies or Privies or Privies or Privies or Privies or Privies or Privies or Privies or Privies or Privies or Privies or Privies or Privies or Privies or Privies or Privies or Privies or Privies or Privies or Privies or Privies or Privies or Privies or Privies or Privies or Privies or Privies or Privies or Privies or Privies or Privies or Privies or Privies or Privies or Privies or Privies or Privies or Privies or Privies or Privies or Privies or Privies or Privies or Privies or Privies or Privies or Privies or Privies or Privies or Privies or Privies or Privies or Privies or Privies or Privies or Privies or Privies or Privies or Privies or Privies or Privies or Privies or Privies or Privies or Privies or Privies or Privies or Privies or Privies or Privies or Privies or Privies or Privies or Privies or Privies or Privies or Privies or Privies or Privies or Privies or Privies or Privies or Privies or Privies or Privies or Privies or Privies or Privies or Privies or Privies or Privies or Privies or Privies or Privies or Privies or Privies or Privies or Privies or Privies or Privies or Privies or Privies or Privies or Privies or Privies or Privies or Privies or Privies or Privies or Privies or Privies or Privies or Privies or Privies or Privies or Privies or Privies or Privies or Privies or Privies or Privies	closed closed closed closed
Court Oper oper oper oper oper oper	open open
Entrance. en arched arched arched arched arched arched arched arched arched arched arched arched arched arched arched arched arched arched arched arched arched arched arched	arched arched arched arched
ope ope ope	open open open
1100 01 33 081   H	
# π του τ τ τ τ τ τ τ τ τ τ τ τ τ τ τ τ τ τ	12 8 004 7 21 4
thuch the contract of the contract of the contract of the contract of the contract of the contract of the contract of the contract of the contract of the contract of the contract of the contract of the contract of the contract of the contract of the contract of the contract of the contract of the contract of the contract of the contract of the contract of the contract of the contract of the contract of the contract of the contract of the contract of the contract of the contract of the contract of the contract of the contract of the contract of the contract of the contract of the contract of the contract of the contract of the contract of the contract of the contract of the contract of the contract of the contract of the contract of the contract of the contract of the contract of the contract of the contract of the contract of the contract of the contract of the contract of the contract of the contract of the contract of the contract of the contract of the contract of the contract of the contract of the contract of the contract of the contract of the contract of the contract of the contract of the contract of the contract of the contract of the contract of the contract of the contract of the contract of the contract of the contract of the contract of the contract of the contract of the contract of the contract of the contract of the contract of the contract of the contract of the contract of the contract of the contract of the contract of the contract of the contract of the contract of the contract of the contract of the contract of the contract of the contract of the contract of the contract of the contract of the contract of the contract of the contract of the contract of the contract of the contract of the contract of the contract of the contract of the contract of the contract of the contract of the contract of the contract of the contract of the contract of the contract of the contract of the contract of the contract of the contract of the contract of the contract of the contract of the contract of the con	20 0 1 1 2 4 1 2 1
Cooper-street	Crow-street Dexter-street Edmund-street Essex-street Fisher-street
No. 113 114 115 115 115 116 1175 1175 1175 1175 117	129 130 131 132 133 134 135 136

Privies at entrance belong to	The houses front the privies in	the rear of Marrington-st.					The houses front the privies in	C the rear of Granton-Street.			The house fronts the privies	C in the rear of Essex-street.	Full width	Full width.		Open to yard.		Privies at entrance belong to	( front houses.				20 - E - E - E - E - E - E - E - E - E -	wall divides 2 Court, Cooper-	20012	The houses front the privies in	The houses front the privies in	the rear of Grandursheet.
								passage between																				
back to back	back to back	back to back	back to back	back to back	back to back	Dack to Dack	back to back		back to back	back to back	hack to back	haok to book	back to back	back to back	back to back		back to back	back to back	hack to hack	back to back	back to back	back to back	back to back	back to back	back to back	back to back	back to back	back to back
-		2	010	9 (	27 0	7	7	-	-		1	6	9 65	2 24	-	-	61 6	1 6	•	• 62		67 6	20	61	83			
									_		_					_				_	_						4	m 63
2	1																	2								_		
closed	closed	closed	-	ciosed	closed	ciosed	closed	closed			closed				closed	closed	closed				_					closed	closed	
			oben						open	open	1	onen	onen	open				open	onen	open	open		oben	oben	open			open
		arched	arched	alched	arched	arcined	arched								arched							arched	папаля	arched	arched			
open	open							open	oben	open	open						open	open	onen	open	open					open	open	open
2. 7	4. 4	3.0	33.0		9.0		3.0	6. 5		. 6			2.0	15.0	2.10	3.0	÷ ;	6. 4	9			60		4. 1	2.8	2.10	2.10	12.0
67	4	00	00 O	00	000	0	4	က	4	4 4	H	9	00	00	67		87 00	00	10	10	6	77	#	œ	9	က	4	15
က	2	4	90	2	9 6		14	-	2	4 9	2		ന	5	_	2	4-	က	10	2	6	C7 T	μ ,	9	œ	H	က	2
Fisher-street								Fletcher-street			Flyde-street	Frank-street	_		Crlover-street		Gore-street									Grafton-street		
138	139	140	141	1 49	144	111	145	146	147	148	150	151	152	153	154	155	157	158	159	160	161	162	9	164	165	166	167	169

	Bemarks.			Privy at entrance belongs to	Privies at entrance belong to	Privies at entrance belong to front houses	Privies at entrance belong to	Water-closets at entrance be-	Privies at entrance belong to	Full width	Full width.			Full width.	Full width.	Full width.	Full width	Full width.	Full width.	Full width.	Full width.	Full width.		Privy at entrance belongs to front houses.	Built in yard of house in Chester-street.	
	Court Houses Back to Back.																									
	Court House		back to back	back to back	back to back	back to back	back to back	back to back	back to back	back to back	back to back	back to back	back to back	back to back	back to back	back to back	back to back	back to back	back to back	back to back	back to back	back to back	back to back	back to back	back to back	•
RK	of of or	Entr.	-	67			23	67	2			2	2		•	٥	9	9	9	9	9	9		က	-	
I PA	Number and Situation of Privies or Water Closets.	End. Side Entr.			г	•				9	9															
11.5	Nu Sit P	End.	2	_	23	-	-	2 wc	73					2 wc	2 wc	4 100	1					•	→	-		
TOXIETH PARK	Court Closed or Open at Upper	nd.								closed		closed	closed												closed	
	Court C	리	open	open	uədo	open	open	open	open		open			oben	oben	open	open	open	open	open	oben	oben	oben	oben		
	Nature of Entrance.											arched												arched	arched	
	Natu		open	open	uedo	nedo	oben	open	open	oben	open	-	oben	oben	open	oben	open	open	open	oben	oben	oben	oben			
	to Court.	Widi nrace	Ft In 3. 7	3. 4	3. 7	4.0	2.2	5. 7	5.0	15.0	15.0	5.0	٠ . : :	15.4	15.0	3 10	15.2	0.9	12.0	15.4	12.5	0.01		4.0	œ	
	Court.	ni ni	6	00	20	20	6	10	00						10 O						<b>30</b> 0	20 -	-	4	7	
	of Court.		6	=======================================	13	15	17	19	21	23	25	en.	4 (	9	x	2 6	14	16	18	20	22	47.0	07	-	-	
	STERET OR PLACE.		Grafton-street		79.00							Hampton-street	-											Harper-street	Head-street	
	No,		170	171	172	173	174	175	176	177	178	179	87	181	787	184	185	186	187	188	186	101	101	192	193	

	(The houses front the Privies in the rear of Heath-street.	( Open to yard at back.	in the rear of Heath-street.	Open to yaid at pace.	Privies at entrance belong to			The house fronts the Privies		(No Court for this number;	in the Common Common																			
back to back				back to back	back to back	back to back	back to back	back to back	back to back		back to back	back to back	back to back	back to back	back to back	back to back	back to back	back to back	back to back	back to back	back to back	back to back	hack to hack	back to back	back to back	back to back	back to back	back to back	back to back	back to back
<b>CN</b> CN	. 64		H	જ	cx	०२	લ	н					જ	જ	_			es 0	20	.4			G	र दर	જ	œ	જ	cv		_
							~		cx		8	<u>'</u>				-	જ			•	4 0	2 =	H							
					લ																								_	
closed			closed			elosed	closed	closed									closed		closed	closed	CIOSOR	Posolo	2000		closed					
open	open			open	open				open		open	open	oben	open	oben	oben		oben			ouou	- In	open	open		open	open	oben	oben	open
arched open	arched		arched					arched	arched		arched	arched	arched	arched	arched	arched			атспед											
				open	open	open	open										oben	oben		oben	obou	open	open	oben	open	open	oben	oben	oben	oben
÷ ÷			8. 2	4.0	4. 9	4.9	4 ÷	5. 6	3. 7		3.				٠ ش	÷ 6	-	n c	0 1			60		3.6				÷.	÷ .	4.0
@ 10			80	9	6		# 60	Н	4		4	9	<b>9</b>	_	9	40	n -	4 0		† <del>4</del>		_	4	4	4			-	_	#
H 50	*		-	6	11	55	15 C	જ	4	9	œ	0	3;	77	91	200	0 0	2 0	# 20	200	30	35	34	36	38	40	5 :	44	46	48
:								et																						
Heath-street								Henderson-street																						
194	196		197	198	199	200	202	203	204	202	506	202	202	602	210	919	210	914	215	216	212	218	219	220	221	222	222	127 200	000	200

TO FETH PARK

	Remares.		The houses front the Privies in	( real of forthumberland-st.	Privy at entrance belongs to front houses.	Privy at entrance belongs to front houses, and houses front St. Mathew's churchyard,	The houses front the Privies in the rear of Lower Har-	( nogton-street. Full width. Full width.	Full width.	(Separate yards, and the houses front the Privies in rear of Beresford road	Wall divides 6 Court, Prophet-	Privy at entrance belongs to front houses.			
	Court Houses Back to Back or Passare between.														
	Court Hous		back to back	back to back	back to back		back to back	back to back back to back back to back	back to back back to back		back to back	back to back	back to back back to back	back to back back to back back to back	back to back
₩.	of or ets.	End.		Н 4	००			нн	०२ दर		σχ	ĈŶ		<b>⊣</b> &₹ &₹	-
AR	Number and Situation of Privies or Water Closets,	Side.	İ	-				०२ क	44			t		·	
CETH PARK	Nun Situ Pri Wate	Ent.	-		Н	_	H				-				
TO, LE	Court Closed or Open at Upper		closed	closed										nescro	
	Court C	1			open	open	open	open open	open	open	open	open	open	open	oben
	Nature of Entrance.														<del></del>
-	Nat		open	open	open	open	open	open open open	open open	open	open	open	open	open	open
4	th of Ent- e to Court-	ranc	Ft In 4. 0	3.0	5.0	7.10	3. 0	15.5 15.6 15.4	15·0 16·10	11.5	7.7	4.0	ත බැද ආ ආ ආ	000	
	of Houses	11	က	==	9	.10	વ્હ		0.0	9	9	9	<u> </u>	9 9	တ
	of Court he Street,	oN i ni	50	<b>-</b> 4 m	70	4	दर	<u>н</u> ლ ю	6	cs	Н	ဇာ	20 20 0	4 4 6	00
	STREET OR PLACE.		Henderson-street	Hill-street				Holland-street			Hughes-street		John's nloop		
	No.		227	$228 \\ 229$	230	231	232	233 234 235	237	238	239	240	8 8 8 4 8 1 8 8 8	244	9 <b>7</b> 8

247	Tongs stroot	-	1											Carlo Contract Contract
¢	Comes-street	-	-	၀ ဗံ	open		open				જ	back to back		in the rear of Jones-street.
20		တ	7	15.0	oben			closed			Н	back to back		Full width.
67		70	00	5.3	open			closed			જ	back to back		
20		2	00	0.0	open			closed			cv	back to back		
51		જ	တ	3.0	open			closed			,—	back to back		
53		4	00	0.9	open		open				cs	back to back		
53		9	1	8				closed 3 wc	3 wc			back to back		
54		Ter	œ	15.1	open		open					back to back		Separate water-closets.
22	King-street	_	4	7.	open		onen			4			passage between	
86			i a	10.0	_		and a				c	hack of dock		
2 2	Train wat-sailed		0 0		_		oben			_	6 0	back to back		
		9 1	0		oben		oben			_	6.	Dack to Dack		
0 0		c	2	0.0	_		oben			_	4	Dack to Dack		enii wiatn.
n C		~	2	12.3	oben			closed			-31	back to back		
260		G	70	, 	open		onen		ce		-	back to back		The houses front the Frivies
							1			,	,			( in the rear of Fark-street.
10		જ	œ	15.0	open		open			-	7	back to back		
63		4	10	11.0	open		open				cv	back to back		
63		9	15	15.0			open		જ	_	cs	back to back		Full width.
10		00	15	15.0			open		જ	cs	_	back to back		Full width.
985		-	9				1		-	c	_	Look to book		(The houses front the Privies
3		70	٥		oben		oben		4	2		Dack to Dack		in the rear of Park-street.
366	Llewellyn-street	टर	œ	11.4	open		oben		-		ce	back to back		Wall divides 1 Court, Clive-st.
							•							(Wall divides 3 Court, Clive-
267		4	00	15.0	oben		open		7		-	back to back		street, and Privy at entrance
					•									belongs to front houses.
80		9	S.	15.0	open		open					back to back		Wall divides 5 Court, Clive-st.
3		00	15	16.0			open		०२			back to back		Wall divides Terrace, Clive-st
2		10	16	15.0			open		<b>C</b> (2	1	09	back to back		
7		13	21	15.0			open		જ		-	back to back		
52	Lower Harrington-st	П	9	3.	•	arched	open		-		-	back to back		
23		2	cv	3.	open		4	closed	જ	_	_	back to back		Onen to Glaver street.
#	Mann-street	C	4			perched					-	back to back		open to discount of o
75		, 4	oc			prohod	oben			_	-	back to back		
2.0		+ 0	9 9	9 0		atched		closed		G	(	haok to haok		
11		0 0	o a	9.10		arched	open			6 00		back to back		
828		9	10	2		altered		pesolo		•		hack to hack		
279		19	3 00	9.0			oben-		4 WO	_		back to back		
8		7	13	5.0	open		oben		20					(No court of this number-
Lac					1		oben		.6.	-				only a stable.

																		_
	REMARKS,			The houses front the Privies	In the rear of Hill-street.	No Privies. The houses front the Privies in the rear of	Wall divides 19 Court, Graf. ton-street.	The houses front the Privies	Full width.		Wall divides 6 Court, Bedford.	Railings divides 8 Court, Bed-	Told-street,	No Privies.				(The houses front the Privies in the rear of Providence-st.
	Court Houses Back to Back or Passage between.				passage between													
	Court Hous		back to back back to back back to back	back to back	back to back	back to back	back to back	back to back	back to back	back to back back to back	back to back	back to back	back to back	back to back	back to back	back to back	back to back	back to back
K.	and or or sets.	End.					જ	-	-	જ	67		2	જ	c1 c	1 61	∾ ⊢	
PAR	Number and Situation of Privies or Water Closets,	Ent. Side.			Н				9	दंश		တ						
T.H	Sig. N	Ent.	०१ ०१ ००	-	-													લ્ય
TOXTETH PARK	Court Closed or Open at Upper End.		closed				6.1		closed	closed			closed		ologod	noson		
,	Court (Open a		open	open	open	open	open	open	oben	oben	oben	open	Onen	open	open	open	open	open
	Nature of Entrance.				arched arched		arched											
	Natu		open open	open		open		open	open	open	oben	open	open	open	open	open	open	open
	dth of Ent- ce to Court.	W.i	Ft in 6. 4 6. 0 5.10	9. 1		9 ÷8	3,	2.	2. 9 15. 0	3. 5.4 6.7	ى ئ	5.0	÷ ÷	0 00	○ .c	6.0	6. 3. 5	3.0
	of Houses n Court.	oN i	0100	'n	40	લ્ય	œ	4	4 9	13	9	<b>~</b>	ကင	9 쇇	4 -	# 4	40	63
	o. of Court the Street.	N. ui	18 20 22	24	26	30	32	H	ක <sub>7</sub> ට	20	11	13	15	19	21	22.0	27 29	31
	STREET OR PLACE.		Mann-street							~				-				
1	160.		283 283 284	285	286	888	289	590	291 292	293 294	295	296	297	299	300	303	303	305

	The houses iront the Frivies in the rear of Warwick-st.		wall divides o Court, Kobert-son-street.	CThe houses front the Privies	in the rear of Northumber- land-street.	(The houses front the Privies in the rear of Northumber- land-street.			- 97						(The honge front the Drivies	in the rear of Park-street.	200000000000000000000000000000000000000	Separate yards.	months of contrast of the state of the state of the state of the state of the state of the state of the state of the state of the state of the state of the state of the state of the state of the state of the state of the state of the state of the state of the state of the state of the state of the state of the state of the state of the state of the state of the state of the state of the state of the state of the state of the state of the state of the state of the state of the state of the state of the state of the state of the state of the state of the state of the state of the state of the state of the state of the state of the state of the state of the state of the state of the state of the state of the state of the state of the state of the state of the state of the state of the state of the state of the state of the state of the state of the state of the state of the state of the state of the state of the state of the state of the state of the state of the state of the state of the state of the state of the state of the state of the state of the state of the state of the state of the state of the state of the state of the state of the state of the state of the state of the state of the state of the state of the state of the state of the state of the state of the state of the state of the state of the state of the state of the state of the state of the state of the state of the state of the state of the state of the state of the state of the state of the state of the state of the state of the state of the state of the state of the state of the state of the state of the state of the state of the state of the state of the state of the state of the state of the state of the state of the state of the state of the state of the state of the state of the state of the state of the state of the state of the state of the state of the state of the state of the state of the state of the state of the state of the state of the state of the state of the state of the state of the state of the state of the state of the state	the footway, and full width.	
																2				passage between	
back to back back to back back to back back to back back to back	back to back	back to back back to back back to back	back to back	back to back	1 wc back to back	back to back	back to back	back to back	back to back	back to back	back to back	back to back	back to back	back to back	Dack to Dack	back to back	back to back		back to back	back to back	back to back
ଝଝଣଣ	-	ભજ	67	61	1 10		63 6	1 4	eo 4	4	40	0	63	r	4	63	-		20		જ
		၈				αn						c	ર	_	.8		г				
es																				ı	
closed		closed		closed										closed		closed				ı	
open open open	open	open	open		open	oben	open	oben	open	open	open	open	open	•	oben		open	open	open	oben	oben
		arched			arched																
open open open	open	open	open	open		open	open	open	open	open	open	oben	open	open	oben	open	open	open	open	open	open
94449 91909	3.6	7. 2 6. 0 3. 1	8.9	0.9	3. 0	2. 2	12.9	14.6	1	1+.4	0.71	20 1	11.4	÷4 ∞	11:10	0.9	4.0	15.8	0 +	16.10	4. 0
40000	က	8 4 8		9	4	12		2 6		2 2			2 5	_	75	9		12	-	20	cv
33.33	43	45 47 49	51	53	55	57	59		55	2 6	32	55	7.7	7.0	81	83	જ	Ter.	લ્ય	4	_
Mann-street										1							reet	:	Mill-street		Moselev-street
×																					

				3				TOALBID FARD.	17.	TAIL	4			
STREET OR PLACE.  OF COURT.  OF COURT.  In of Ent- or to Court.  Ent- or to Court.  Ent- or to Court.	of House in Court. th of Ent-	th of Ent-	urion on ac	Natu Entra		Nature of Entrance.	Court Closed or Open at Upper	osed or Upper	Nun Situ Pri Pri	Number and Situation of Privies or Water Closets.	ets.	Court Hos	Court Houses Back to Back or Passage between,	REMARES.
oN i	oN i		biW oasu				Epd.		En.	Side. En	En.			
Northumberland-street. 2 3 3 3 ar	9 3.3	Ft In 3. 3		arc	ar.	arched	oben				-	back to back		The houses front the Privies
4 3 3·0 arched	3 3.0	3.0	0	arc	arc	ped	oben		_		-	back to back	a san Barin	The houses front the Privies
6 3: 0 open	6 3: 0 open	3: 0 open	0 open				open		-		, –	back to back		in the rear of Clive-street.
	13 co	0 in	0 10		arc arc	arched arched	oben	closed	જ		1	back to back		
	13 4 9	4.9	6	oben			oben			cv	03	back to back		The privies at entrance be-
5 8.10	5 8.10	0.0	0.0		arc	arched	oben		<b>C</b> 4		,	back to back	-	Paved.
2 1 3.3 open 7 6 3.0 open 9 4 3.10 open	4 6 8 9 8 9 8 9 8 9 8 9 9 8 9 9 9 9 9 9 9	000	000				oben	closed		-		back to back	-	Open to yard at back.
Perry-street 1 10 3 0 open	3. 0	3. 0	0	open			nedo		-		cs.	back to back		The Privy at entrance be-
3 10 3·0 open	10 3.0	3.0	0	oben			oben		П		C.S.	back to back		The Privy at entrance belongs to front houses.
5 3 9 0 open	2 3.0	9÷	0					closed				back to back		The houses front the privies in the rear of Harrington-
6 % 9	6 % 9	3. 9	0	arc	arc	arched	oper				-	back to back		Street.
Prince William-street. 1 2 3 0 open are	1 3· 0 open 2 3· 0	3. 0 open	0 open		arc	arched		closed		cv		back to back		No privies.
3 11 2 8 open	11 2 8 open	2. 8 open	8 open					closed	1	۲.	CS.	back to back		The Privy at entrance be-
16 15.0	16 15.0	15.0						closed	-		4	back to back		Full width.
7 6 10 6 open 9 7 10 6 open	6 10 6 7 10 6	10.6	9 9					closed			25 to	back to back		
11 5 4·6 open	5 4.6	4.6	9	nedo				closed	Н		C4.	back to back		The Privy at entrance be-
13   3   4· 0 open	3 4.0	4.0	0				oben				144		· · · · · · · · · · · · · · · · · · ·	(The houses front the privies (in the rear of Prince Wil-
											-			( liam-street, and open to yard.

								*						
360	Prince William-street	15	80 0	3.0	open			closed	_		- 0	I back to back		
		1						20000						(The houses front the privies
362		cs.	٦.	5.0	oben			closed	-	જ			passage between	in the rear of Prince Wil-
363		4	4	5.0			open				cv .	back to back		
264		9	41		open		open			-6	cs	back to back		
365		00	cv	2. 7	)	arched		closed		N	(	back to back		
366		29	41.				oben				cs c	back to back		
300	D L. t. of t	2 -	4 4	_			oben	pood			8 0	back to back		
000	Frophet-street	70	4 -				1000	closed			80	back to back		
370		7	# 4	4 ×	open		ореп	closed			· -	back to back		
971		1 6	# w	0 0	obon		1000	10001			10	hack to back		
379		9 10	o ec	6	oben		open				101	back to back		
373		7	0	_			onen				c	back to back		
374		. 6	10		open		Todo	clused	-	က		back to back		
375	Rice-street	cv	=					closed			67	back to back		
376		4	6				open				4	back to back		
377	Robert-street	C)	-			arched	4	closed		_	4	back to back		
378		4	4	6		arched		closed		4 WC		back to back		
379		1	4		open			closed	61			back to back		
380		က	4					closed	2 wc	_		back to back		
381		2	60	3.6				closed		CV		back to back		
385		-	80	3.0				closed	_	?		back to back		
383		6	85	3.6	open			closed		67		back to back		
387		11	၈	3. 6	open			closed		cv		back to back		
385		13	4	3.6	oben			closed	63			back to back		
386		15	cv	3.6	open			closed	જ			back to back		
387		2.	7	3.8	oben			closed	æ			back to back		
388		19	જ	3.6	oben		open		-			back to back		
380		21	જ	3.9	open		open		es.	_		back to back		
300		53	4	3.9	open			closed	જ			back to back		
391		25	4	3.	open			closed	જ	-		back to back		
392		27	Ġŧ	3. 2	open		open		-			back to back		The houses front the privies
303	Robortson etroot	c	-	6	, in		-				6	Pack to hack		TOTAL TOTAL TOTAL TOTAL TOTAL TOTAL TOTAL TOTAL TOTAL TOTAL TOTAL TOTAL TOTAL TOTAL TOTAL TOTAL TOTAL TOTAL TOTAL TOTAL TOTAL TOTAL TOTAL TOTAL TOTAL TOTAL TOTAL TOTAL TOTAL TOTAL TOTAL TOTAL TOTAL TOTAL TOTAL TOTAL TOTAL TOTAL TOTAL TOTAL TOTAL TOTAL TOTAL TOTAL TOTAL TOTAL TOTAL TOTAL TOTAL TOTAL TOTAL TOTAL TOTAL TOTAL TOTAL TOTAL TOTAL TOTAL TOTAL TOTAL TOTAL TOTAL TOTAL TOTAL TOTAL TOTAL TOTAL TOTAL TOTAL TOTAL TOTAL TOTAL TOTAL TOTAL TOTAL TOTAL TOTAL TOTAL TOTAL TOTAL TOTAL TOTAL TOTAL TOTAL TOTAL TOTAL TOTAL TOTAL TOTAL TOTAL TOTAL TOTAL TOTAL TOTAL TOTAL TOTAL TOTAL TOTAL TOTAL TOTAL TOTAL TOTAL TOTAL TOTAL TOTAL TOTAL TOTAL TOTAL TOTAL TOTAL TOTAL TOTAL TOTAL TOTAL TOTAL TOTAL TOTAL TOTAL TOTAL TOTAL TOTAL TOTAL TOTAL TOTAL TOTAL TOTAL TOTAL TOTAL TOTAL TOTAL TOTAL TOTAL TOTAL TOTAL TOTAL TOTAL TOTAL TOTAL TOTAL TOTAL TOTAL TOTAL TOTAL TOTAL TOTAL TOTAL TOTAL TOTAL TOTAL TOTAL TOTAL TOTAL TOTAL TOTAL TOTAL TOTAL TOTAL TOTAL TOTAL TOTAL TOTAL TOTAL TOTAL TOTAL TOTAL TOTAL TOTAL TOTAL TOTAL TOTAL TOTAL TOTAL TOTAL TOTAL TOTAL TOTAL TOTAL TOTAL TOTAL TOTAL TOTAL TOTAL TOTAL TOTAL TOTAL TOTAL TOTAL TOTAL TOTAL TOTAL TOTAL TOTAL TOTAL TOTAL TOTAL TOTAL TOTAL TOTAL TOTAL TOTAL TOTAL TOTAL TOTAL TOTAL TOTAL TOTAL TOTAL TOTAL TOTAL TOTAL TOTAL TOTAL TOTAL TOTAL TOTAL TOTAL TOTAL TOTAL TOTAL TOTAL TOTAL TOTAL TOTAL TOTAL TOTAL TOTAL TOTAL TOTAL TOTAL TOTAL TOTAL TOTAL TOTAL TOTAL TOTAL TOTAL TOTAL TOTAL TOTAL TOTAL TOTAL TOTAL TOTAL TOTAL TOTAL TOTAL TOTAL TOTAL TOTAL TOTAL TOTAL TOTAL TOTAL TOTAL TOTAL TOTAL TOTAL TOTAL TOTAL TOTAL TOTAL TOTAL TOTAL TOTAL TOTAL TOTAL TOTAL TOTAL TOTAL TOTAL TOTAL TOTAL TOTAL TOTAL TOTAL TOTAL TOTAL TOTAL TOTAL TOTAL TOTAL TOTAL TOTAL TOTAL TOTAL TOTAL TOTAL TOTAL TOTAL TOTAL TOTAL TOTAL TOTAL TOTAL TOTAL TOTAL TOTAL TOTAL TOTAL TOTAL TOTAL TOTAL TOTAL TOTAL TOTAL TOTAL TOTAL TOTAL TOTAL TOTAL TOTAL TOTAL TOTAL TOTAL TOTAL TOTAL TOTAL TOTAL TOTAL TOTAL TOTAL TOTAL TOTAL TOTAL TOTAL TOTAL TOTAL TOTAL TOTAL TOTAL TOTAL TOTAL TOTAL TOTAL TOTAL TOTAL TOTAL TOTAL TOTAL TOTAL TOTAL
	יייייייייייייייייייייייייייייייייייייי	,	H		пофо		Tollo			-	1	Dack to cach		(The houses front the privies
394		4	6	10 10		arched		pasola		က		back to back		in the rear of Robertson-
			-											1

	Benars.					Paved.	Privy at entrance belongs to	front houses.	Ine houses iront the privies	t in me rear of a robuelist.	······································									Separate yards.		The Privies at entrance be-	long to front houses.	The Privies at entrance be-	long to front houses.	(The Privies at entrance be-	long to front houses.	The Privies at entrance be-	100000000000000000000000000000000000000
	Court Houses Back to Back or Passage between.																												
	Court Hous			back to back	back to back	back to back	hack to hack	Dack to Dack	back to back	back to back	back to back	back to back	back to back	back to back	back to back	back to back	back to back	Dack to Dack	book to back	hack to hack	back to back	back to back		back to back	back to back	hool to look	Dack to Dack	back to back	
	of of or	End.		cs.	,		-	4	67	3	67	CS.	cv	67	cs	_						cv		.2	ć۲	c	-	જ	
-	Number and Situation of Privies or Water Closets.	Side. End	-		4												٦,	٠.	2		က								
	Sit P P	Ent					-	4												-	1	જ	(	:2		-	4	7	
***************************************	osed or Upper	÷							closed		closed				closed	closed	closed												
1	Court Closed or Upen at Upper	En		oben	oben	open	open .			aeao		open	oben					oben	oben	open	open	oben		oben	oben	4040	педо	open	
	Nature of Entrance.															arched				arched	arched	arched					-		
	Natu Entr					open	onen	L	oben	open	open	open	oben	open	oben			nedo	oben	Todo			1	nado	oben	0000	Tado	oben	
	d of Ent. triroOlv 9	Wid ongr	F tIn	6. 14	0.0	13.0	10.9		10 5	9. 1	10-10	10 10	9.6	15.0	÷ 6	3.10	5.10	15.0	15.0	ى ش	3.0	4.4	٠,		6.9	4.0		0 .	
	of House.	.oV ai		4.5	3 ×	<b>-</b>	9		က	9	9	9	9	9	41 •			o 67	9 9	က	4	œ	2	21	9	2	2	10	
-	of Court Jeerles	oN i ni		9	.6 -	# 9	-		જ	က	4	20	စ	۲-		י כי	- c	₹ ₹	Ter.	-	ಣ	5	5	•	6	=	1	13	
	STREET OR PLACE.			Robertson-street	Koper-street							Russell-street			St. James's-place		Sefton-street	Southwell-street		1 1	oraniope-street								
	No.			395	902	398	300		400	401	403	403	404	405	406	407	2007	410	411	412	413	414	415	2	416	417		418	

Wall divides 4 Court, Ashton- street. The Privies at en trance belong to front	The Prives at entrance be- long to front houses.	tofront houses. The houses front Privies in rear of St. James-place.	(The Privies at entrance be-	long to front houses.	7.	Separate yards. Separate yards. Separate yards.			The Frivy at entrance be-		The houses front the Privies	in rear of Upper Harring- ton-street. Open to court.	in rear of Upper Harring- ton-street.	The Driving of entrence be.	nong to front houses.	(The Privies at entrance belong to front houses.	The houses front the Privies in rear of Warwick-street.
						passage between passage between passage between											
back to back	back to back	back to back	back to back	back to back	back to back		back to back	back to back back to back	back to back	back to back	back to back		back to back	back to back back to back	back to back	back to back	back to back
64	લ	-	ဇာ	CX.	C.		1		2			-		25	55	2	
	,				,					38 (	ဘ		တ				લ્ય
ଦ	લ્સ	-	_	લ	જ				7					۵,	G?	જ	
closed		closed	closed	closed	closed				closed	closed		closed	closed	closed	closed	closed	closed
	open				open	open	open	open			open						
	arched open	arched							arched	arched			arched	arched			arched
open			open	open	open	open	open	open	4		open	open		open	open	oben	
4	3.10	3.6	3. 7	3.10	4.0	15.6	2.10	2.10		3.0	5. 0	3.10	3.	3·10	4.5	4.6	3
10	11	10	15	œ	œ	404	; H		-	જ		က	10	27	œ	œ	œ
15	17	19	C.	4	9	Ter.	20	4 5	-	က	?≀	4	9	<b>—</b> so	20	<b>L</b>	1
Stanhope-street						Thornton-place			Upper Harrington-st					Upper Stanhope-street			Warwick-street
410	420	421	422	423	424	425	428	429	431	432	433	434	435	436	438	439	440

7.


	,																	
	REMARKS			(The houses front the Privies in rear of Mill-street. The Privy at entrance belongs	The Privies at entrance be-	The Privies at entrance be-	c long to front houses.			Separate yards. Open to	Separate yards. Open to	gardens.		The Privy at entrance be-	The Privies at entrance be-	(The Privy at entrance belongs to front houses.	(The Privy at entrance belongs to front houses. The houses front the Privies in	rear of Northumberland-st.
	Court Houses Back to Back or Passages between.																	
•	Court House			back to back	back to back	back to back	back to back	back to back	back to back			back to back	back to back	back to back	back to back	back to back	back to back	back to back back to back
	of of r sets.	End.			2	€१	C3 L-	103	1 wc			_	જ જા	П	જ	≎3	1	≈ ~
AKA	Number and Situation of Privies or Water Closets.	Side. End.		ବଃ														-
П	Num Situ Pri Wate	Ent.	İ	-	दर	જ			-					-	જ	П	-	
TOXIEIH PAKK.	Court Closed or Open at Upper End.				closed	closed		closed	closed		-	closed		closed	closed	closed	closed	closed
7	Court ( Open a Ea			open			open	To lo	oben	oben	open		open open					
	Nature of Entrance.					ALC: VEVE	prehed		arched			arched					arched	- Seat and - Strange
	Nat Entr			open	open	open	open			open	open		open	oben	open	open		open
	ith of Ent- ce to Court	ner ren	Ft.In	3. 0	3. 2	3.	÷ ÷	00	 	18.0	18.0		- 00 n m		÷	3. 4	3. 0	12. 10 9. 2
	of House n Court.		Ī	9	œ	œ	os cc		o 4₁	4	7	-	ना चा	જ	4	4	en	12 12
	o of Court	uį		က	જ	7	-	( 00 r	G 21	Ter.	Ter.	21	<del>-</del> ი	70	-	6	11	- e
	STREET OR PLACE.			Warwick-street			Water-street South			Williams-street		Wood-street	Woolf-street					Wright-street
	No			441	442	443	444	446	417	6 <b>Ŧ</b> Ŧ	450	451	453	454	455	156	457	458 459



	The houses front the Privies	and the production of the				1				
passage between										
back to back back to back	back to back	back to back	back to back	back to back	back to back	back to back	back to back	back to back	back to back	
જ જ	-	લ્ય	cs.	cs	cv	7	જ	-	63	
જ										
-								1 wc		
closed	closed	closed	closed	closed	closed	closed	closed		closed	_
oben								oben	•	_
open open	oben					open			oben	-
13.5 13.5 8.8	5. 7	15.0	0.01	15.0	15.0	13.0	11. 10	11.9	9. 2	_
15 8 16	က	9	9	9	9	9	9	2	œ	
0 - 0	જ	4	9	သ	10	15	14	16	18	
:										
Wright-street										
460 461 462	463	464	465	466	467	468	697	470	471	_

Two of the above Courts have been removed since numbered.





### UNIVERSITY OF CALIFORNIA LIBRARY BERKELEY

Return to desk from which borrowed.

This book is DUE on the last date stamped below.

NOV 2 1 1960 JAN 1 1 1961 JAN 1 7 1961 OCT 2 4 1980 MEC. CIR. MAR 26 '81 MAG 3 27 REC. PUBL. APR 1'31

LD 21-100m-7,'52 (A2528s16)476

PUBLIC HEALTH LIBRARY

YD 28695

