
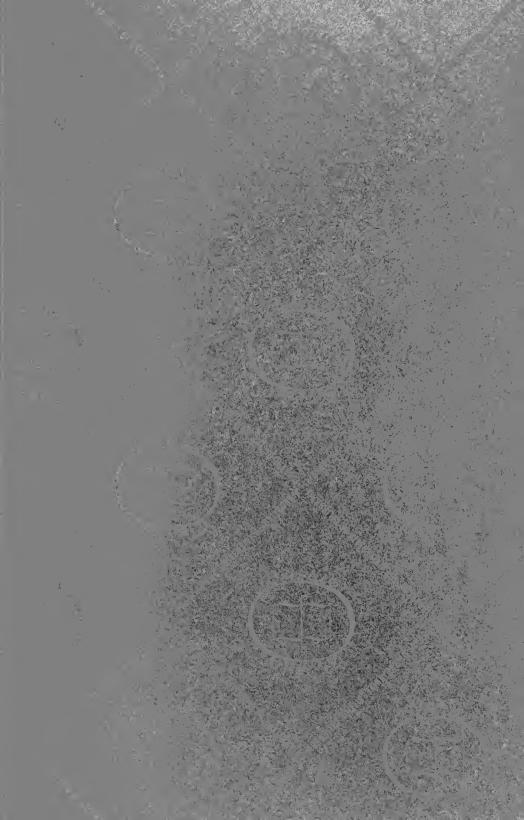

HD 319 Q3A34 1880 DOCUMENTS DEPT.









OF CROWN LANGE

TTLERS' GUIDE.



1880.



ENING POST" PRINTING AND PUBLISHING COMPANY

MONTREA .. III

1880.

CALIFORNIA

The Contract of the Contract o

BTATE LIBRARY.



Extend from the Political Sale

Station 2903. Pook may be taken for the Labrary by the members of an American part of the case of the

Si 2298. The congreller into the nord of lowers in any office has found to return hold the month of winder the direction prescribed by the Ration of any officer until the refer in is made, or the contribution of the books, or of any injuries thereto.

say, 2209. Every person who injure () i' is even any book taken is made to the Liberra (), once those the calls thereof.

No person shall take or detain from the two rad Ubrary more than two vidicines at any one time, or hose clonger period diam two words. Beoks of him menos shall soft be taken from the lamany of any trust— [Extensis from the Rules]

As The foregoing Regulations was be stated a reed. The

AND THE RESIDENCE OF TH

34613

DEPARTMENT OF CROWN LANDS

one con on one gar

SETTLERS' GUIDE.

I was uit to howard the d

die der den den

Control of the plants Minor

DINCE OF QUEBEO.

1880.

Schedule of Crown Lands and Timber Agencies, showing the names and residences of the Agents, the means of communication between Quebec and the several Agencies, the names of the Townships comprised in each, and the number of acres still to be disposed of in each township, the price per acre, with some general remarks on the quality of the soil, forests, mines, &c., to 30th June, 1879; with notice to bona-fide settlers; Mining Regulations and Phosphate Mines' Act and Amendments; and Firewood Regulations.

11/1/19/19/

23A37 178D Clock rding Public Land

The perusal of the following "Directions regarding Public Land Matters" will be of great benefit to all parties having business with the Department of Crown Lands, as it may prevent useless and unnecessary correspondence:—

DIRECTIONS REGARDING PUBLIC LAND MATTERS.

A fee of \$1 is charged on all assignments registered by this Department in connection with sales or locations of Public Lands, or retained as necessary to the establishing a claim thereto or the substituting of assignees for purchasers or locatees; and, therefore, all such documents must be accompanied by the required fee or fees, as the case may be, otherwise they will be returned without action being taken on them; they should be transmitted to the Department through the Agent within whose jurisdiction the land is situated.

Agents will grant certificates of the performance of settlement duties in all cases where their knowledge of the fact will enable them to do so, on payment of a fee of \$3, or if they are required to make a special inspection for the purpose, on pre-payment of a sum sufficient to cover the expense at the rate of \$4 per day while actually employed away from home, on the service.

Surveyors' reports of improvements must state the nature and extent of said improvements, distinguishing partial or abandoned clearances from land in a fit state to be cropped, and whether the house, if any on the land, is actually occupied; also whether there are any adverse claims to the land on account of improvements.

Agents are required when requested and circumstances will permit them to do so, to properly fill up blank forms of unconditional assignments, for which a fee of 50 cents must be paid at the time.

All matters of conflicting claims whether as regards lands, cash or timber duties applied or to be applied, must first be referred to, and all papers or proofs in relation thereto fyled with, the Agent to enable him to decide the case or report it for the direct action of the Department, as the same may require.

Communications to this office should be addressed to the Honorable the Commissioner of Crown Lands.

Applications for dates of Patents, names of Patentees, or for copies of Patent, should be made to the Provincial Registrar in this city.

DEPARTMENT CROWN LANDS, QUEBEC, 7th Feb., 1880.

1 Miller Grane



NOTICE.

TO PURCHASERS AND BONA-FIDE SETTLERS.

The following blank form of Receipt fully explains all the conditions imposed on Purchasers of Public Lands, in this Province, under the Settlement Regulations;—

CROWN LANDS AGENCY,

aproved different parties of the second seco	that the arrest to
\$	18
RECEIVED from	They are and addressing
the sum of	S TOUR OF WAR
being the First Instalment of one Fifth of the purchase money of	
Acres of Land contained in	
in theRange of the Township of	P. Q., the remainder
payable in four equal annual instalments, with interest from this date at	6 per cent.
This Sale, if not disallowed by the Commissioner of Crown Land conditions, viz: The Purchaser to take possession of the Land within and from that time continue to reside on and occupy the same, either by least Two years, and within Four years at furthest from this date, clear thereof in proportion of at least Ten Acres for every one hundred Achouse of the dimensions of at least Sixteen by Twenty feet. No timber Patent, except under License, or for clearing of the Land, Fuel, Build contrary to these conditions will be dealt with as Timber cut without per transfer of the purchaser's right will be recognized in cases where there is the conditions of sale. In no case will the Patent issue before the expira of the Land, or the fulfilment of the whole of the conditions, even the Subject, also, to current Licenses to cut Timber on the land, and the improvements now existing thereon, belonging to any other party, and and regulations.	s, is made subject to the following a six months from the date hereof, himself or through others, for at r, and have under crop a quantity ares, and erect thereon a habitable to be cut before the issuing of the lings and Fences; all Timber cut ermission on Public Lands. No s default in complying with any of ation of TWO years of occupation ough the land be paid for in full. the purchaser to pay for any real

Caution.—If the Commissioner of Crown Lands is satisfied that any purchaser of Public Lands, or any assignee claiming under him has been guilty of any fraud or imposition, or has violated or neglected to comply with any of the conditions of sale, or if any sale has been made in error or mistake, he may cancel such sale, and resume the land therein mentioned, and dispose of it as if no sale thereof had been made.—Extract from 20th Sec: Act: 32 Vict: Chap: 11.

BACK RENT: OR, RENT OF OCCUPATION.

The attention of intending settlers, as also of all occupants of Public Lands who have not yet purchased their holdings from the Crown, is hereby directed to the following Schedule of Back Rent, which becomes chargeable at the time of purchase, dating from the beginning of such occupation:—

In accordance with Department's Circular of 11th Feb, 1874.

No.___

Rent of 200 acres of land at 60 cts. per acre, \$5 per annum for first 7 years and double that amount, viz.: \$10 per annum thereafter.

Rent of 200 acres of land at 40 cts. per acre, \$4 per annum for first 7 years and double that amount, viz.: \$8 per annum thereafter.

Rent of 200 acres of land at 30 cts. per acre, \$3 per annum for first 7 years and double that amount, viz.: \$6 per annum thereafter.

Rent of 200 acres of laud at 20 cts. per acre, \$2 per annum for first 7 years and double that amount, viz.: \$4 per annum thereafter; and in proportion for smaller quantities the rent to be added to the price per acre, and the whole to te paid by instalments as usual.

DESIGN TO ST. IN IT.

assist of the state of the stat

la beorali

MINING REGULATIONS.

Department of Crown Lands,

Quebec, 25th Feby., 1880.

or Francisco de la company REGULATIONS for the sale of Mineral Lands, in conformity with Orders-in-Council, dated 11th May, 1874, and 17th February, 1880.

- 1. All tracts of land comprised in any unsurveyed territory o. C., 11th which shall hereafter be sold as mining lands, in virtue of the May, 1874. present regulations, shall be of the form and extent hereinafter specified, and shall be called "Mining Locations."
- 1 1/4 1/4 0 1.2. There shall not be made to the same person any sale of Mining Locations containing more than four hundred acres in superficies.
- 3. There shall be, in future, three classes of Mining Locations, of the following forms and dimensions, viz: First class-four hundred acres; second class-two hundred acres; third class --one hundred acres in superficies, with the usual allowance of five per cent for highways, in each case. Locations of the first class shall measure 52 chains in front, those of the second class, 26 chains, and those of the third class, 13 chains; all three classes having a uniform depth of 80 chains and 80 links.
- 4. In surveyed townships, these different classes of Mining Locations will contain one, two or four lots as regularly sub-divided or a greater or lesser number as the case may be, if the lots are irregular and contain more or less than one hundred acres in superficies each.
- 5. In townships which are merely projected, the front and side lines of these locations should coincide with the front and side lines of the township as projected.
- 6. In all unsurveyed territories, the direction of the exterior lines of all Mining Locations shall be determined by the Commissioner of Crown Lands.
- 7. All Mining Locations in unsurveyed territory shall be surveyed by a Provincial Land Surveyor, acting under the instructions of the Department of Crown Lands, and be connected with some known point in previous surveys so that the tract may be

laid down on the office maps of the territory which are of record in this department; which surveys shall be made at the cost of the applicants, who shall be required to furnish with their applicacation to purchase the plan of the surveyor establishing the position and dimensions of the locations they desire to purchase, with the field notes and *procès-verbal* of his operations; the whole to be done in conformity with the present regulations, and to the satisfaction of the Commissioner of Crown Lands.

- 8. With the application to purchase and the production of the documents hereinbefore mentioned, applicants will be required to pay to the Department the entire price of the Mining Locations of which they desire to make the acquisition, at the rate of one dollar per acre, or at a higher rate if the price of other lands in the same township (if the location be in a surveyed township duly erected) is more than one dollar per acre.
- 9. Mining Locations in unsurveyed territories, bordering upon lakes and rivers, shall have their frontage upon such waters, and shall be subject in all cases, to the public rights in navigable or floatable waters; and, further, along such lake or river, there shall be reserved a right of way of one chain in breadth, which right of way shall be comprised in the allowance of 5 per cent specified in the 3rd section of the present regulations.
- 10. In townships duly erected, as well as in any unsurveyed territory, no lands shall be sold, in virtue of or in conformity with the present regulations, unless there be some real indications of the presence of some minerals in the lands for which application to purchase is made, and the proof of these indications must be produced by the exhibition of specimens found upon or in the said lands accompanied by the affidavit of some competent and creditable person, shewing that the specimens produced came therefrom.
- 11. All sales and patents of Mining Locations will, in future, be subject to the conditions established by the seventh section of the regulations respecting the sale and management of timber on Crown Lands, approved by His Excellency the Lieutenant-Governor in Council, the 17th February, 1874, which said section reads as follows: "On all mineral lands sold or patented after the "17th day of February, 1874, comprised within the territory now "under license, limit-holders may, in virtue of such licenses, retain "the privilege of cutting the merchantable pine and spruce "timber growing thereon, but these permits shall finally expire "after a period of three years from the date of issue of letters-"patent for such lands."
- 12. The patents for all Crown lands which will, in future, be sold as mining locations, in conformity with the present regulations, will contain a clause reserving all trees of pine and spruce

measuring 12 inches and upwards in diameter on the stump, which pine and spruce trees will continue to be the property of the Crown, and the right of entering upon the said lands and cutting and taking therefrom the trees so reserved, and making and keeping in repair, across the said locations, all roads necessary for such operations, may be granted by the Crown in favor of any person whomsoever.

Nevertheless, the purchasers or proprietors of such mining locations may cut and take away for their own use such quantities of the said trees as may be required for the construction of all buildings and dependencies necessary for their operations.

- 13. The preceding provisions shall apply solely to mineral lands See Phoscontaining only inferior metals or quarries of stone of any kind or phate Act. description, but not to mineral lands containing gold or phosphates of lime.
- 14. In the gold mining divisions, lands which may hereafter be worked for gold, will remain, notwithstanding the sale thereof, subject to the provisions of the Gold Mining Act of 1864 and its amendments.
- In selling lands in the said gold mining divisions, the department should, as much as possible, discriminate between purchasers who desire to establish themselves as bonâ fide settlers for agricultural purposes, and those who seek only to acquire these lands in order to work upon them for gold, to these last, the price will be two dollars per acre paid at time of sale, and on the express condition that they shall prove the indications of the existence of gold on such lands in the manner prescribed by the 10th section of the present regulations. To settlers who desire to establish 0. C., 17th themselves for agricultural purposes, the land will be sold at the Feby, 1880. usual price and on the usual conditions, but if at any time after the sale, it is established that the same lands are worked for gold, in the sense of the Gold Mining Act, an additional sum, to be paid down, will be exacted from the purchaser or from whoever has the right of working the said lands for gold, sufficient to raise the price thereof to two dollars per acre, and a clause or condition to this effect will be inserted in the letters patent which will in future be issued for such lands.
- 16. In no such case will there be sold any mining locations on lands specially for the working for gold, in virtue of the present regulations, by the local agents who, whenever any application to that effect is made to them, should always submit the case to the Department.
- 17. All regulations and orders in Council, anterior to the present respecting the sale of mineral lands, are hereby revoked.

fro SHITE C

1 3 m 41 6 10 , 11

E. J. FLYNN, Commissioner of Crown Lands.



ANNO QUADRAGESIMO PRIMO

VICTORIÆ REGINÆ.

CAP. IV

An Act respecting the sale of lands for the working of mines of phosphate of lime, amending the act 32 Vict., Cap. 11:

[Assented to 9th March, 1878.]

nonsuring 12 in one sine and epiper 1 countries and the sine shall be coping the coping in the coping and coping and

de l'impressione en ain ny culy au r lesgabitien

Preamble.

WHEREAS phosphate of Lime (apatite) has been discovered in this province, and it is in consequence advisable to make legal provisions for the regulation of the sale of lands suitable for the working of this ore. Therefore Her Majesty, by and with the advice and consent of the Legislature of Quebec, enacts as follows:

32 Vict., c. 11, amended.

1. Section 15 of the act 32 Victoria, chapter 11, is hereby amended so as not to apply to the sale of lands for the working of phosphate of lime; and every other legal provision contained in the same act or in any other act now in force, is also amended so as to have no effect contrary to the real meaning of the present act, in virtue of which only, lands for the working of phosphate of lime shall henceforth be sold.

Designation of "Phosphate lots." 2. Any tract of land forming part of the crown lands or of the clergy reserves, which shall, in future, be sold for the working of phosphate of lime (apatite), shall be designated by the name of "phosphate lot"; and this expression shall be always understood in this sense for the interpretation and carrying out of the present act, as well as of all orders in council or regulations made and promulgated in virtue thereof.

Figure and superficial area thereof.

3. The phosphate lots shall consist of parcels of land in the figure and of the superficial area hereinafter specified, and shall be divided by the commissioner of crown lands, as follows:—in lots of four hundred acres in superficies;—in lots of two hundred acres;—and in lots of one hundred acres; in addition, in each case, to the ordinary allowance of five per cent for roads.

- In unsurveyed localities, the phosphate lots shall contain; In unsurveythose of four hundred acres, fifty-two chains, in width, those of ed localities. two hundred acres, twenty-six chains, and those of one hundred acres, thirteen chains; the whole by a uniform depth of eighty chains and eighty links.
- 5. In the townships which have been surveyed and sub-ordinary lots divided, these various phosphate lots shall respectively comprise contained in phosphate one, two or four ordinary lots of one hundred acres each, as they lots. are regularly divided; or more or less, as the case may be, if these farm lots, when of irregular shape or size, contain each more or less than one hundred acres in superficies.
- 6. As regards projected townships, the side lines of these Direction of phosphate lots shall be parallel to the side lines of the same town-their lines in ships, and the front and rear lands shall coincide with the townships. intended range lines.
- 7. As regards unsurveyed localities, the direction of the exterior In an unsurlines of such phosphate lots shall be determined by the commis-veyed local-sioner of crown lands, under whose supervision these lcts shall be surveyed, claimed, divided and described by a provincial land surveyor.
- 8. Whenever a phosphate lot in an unsurveyed locality is on Lot on the the shore of a lake or the bank of a river, its front shall be on shore of a such lake or river, and it shall be subject to the rights of the bank of a public to navigable and floatable waters. It shall, moreover, be river. subject to the right of passage or of way, of a chain in width, along such lake or river, this right being comprised in the allowance of five per cent specified in the third section of this act.
- 9. In existing townships, as well as in unsurveyed localities, Indications of no land shall be sold as a phosphate lot, unless it reveals real phosphate requiring to be indications of the existence of this ore.
- 10. It shall be lawful for the commissioner of crown lands to Geological cause to be made, from time to time, and as often as he may deem surveys, for advisable, geological surveys or other searches, in order to ascertain what lands contain phosphate of lime. He may, at the same time, cause phosphate lots to be surveyed, and limits and Survey of boundaries to be set thereto, in the localities which are not yet lots. sub-divided, and shall also specify, in his discretion, each lot. according to the third section of this act.
- 11. The commissioner of crown lands may also, when he sees Lands confit, reserve and withhold from sale for colonization purposes, taining beds lands in which he shall have established the existence of of phosphate phosphate beds sufficiently abundant to be worked, with the object of selling them at a suitable time as phosphate lots.

Lots of phosfor sale.

12. The commissioner of crown lands may, from time to time, phate put up and as often as circumstances may require, offer and put up for sale

such number of phosphate lots as he may deem proper.

Notice.

This sale shall be by public auction, after notice duly given and published during at least four weeks in the French and English languages in the Quebec Official Gazette and at least, in one French and in one English newspaper, if there be any published in these two languages, in each of the cities of Montreal, Quebec, Ottawa, Three Rivers, and Sherbrooke, and in the town of Sorel.

Upset price.

At each such sale, the upset price or first bid shall be fixed and determined by the commissioner of crown lands, but shall not in Price payable any case be less than two dollars per acre; and the entire price of

in cash the adjudication shall be payable in cash.

Conditions and stipulations.

Each public sale of phosphate lots shall be made on the express condition and stipulation that in addition to the price of the adjudication, the purchaser, his heirs and assigns, or such other person as may be substituted for him in his rights, or who shall, with his consent, work phosphate of lime in and upon any lot so sold, shall pay to the commissioner of crown lands, his agent or

Right of fifty agents duly authorized, fifty cents for each ton of phosphate in cents for each its crude state, which he may obtain and remove from such lot; ton.

Penalty and confiscation.

and this under penalty of annulling the sale and the letters patent, which shall contain a stipulation to that effect, and of the confiscation, for the benefit of the crown, of every portion and quantity of phosphate of lime so obtained and removed as aforesaid, for which he or they shall refuse or neglect to pay such

Such confiscation shall be made by the agent or any other officer charged with the collection of such duty, by means of the seizure and sale of the said quantity of phosphate, in the manner and form established for the confiscation, seizure, and sale of timber taken and cut on the public lands, for non-payment of the duties imposed thereon, in virtue of chapter 23 of the consolidated statutes

of Canada.

Conditions in relation to timber limits.

Every sale of phosphate lots, made under the present act, shall be subject to the conditions which are now or may hereafter be established, in favor of the owners of timber limits, by the regulations respecting the sale and management of timber on crown lands, under the authority of the Lieutenant Governor in Council; provided always that such owners of limits shall not derive any benefit from such conditions, during more than three years from the issue of the letters patent for such phosphate lots.

Restriction.

Additional

sums and sums and rates shall be 15. For each lot forming part of the public lands in this paid on lots province, which may hereafter be sold at the usual price and on sold for agri-the ordinary conditions, for agricultural or other purposes, but cultural purposes, and on from or on which it shall be established at any time after the sale,

which phose either before or after the issue of letters patent, that phosphate of phate mines lime is being worked, the purchaser or purchasers, or such persons are worked.

as may be substituted for him or them in his or their rights as proprietors of such lot, shall be bound, and obliged to pay in cash to the commissioner of crown lands, an additional amount sufficient to raise the price of such land to the rate of two dollars per acre, and in addition the duty imposed on the working of the phosphate; and a provision to that effect shall be inserted in the letters patent which shall hereafter issue for granting of public lands in this province.

16. Phosphate lots situated in unsurveyed localities, as well as Private sale those comprised in townships which have been surveyed and sub-of phosphate lots. divided, on which improvements may have been made with a view to settlement, or in reference to which a claim exist, may be sold by the commissioner of crown lands, or under his direction, by private sale and not by public auction, at a price agreed upon, which in no case shall be less than two dollars per acre, payable in cash; but subject to all the charges and conditions established Conditions. and laid down, or which may be established and laid down, for the sale of phosphate lots under the various provisions of the present act.

Letters patent shall issue in consequence, provided that these Letters sales, in the unsurveyed localities as aforesaid, shall be made and patent. agreed to by the commissioner of crown lands or under his direction, to such person or persons only as shall send in or shall have sent in at their own expense with their application for purchase, a plan or plans, drawn by a provincial land surveyor, Plans and surestablishing the positions and dimensions of the phosphate lots, vey required. the acquisition of which is desired; this survey shall, in every respect, be in accordance with the provisions of the present act and with all orders in council, which may be passed in virtue thereof; the whole subject to the approval of the commissioner of crown lands.

- 17. Every person, corporation, company or partnership, which The existence desires to purchase one or more phosphate lots, in virtue of the beds required preceding section, shall also furnish, with the application for to be proved. purchase, to the commissioner of crown lands, satisfactory proof that beds of phosphate of lime exist in and upon such lot or lots; —which proof shall be made by exhibiting specimens of samples of this ore, accompanied by affidavits of competent persons establishing that the samples so produced have been taken from the lot or lots applied for.
- 18. Whoever works phosphate of lime on lands acquired Statement under this act, shall furnish to the commissioner of crown lands required from or to his agent or agents duly authorized to that effect, whenever ingphosphate he shall be thereunto required, a faithful and sworn statement, mines. showing the quantity or exact number of tons of such phosphate ore in its crude state, obtained and removed from such lands; and whoever shall neglect or refuse to furnish such statement

Refusal; penalty.

shall be liable, for each offence to a fine not exceeding fifty dollars, in addition to the costs.

This fine shall be recovered at the suit of and in the name of the commissioner of crown lands, or of the agent charged with the collection of the additional duties over and above the price of sale Prosecutions as aforesaid, either before a justice of the peace, a district magistrate or any court having civil jurisdiction to the amount of such penalty.

19. Every sum of money, derived from the working of In what manner the phosphate of lime, collected by the commissioner of crown lands, moneys fines collect-as additional duty over and above the price of sale, under the thirteenth section of this act, and all fines collected under the ed shall be disposed of. preceding section shall form part of the consolidated revenue fund of this province.

Regulations of Lt-Gov. in Council.

. The rad : Leave The Lieutenant Governor in Council may, from time to time, make such regulation or regulations as he may deem requisite or expedient, to reduce or increase the extent of phosphate lots, or to alter the configuration thereof to better accomplish the object of this act, and to provide for such cases as may not have been therein foreseen.

Title of act : act in force.

21. This act shall be known and cited under the name of the "Phosphate Mines Act," and shall come into force on the day of its sanction. 1 000 2001 - 1003:

notable to as of

minutes a supply of

10 70 10 10 10

the straight be the sure showing the money

The line of the state of the

42 VICT., CAP. 10.

An act to amend the acts respecting the sale of lands for the working of phosphate mines.

HER MAJESTY, by and with the advice and consent of the Legislature of Quebec, enacts as follows:

- 1. The act 41-42 Vict., chap. 6, amending the "Phosphate Mines Act," is hereby repealed, and section 16 of the act 41 Vict., chap. 4, is again in force.
- 2. The provisions of sections 13, 15, 18 and 19 of the "Phosphate Mines Act," relating to the imposition of a duty of fifty cents per ton upon the output of phosphate, are suspended and shall not have force and effect until they shall have been again put into force by order of the Lieutenant Governor in Council.
- 3. The Twelfth Section of the said act is repealed and replaced by the following:

12. The Commissioner of Crown Lands may, from time to time, and as often as circumstances may require, offer and put up for sale such number of phosphate lots as he may deem proper.

This sale shall be by public auction, after notice duly given and published during at least two months in the French and English languages in the *Quebec Official Gazette* and at least in one French and in one English newspaper, if there be any published in these two languages in each of the cities of Montreal, Quebec, Ottawa, Three Rivers and Sherbrooke, and in the town of Sorel.

At each such sale, the upset price or first bid shall be fixed and determined by the Commissioner of Crown Lands, but shall not in any case be less than two dollars per acre; and the entire price

of the adjudication shall be payable in cash.

"Phosphate Mines Act."

5. All sales of lands made previous to the passing of the Phosphate Mines Act, 41 Vict., chap. 4, under the ordinary settlement regulations, the conditions of which shall not have been fulfilled, anterior to the date of the present act, shall become subject to the provisions of the fifteenth section of the said

And, in such case, every such sale may be maintained by the Commissioner of Crown Lands, and remain in force, provided that the purchaser or his representatives accept the new condition, namely: to pay on demand, the additional price and, within one year, fulfill the original conditions of settlement stipulated in the original sale; if not, each such sale may be cancelled in virtue of the law or laws respecting the sale.

6. This act shall come into force on the day of its sanction.

REGULATIONS

FOR THE

SALE OF FIREWOOD LANDS

BASED ON

ORDERS-IN-COUNCIL

OF

30th January, 17th April and 20th May, 1874, and 5th May, 1876.

Lands which are unfit for cultivation may be sold as Firewood Lands, not subject to conditions of settlement, on the following terms, viz:

1st. No such land shall be sold while under or subject to "timber license."

2nd. No person shall be allowed to purchase more than fifty acres, or thereabouts, of such land, whether the whole, half, quarter or other aliquot part of a lot.

3rd. Such permission shall be given only to the head of a family or household, who is not already proprietor of a wood lot purchased from the Crown.

4th. No person shall be allowed to purchase any such wood lot situate more than twenty-five miles from his residence.

5th. Such woodlands shall be divided into four classes, after inspection, either general or special, by the local agent or any other person whom the Commissioner may appoint for that purpose; and a special price shall be set upon each class, as follows:

1st class.—Hardwood lands: *i.e.*, lands on which all the timber is maple, birch or other hard wood. Price, one dollar per acre.

2nd class.—Mixed wood lands: *i.e.*, lands on which the timber is composed of hard and soft woods in about equal proportions. Price, seventy-five cents per acre.

3rd class.—Softwood lands: *i.e.*, lands on which nearly all the timber is spruce, fir or other soft woods. Price, forty cents per acre.

4th class.—Comprising all lands in the other three classes on which there may be a considerable number of pine, spruce or other trees fit for making merchantable timber, other than firewood, sufficient to augment the value of the land. Price, in addition to O. C., 20th that fixed for each class respectively, varying according to the May, 1874. quantity, quality and value of such timber, which additional price shall be determined by the Commissioner of Crown Lands in accordance with the reports of inspection of such lands to be made by his agents or other officers whom he may instruct to that effect.

6th. Besides the price set upon these lands as above, the purchaser shall, when buying, pay the cost of inspection when a special inspection has been made of his lot, or a proportion of the cost when his lot has been included in a general inspection; the whole to be regulated by the Commissioner of Crown Lands.

7th. The price of these lands shall be payable in one sum at the o. c., 5th time of purchase, and Letters Patent may be at once issued in May, 1876. favor of the purchaser.

8th. It shall be lawful for persons who have purchased land subject to conditions of settlement, and who have not yet fulfilled such conditions, to acquire one hundred acres of such land as woodland if it is unfit for cultivation, on paying the difference between the price of the first purchase and that fixed for the class of woodlands to which their lots belong, provided that they have not been taken out of a territory under timber license.

E. J. FLYNN, Commissioner of Crown Lands.

DEPARTMENT OF CROWN LANDS, Quebec, 25th Feb., 1880.



the best of the same incertainty of the same and the same

into Bacilo the plantage stands where stands where the plantage rice are when his lee the thought had no be regulation.

The Things of the control of the party of the party of the party of

the district of the district o

d to 17. W.M. Gil.

SETTLERS' GUIDE.

T to the		Acres surveyed and ungranted in each Township.	snd ungrante Township.	ed in each	o in o	1	7
Agen, residence, and means of communication.	Name and Extent of Agency.	Township.	Acres surveyed & open for Sale.	Acres surveyed & not open for sale.	per Acre.	County.	
EDMUND HEATH. Clarendon, County of Pontiac Railroad and Str. from Quebec to Ottawa, thence by Steamer and Stage to Por- tage du Fort and Clarendon.	Coulonge. Comprising all surveyed townships, and lands as yet unsurveyed, in the County of Pontiac.	Onslow Aldfield Cawood Alleyn Clarendon Bristol Litchfield Mansfield Pontefrot Waltham Chichester Sheen Calumett Alumette Aberford Aberford Aberford Aberford Bryson Church	11,097 25,669 26,991 1,071 1,071 1,071 1,737 8,697 38,697 38,697 38,697 38,697 38,697 38,697 1,737 1,7	9,033 1,676 1,676 42,276 32,333 22,625 18,929	60 00 00 00 00 00 00 00 00 00 00 00 00 0	Pontiac a a a a a a a a a a a a a a a a a a	Part of Laurentian range of Mts; intervals of good land. Mountainous; intervals of good land. One-half good land, although broken; light soil. Vales of excellent land; white pine timber. Broken and stony. Broken, stony and swampy. Mountainous; intervals of good land. Light gravelly soil; white pine timber. Bocky and broken. Light soil and rocky. Intervals of good land; white pine. Mountainous; light soil; white pine timber. Some good land; white pine timber. Broken, swampy and rocky. Sandy; swampy. Mountainous, broken; white pine timber. Mountainous, broken; white pine timber.
		Total	315,589	159,920			

ontinued.
Ş
GUIDE
SETTLERS'

:		Acres surveye	d and ungrant Township.	ed in each			
gent, Kesidence, and means of conmunication.	Agent, Kesidence, Name and Extent and means of communication.	Тоwпяћірв.	Acres surveyed & open for sale.	Acres surveyed & not open for sale.	County.	Price per Acre.	REMARKS.
ROBERT FARLEY,	GATINBAU.	Aumond	22,325	15,295	Ottawa.	30c.	Two-thirds fit for settlement; no pine of value; soil
Hull,	-	Aylwin	13,991	:	29	×	passed over it several times. One-quarter fit for settlement; sandy soil; fire passed
Co. oi Ottawa	Uttawa situated	Bowman	22,216	:	n	×	Over this feveral times leaving pine of no value. One-third fit for settlement; light soil; rocky and
ဝှည်	west of the River du	Bigelow	21,091	:	n	37	mountainous; no pine of great value. One-third fit for settlement; light soil; rocky and
	Lievre, except that part of	Bouchette	12,877	17,408	"	ä	mountainous; no pine of great value. Two-thirds fit for settlement; light soil; residue rough,
dinary means to Hull.	k 1ng the	Blake	7,192	17,562	×	ä	and rocky; no pine of great value. One-third fit for settlement; light soil; residue rough,
	side of said river.	Baskatonge	27,443	2,404	"	3	rocky and mountaincus; good pine in this township. Two-thirds fit for settlement; light soil; residue rough,
		Denholm	34,291		23	,	rocky and mountainous; good pine in this township. One-tenth fit for settlement; light soil; residue rough,
		Egan	43,894		ä	3	rocky and mountainous; minerals of several kinds found in this township. Three-fourths fit for settlement; good soil; residue rough
		Hincks	41,148		×	3	rocky and mountainous; plenty of good hard-wood. One-third fit for settlement; light soil; residue rough,
		Cameron	19,829	:	×	3	rocky and mountainous; plenty of good hard-wood. One-third fit for settlement; light soil; residue rough,
		Kensington	22,416	4,730	3	¥	rocky and mountainous; plenty of good hard-wood. One-half fit for settlement; mixed soil; residue rough,
~-		Гоже	17,880		3	ä	and rocky; some swamps; no wood of value. Two-thirds fit for settlement; mixed soil; residue rough,
		Lytton	26,633	699'9	3	3	nills and ravines; minerals of several kinds. Three-fourths fit for settlement; light soil; residue rough

Masham	15,706		2 .	×	Two-thirds fit for settlement; light soil; residue rough
Northfield	5,702	:	3	8	and rocky; not much pine; good hard wood & tamarac One-half fit for settlement; light soil; residue rough &
-					rocky; not much pine; indications of silver in this
Portland West	15,708		"	ž,	One-half fit for settlement; light soil; residue rough and
Sicotte	25,497		8	3	rocky; not much pine; minerals, iron and phosphates. Two-thirds fit for settlement; mixed soil; residue rough
Templeton	8,644		3 3	3 3	and rocky; not much pine; minerals, iron, phosphates. One-twentieth fit for settlement; light soil; residue rough and rocky; not much pine; minerals, iron,
Wright	552		3	2	plumbago, phosphates and mica. One-twentieth fit for settlement; light soil; rough
Eardley	1,409	:	:	3	and rocky; no pine or value. One-twentieth fit for settlement; light soil; residue
Bouthillier	1	10,920	:	3	rough, rocky and mountainous; no pine of value. Two-thirds fit for settlement; mixed soil; residue rough;
Hull	387		3 3	3 3	rocky and mountainous; not much valuable pine. Totally unfit for settlement; all mountainous; no pine. One-half fit for settlement; mixed soil; residue rough;
Wabassee		14,344	×	3	mountainous; abounds in minerals. One-half fit for settlement; mixed soil; residue rough,
Maniwaki	Indian Unsur	Indian Reserve. Unsur veyed.			swampy and mountainous; pine of no great value.
Total	421,330	88,323			

:	Continued.
	GUIDE.
	SELTLERS

	REMAEKS.	Generally sandy loam, one-half fit for settlement, con-	Unfit for agricultural purposes, considerable pine,	Some plumoagy, galena and prospueces of times. About one-fourth fit for agricultural purposes, balance	phates of lime. Generally sandy lam. one-half fit for settlement. con-	siderable second rate pine. Generally undit for cultivation, considerable pine, no	minerals of importance discovered.	Generally sandy loam, one-half nt for settlement, considerable second rate bine.	Considerable good sandy loam, residue rough and rocky,	not much pine. Generally unfit for cultivation, some pine, plumbago	and mica in township. One-half fit for cultivation, residue rough and rocky,	considerable pine, sandy.	tainous and hilly. Considerable pine.	About one-fourth fit for cultivation, balance hilly and	Generally unfit for cultivation, mountainous, hilly and	rocky, pine becoming scarce. About two-thirds good for agricultural purposes, not	much pine, no minerals of importance discovered.		depart on the said statement of the contract
Drigo	Per Acre.	30c.	8	*	*	=		=	3	3	*	*		3	3	×			
	County.	Ottawa.	×	×	×	3	,	*	3	ä	"	3		×	×	¥			
d in each	Acres surveyed & not open for sale.	5,667		:	19.443			14,214	23,283		23.630	1 500	2321	:	:				
d and ungrante Township.	Acres surveyed & open for sale.	17,307	3,800	29,219		10 2/0	010101		:	6 952	200	92060	20,00	11,877	12,445	31,639	andro		NCPr.
Acres surveyed and ungranted in each Township.	Townships.	Addington	Buckingham	Derry	Ondlew	Hortwell		Kiamika	Lathbury	Lochaber	" Gore	Wilmonto	magrave	Portland-East	Ripon	Suffolk		**	4 - 20
	Name and Extent of Agency.		Western Section.	_	Addington,	Bidwell, Camp-	Dudley, Hart-	well, Kiamika.	bury, Lochaber,	and Gore, Mc-Gill, Mulgrave,	Portland - East, Preston Binon.	Suffolk, Ville-	Wells, and in	the County of	Offawa.				
	Agent, Kesidence and means of communication.	Јони А. Самевои.	Thurso,	Co. of Ottawa.	road from Que-	thence by Str.	Railroad to	Thurso.											

ed.
tinn
Con
DE-
IID
5
ERS
SETTLEI
70

		Acres surveyed and ungranted in each Township.	d and ungrant Township.	ed in each			
Agent, Residence and means of	Name and Extent of Agency.		Acres sur-	Acres sur-	County.	Price per Acre.	REMARKS.
		Townships.	veyed and open for sale.	veyed and not open for sale.			
A. B. Filion.		Ponsonby	5,016		Oîtawa.	30c.	About two-thirds fit for cultivation; little pine; no
Grenville,	Eastern Decu	Amherst	:	32,493	"	"	unnerals discovered. Unsurveyed; soil generally fit for cultivation.
Co. of Argenteuil	Comprising 1 Townships	Clyde	4,709	:	3	77	Unsurveyed; soil generally fit for cultivation along the
Steamboat from Quebec to Mon-	Ponsonby, Am- herst, Joly and	Grenville	5,748	:	Argenteuil.	"	kouge kiver; little pine of good quality. Land generally unfit for cultivation; mountainous and
treal, and thence by steamboat	Clyde, in the Co. of Ottawa, and	Aug'n. Grenville.	6,957	:		»	rocky; mines of iron; plumbago and mica. Generally unfit for cultivation; very little pine; hard-
and railroad, or by Q. M. O. & O.	the Township of Harrington	Chatham	196		73	ÿ	wood too far from front to be valuable. Unfit for cultivation; rocks and mountains; some hard-
R. R. to Gren-	Grenville with its augmenta-	Harrington	27,695	:	23	"	wood, but too far from front to be valuable. Lands generally good for agricultural purposes; not
	tion, Chatham with its Gore;	Gore of Harring.	819	:	73	"	much pine; no minerals of importance discovered. Lands generally good for agricultural purposes; not
	Wentworth, Arundel, De	ton Wentworth	30,739	:	33	3	much pine; no minerals of importance discovered. Lands generally poor; hardwood too far from front to
	0 8	Arundel	5,912		"	3	be valuable; not much pine; good spruce. Soil generally good for agricultural purposes; not much
	Grandison, in the County of	De Salaberry	8,203	:	27	ä	pine; no minerals of importance discovered. Soil generally good for agricultural purposes; not much
	Argenteuil	Gore	723		. ,,	7	pine; no minerals of importance discovered. Land generally unfit for cultivation; timber of very
		Montcalm	20,189	9,828	??	"	little value. A poor township for agricultural purposes; some pine
		Grandison	10,251		3	3	and spince.
	٠	Joly		13,934	Oitawa.	3	
		Total	127,757	56,258			The state of the s

-Continued.
GUIDE
SETTLERS'

F		Acres surveyed and ungranted in each Township.	d and ungrant Township.	ed in each	=		
Agent, Kendence, and means of communication.	Name and Extent of Agency.	Townships.	Acres surveyed & open for sale.	Acres surveyed & not open for sale.	County.	Price per Arce.	REMARKS.
Oren B. Kemp. Waterloo.	MAGOG.	Bolton	1,096		Brome	60c. {	Land hilly, broken and mountainous, but a small por- tion fit for cultivation. Indications of copper, iron
County of Mis- sisquoi.	and Sh and Mo the to Granth	Melbourne	64	: :	Richmond.	= =	Land uneven and mountainous, generally of an inferior quality for cultivation. Timber, pine, spruce and
Railroad and Str. from Quebec to	efford, elbour wnshi nam in the c	Grantham	702		Drummond do.	ر د د	nemlock. Land generally of an inferior quality; some pine and spruce timber.
Montreal, thence by railroad to St.	and the interest of the county	Orford	1,157		Sherbrooke		Broken, rocky and mountainous. Land of an inferior quality—mixed timber.
Stanstead, Shef-	issisthe to the country of S		1,238		do.	: :	
bly Railroad to	own cou irha ity o sher ity o		134		Stanstead de.	2 3	
Waterloo, or Railroad direct	, Bro ships nty o m, W of Dru brook of Bag		56	:	Napierville	3	N.B.—Nearly all the lands in this Agency fit for cultivation and not sold are occupied by squatters.
Good country	of Bu f Rick lickha mmo le, and	Total	8,747				
roads through-	countre tanstea compto hmond am an ond; O i Upto						
the Agency.	n l; id r-						

Continued.
23
Ĭ
GUIDE.
$\overline{}$
1
$\overline{}$
75
U2
LERS
73
-
\Box
£
5
\vdash
0

Account Dog donor		Acres surveyed and ungranted in each Township.	d and ungrant Township.	ed in each			
and means of communication.	Name and Extent of Agency	Townships.	Acres surveyed & open for sale.	Acres surveyed & not open for sale.	County.	Price per Acre.	REMARKS.
CHAS. PATTON,	St. Francis.	Stoke	None.		Richmond.	60c.	
Acting Agent.	Comprising all	Shipton	137		3 3	2 2	
Robinson,	20	Cleveland	None:		n	"	
Co. of Comptom.	ť,	Hereford	100		Compton	**	
Railroad from	Township of	Compton	None	:	3 2	3 3	
	4	Auckland	1,900		3	. 3	Generally hilly: some nretty good land and some
inson and	Co. of Sher-						swamp; some spruce timber.
thence by rail,	brooke, the		None.		3	"	4
or ordinary	Townships of	Woburn	19,321	:	77	3	Some good land, part very hilly and broken; some
points where	sor, Shipton &	Chesham	37.360		3	"	Considerable entities timber. No minerals discovered.
settlement is	Cleveland						mountainous: about one-half good for settlement
progressing, and	~ '	Ditton	18,362	:	3	3	A portion of good land, rather broken, partly on Megantic
good coloniza-	Kichmond, the Townships of	Emberton	15 204		77	-	mountain; some valuable timber; gold found in South.
made.	Dudswell and		±0001		:	:	siderable quantity of spring timber
	Weedon in the	Hampden	12,267		3	ž,	Some small portion of good land, rest poor and
	and the Town-			-			swampy. Some spruce, very little pine, of poor
0 0 0 0	ships of Spald-	Westbury	100	J. 107	3	23	Rather noor land : not much timber of value
7 60 50 5	ing & Ditch-	Newport	200	2.0	23	=	
On the state of the	field in the Co.	Eaton	20		- 13	,	
	of Beauce.	Marston	34,510	:	3	2	About ore-half good land, remainder swampy and
		Winslow Bruceville Vil'ge	38,911	- III	3	×	broken. Some good spruce and pine timber. Some scattered portions of good land; a large portion
		Whitten	54,800		3	3	About two-thirds good for settlement; some good
			44 144				spruce and pine timber.

-	0.00					
The factor of the second of the factor of the second of th	More valuable for lumber; rather poor settlement land; no minerals discovered.	About one-fourth good settling lands; remainder good for timber purposes.	A part good land, but broken, hilly and swampy. Part good land for settling some timber of value			50 ''' BCST, CI - , II - 07 3 7 1 1 1 1 1 1 1 1 1 1 1 1 1 1 1 1 1
	3	2	3 3			
	Вевисе	2 33 top.	Wolfe	Sherbro'ke.		1
None. None.	23,355 Beauce "	15,976	650 Wolfe	None. Sherbro'ke		
None.		15,976	650	None.	Total 277,293	E
Bury Lingwick	Spalding	Ditchfield	Dudswell	Ascot	Total	
2 th 2 1 A	Linguistin A	COMMEDIAN OF 3	this count	2,11		

r	10	
:	tinit	
ζ	Contri	
,	إ	
1		
7	7	5
Š	2	2
	7	
	·	
Ę	-	

		Acres surveyed and ungranted in each Township.	d and ungrant Township.	ed in each			
Agent, Residence, and means of communication.	Name and Extert of Agency.	Townships.	Acres surveyed & open for sale.	Acres surveyed & not open for sale.	County.	Price per Acre.	REMARKS.
ANTOINE GAGNON Arthabaskaville,	ARTHABASKA. Comprising all	Нат	29,073		Wolfe.	60c.	The soil in the North-west part of this township is
Ry railroad from	in the county of Arthabaska,	South Ham	11,721	:	8	"	Better of the for its timber. Generally poor and rocky; no minerals of value dis-
Quebec to Ar- thabaska Sta-	the townships of Wolfstown,	Garthby	29,069	4,689	3	2	covered; abundance of pine. Poor and rocky, of value for its timber. Quebec Central
	Ham, S. Ham, Wotton, St. Ca-	Stratford	17,790	10,958	3	z	R. K. passes through this township. Soil generally good, but rocky and mountainous; timber
roads through the different	mille, Garthby and Stratford	Wolfstown	19,754	:	±	3	of some value. S.W. and S.E. parts valued for timber only; residue
townships of the agency.	in the county of Wolfe; town-	Wotton	6,213		×	====	generally good land; minerals of little value. Soil generally good, of little value for timber.
	ships of Hali-	St. Camille	4,249		=	3	Soil of medium quality; timber of some value; no
	<i>P</i> ~	Warwick	1,537	:	Arthabaska	×	minerals. Some scattered lots of inferior quality; timber of little
	ness, Ireland ard Nelson, in	Tingwick	1,392	:	8	z	value. Some scattered lots of inferior quality; timber of little
	the county of Megantic; town-	Chester	2,613	:	3	3	value. Some scattered lots of inferior quality; timber of little
	ships of King-	Stanfold	6,719		*	3	value. Soil generally of inferior quality: some timber of value.
	-	Arthabaska	1,046		8	3	Some scattered lots of inferior quality of soil.
	in the county of Drummond:	Bulstrode	1.073		Arthabaska	×	A little good land, much of which is low and marshy.
	townships of Maddington &	Horton		400	3	3	Timber of some value. Some scattered lots of inferior quality of soil; timber
	Aston, its Aug- mentation, and	Aston	1,573	_	Nicolet.	×	of little value. Land low and swampy; timber of little value.

	Gore, and part of Blandford	Gore, and part Maddington	4,498	1,703	Nicolet Nicolet &	40	7,703 Nicolet 40 Land low and swampy; timber of little value. 1,680 Nicolet & 60 Land low and swampy; of some value for its timber. Arthabaska
	tion of Bul-	tion of Bul- Somerset	400	400	Megantic	60	Land low and swampy; of little or no value for its
	County of Ni-	Nelson	•	700	77	9	Good land; all occupied.
	colet	Halifax		783	3	3	Lands of pretty good quality.
		Inverness	None. 150	150	"	3	
		Ireland	Z	None.	23		
		Kingsey		159	Drummond	تے	
		Wendover		9 088'9	Nicolet.	_	The state of the s
		Total	Total 167,895	32,310	Ī		
_							

SETTLERS' GUIDE.—Continued.

		Acres surveye	d and ungrant Township.	ed in each		D	•
Agen, residence, and means of communication.	Agent, resultence, Name and Extent and means of of Agency. communication.	Townships.	Acres furveyed & open for sale.	Acres surveyed & not open for sale.	County.	per Acre.	REMARKS.
C. J. MARCHAND.	ASSUMPTION, &	Abercromby	3,308		Terrebon'e	30c.	Soil good in some places, but nearly all mountainous
Ste. Agathe des Monts.	(Fart Of)	Archambault Beresford	10,351 ₄ 7,677		Montcalm. Terrebon'e Montcalm	* * *	and rocky; many lots unit for cultivation. Soil light and sandy; somewhat rocky, but of pretty fair quality. Total canonily near years, were killy assumed the
Steamboat or rail from Quebec to Montreal, rail-		Kilkenny	9,345	,	Montcalm	_ =	and there are some large tracts of land fit for cultivation; timber chiefly hardwood. In the centre and S. E. parts, soil middling; elsewhere,
way from Mont- real to St.		Wexford	23,059	-	Terrebon'e do. do.		very inferior, rocky and mountainous. Soil generally very inferior, extremely rocky and
dinary roads to	PETITE NATION,	Koward	21,757		Argenteuil	×	mountainous: though a few good lots are to be found. Land mountainous, soil rocky and sandy in places, but
the agency.	(rait oi)	Motin	8,281		Terrebon'e and	- "	generally in for cultivation, especially in the valleys along the rivers. Soil generally good, but to a great extent rocky and
		Wolfe	28,621	2,000	Argenteuil Argenteuil	ä	mountainous. Soil hilly in some places, and somewhat recky, but
		Total	139,798	2,000	Oleoway of		generally ht for cultivation.
_					-		
		*** **** ****	0 3	:			
	10300 m						- Childen 1 - 5 - 1 - 1 - 1 - 1 - 1 - 1 - 1 - 1 -
	Stateger in the		100				() () () () () () () () () ()
	- 1 1 1 1 1 1 1 1 1 1 1 1 1 1 1 1 1 1 1			-	1814 181 183		But a war with the state of the
	. 1. 5. 5. 5. 5. 5. 5. 5. 5. 5. 5. 5. 5. 5.	5-4-01	Xot	· · · · · · · · · · · · · · · · · · ·	4	=	under Control of the lates of the first that d
					1000		

ed.
tinn
,our
Ĭ
E.
GUID
5
ŝ
LERS
P 1
SETTI
S

Agent, Besidence,	Agent, Residence,	Acres surveye	d and ungrant Township.	ed in each		Price	
and means of communication.	Name and Extent of Agency.	Townships.	Acres surveyed & open for sale.	Acres surveyed & not open for sale.	County.	рег Асге.	REMARKS.
J. B. Delfausse.	ASSUMPTION, (Part of)	Brandon	7,847		Berthier	30c.	Soil excellent in the S. E. part, but few lots remaining to be disposed of; towards the N. E. mountainous
Steamboat from	Comprising all	Brassard	7,164	:	Berthier.	ر ت	Mountainous in rear of the River Matawan, though
Quebec to Montreal or Berthier,	& unsurveyed lands in the	Cartier	36,434	:	Joliette	×	some tracts of good land are to be found. Watered by the River Assumption. In places mountainous and rocky, but land generally fit for cultiva-
thence by or- dinary roads.	Terrebonne,	Cathcart	18,859	:	Joliette	*	tion; timber chiefly hard-wood. The greater part mountainous and rocky; a few good
	֓֟֓֓֓֓֓֓֓֓֓֓֓֓֓֓֓֓֓֓֓֓֓֓֓֓֓֓֓֓֓֓֓֓֓֓֓	Chertsey	30,567	:	Montcalm	3	note in the valley of the river Assumption. Mountainous and very rocky.
	those within the Agency of	Chilton	56,324	:	3	3	Mountainous and rocky, especially towards the N. E. as far as the 7th range; elsewhere excellent farming
3	also, that part of Peter bo rough	Joliet, e	13,970	:	Joliette and	*	land. Very billy, but soil generally fit for cultivation, especially in valleys of the tributaries of the River
	of Maskinonge.	Kildare	1,532	: : : :	Joliette	ت ت	Assumption. Generally good as far as the eighth range, but moun-
		Lussier	13,419	7,493	Montcalm	ä	Low land, but fit for cultivation.
		Peterborough	25,371	:	and	-;	along the rivers; hard-wood and mixed timber, no
		Provost	16,238	:	Maskin ge Berthier.	<u>ر</u> "	pine. Mountainous, rocky and sandy in different parts, tracts of very good and very noor land alternating : mixed
		Raw lon	4,300 254		Montealm	*	timber. Good soil and less hilly than the neighbouring townships; but nearly all the lots fit for cultivation are
		Total	232,279	7,493			alfeady occupied.

SETTLERS' GUIDE.—Continued.

		<i>જે</i>			j .			aces mountainous and	ered.						
		REMARKS.						Soil good, but in several places mountainous and	rocky; generally well timbered			6	100 July 100		,
	Price	per Acre.		30c.	77	ä	4	3	3	33	8	3	3		" 3
		County.		St. Maurice	Champlain.	"	St. Maurice	Maskin'nge	Champlain.	"	8	st. Maurice and	Champlain. Champlain.		¥
	ed in each	Acres surveyed and not open for sale.				•	:				:			:	:
	d and ungrant Township.	Acres surveyed and open for sule.		3,240	5,120	8,515	9,256	15,711	8,973	51,513	1,292	721	29,268	133,609	Arpents. 31,410
	Acres surveyed and ungranted in each Township.	Townships.		Belleau	Boucher	Carignan	Caxton	De Calonne	Malhiot	Mekinak	Radnor	Shawinegan	Turcotte	Total	Batiscan(seignio- ry,part of)
	Nowo one Leton	of Agency.	Sr. MAURICE.	Comprising all the townships	and unsurveyed lands in the	lain, St. Maurice and Maskinonge, except that part	of the township of Peterboro' in	Maskinonge; also, the unsurveyed lands in	the Cos. of Port- neuf and Quebec,	line of timber	the River Batis-	of the Seigniory	Daulscan.		
	Agent, Besidence, Name and Purion	and means of communication.	ALPHONSE DUBORD.	Three Rivers.	Steamboat and railway from	Rivers, theree by ordinary roads to different parts	of the Agency.					986	27/17		

:		Acres surveye	d and ungrant Township.	ed in each		-	
Agent, Besidence and means of communication.	Agent, Besidence Name and Extent and means of communication.	Townships.	Acres surveyed and open for sale.	Acres surveyed and not open for sale.	County.	per Acre.	REMARKS.
	CHAUDIERE.	Aylmer	13,326		Beauce	40c.	Soil of good quality, though rocky and mountainous.
St. Francis.	Comprising all	Adstock	32,396	6,266	3	ä	Aumuance of spince. Dokus colerably good. Soil pretty good and level. Several maple woods. Tim-
Co. of Deauce.	the townships situated in the	Broughton	1,750		ä	y	The vacant lots in this township are only middling in
Levis to St. Joseph, Beauce;	counties or Beauce and Dor- chester, except	ForsythGayhurst	19,550		3 3	3 3	quarity. Mountainous, rocky, swampy. Generally good and level. Spruce; not much pine. Soil pretty good and level. Timber, spruce; not much
distance 45 miles; thence	Spaulding, Ditchfield and	Jersey	29,500		ä	"	
Ordinary roads. Distance from St. Joseph sta-	Woburn; also the townships of Coleraine,	Lambton	9,306 18,168	3,138	"	30	repruce and white pine. Settlement advancing. Most of the vacant lots are of inferior quality. Soil generally good, notwithstanding its poor appear-
tion to St. Fran- cis, 12 miles.	ಡ	Marlow	41,242		ä	40	ance. Spruce. Generally fit for cultivation Timber, spruce and
Common roads leading to the different town-	the county of Megantic, and that part of	Metgermette (South)	18,788		73	3	pine. The first four ranges fit for cultivation. Fine spruce timber. Powerful tributaries of the River du Loup.
spips & settle- ments are being made.	Buckland in the county of Belle-chasse.	Metgermette	18,282		Dorchester	30	Mill site. Soil generally very good. Extensive maple woods; fine spruce timber, cedar and birch. Road nearly com-
		Price Risborough	14,307		Beauce	40	pleted. Soil of good quality and even. Not much timber. Soil pretty good. Hilly. Some maple woods.
		Shenly North. Shenly South. Tring.	14,823 {		3 3 3	3 3 3	Abundance of times, spruce and pine. The vacant lots are in swamp. Soil very good; mostly level. Spruce. The few vacant lots in this township are generally
		Buckland	3,200	<u> </u>	Bell'chasse and Dorchester.	30	fit for settlement. Soil poor, Very rocky. Swamp.

		Acres surveye	d and ungrant Township.	ed in each			
Agent, kesidence and mans of communication.	Agent, Residence Name and Extent and mans of of Agency.	Townships.	Acrès sur- veyed and open for sale.	Acres surveyed and not open for sale.	County.	Price per Acre.	REMARKS.
	CHAUDIERE.	Cranbourne		17,446 Dorchester.	Dorchester.	30c.	30c. Soil very good, partly rocky and uneven. Not much
St. Francis, Co. of Beauce.	(Continued.)	Frampton	682 49,136		2 2	3 3	mapre tetr. The vacant lots in this township are of inferior quality. Soil generally very good. Colonization not advancing
		Standon	16,466	:	"	3	so rapidly since the departure of the Trappists. Tolerably good land. Mountainous and somewhat
		Watford	44,369		2	3	Soil excellent. Large quantities of Maple. Numbers of settlers coming in since the opening of a road
		Ware	16.577		23	3	by the French Canadian Colony of Medgermente North.
		Coleraine Thetford			Megantic.	40c.	Soil poor. Abundance of timber; pine and spruce. Mountaineus, rocky and marshy. Farming difficult,
		Total	489,024	9,404		_	but crops generally good. Extensive maple woods.

ACCOUNT OF THE PROPERTY.

,	
	Continued
	2
	2
	2
	2
	0
(-Contin
	1
	1
,	SOLDE.
2	$\overline{}$
Ĥ	-1
- 2	\supset
,	~
•	_
-	
(ņ
£	4
	ť
-	3
F	7
ţ	╗
t	SELLLERS
F	-1
7	n

But But	Acres surveyed and ungranted in each Township.	ungranted in each			7
REKAULT. MONTMAGNY. Ashburton 12,3,958 Wintmagny 30c.	Townships.	es cur- Acres sur od and veyed an ren for not open for sale.	County.	Price per Acre.	REMARKS.
tmagny. Comprising all Montanity 12,286 "	-	23,958	. M'ntmagny	30c.	Nearly all unfit for cultivation.
Trunk the two washings fraction 250,348		12,286	: ::	: 3	Soil good, but tand rocky and swampy. Soil good, but somewhat rocky; parish growing rapidly
Counties of Rolette				: :	Soil good; numerous maple woods. Soil good; hilly; maple woods.
Laborate Laborate		30,642	± :	3 3	Soil good; hilly; maple woods.
Bellechasse, ex- Arago. 26,270 Cept that part of Beaubien. 10,365 Chasse		28,951	. L'lslet.	: :	nocky and mountainous; no settlements; maple woods. More than half unfit for cultivation.
the township of Deaunien 10,365	Arago	26,270	3 ;	3 :	Rocky; good soil in the rear ranges; fine maple woods.
Buckland in the Dionne 30,080	Casgrain	10,300 25,320	: 5	: :	Nearly all unit for cultivation. Good soil: settling rapidly
County of Belle Fournier 23,820 Carneau 29,885 Lafontaine 35,885 Lafontaine 41,707 M'ntmagny Armsgh 24,966 Bell chasse Brllechasse 22,927 Bell chasse Mailloux 15,892 M'ntmagny Roux 27,527 Bell chasse Roll chasse Bell chasse Roll chasse Bell chasse Roll chass	Dionne	30,080		3	Good soil; settling rapidly.
Chasse Chareau 29,885 Lessard 6,391 Lafontaine 35,685 Leverrier 41,707 Leverrier 24,966 Bellechasse Bellechasse Daaquam 15,892 Roux 27,527 Total 589,747		23,820	3	ä	Three-quarters unfit for cultivation.
Lafontaine. 35,685 Lafontaine. 35,685 Lafontaine. 35,685 Lafontaine. 24,966 Bellechasse Bellechasse Bellechasse Daaquam 15,892 Roux Total 27,527 Bell chasse Roll chasse Total 589,747	Garneau	29,885	:	z	Good soil; settlement progressing.
Armsgh	Lessard	6,391	* *	z :	Rocky; about ten lots settled.
gh 24,966 And and and shasse 22,927 Bell chasse	Leverier,			: :	Good son; settlement pregressing. Rocky and mountainous: fine maple woods.
basec 22,927 Bell chasse Bell chasse and burx. 15,892 Mintmagny Bell chasse and mintmagny Bell chasse and mintmagny Bell chasse and mintmagny Bell chasse bas,747	Armagh	24,966	M'ntmagny and	ت	Rocky; parish growing rapidly; mills.
John Sep. 17,527 Bell chasse and		22.927	Bell chasse		Good soil : is being opened un
Dux. 15,892 Bell'chasse and M'ntmagny Equi Bell'chasse Total		32,319	, , ,		Soil of superior quality; level lands well timbered.
Total 27,527 (M'ttmagny) Total 589,747		15,892	Bell 'chasse and		Good soil; in process of colonization.
<u> </u>	:	27,527	M'ntmagny Bell 'chasse	ı,	Rocky and mountainous; settlement beginning.
	<u> </u>	89,747			

		Acres surveyed and ungranted in each Township.	d and ungrant Township.	ed in each			
Agent, Residence, and means of communication.	Agent, Residence, Name and Extent and means of of Agency.	Townships.	Acres surveyed and open for sale.	Acres sur- veyed and veyed and open for not open sale.	County.	Price per Acre.	REMARKS.
J. E. Bolly.	ST. CHARLES.	Stoneham	37,700		Quebec.	30c.	One-fourth fertile though sandy, the rest unfit for cultivation Hilly White hireh vellow hireh and
St. Roch Suburb, Comprisingal Quebec. un survey	Comprising all the townships and unsurveyed	Tewkesbury	33,300	:	z	×	
Ordinary roads to different parts of the Agency.	ito un	Alton	9,616		Portneuf.	3	soil of gr
	Yuebec and Port-Neuf, as far as the rear	Chavigny	11,155		39	¥	south of this township. Maple, birch, spruce, hemlock. Not much pine. Hilly. Soil very fertile though hilly. Birch, maple, spruce,
*	ber limits south	Colbert	16,454	:	3	8	and a little pine. One-fourth very fertile land, though uneven and rocky;
	Batiscan, for	Gosford	7,374		"	×	the rest unit for cultivation. Maple, birch, spruce. One-fourth very fertile land, though uneven and rocky;
	~ o	Montauban	10,771	4,742	2	z	the rest unit for cuttivation. Maple, birch, spruce. Hilly; very fertile. Waple, birch, spruce; not much pine. About one-seventh of the township unit for
	the town ship of Chavigny for "lands."	Rocmont	14,284	2,457	2	8	Constitution. One-fourth, at the most, fit for cultivation; the rest of no value except for the timber. Land hilly and
		Cauchon	17,797		Montmo-	8	rocky. Maple, birch, spruce, cedar and a little pine. Rocky, hilly and generally sterile. Timber of little
		Total	158,451	7,199	rency.		value.

	Continued.
CITIES	COIDE.
WITH THE	OFITTERS.

T	=	(42 •					. 0		
	REMARKS,	High and uneven land, a little rocky but generally fit	Tolerably level; soil very good, but rocky in 1st ranges.	Land raised and undulating; generally fit for cultiva-	tion and well timbered, especially with hardwood. Soil generally rocky; the first three ranges cultivable	at intervals; timber mixed, partly destroyed by fires. Very hilly and rocky; some better lots on the Tache	read; hardwood timber.	Land rather hilly; soil very good in the last eight ranges; somewhat inferior in the first four; abun-	dance of nardwood, and a little pine and spruce remaining maining.	the Tache road and in the repatriation tract. Hilly, but soil generally good though rocky in the first	three ranges. Land level and generally fit for cultivation.	Mountainous throughout; soil rocky, but fit for cultivation in the first four ranges and along the rivers;	considerable quantities of different kinds of timber still remaining. Hilly and rocky, but soil excellent especially in the	valleys; abundance of mixed timber. Soil tolerably good on the Tache road, but inferior elsewhere; upper ranges well timbered.	
Price	per Acre.	30c.	3	3	33	'n	~ <u>~</u> "	3	3	3	3	3	8	3	
	County.	Temis-	conana.	ય	Kamou-	raska	3	Temis- couata	3	ä	3	Kamou- raska	¥	3	
ed in each	Acres surveyed and not open for sale.		:					Temis-			:	:			
d and ungrante Township.	Acres surveyed and open for sale.	27,460	28,229	26,434	27,114	53,728)	61,101	54,822	93.946	11,919	43,362	44,334	41,382	41,173	
Acres surveyed and ungranted in each Township.	Townships.	Armand	Begon	Botsford	Bungay	Chapais	Chabot	Cabano	Demers	Denonville	Estcourt	Ixworth	Pohenegamook .	Painchand	
Nomo Ord Petent	ot Agency.	GRANDVILLE.	Comprising all		20 9	Temiscouata.									
Agent, Residence Name and Fee	and means of communication.	C. T. DUBE.	Riviere du Loup, Comprising	Railway from	Levis to resi-	ordinary roads	of the Agency.								

SETTLERS' GUIDE.—Continued.

									
	REMARKS.	30c. Undulating and very rocky; timber nearly all destroy-	ed by fires. Good farming land; mixed timber; hardwood pre-	dominating. Generally level and fit for cultivation; mixed timber.	High land, somewhat rocky; very good soil; hardwood	timber. Land uneven and rocky in many places; a little hard-	wood timber remaining. Hilly and rocky, only the first four ranges fit for culti-	vation; mixed timber, partly burnt. Soil variable, rocky, especially in the last four ranges;	the first five more suitable for farming; timber nearly all burnt.
Price	per Acre.	30c.	33	3	×	×	y,	×	
	County.	Kamou-	Temis-	couata	77	v	22	Kamou-	raska.
ed in each	Acres sur-Acres sur- veyed and veyed and open for not open sa.e. for sale.	Kamou-	Taska Temis-					Kamou-	
and ungrant Township.	Acres sur-Acres sur- veycd and veyed and open for not open sa.e. for sale.	26,612	7,932	35,489	14,283	10,232	29,871	17,583	626,306
Acres surveyed and ungranted in each Township.	Townsbips.	Parke	Pakington	Raudot	Hocquart	Viger	Whitworth	Woodbridge	Total
J. S.	of Agency.	GRANDVILLE.	(Continued)						
Agent, Residence,	and means of Agency.	C. T. Dube.	Riviere du Loup,		-				

	,,	3
		3
2	Š	3
		ĺ
ĺ	1	7
ζ		5
(2
ľ	3	_
C	J	u

oring.	Der REMARKS.	30c. Soil generally fit for cultivation, variously timbered and well watered; part of township traversed by Mata-	pedia road. Soil generally fit for cultivation, variously timbered and well watered; traversed by Matapedia and Kempt	soil generally good, timber mostly burned; mountainous and rocky in some places; first range traversed by Kempt and Matapedia roads, and part by the Takenlovial Relified	Soil generally fit for cultivation, variously timbered and well watered; part of 1st and 2nd ranges mountain.	ons and rocky; 18t range inaversed by marane and Cap Chatroad. In the 1st range good soil and partly settled; the rest	poor, rccky, very little timber. Soil excellent, various kinds of timber, especially manie. well watered traversed by Tache road.	" Soil excellent, timber partly burned; well watered;	Soil excellent, timber partly burned; well watered; part of 1st range mountainous; two versed by Mata-	pedia road. "Soil excellent; well timbered and well watered.	" Soil excellent; well timbered and well watered. Last range traversed by Matapedia road and Intercolonial	". Soil excellent; timber of all sorts, but principally maple; well watered and traversed by Tache road.
	County. A	Rimouski. 3	3	3	3	3	3	3		ä	3	3
ed in each	Acres surveyed and not open for sale.			:	:			:	:	:	:	:
i and ungrante Township.	Acres surveyed and open for sule.	29,476	28,655	20,087	17,146	19,083	12,976	29,881	. 17,925	57,788	31,470	29,133
Acres surveyed and ungranted in each Township.	Townships.	Awantjish	Cabot	Casupscull	Cherbourg	Dalibaire Duquesne	Fleuriau	Humqui	Lepage	Matane	Macnider	Macpès
	Name and Extent of Agency.	RIMOUSKI.	Comprising all the townships and unsurveyed	lands in the county of Rimouski.								
	Agent, Residence, Name and Extent and means of communication.	GEO. SYLVAIN.	Rimouski.	Quebec to Ri- mouski, thence ordinary roads to different parts	of the Agency. This agency is	traversed by the I n t e r c olonial Railway.						

SETTLERS' GUIDE.—Continued.

A cont		Acres surveyed and ungranted in each Township.	nd ungrant wnship.	ed in each		2	
Agent, Aestrence and means of communication.	Agent, Accidence Name and Extent and means of communication.	Townships.	Acres surveyed & open for sale.	Acres surveyed and not open for sale.	County.	per Acre.	REMARKS.
GEO. SYLVAIN.	RIMOUSKI.	Metalik	30,217		Rimouski.	20c.	Soil generally fit for cultivation; part of range near river mountainous; timber nearly all burnt near the
Rimouski.	(Continued.)	Massé	50,653	3,943	3	ä	river; traversed by Intercolonial Railroad. Soil excellent; abundance of timber of all sorts, espe-
		Neigette	21,789	: 1	"	3	Clarify maple; well watered. Soil excellent; abundance of timber of all sorts, especially months; and makened
		Nemtayé	34,817	:	"	3	Soil good; very hilly; large quantities of cedar and
		Romieu (part)	9,890		3	3	spines; well watered. Soil excellent; variously timbered and well watered; part of 2nd range mountainous; traversed by Marane
		St. Denis	12,313		»	ä	and Cap Chat road. Soil good; variously timbered and well watered; excellent land in rear ranges covered with birch and
		Tessier	21,863		"	ä	maple. Excellent soil; abundance of timber of all sorts, espe-
		Bedard	:	16,889	×	y,	cially mapie and birch, well watered.
		Biencourt		15,592	3	:	
		Chenier	100	12,123	3	"	
	300	Ouimet		18,707	73	"	
-		Total	496,207	67,254			

- •
.2
e
ಜ
ح
. ~
*
8
-0
5
ĭ
- :
Ξ
GUID
-
75
\cdot
•
כתט
ERS,
-
\Box
П
H
H
Ξ
\Box

							-					
	REMARKS.	Soil inferior, uneven and mountainous; one-tenth cul- tivable, the rest unfit for cultivation; fine timber in some places, not much merchants ble nine or snuce.	white birch, balsam and spruce predominate. In the interior, the soil is inferior, rocky and uneven; some loam and clay lands are to be found in the level spaces on the banks of the rivers, especially around	Ha! Ha! Bay. Soil middling, only half fit for cultivation; the principal woods are pline, spruce, and white birch; there was a large quantity of good timber, but three-	ers of it have been destroyed by fire. the front to the 4th range inclusive, fit form, very good land, mostly cleared; nearly of the township land inferior.	tainous; a little timber, pine and spruce. Soil generally good; rocks and meadows; no timber.	A quarter good land, the rest middling; fine timber.	Soil poor, and generally uneven and mountainous; very	A quarter to long the rest poor; fine woods, a little	Three-quarters good land, the rest poor; timber destroy-	About one-fourth middling and poor, the remainder	Half the land middling and poor, the rest rocky and uneven; timber all destroyed.
Drice	per Acre.	20c.	3	ä	3	3	3	3	=	3	3	3
	County.	Chicoutimi.	2	3	79	×	3	3	3	3	3	"
d in each	Acres surveyed & not open for sale.			:	:	:			:	352		
d and ungrante Township.	Acres surveyed and open for salc.	31,440	22,449	22,741	25,404	2,996	20,202	6,012	32,273	11,406	5,034	16,698
Acres surveyed and ungranted in each Township.	Townships.	Boileau	Bagot	Bourget	Caron	Chicoutimi	Delisle	Falardeau	Harvey	Jonquiere	Kenogami	Laterriere
	Name and Extent of Agency.	LAKE ST. JOHN, Eastern Section.	Comprising all the townships and unsurveyad lands in the	N S	a prolongation of the exterior westerly line of	Delisle, Signay and Caron.		,				
	Agent, Kesidence, Name and Extent and means of communication.	J. O. TREMBLAY.	Co. of Chicoutimi, Comprising the town Steamboat from and unsura	coutimi, and thence by ordinary roads.				-			.7	

SETTLERS' GUIDE.—Continued.

		Acres surveyed and ungranted in each Township.	l and ungrant Township.	ed in each			
Agent, Residence, and means of communication.	Name and Extent of Agency.	Townships.	Acres surveyed & open for sale.	Acres surveyed & not open for sale.	County.	per per Acre.	REMARKS.
J. O. TREMBLAY.	LAKE ST. JOHN,	La Barre	12,196		Chicoutimi	20c.	Three-quarters fit for cultivation, the rest mountainous
Chicoutimi,	rastern section.	Mesy	10,731	:	"	"	and sterile; a fittle pine timetr. High shiddling land, the rest mountainous and sterile;
Co. of Calcourant.	(Continued)	La Brosse	41,315		3	ÿ	About one-tenth fit for cultivation, the rest mountainous
		Otis	33,624	:	*	3	and sectife; very little pine. Half middling land, the rest mountainous and sterile;
		Perigny	15,512		3	"	Well interest blue, being and spine. Half middling land, the rest mountainous and sterile;
		St. Jean	9,045	:	3	33	One-fourth middling land, the rest sterile and moun-
		Signay	2,408	:	3	"	Good land, a little swampy; good timber, pine, spruce
		St Germain	19,643	:	77	3	one-tenth fit for cultivation, the rest mountainous and charles a little wing timber
		Simard	29,105	:	3	3	One-hold good land, the rest poor; timber nearly all
		Tremblay	15,492		3	3	One-half good land, the rest poor; timber nearly all destroyed
		Villages	630		3		
100		Total	386,356	352	_		

_	
	3
0	₹
Continued	٠
- 2	٠,
~	5
~	٩,
4	٥
-	3
-	5
C	۱
Š	_
Ć.	٦
•	•
1	
	ŀ.
	r
	١.
-	:
T+	3
-	٦
_	١
_	4
-	7
_	-
-	ď
SC, CITTDE	_
	_
71	٠
_	J
_	-
•	
71	٦
•	4
^	,
-	-
	-
- 1	
	7
	п
_	٦
-	4
	4
-	ĸ
-	4
>	
	в
	7
CETT FRO	
•	4

;		Acres surveyed and ungranted in each Township.	d and ungrant Township.	ed in each			
Agent, Kesidence, Name and E. and means of communication.	Name and Extent of Agency.	Townships.	Acres surveyed and open for sale.	Acres surveyed and not open for sale.	County.	per Acre.	REMARKS.
	LAKE ST. JOHN, Western Section.	Ashuapmouch-	8,383	Obicoutimi.	Ohicoutimi.	20c.	Tolerably good land, partly dry and partly low and moist; timber the same as in Roberval; spruce pre-
N. D. du Lac St. Jean, (Roberval)	Comprising the	Charlevoix	8,644		3	ä	dominating. One half yellow and sandy soil, but fertile and fit for cultivation - the rest hilly and mountainous; springs.
Co. of Chicoutimi.	betchousn,Char-				,		birch, not much pine; a good deal of the timber
In summer,	9			:	z	3	Light sandy soil.
Steamer from Onebec to Hal	chouan, De- menle. Parent	Demeule	6,826		3	ä	Three-quarters good soil; the rest middling and sandy; most of the timber destroyed by fire; what remains
Ha! Bay and	Normandin,	•				:	consists of spruce, birch, etc.; not much pine.
Chicoutimi,	Dablon, Dequen,	Dufferin	10,353	28.274	z - z	: :	Light sandy soll. Good farming land.
roads.	all the unsur-	Metabetchouan	22,346		3	3	One-half good land, fit for cultivation; the rest poor,
In winter, from	veyed lands					,	being hilly and mountainous; maple, birch, soft wood of no importance, spruce in good quantity in
du Lac St. Jean,	of Chicoutimi						rear part of township; iron oreabundant. The want
etc., ordinary roads, via Bay	situate west of the westerly line	Normandin	7,214	35,797	73	3	Soil part clay and part sand, very fertile; timber
St. Paul, Ha!	of the townships		-				as in other townships, more spruce, no white pine. In all these townships there is good ash, red pine,
	D.,		0		:	:	elm, etc.; roads are wanting in the last two townships.
F	longed to the limit of the	rarent	, co, st	:	:	:	Infer-jouinus level, dry and sandy, our jeruie, increases swampy; timber mostly destroyed by fire; spruce, birch, etc.: very little pine; abundance of paints.
	· fanno	Robertel	80%	ţn	3	ä	and ochres. A large nart very fertile and well watered: the rest
		Villages	411				mountainous, tocky and dry; birch, spruce, cedar, ctc.: not much pine; want of roads retards settlement.
		Total	197.314	64.071		-	

-Continued.
GUIDE.
SETTLERS'

•	REMARKS.	Mountainous, partly fit for cultivation; advantageous	Joi numbering.	Generally suitable for farming; timber; limestone.	Generally suitable for farming; timber in the rear part	Generally suitable for farming; timber.	Generally mountainous; good farming land in valleys;	Suitable for cultivation; not much timber.	Suitable for cultivation; not much timber.	Not good for farming; advantageous for lumbering;	Partly fit for cultivation; not much timber.	Good for agriculture and lumbering.	Mountainous; not good for farming; not much timber. Good for agriculture and lumbering; abounds in lime-	Stode of agriculture; not much timber; traversed by	Intercolonial maintay. Fit for cultivation; soil middling; swampy.	
D. Co	per Acre.	20c.	3	3	ä	J	ä	ä	3	3	33	2	2 2	· 8	2	
	County.	Bon'vent're	77	"		y	×	*	33	**	×	. 19	2 2	3	3	
ed in each	Acres surveyed & not open for sale.	:				:			:					6,557		6,557
d and ungrant Township.	Acres surveyed & open for sale.	30,083	23,230	38,198	20,440	53,490	20,980	33,625	14,370	35,902	38,645	31,253	33,300 44,170	26,920	128	444,734
Acres surveyed and ungranted in each Township.	Townships.	Assemetquagan	Carleton	Cox	Hope	Hamilton	Mann	Matapedia	Maria	Milnikek	Nouvelle	New Richmond	Patapedia Port Daniel	Restigouche	New-Carlisle,	Total
	Name and Extent of Agency.	BONAVENTURE.	Comprising all	and unsurveyed	county of Bona-	venturo.										
	Agent, hesidence Name and Extent and means of of Agency.	L, J. RIOPEL.	New Carlisle,	Co. bonaventure.	Quebec to New-	ordinary roads	the Agency.				· · · · · · · · · · · · · · · · · · ·	-	8			

		Acres surveye	d and ungrant Township.	ted in each			
Agent, Residence and means of communication.	Agent, Residence Name and Extent and means of of Agency.	Townships.	Acres fur- veyed & open for sale.	Acres surveyed & not open for sale.	County.	Price per Acre.	вемаркѕ.
George Duberger.	SAGUENAY.	Albert	20,113		Saguenay.	20c.	20c. Mixed soil; rather mountainous.
Murray Bay,	Comprising all	Bergeronnes	25,043	:	ä	3	Good soil with rocky tracts interspersed.
Co. Charlevoix.	and unsurveyed	Calliares	22,496		Charlevoix	ä	Good soil with rocky tracts interspersed.
Quebec to Mur-		Chauveau	16,254		3	3	Good soil, but very rocky.
ray bay, and ordinary roads.	Charlevoix.	DeSales	15,493	:	ä	3	Good soil, but very rocky.
		Escoumains	5,715	:	Saguenay.	3	Tracts of good mixed, sandy and rocky land.
		Iberville	5,316	13,737	2	3	Sone good land, but generally swampy and mountain-
		Saguenay	3,974	:	ä	ä	ous. Out. Out.
		Settrington	2,510	:	Charlevoix	3	cannous. Soil excellent, rocky tracts; the greater part settled.
		Tadousac	13,049	Saguenay.	Saguenay.	3	Detached tracts of good soil; others of sandy and
		Villages	167				locky land.
		Total;	130,130	13,737			,

SETTLERS' GUIDE.—Continued.

:		Acres surveye	d and ungrante Township.	ed in each			
Agent, Residence and means of communication.	Agent, Residence Name and Extent and means of communication.	Townships.	Acres surveyed & open for sale.	Acres surveyed & not open for sale.	County.	Price per Acre.	REMARKS.
Louis Roy.	GASPE, (part.)	Romieu (fart)	5,112	Gaspe	Gaspe	30c.	Good farming land, not recky; a little spruce timber.
Cap Chat, Co. of Gaspe.		Comprising all that part extend. Cap Chating from the	24,873	:	3	20c.	Arable soil; a little hilly, but tolerably good throughout.
Quebec to Metis, thence by or-		Tourelle	15,059	:	7	2	Soil dry in the 1st range, tolerably good in the others; all fit for cultivation.
dinary road to Cap Chat: Mari- time road	gniory of Grande Vallee	Christie	12,514	:	3	2	Mountainous and dry soil; Cap-aux-Renards pretty good.
agency.	towns from the Cloridorme.	Duchesnay	14,997	:	3	3	Very mountainous; soil in some valleys pretty good; inhabitable nearly throughout.
		Taschereau	7,225		z	3	Soil dry and pretty good; very hilly; fine uplands.
		Denoue	5,529	:	3	×	Soil dry, very hilly; the west part, next to the seignory of La Madelaine presty cond: the rest non-
		Total	85,309				or the manuscratte profess good, and rose profess

200

	3						
ent, Residence	Agent, Residence Nama and Fretant	Acres surveye	l and ungrante Township.	ed in each		Price	
and means of communication.	of Agency.	Townshiys.	Acres surveyed & open for sale.	Acres surveyed & not open for sale.	County.	per Acre.	REMARKS.
W. H. ANNETT. Gaspe Basin. St ea m er from Quebec to Gaspe Bas in, thence ordinary roads to different parts of the agency.	Gaspe (part.) Comprising all the townships and unsurveyed lands in the county of Gaspe east of the line separating the Seigniory of La Grande Vallee des Monts from the township of Cloridorme.	Cap Rosier Cloridorme Douglas Fox Gaspe Bay, south Gaspe Bay, north Malbay Newport Perce Sydenham York York York Sydenham Maneau Islands River York Ast. John " St. John " Dartmouth Magdalen Islands Perce Village	5,719 4,580 1,900 73 8,115 9,072 6,017 23,333 43,515 19,161 16,239 5,600 131 3,154 3,154	13,292	Gaspe.	20°C	Mountainous; first range fit for agriculture. Mountainous; first range fit for agriculture. Mountainous; good farming land. Rather inferior. Mountainous; good land along the river on both sides. Good for agriculture. Good for agriculture. Mountainous; land level and of good quality along both sides of the river. The first range middling; the rear ranges suitable for agriculture and lumbering. Mountainous; excellent soil in several ranges. Mountainous in the interior; good land on the Dartmouth and St Lawrence. Partly mountainous; the rest fit for cultivation. Excellent soil.
		Total	166,040	13,292	»	20c.	Good land.

E. E. TACHE,
Assistant-Commissioner.

DEPARTMENT OF CROWN LANDS, Quebec, 30th June, 1879.



