

This is a digital copy of a book that was preserved for generations on library shelves before it was carefully scanned by Google as part of a project to make the world's books discoverable online.

It has survived long enough for the copyright to expire and the book to enter the public domain. A public domain book is one that was never subject to copyright or whose legal copyright term has expired. Whether a book is in the public domain may vary country to country. Public domain books are our gateways to the past, representing a wealth of history, culture and knowledge that's often difficult to discover.

Marks, notations and other marginalia present in the original volume will appear in this file - a reminder of this book's long journey from the publisher to a library and finally to you.

Usage guidelines

Google is proud to partner with libraries to digitize public domain materials and make them widely accessible. Public domain books belong to the public and we are merely their custodians. Nevertheless, this work is expensive, so in order to keep providing this resource, we have taken steps to prevent abuse by commercial parties, including placing technical restrictions on automated querying.

We also ask that you:


- + *Make non-commercial use of the files* We designed Google Book Search for use by individuals, and we request that you use these files for personal, non-commercial purposes.
- + Refrain from automated querying Do not send automated queries of any sort to Google's system: If you are conducting research on machine translation, optical character recognition or other areas where access to a large amount of text is helpful, please contact us. We encourage the use of public domain materials for these purposes and may be able to help.
- + *Maintain attribution* The Google "watermark" you see on each file is essential for informing people about this project and helping them find additional materials through Google Book Search. Please do not remove it.
- + *Keep it legal* Whatever your use, remember that you are responsible for ensuring that what you are doing is legal. Do not assume that just because we believe a book is in the public domain for users in the United States, that the work is also in the public domain for users in other countries. Whether a book is still in copyright varies from country to country, and we can't offer guidance on whether any specific use of any specific book is allowed. Please do not assume that a book's appearance in Google Book Search means it can be used in any manner anywhere in the world. Copyright infringement liability can be quite severe.

About Google Book Search

Google's mission is to organize the world's information and to make it universally accessible and useful. Google Book Search helps readers discover the world's books while helping authors and publishers reach new audiences. You can search through the full text of this book on the web at http://books.google.com/







• . . • •

.

.

•

. . . .

LIBRARY OF CONGRESS

DIVISION OF BIBLIOGRAPHY

LIST OF BOOKS

(WITH REFERENCES TO PERIODICALS)

ON

SAMOA AND GUAM

COMPILED UNDER THE DIRECTION OF A. P. C. GRIFFIN CHIEF OF DIVISION OF BIBLIOGRAPHY

> WASHINGTON GOVERNMENT PRINTING OFFICE 1901 H

Z4891

NOTE.

The Chairman of the Senate Committee on Pacific Islands and Porto Rico, having requested a report upon the works in this Library upon the islands of Samoa and Guam, the following list was prepared and submitted in manuscript. The committee ordered fifty copies printed for its own use, and the Library edition is reprinted from the one authorized by the committee.

A. P. C. Griffin, Chief of Division of Bibliography.

HERBERT PUTNAM,

Librarian of Congress.

WASHINGTON, D. C., November 18, 1901.



LIST OF BOOKS ON SAMOA.

Adams, Emma H. Jottings from the Pacific. Life and incidents in the Fijian and Samoan islands.

Pacific press publishing co., Oakland, Cal., [1890]. 160 pp. Frontispiece. Illustrations. 12°. (Young People's library).

Alexander, James M. The islands of the Pacific. From the old to the new. A compendious sketch of missions in the Pacific. American tract society, New York, 1895. 515 pp. Plates. 8°. Samoa, pp. 274-305.

The Annual Register: a review of public events at home and V abroad. . . .

London, R. & J. Dodsley, etc., 1876-1900. 8° .

German interests in Samoa, (1879), pp. 169-170; (1885), pp. 407-408; Difficulties in Samoa (1886), pp. 507-508; (1887), pp. 386-387; (1888), pp. 438-439; The hurricane, restoration of King Malietooa, etc., (1889), pp. 474-476; Further disturbances, (1890), pp. 455-456; Baron Sennft von Pilsboch, president of the Municipal Council of Samoa, (1891), p. 436; General conditions, (1892), p. 383; Outbreak, etc., (1893), p. 500; (1894), p. 411, pt. 2, pp. 15, 50, 56; Award of the Samoan Land Commission, etc., (1895), pp. 414-415; General conditions, (1896), p. 418; Death of King Malietooa and renewal of anarchy, (1898), p. 392; Civil war, agreement between the powers, etc., (1899), pp. 286-289, 415-416; pt. 2, pp. 1, 16, 17, 20, 24, 33, 43, 67, 72, 74; German flag hoisted at Apia, (1900), p. 460, pt. 2, p. 7; United States ratifies treaty, (1900), p. 419, pt. 2, pp. 2, 6.

Appletons' Annual Cyclopaedia and Register of important events. . .

New York: D. Appleton & Company, 1879-1900. Illustrations. Plates. Portraits. Maps. 8°.

German interests in Samoa, new series, vol. 4, (1879), p. 442; Difficulties in Samoa, new series, vol. 11, (1886), pp. 792-795; new series, vol 12, (1887), pp. 728-732; new series, vol. 13, (1888), pp. 730-735; Samoan question in Congress, new series, vol. 14, (1889), pp. 218-221; Statistics, the Samoan question, naval catastrophe, restoration of Malietoa, new series, vol. 14, (1889), pp. 756-759; General considerations, new series, vol. 15, (1890), p. 769; new series, vol. 18, (1893), pp. 683-685; Rebellion of Tamasese; new series, vol. 19, (1894), pp. 710-711; Statistics, third series, vol. 3, (1898), p. 690; Provisional government, the joint commission, division of Samoa between Germany and the United States, text of the convention, etc., third series, vol. 4, (1899), pp. 766-771; The German islands, etc., third series, vol. 5, (1900), pp. 642-643.

Ballou, Maturin M. Under the southern cross, or travels in Australia, Tasmania, New Zealand, Samoa, and other Pacific islands.

Boston: Ticknor & co., 1888. xi, (1), 405 pp. 12°.

- Bancroft, Hubert Howe. The new Pacific.
 - New York: The Bancroft co., 1900. iv, (2), 738 pp. Frontispiece. 8°.
 Samoa, pp. 3, 510, 543-544, 552.
- Baquet, A. Les îles Samoa.

In Société Royale de géographie d'Anvers. Bulletin, vol. 15, 1890-91, pp. 287-336, 380-409.

- Bastian, Adolf. Einiges aus Samoa und anderen Inseln der Südsee. Mit ethnographischen Anmerkungen zur Colonialgeschichte. Berlin: F. Dümmler, 1889. iv, 107 pp. 8°.
- Inselgruppen in Oceanien Reiseergebnisse und Studien. Mit drei Tafeln.
 Berlin: Ferd. Dummlers Verlags-buchhandlung, 1883, xxii,

Bertin: Ferd. Dummters Vertags-ouchhandlung, 1883, xxii, (2), 282 pp. Plutes. 8°. Samoa, pp. 42-58.

Becke, George Louis. Wild life in southern seas.

New Amsterdam book company, New York. London: T. Fisher Unwin. 1898. viii, 369 pp. 85.
Old Samoan days, pp. 172-211.

- Beltrán y Rózpide, R. Islas Tongas y Samoa.

 In Sociedad geográfica de Madrid. Boletín, vol. 13, (Sept., 1882),pp.
 153–191.
- Blin, Charles. Voyage en Oceanie.

 Le Mans: Leguicheux-Gallienne, 1881, (2), 300 pp. Folded

 map. 12°.

 L'archipel Samoan, pp. 248-259.
- Boisse, E. Les îles Samoa, Nukonono, Fakaafo, Wallis et Hoorm.

 In Société de Géographie. Bulletin, 6e série, vol. 10 (October, 1875),

 pp. 428-439.
- Bougainville, Louis Antoine, Comte de. Voyage autour du monde, par la frégate du roi La Boudeuse et la flûte l'Étoile; en 1766, 1767, 1768, & 1769. 2e éd. augmentée.

Paris: Saillant & Nyon, M.DCC.LXII. 2 vols. Plates. Folded maps and plans. 12°.

Bougainville discovered and named the Navigators' islands. See vol. 2, pp. 123-132.

- Bougainville, Louis Antoine, Comte de. A voyage round the world. Performed in the years 1766, 1767, 1768, and 1769. By Lewis de Bougainville. Translated from the French by John Reinhold Forster.
 - London, printed for J. Nourse . . . and T. Davies . . . MDCCLXII. xxviii, 476 pp. Folded map. 4°. Discovery and naming of the Navigators' islands, pp. 278-284.
- Bridge, Cyprian. Cruises in Melanesia, Micronesia, and Western Polynesia, in 1882, 1883, and 1884, and visits to New Guinea and the Louisiades in 1884 and 1885.

In Royal Geographical Society. Proceedings. New monthly series, vol. 8, (Sept., 1886), pp. 545-567.

- Brigham, William T. An index to the islands of the Pacific ocean: a handbook to the chart on the walls of the Bernice Pauahi Bishop Museum of Polynesian ethnology and natural his-
 - Honolulu, II. I.: Bishop Museum press, 1900. 172 pp. Maps. F° . (B. P. Bishop museum memoirs, vol. 1, no. 2).
 - Brown, George. The Samoan group. In Garran, Andrew. Picturesque atlas of Australasia, vol. 3, pp. 691-695. Sydney, (etc.) 1886. F°.
- U Churchward, William B. My consulate in Samoa. A record of four years' sojourn in the Navigators Islands, with personal experiences of King Malietoa Laupepa, his country, and his men.

London: Richard Bentley & son, 1887. xii, (2), 403 pp. 8°.

- Cooper, H. Stonehewer. Coral lands . With illustrations. London: Richard Bentley & Son, 1880. 2 Vols. Plates. 8. Vol. 2 largely devoted to description of Samoa, with some account of exports and imports, politics, etc. Treaties with Samoa, vol. 2, pp. 354-358. Résumé of exports and imports, Samoa, 1875, p. 359.
- Curtis, William Eleroy. The United States and foreign powers. New York: Chas. Scribner's Sons, 1899. vi, 9-314 pp. 12°. Samoan affairs, pp. 226-227, 289-293.
- Dana, James D. Corals and coral islands.

New York: Dodd & Mead, 1872. 398 pp. Illustrations. Plates. Maps. 8°.

Navigator group, pp. 305, 326, 338.

- Dawson, Edward Walter. The isles of the sea, being an entertaining narrative of a voyage to the Pacific and Indian oceans, and embracing full and authentic accounts of the islands of Polynesia, Micronesia, and Melanesia.
 - Hartford, Conn.: Betts & co., 1886. 698 pp. Plates. Illustrations. 8°.
 - . The Samoan Islands, pp. 425-471.

- Dewar, J. Cumming. Voyage of the Nyanza R. N. Y. C. Being the record of a three years' cruise in a schooner yacht in the Atlantic and Pacific. . . . With a map and illustrations. William Blackwood and sons, Edinburgh and London, 1892. xviii, 466 pp. Frontispiece. Plates. 8°.

 Samoan group, pp. 193-204.
- D'Ewes, J. China, Australia, and the Pacific islands, in the years 1855-56.

 London: Richard Bentley, 1857. (2), 340 pp. Frontispiece.

 Illustrations. Plate. 12°.

 Chapter VI. The Navigator Islands.
- Dolph, Joseph N. Speech [on the Samoan question].

 In Congressional Record, 50th Congress, 2d session, vol. 20, pt. 2,

 Jan. 30, 1889, pp. 1325-1337.
- Du Fief, J. Les îles Samoa.
 In Société royal belge de géographie. Bulletin, v. 13, (May-June, 1889), pp. 347-356.

Paris: Gide et J. Baudry, 1841–1854. 23 vols. 8°. Atlas, 7 vols. F°.

Séjour à Apia, vol. 4, pp. 97-125, 331-342. Illustrative plates in atlas

- Voyage autour du monde. Nouv. éd. revue et corrigée. Paris: Furne et cie., 1853. 2 vols. Plates. 4°. Samoan Islands, vol. 2, pp. 79-90.
- Ehlers, Otto E. Samoa die Perle der Südsee à jour gefasst . . .
 Mit zehn Illustrationen. Fünfte Auflage.
 Berlin: Hermann Paetel, 1900. (2), 195 pp. Frontispiece, (portrait), plates. 8°.
 - Ella, Samuel. The ancient Samoan government.

 In Australasian association for the advancement of science. Proceedings, vol. 6, 1895, pp. 596-603.
 - Settlements of Tahitians and Samoans on Mangareva (Gambier Islands).

In Polynesian Society. Journal, vol. 5 (Dec., 1896), pp. 237-239.

----, translator. The war of Tonga and Samoa and origin of the name Malietoa.

In Polynesian Society. Journal, vol. 8 (Dec., 1899), pp. 231-234.

Erakine, John Elphinstone. Journal of a cruise among the islands of the western Pacific, including the Feejees and others inhabited by the Polynesian races, in Her Majesty's ship Havannah. With maps and plates.

London: Marray, 1853. vi, (2), 488 pp. Illustrations. Folded map. 85.
See pp. 5, 9, 34-112.

Featherman, A. Social history of the races of mankind. Second division: Oceano-Melanesians.

London: Trübner & co., 1888. xxxii, 420 pp. 8°. Samoans, pp. 144-159.

Findlay, Alexander G. A directory for the navigation of the Pacific ocean. . . . Part II. The islands, etc., of the Pacific ocean.

London: Printed for R. II. Laurie, 1851. xxx, 651-1388 pp. 8. Samoa, etc., pp. 898-907.

Finsch, O., and G. Hartlaub. Beitrag zur Fauna Centralpolynesiens.
Ornithologie der Viti-, Samoa- und Tonga-Inseln. . . .
Mit 14 nach der Natur lithographirten und colorirten
Kupfertafeln.

Halle: Druck und Verlag von H. W. Schmidt, 1867. xxxix, (1), 290 pp. 8°.

- Forbes, Litton. The Navigator Islands.

 In Royal Geographical Society. Proceedings, vol. 21, (1877), pp.
- Fornander, Abraham. An account of the Polynesian race, its origin and migrations, and the ancient history of the Hawaiian people to the times of Kamehameha I.

London: Trubner & Co., 1878-1885. 3 vols. 8. (English and foreign philosophical library.)

Vols. 1 and 2 not in Library of Congress, but ordered.

Vol. 3. Comparative vocabulary of the Polynesian and Indo-European languages. . . . With preface by W. D. Alexander.

Fraser, John. Some folk-songs and myths from Samoa.

In Polynesian Society. Journal, vol. 5, (Sept., 1896), pp. 171-183;
vol. 6, (Mar., 1897), pp. 19-36; (June, 1897), pp. 67-76; (Sept., 1897), pp. 107-122;
vol. 7, (Mar., 1898), pp. 15-29;
vol. 9, (Sept., 1900), pp. 125-134.

Fraser, Marie. In Stevenson's Samoa.

London: Smith, Elder & co., 1895. vi, (2), 190 pp. Frontispiece. 12°.

- Dewar, J. Cumming. Voyage of the Nyanza R. N. Y. C. Being the record of a three years' cruise in a schooner yacht in the Atlantic and Pacific. . . . With a map and illustrations. William Blackwood and sons, Edinburgh and London, 1892. xviii, 466 pp. Frontispiece. Plates. 8°.

 Samoan group, pp. 193-204.
- D'Ewes, J. China, Australia, and the Pacific islands, in the years 1855-56.
 - London: Richard Bentley, 1857. (2), 340 pp. Frontispiece.

 Illustrations. Plate. 12°.

 Chapter VI. The Navigator Islands.
- Dolph, Joseph N. Speech [on the Samoan question].

 In Congressional Record, 50th Congress, 2d session, vol. 20, pt. 2,
 Jan. 30, 1889, pp. 1325-1337.
- Du Fief, J. Les îles Samoa.

 In Société royal belge de géographie. Bulletin, v. 13, (May-June, 1889), pp. 347-356.
- Dumont d'Urville, Jules Sebastien César. Voyage au pole sud et dans l'Océanie sur les corvettes l'Astrolabe et la Zéleé . . . pendant les années 1837–1838–1840.
 - Paris: Gide et J. Baudry, 1841–1854. 23 vols. 8°. Atlas. 7 vols. F°.
 - Séjour à Apia, vol. 4, pp. 97-125, 331-342. Illustrative plates in atlas.
- Voyage autour du monde. Nouv. éd. revue et corrigée. Paris: Furne et cie., 1853. 2 vols. Plates. 4°. Samoan Islands, vol. 2, pp. 79-90.
- Ehlers, Otto E. Samoa die Perle der Südsee à jour gefasst . . . Mit zehn Illustrationen. Fünfte Auflage.

 Berlin: Hermann Paetel, 1900. (2), 195 pp. Frontispiece, (portrait), plates. 8°.
 - Ella, Samuel. The ancient Samoan government.

 In Australasian association for the advancement of science. Proceedings, vol. 6, 1895, pp. 596-603.
 - Settlements of Tahitians and Samoans on Mangareva (Gambier Islands).
 - In Polynesian Society. Journal, vol. 5 (Dec., 1896), pp. 237-239.
 - ----, translator. The war of Tonga and Samoa and origin of the name Malietoa.

In Polynesian Society. Journal, vol. 8 (Dec., 1899), pp. 231-234.

Erakine, John Elphinstone. Journal of a cruise among the islands of the western Pacific, including the Feejees and others inhabited by the Polynesian races, in Her Majesty's ship Havannah. With maps and plates.

London: Murray, 1853. vi, (2), 488 pp. Illustrations. Folded map. 85.
See pp. 5, 9, 34-112.

Featherman, A. Social history of the races of mankind. Second division: Oceano-Melanesians.

London: Trübner & co., 1888. xxxii, 420 pp. 8°. Samoans, pp. 144-159.

Findlay, Alexander G. A directory for the navigation of the Pacific ocean. . . . Part II. The islands, etc., of the Pacific ocean.

London: Printed for R. II. Laurie, 1851. xxx, 651-1388 pp. 8°.
Samoa, etc., pp. 898-907.

Finsch, O., and G. Hartlaub. Beitrag zur Fauna Centralpolynesiens.
Ornithologie der Viti-, Samoa- und Tonga-Inseln. . . .
Mit 14 nach der Natur lithographirten und colorirten
Kupfertafeln.

Halle: Druck und Verlag von H. W. Schmidt, 1867. xxxix, (1), 290 pp. 8°.

Forbes, Litton. The Navigator Islands.

In Royal Geographical Society. Proceedings, vol. 21, (1877), pp. 140-148.

Fornander, Abraham. An account of the Polynesian race, its origin and migrations, and the ancient history of the Hawaiian people to the times of Kamehameha I.

London: Trubner & Co., 1878-1885. 3 vols. 8. (English and foreign philosophical library.)

Vols. 1 and 2 not in Library of Congress, but ordered.

Vol. 3. Comparative vocabulary of the Polynesian and Indo-European languages. . . . With preface by W. D. Alexander.

Fraser, John. Some folk-songs and myths from Samoa.

In Polynesian Society. Journal, vol. 5, (Sept., 1896), pp. 171-183;
vol. 6, (Mar., 1897), pp. 19-36; (June, 1897), pp. 67-76; (Sept., 1897), pp. 107-122; vol. 7, (Mar., 1898), pp. 15-29; vol. 9, (Sept., 1900), pp. 125-134.

Fraser, Marie. In Stevenson's Samoa.

London: Smith, Elder & co., 1895. vi, (2), 190 pp. Frontispiece. 12°.

Funk, B. Kurze Anleitung zum Verständniss der samoanischen Sprachen. Grammatik und Vocabularium. . . . Nebst einem Anhange: Meteorologische Notizen. Mit einem Plane von Apia.

Berlin: E. S. Mittler und Sohn, 1893. (6), 82 pp. Map. 12.

Graeffe, Eduard. Samoa oder die Schifferinseln. Abschn. 1—1.

In Museum Godeffroy, Journal, 1873, Heft 1, pp. 48-51; Heft 2, pp. 1-11; 1874, Heft 6, pp. 119-122; 1879, Heft 14, pp. 225-240.

Contents: 1, Topographie von Samoa; 2, Die meteorologischen Erscheinungen in Samoa; 3, Notizen über die geologischen Verhältnisse Samoa's; 4, Die Eingeborenen in Bezug auf Rassencharakter und Krankheiten.

Ueber die Sprache, Sitten und Gebrauche der Samoaner.
 In Geographische Gesellschaft in Hamburg. Mittheilungen, 1887–1888. Heft I, pp. 64-75.
 In Library of the United States Geological Survey.

Great Britain. Admiralty. Pacific Islands, vol. 2. (Central and Eastern groups.) . . . Sailing directions for Fiji, Kermadec, Tonga, Samoa, Union, Phoenix. 2d ed. Compiled from various sources.

London: Printed for the Hydrographic office, Admiralty, 1891. xxvi, 498 pp. Maps. 8°. General remarks, pp. 1-17; Samoa or Navigator islands, pp. 60-80.

Foreign Office. British and Foreign State papers.
 London, 1841-1900. 8°.

This publication comprises the principal documents relating to the political and commercial affairs of nations. The volumes containing documents relating to Samoan affairs are indicated below. For the complete documentary material of the different governments, giving full correspondence and reports of diplomatic agents, the publications of the respective countries must be consulted: The German in the "Stenographischer Berichte d. deutschen Reichstags"; the English in the Parliamentary Sessional Papers (see entries under Great Britain: Parliament); the American in reports on "Foreign relations," published by the Department of State.

- Vol. 33. 1844–45. Commercial regulations made by the principal chiefs of the Samoan or Navigators' Islands. Nov. 5, 1839, pp. 52–54.
- Vol. 70. 1878-79. Treaty of Friendship, &c., between Great Britain and the King and Government (Malo) of Samoa. Signed at Apia, Aug. 28, 1879. pp. 133-135.
 - Vol. 70. 1878-79. Treaty of Friendship between Germany and Samoa. Signed at Apia, Jan. 24, 1879. pp. 241-246.
 - Vol. 70. 1878-79. Convention between Great Britain (Germany, the United States), and the King and Government of Samoa, for the government of the Town and District of Apia. Signed at Apia, Sept. 2, 1879. pp. 294-296.

Great Britain. Foreign Office—Continued.

- Vol. 70, 1878-79. Address of the British, German, and United States' Representatives to the Chiefs and Rulers of the different Districts of Samoa, advising them not to engage in Civil War. Apia, July 2, 1879. pp. 1192-1193.
- Vol. 73. 1881–82. Treaty between Germany and Samoa (Cessation of Civil War; Maintenance of Peace by all the Provinces and Places of Samoa). Apia, Dec. 15, 1879. pp. 1170–1172.
- Vol. 73. 1881-82. Agreement between Germany and Samoa (Appointment of Malietoa Falavoa to be King, and of Malietoa Laupepa to be Regent; Samoan Flag; Government of Samoa; &c.). Apia, Dec. 23, 1879. pp. 1173-1176.
- Vol. 75. 1883–84. Agreement between Germany and Samoa, with reference to Jurisdiction over German subjects in Samoa. Signed at Apia, Nov. 10, 1884. pp. 508–510.
- Vol. 76. 1884–85. Correspondence between Great Britain and Germany, respecting New Guinea, Samoa, &c. 1884, 1885. pp. 778–811.
- Vol. 79. 1887-88. Agreement between Germany and Samoa, respecting Public Works in the late Municipality of Apia, &c. Jan. 24, 1888. pp. 161-163.
- Vol. 79. 1887-88. German Notification of the withdrawal of Germany from the convention of Sept. 2, 1879, respecting the Municipality of Apia, Samoa. Apia, Jan. 18, 1888. p. 665.
- Vol. 79. 1887–88. Notification by King Tamasese of Samoa, respecting the municipality of Apia. Jan. 18, 1888. pp. 665–666.
- Vol. 79. 1887-88. Protocols of Conferences between Great Britain, Germany, and the United States, respecting the affairs of Samoa. Washington, June 25-July 26, 1887. pp. 900-962.
- Vol. 79. 1887-88. Correspondence between Great Britain, Germany, and the United States, respecting the affairs of Samoa. 1885-1888. pp. 963-1053.
- Vol. 79. 1887-88. Samoan law relative to mortgage of land or copra produce. Mulinuu, June 5, 1888. pp. 1028-1029.
- Vol. 79. 1887–88. Proclamation by Tamasese, defining the limits of neutral territory. Samoa, Oct. 9, 1888, p. 1047. Proclamation by Malietoa Mataafa. Oct. 9, 1888. p. 1048.
- Vol. 81. 1888-89. Correspondence between Great Britain, Germany, and the United States, respecting the affairs of Samoa. January-February, 1889. pp. 579-594.
- Vol. 81. 1888-89. Message from the President of the United States, transmitting information respecting affairs in Samoa. Washington, Jan. 15, 1889. pp. 584-586.
- Vol. 81. 1888-89. Message from the President of the United States in relation to affairs in the Samoan Islands. Washington, Jan. 30, 1889. pp. 589-590.
- Vol. 81. 1888-89. Final act of the Conference on the affairs of Samoa. Signed at Berlin, June 14, 1889. pp. 1058-1072.
- Vol. 81. 1888-89. Protocols of Conferences between Great Britain, Germany, and the United States, respecting the affairs of Samoa. Berlin, Apr. 29-June 14, 1889. pp. 1217-1273.
- Vol. 82. 1889-90. Correspondence between Great Britain, Germany, and the United States respecting the affairs of Samoa. 1889. pp. 613-629.

Great Britain. Foreign Office—Continued.

Vol. 82. 1889-90. Proclamation respecting the recognition of Malietoa Laupepa as King of Samoa. Apia, Nov. 8, 1889. p. 628.
Vol. 82. 1889-90. Proclamation recognizing Malietoa as King of Samoa. Apia, Dec. 5, 1889. pp. 628-629.

Vol. 82. 1889-90. German Law respecting Consular Jurisdiction in Samoa. July 6, 1890. pp. 1024-1025.

Vol. 82. 1889-90. German Ordinance respecting Consular Jurisdletion in Samoa. Berlin, Oct. 29, 1890. pp. 1025-1026.

Vol. 82. 1889-90. Assent of King Malietoa of Samoa to the General Act of the Berlin Conference of June 14, 1889. Apia, April 19, 1890. p. 1038.

Vol. 82. 1889-90. Decree of the King of Sweden and Norway, nominating M. Cedercrantz to be Chief Justice in Samoa. Stockholm, Oct. 3, 1890. pp. 1084-1085.

Vol. 85. 1892–93. Correspondence respecting the affairs of Samoa. 1890–93. pp. 880–1049.

Vol. 86. 1893-94. Message from the President of the United States, in response to the Senate resolution of Apr. 6, 1894, transmitting a report from the Secretary of State relative to the Samoan Islands. Washington, May 9, 1894. pp. 1209-1221.

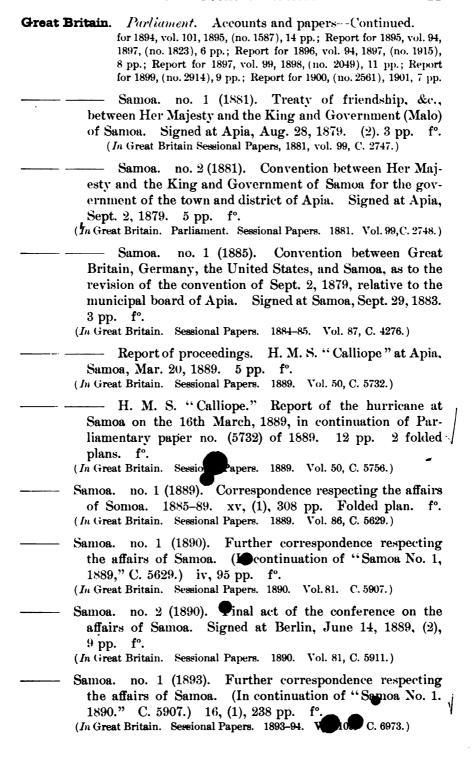
Vol. 86. 1893-94. Message from the President of the United States, in further response to the Senate resolution of Apr. 6, 1894, transmitting a Report from the Secretary of State relative to the Samoan Islands, and copies of correspondence relating thereto. Washington, July 9, 1894. pp. 1221-1222.

Vol. 86. 1893-94. Correspondence between the U. S. Department of State and the British Embassy. pp. 1222-1228.

Vol. 86. 1893-94. Correspondence between the U. S. Department of State and the German Embassy. pp. 1229-1246.

Parliament. Accounts and papers.

Consular reports, etc., from the Navigators' Islands: Extract, dated Samoa, Dec. 31, 1854. Vol. 55, 1854-55, (no. 2006), p. 75; Abstracts for 1858, vol. 65, 1860, (no. 2753), pp. 14-15; Report for 1859, vol. 58, 1862, (no. 3054), p. 98; Report for 1862, vol. 70, 1863, (no. 3222), p. 252; Report for 1863, vol. 61, 1864, (no. 3392), pp. 183-184; Report for 1864, vol. 69, 1866, (no. 3582), pp. 730, 731; Report for 1866, vol. 68, 1867-68, (no. 3953), pp. 171-172; Report for 1868, vol. 64, 1870, (C. 19), pp. 49, 50; Report for 1869, vol. 65, 1871, (C. 343), pp. 156-157; Report for 1870, vol. 66, 1871, (C. 429), p. 915; Report for 1871, vol. 58, 1872, (C. 637), pp. 1179-80; Report on Consular establishments, dated Dec. 22, 1871, vol. 61, 1872, (C. 661), pp. 15-18; Report for 1872, vol. 65, 1873, (C. 828), pp. 923-24; Letter dated Samoa, Aug. 24, 1872, vol. 67, 1873, (C. 799), p. 347; Report for 1873, vol. 67, 1874, (C. 1079), pp. 1403-4; Report for 1874, vol. 76, 1875, (C. 1284), pp. 1257-58; Report for 1875, vol. 76, 1876, (C. 1589), pp. 1424-27; Report for 1878, vol. 73, 1880, (C. 2460), pp. 110-111; Report for 1879, vol. 74, 1880, (C. 2577), pp. 813-15; Report for 1882, vol. 73, 1883, (C. 3631), pp. 796-98; Report for 1883, vol. 80, 1884, (C. 4030), pp. 1052-53; Report for 1890, vol. 88, 1890-91, (no. 831), 3 pp.; Supplementary report for 1890, vol. 88, 1890-91, (no. 885), 2 pp.; Report for 1891, vol. 88, 1892, (no. 1064), 6 pp.; Report for 1892, vol. 98, 1893-94, (no. 1262), 5 pp.; Report



- Great Britain. Samoa. no. 1 (1899). Correspondence respecting the affairs of Samoa. Report of the joint Commission. (2), 24 pp. f°.

 (In Great Britain. Sessional Papers. 1899. C. 9506.)
- Germany. no. 1 (1899). Despatch to Her Majesty's charge d'affaires at Berlin, inclosing copies of the convention and declaration between Great Britain and Germany of November 14, 1899, for the settlement of the Samoan and other questions. 5 pp. f°.

(In Great Britain. Sessional Papers. 1899. Cd. 7.)

- Treaty Series. no. 7. 1900. Convention and declaration between the United Kingdom and Germany for the settlement of the Samoan and other questions.
- ---- Treaty Series. no. 8. 1900. Convention between the United Kingdom, Germany, and the United States of America for the adjustment of questions relating to Samoa.
- ----- Treaty Series. no. 10. 1900. Convention between the United Kingdom, Germany, and the United States of America, relating to the settlement of certain claims in Samoa by arbitration.
- Guillemard, F. H. H. Australasia. Vol. 2. Malaysia and the Pacific archipelagoes. Edited and greatly extended from Dr. A. R. Wallace's "Australasia."
 - London: Edward Stanford, 1894. xvi, 574 pp. Illustrations. Maps. 12°. (Stanford's compendium of geography and travel. New issue.)

The Polynesian race, etc., pp. 487-496; Samoa, pp. 500-507.

- Hale, Horatio. Ethnography and philology.
 - Philadelphia: Printed by C. Sherman, 1846. xii, 666 pp. Charts. Maps. 4°. (United States exploring expedition. vol. 6.)

Ethnography: Polynesia, pp. 4–43; 117–196. Philology: Polynesia, pp. 229–356.

- \mathcal{L} Henderson, John B., jr. American diplomatic questions.
 - New York: The Macmillan Company, 1901. i.e., (1), 529 pp. 8° .

The United States and Samoa, pp. 203-286.

- Herbert, George Robert Charles, earl of Pembroke, and G. H. Kingsley. South Sea bubbles. 5th ed.
 - London: Richard Bentley & Son, 1873. viii, (2), 323 pp. 12°.

Samoa, pp. 198-236. Missionaries, pp. 279-321.

Hertslet, Lewis, and Edward Cecil Hertslet. A complete collection of the treaties and conventions, and reciprocal regulations at present subsisting between Great Britain and foreign powers. . . .

London, 1827, [etc.]. 8°.

Treaty of friendship, etc., between Great Britain and the King and Government (Malo) of Samoa, Aug. 28, 1879, vol. 15, pp. 334-336. Convention between Great Britain and the King and Government of Samoa for the government of the town and district of Apia, Sept. 2, 1879, vol. 15, pp. 336-339.

Convention between Great Britain, etc., and Samoa, for the prolongation of the convention of Sept. 2, 1879, for the government of the town and district of Apia, Sept. 29, 1883. p. 1051.

Declaration between the Governments of Great Britain and the German Empire, relating to the demarcation of the British and German spheres of influence in the Western Pacific, Apr. 6, 1886, vol. 17, pp. 442–443. (Map.)

Final act of the conference between the plenipotentiaries of Great Britain, Germany, and the United States, respecting the affairs of Samoa, June 14, 1889, vol. 18, pp. 1068-1081.

Assent of King Malietoa of Samoa to the general act of the Berlin conference of June 14, 1889, Apia, Apr. 19, 1890, vol. 18, p. 1082.

Detailed regulations for the execution of the Universal Postal Union Convention of July 4, 1891; so far as relate to extraordinary services, rates of postage, division of expenses, and the scope of the union. Signed at Vienna, July 4, 1891, vol. 19, pp. 341-345. (Apia, p. 344.) British order in Council, providing for the exercise of Her Majesty's jurisdiction in the Pacific Islands, Windsor, Mar. 15, 1893, vol. 19, pp. 570-631. (Navigators' Islands, p. 573.) See also "Regulations," vol. 19, p. 631.

Hessler, Karl. Die deutschen Kolonieen. Beschreibung von Land und Leuten unserer auswärtigen Besitzungen. Nach den neuesten und besten Quellen bearbeitet. 5. verm. und verb. Aufl.

> Leipzig: G. Lang, 1900. viii, 238 pp. Illustrations. Map. 8°.

Die Samoa-Inseln, pp. 208-213.

Hood, T. H. Notes of a cruise in H. M. S. "Fawn" in the Western Pacific in the year 1862.

Edinburgh: Edmonston and Douglas, 1863. ix, (3), 268 pp. Frontispiece. Illustrations. Plates. Plan. Folded chart. 8°.

Samoa, etc., pp. 28-145.

Hutton, James. Missionary life in the southern seas.

Henry S. King & Co., London, 1874, xi, (3), 346 pp. Frontispiece. Plates. 12°.

Chapter X. The Samoa, or Navigators' islands.

- **Kotzebue**, Otto von. A new voyage round the world, in the years 1823, 24, 25, and 26.
 - London: Henry Colhurn and Richard Bentley, 1830. 2 vols. Frontispieces (vol. 2, portrait). Maps. 12°.

 The Navigators' islands, vol. 1, pp. 253-287.
- Közle, J. F. G. Neuer Wegzeiger für die deutschen Schutzgebeite in Afrika, der Südsee und Ostasien. Nach den neusten Quellen. . . .
 - Stuttgart: M. Kielmann, 1900. viii, 119, (1), pp. Map. 8². Die Samoa-Inseln, pp. 95-106.
- Kramer, Augustin. Die Samoa-Inseln. Entwurf einer Monographie mit besonderer Berücksichtigung Deutsch-Samoas. Herausgegeben mit Unterstützung der Kolonialabteilung des Auswartigen Amts. 1 te, 2 te Lief.
 - Stuttgart: E. Schweizerbartsche Verlagsbuchhandlung (E. Naegele), 1901. 240 pp. Illustrations in the text. Plates. Maps. 4°.
 - ---- Ueber den Bau der Korallenriffe und die Planktonvertheilung an den Samoanischen Küsten, nebst vergleichenden Bemerkungen und einem Anhang: Ueber den Palolowurm von A. Collin.
 - Kiel: Lipsius & Tischer, 1897. xi, 174 pp. Illustrations. Map. 8°.
 - Not in Library of Congress. Has been ordered.
 - Kurze, G. Samoa. Das Land, die Leute und die Mission.

 Berlin: M. Warneck, 1899. v, 108 pp. 85.

 Not in Library of Congress. Has been ordered.
- La Pérouse, J. F. G. de. A voyage round the world in the years 1785, 1786, 1787, and 1788. . . . Translated from the French.
 - London: Printed for J. Johnson, 1798. 3 vols. Plates.

 Maps. Tables. 8°.

 Navigators' islands, vol. 3, pp. 58-127.
 - Lesson, A. Les Polynésiens leur origine, leurs migrations, leur language. Ouvrage rédigé d'après le manuscrit de l'auteur par Ludovic Martinet, membre de la Société d'anthropologie.
 - Paris: Ernest Leroux, 1880–1884. 4 vols. Folded map. 8. Recherche du pays d'origine des Samoans et des Tongans, vol. 2, pp. 371–546. Alphabet, vol. 3, p. 209.
 - McLennan, John Ferguson. Studies in ancient history. The second series. Comprising an inquiry into the origin of exogamy.
 - London: Macmillan and co., 1896. xiv, (2), 605 pp. 8°. Chapter XII. The Samoa or Navigators' islands.

- Marques, A. Notes pour servir à une monographie des îles Samoa.

 [Conférence faite devant la Société de Géographie de Lisbonne, 5 février, 1889.] 158 pp. Folded map.

 In Sociedad de geographia de Lisboa. Boletim, 8a ser., nos. 1, 2.
- Meade, Herbert. A ride through the disturbed districts of New Zealand; together with some account of the South Sea islands.
 - London: John Murray, 1870. x, (2), 375 pp. Illustrations. Colored plates. Maps. 8.. Tutuila, pp. 182–195; Upolu, pp. 195–202.
- Monfat, A. Les Samoa; ou archipel des Navigateurs. Étude historique et religieuse.
 - Lyon: E. Vitte, 1890. wv, (1), 414 pp. Plates (woodcuts).

 Map. 8.
- Morris, Henry C. The history of colonization from the earliest times to the present day.
 - New York: The Macmillan Company, 1900. 2 vols. 8. Vol. 2, pp. 294-298. "The Germans in Samoa," etc.
- Mulligan, James H. Samoa: government, commerce, products, and people.

 In United States. Consular reports. vol. 51, no. 191, (Aug., 1896), pp. 656-748. (54th Congress, 1st session, House doc. no. 377, part 4.)
- Murray, A. W. Forty years' mission work in Polynesia and New Guinea, from 1835 to 1875.
 - London: James Nisbet & co., 1876. xvi, 505 pp. Plates.

 Maps. Folded table. 8°.

 Largely devoted to Samoa.
- ----- Missions in Western Polynesia: being historical sketches of these missions, from their commencement in 1839 to the present time.
 - London: John Snow, 1863. xi, (1), 489 pp. Plates. Map. 8°. The Samoan mission, pp. 450-468.
- New South Wales. Legislative assembly. Intercolonial convention, 1883.

See Powell. J.; also, Seed, William.

Newell, J. E., editor. The legend of the coming of Nareau from Samoa to Tarawa, and his return to Samoa.

In Polynesian Society. Journal, vol. 4, (Dec., 1895), pp. 231-235.

- ——Notes on Rev. J. B. Stair's paper on "Early Samoan voyages and settlement."
 - In Polynesian Society. Journal, vol. 4, (Dec., 1895), pp. 238-240.

Nicholas, Henry, translator. Genealogies and historical notes from Rarotonga.

In Polynesian Society. Journal, vol. 1, (Apr., 1892), pp. 20-29; (July, 1892), 65-75; vol. 2, (Dec., 1893), pp. 271-279.

Nightingale, Thomas. Oceanic sketches. . . . With a botanical appendix by Dr. Hooker, of Glasgow.

London: James Cochrane and co., 1835. x, (2), 132 pp. Frontispiece, (portrait). Plates. 12°.

Chapter VI. Samoa, etc.

- Obermüller, Julius. Samoa. Zur Geschichte der deutschen Colonien in der Süd-See mit besonderer Rücksicht auf die Kämpfe um dieselben und die Ereignisse von 1888-1889. Mit Abbildungen und einem Kärtchen des Hafens von Apia. Leipzig: Edward Heinrich Mayer, [1889]. viii, 79, (1), pp. Colored chart. 12°.
- Pétin, H. Les États-Unis et la doctrine de Monroe.

 Paris: 1. Rousseau, 1900. (2), 452 pp. 8°.

 Pp. 375-391: "La nouvelle politique des États-Unis, Samoa."
- Phillips, Charles. Samoa past and present: a narrative of missionary work in the South Seas.

London: J. Snow & co., [1890]. 96 pp. 8°.
Not in Library of Congress. Has been ordered.

- Powell, J. Navigators Islands.
 - In Victoria. Parliament. Australasian convention, 1883. Report of the proceedings of the convention . . . to consider the subjects of the annexation of neighboring islands and the federation of Australasia, pp. 84-85. Melbourne, 1884. F°.
 - Same article is also to be found in the report of the Intercolonial convention of 1883, printed in the Votes of and proceedings of the legislative assembly of New South Wales, 1883–84, vol. 9, pp. 95–96.
- Powell, T. A Samoan tradition of creation and the deluge.

 In Victoria Institute. Transactions, vol. 20, (1886-87), pp. 145-147.
- Pratt, George. A Samoan dictionary: English and Samoan, and Samoan and English; with a short grammar of the Samoan dialect.

Samoa: London missionary society's press. 1862. 223 pp. 8°.

- A grammar and dictionary of the Samoan language . . . 2d ed. Edited by S. J. Whitnee.
 - London: Trübner & co., 1878. vi, (2), 379 pp. 12.
- ———, translator. The Samoan story of creation. A "Tala."

 In Polynesian Society. Journal, vol. 1, (Oct., 1892), pp. 164-189.

- Pratt, George and Powell, T. Some folk-songs and myths from Samoa
 . . . With an introduction and notes by John Fraser.
 In Royal Society of New South Wales. Journal and proceedings, vol. 24, (1890), pp. 195-217; vol. 25, (1891), pp. 70-86; 96-146; 241-286; vol. 26, (1892), pp. 264-301; vol. 29, (1895), pp. 366-393.
- Pritchard, W. J. Notes on the physical and psychological condition of the inhabitants of Viti, Tonga, and Samoa.

 In Anthropological Society of London. Journal, vol. 3, (1865), pp. exlvi-clx.
- Polynesian reminiscences; or, life in the South Pacific islands
 . . . Preface by Dr. Seemann. With illustrations.

 London: Chapman & Hall, 1866. xii, 428 pp. Frontispiece. Plates. 8°.
 Samoa, the Samoans, etc., pp. 50-208, 376-428.
- Prout, Ebenezer. Memoirs of the life of the Rev. John Williams, missionary to Polynesia . . . 1st American ed.

 New York: M. W. Dodd. Andover: Allen, Morrill and Wardwell, 1843. viii, 416 pp. Frontispiece, (portrait), Plate. 12°.

 Abridged edition, Philadelphia, 1844.
- Quatrofages, A. de. Les Polynésiens et leurs migrations.

 Paris: A. Bertram. [1864.] (2), 199, (1) pp. 4°.
- Randolph, Carman F. The law and policy of annexation . . .

 Longmans, Green & Co., London and Bombay, 1901. xi,
 (1), 226 pp. 8°.

 Protectorate over the Samoan group, pp. 155, 157.
- Ratzel, Friedrich. The history of mankind . . . Translated from the second German edition by A. J. Butler, with introduction by E. B. Tylor.
 - London: Macmillan & Co., 1896–1898. 3 vols. Illustrations. Colored plates. Maps. 8°.
 - Samoa group, or Navigator Islands, vol. 1, pp. 124, 125, 166, 174, 190, 195–197, 199, 201, 238, 240, 253, 254, 261, 266, 270, 283, 290, 291, 296, 297, 304, 306, 311–322.
- Reclus, Jean Jacques Élisée. The earth and its inhabitants. The universal geography . . . Edited by A. H. Keane, . . . Vol. 14. Australasia. Illustrated by numerous engravings and maps.
 - London: J. S. Virtue & co., [1890]. vii, (1), 512 pp. Plates.

 Maps. 4⁵.

Samoa, pp. 470, 471, 474, 478, 481, 483-485.

6505--01---2

- Reeves, Edward. Brown men and women, or the South Sea islands in 1895 and 1896. With sixty illustrations and a map.
 - London: Swan Sonnenschein & co., 1898. vi, (2), 294 pp. incl. plates. Folded map. 8°.
 Samoa, pp. 141-167.
- Rieman, George B. Papalangee; or, Uncle Sam in Samoa. . . . [Oakland: Butler & Stilwell, 1874.] 43 pp. 8°.
- Rothschönberg, Otto. Samoa deutsch! Geographische Beschreibung und historischer Abriss der Beziehungen Deutschlands zu denselben.
 - Leipzig: (). Gracklauer, 1899. 30 pp. 8°.
 Not in Library of Congress. Has been ordered.
- Russell, M. Polynesia: or, an historical account of the principal islands in the South Sea, . . . With a map and vignette. 3d ed.
 - Edinburgh: Oliver & Boyd etc., 1845. 440 pp. 16°. Navigators' islands, pp. 267-278.
- Samoan affairs. [Collection of Congressional documents, Washington, 1874–1895]. 17 v. in 2. 8°.
- **Schanz**, Moritz. Australien und die Südsee an der Jahrhundertwende. Kolonialstudien . . .
 - Berlin: W. Süsserott, 1901. (4), 325 pp. Plates. Portrait. 8° .

Samoa, pp. 209-259.

- **Schmidt**, Rochus. Deutschlands Kolonien ihre Gestaltung, Entwickelung und Hilfsquellen.
 - Berlin: Verlag des Vereins der Bücherfreunde, [1895]. 2 vols. Illustrations. Folded maps. 12°. Die Samoa-Inseln, vol. 2, pp. 413–429.
- Seed, William. The Navigators group.
 - In Victoria. Parliament. Australasian convention, 1883. Report of the proceedings of the convention... to consider the subjects of the annexation of neighbouring islands and the federation of Australasia, pp. 96-102. Melbourne, 1881. F°.
 - Same article also to be found in the report of the Intercolonial convention of 1883, printed in the Votes and proceedings of the legislative assembly of New South Wales, 1883-84, vol. 9, pp. 106-113. Mr. Seed's report also contains that by Captain Wakeman on the harbor at Tutuila.
- Sherman, John. The condition of affairs in Samoa.
 - In Congressional record, 50th Congress, 2d session, vol. 20, pt. 2, Jan. 29, 1889, pp. 1283-1291; Jan. 30, 1889, pp. 1372, 1374.

- Shipley, Conway. Sketches in the Pacific. The South Sea islands. London: T. McLean, 1851. (6), 35, (1), pp. Plates. Facsimiles. F° .
 - Samoa, or the Navigator islands, pp. 19-25. Three plates accompanying.
- Shoemaker, Michael Myers. Islands of the southern seas. Hawaii, Samoa, New Zealand, Tasmania, Australia, and Java. Illustrated.
 - G. P. Putnam's Sons, New York and London, 1898. xiv, (2), 277 pp. Plates. Folded map. 8°.
- **Slocum**, Joshua. Sailing alone around the world . . . Illustrated by Thomas Fogarty and George Varian.
 - New York: The Century co., 1900. xvi, (2), 294 pp. Frontispiece. Illustrations. 8° Samoa, etc., pp. 150-167.
- Stair, John B. Early Samoan voyages and settlements.

 In Australasian association for the advancement of science. Proceedings, vol. 6, 1895, pp. 612-619.
- Flotsam and jetsam from the Great Ocean; or, summary of early Samoan voyages and settlement. With supplementary notes and comments.
 - In Polynesian Society. Journal, vol. 4, (June, 1895), pp. 99-131.
- Jottings on the mythology and spirit-lore of old Samoa.

 In Polynesian Society. Journal, vol. 5, (Mar., 1896), pp. 33-57.
- The names and movements of the heavenly bodies, as looked at from a Samoan point of view.

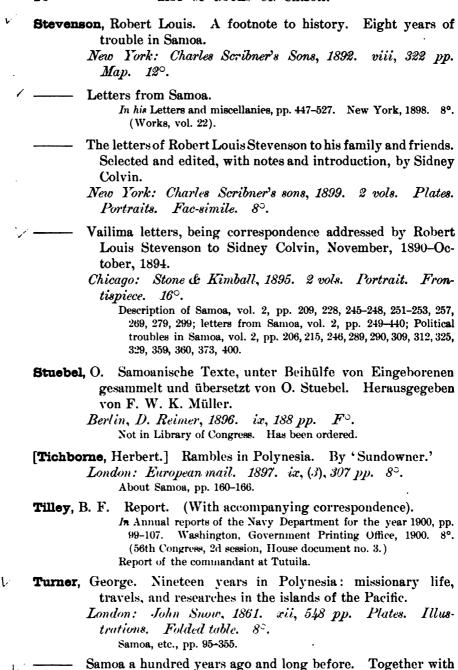
 In Polynesian Society. Journal, vol. 7, (Mar., 1898), pp. 48-49.
- Old Samoa or flotsam and jetsam from the Pacific ocean.
 With an introduction by the Bishop of Ballarat.
 - [London]: The Religious tract society, 1897. 296 pp. incl. map and plates. Illustrations. 12°.
- Pālolo, a sea-worm eaten by the Samoans.

 In Polynesian Society. Journal, vol. 6, (Sept., 1897), pp. 141-144.
- Samoa: Whence peopled?

 In Polynesian Society. Journal, vol. 4, (Mar., 1895), pp. 47-58.
- The Statesman's year-book. Statistical and historical annual of the states of the world for the year 1900. Edited by J. Scott Keltie . . . with the assistance of I. P. A. Renwick.

 London: Macmillan & co., 1900. xxxvi, 1280 pp. Folded maps. 12°.

Samoa: American interests, pp. 1200-1201; German interests, pp. 626-627.



notes on the cults and customs of twenty-three other islands

London: Macmillan & co., 1884. vvi, (2), 395 pp. Plates.

in the Pacific. With a preface by E. B. Tylor.

Maps. 12°.

Tyler, Charles Marion. The island world of the Pacific ocean.

San Francisco, Cal.: Samuel Carson & co., 1887. 337 pp.

Plates. Map. 8°.

Samoa, pp. 54-62.

United States. President. A compilation of the messages and papers of the presidents, 1789-1897. Published by authority of Congress, by James D. Richardson, . . .

Washington: Government printing office, 1896–1899. 10 vols.
Illustrations. Portraits. 8°.

Affairs of the Samoan islands, and the policy of the United States regarding them, discussed by President Grant, vol. 7, pp. 162, 168, 203, 361, 428. Discussed by President Hayes: vol. 7, pp. 469, 481, 497, 570, 611. Discussed by President Cleveland: vol. 8, pp. 503, 612, 804, 805, 806, 812, vol. 9, pp. 439, 531, 532, 635. Discussed by President Harrison: vol. 9, pp. 34, 44, 45, 110. Discussed by President McKinley: vol. 10, p. 189.

Congress. The statutes at large of the United States of America, from December, 1899, to March, 1901, and recent treaties, conventions, executive proclamations, and the concurrent resolutions of the two houses of Congress . . . vol. 31.

Washington: Government printing office, 1901. 1 (2), 2167

pp. 4.

Convention between the United States of America, Germany, and Great Britain, relating to the settlement of certain claims in Samoa by arbitration, Nov. 7, 1899, pp. 1875–1877.

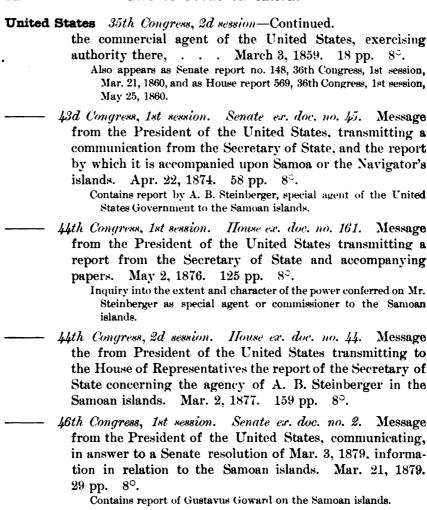
Convention between the United States, Germany, and Great Britain to adjust amicably the questions between the three Governments in respect to the Samoan group of islands, Dec. 2, 1899, pp. 1878–1880.

Senate. Committee on foreign relations. Compilation of treaties in force.

Washington: Government printing office, 1899. aviii, 779 pp. 8°.

Samoan islands. Treaty of friendship and commerce, Jan. 17, 1878, pp. 551-552 (from "Treaties and Conventions", 1889, p, 972). General act for neutrality and autonomous government of the Samoan islands, pp. 553-566. (Agreement between the United States, Germany, and Great Britain, June 14, 1889; from U. S. Statutes, vol. 26, p. 1497.)

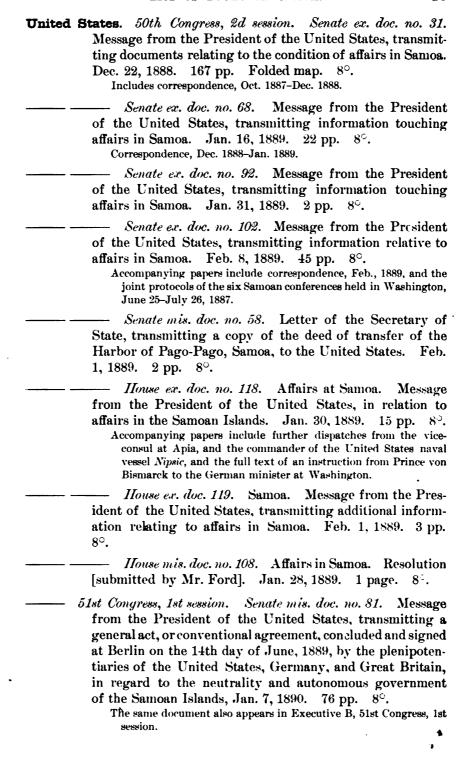
Van Camp and Virginius P. Chapin. Report no. 212. Aaron Van Camp and Virginius P. Chapin. Report [of] the committee on claims, to whom was referred the memorial of A. Van Camp and V. P. Chapin, asking compensation for property of which they allege they have been deprived, at Apia, in the Navigators' islands, by the wrongful acts of

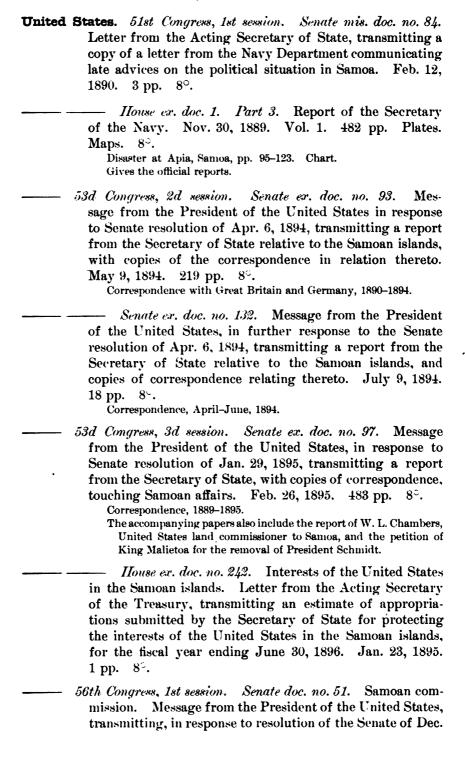


- 50th Congress, 1st session. House ex. doc. no. 238. American

rights in Samoa. Message from the President of the United States, with inclosures, in response to the resolution of the House of Representatives in relation to affairs in Samoa. Apr. 2, 1888. 311 pp. Folded maps. 8°.

Contents include: Treaty between the United States and Samoa, concluded Jan. 17, 1878; Treaty between Germany and Samoa, concluded Jan. 24, 1879; Treaty between Great Britain and Samoa, concluded Aug. 28, 1879; Municipality Convention, concluded Sept. 2, 1879; Declaration relative to British and German possessions in the West Pacific Ocean, signed Apr. 6, 1886; Appendix A, Report of George H. Bates, special agent of the Department of State to Samoa; Appendix B, report of Consul-General Travera, German special commissioner, concerning affairs in Samoa; Appendix C, Report of J. B. Thurston, British Commissioner, on the condition of the Samoan islands.





United States. 56th Congress, 1st session—Continued.

15, 1899, a report from the Secretary of State, inclosing report made by Hon. Bartlett Tripp, the member of the Samoan Commission on behalf of the United States of America. Dec. 20, 1899. 18 pp. 8°.

— Senate doc. no. 157. Message from the President of the United States, transmitting a convention, signed at Washington, Dec. 2, 1899, between the United States, Germany, and Great Britain, to adjust amicably the questions between the three governments in respect to the Samoan group of islands. (Message dated Dec. 6, 1899.) 3 pp. 8°. This document originally appeared as Senate, Executive C.

56th Congress, 2d session. House doc. no. 3. Annual reports of the Navy Department for the year 1900. Report of the Secretary of the Navy. Miscellaneous reports. 1258 pp. Plates. Maps. Plans. 8°.

Tutuila, Samoa, etc.: Report of the Secretary of the Navy, pp. 18, 24; Report of the Assistant Secretary of the Navy, pp. 68, 69; Report of Commander B. F. Tilley, U. S. N., pp. 99, 100; Correspondence accompanying report, pp. 100-107; Report of Bureau of Yards and Docks, p. 205; Report of Bureau of Equipments, pp. 282, 292.

Bureau of foreign commerce. Commercial relations of the United States with foreign countries . . . Washington, 1857-1900. 4° and 8°.

SAMOAN ISLANDS, ETC.

1856, pp. 392, 393. (34th Congress, 3d sess. House ex. doc. no. 60)

1857, pp. 203, 204; 456, 457. (35th Congress, 1st sess. House ex. doc. no. 17).

1862, pt. 1, p. 607; pt. 2, no. 246. (37th Congress, 3d sess. House ex. doc. no. 63).

1863, pp. 555, 858. (38th Congress, 1st sess. House ex. doc. no. 41).

1864, p. 691. (38th Congress, 2d sess. House ex. doc. no. 60).

1865, pp. 513-516, 770. (39th Congress, 1st sess. House ex. doc. no. 56).

1866, pp. 546-547, 810. (39th Congress, 2d sess. House ex. doc. no. 81).

1867, pp. 720-721. (40th Congress, 2d sess. House ex. doc. no. 180).

1868, pp. 638-639. (40th Congress, 3d sess. House ex. doc. no. 87).

1870, pp. 444-446. (41st Congress, 3d sess. House ex. doc. no. 93).

1872, p. 708. (42d Congress, 3d sess. House ex. doc. no. 160).

1873, pp. 879-880. (43d Congress, 1st sess. House ex. doc. no. 143).

1874, p. 886. (43d Congress, 2d sess. House ex. doc. no. 157).

1875, pp. 1158-1165. (44th Congress, 1st sess. House ex. doc. no. 166).

United States. Bureau of foreign commerce—Continued. 1878, pp. 1029-1032. (45th Congress, 3d sess. House ex. doc. no. 108). 1892-83, pp. 848-852. (48th Congress, 1st sess. House ex. doc. no. 176, pt. 2). 1884-85. Pt. 1, pp. 575-582. (49th Congress, 1st sess. House ex. doc. no. 253). 1892-93, p. 304. (53d Congress, 2d sess. House ex. doc. no. 83). 1894-95, vol. 2, pp. 630-634. (54th Congress, 1st sess. House doc. no. 186, pt. 2). 1896, vol. 1, pp. 1019-1022. Vol. 2, Appendix, pp. 639-644. (54th Congress, 2d sess. House doc. no. 323, pts. 1 and 2). 1896-97, vol. 1, pp. 206, 1254-1256. (55th Congress, 2d sess. House doc. no. 483, pt. 1). 1898, vol. 1, p. 153; pp. 1228-1231. (55th Congress, 3d sess. House doc. no. 266, pt. 1). 1899, vol. 1, pp. 151-152, 1066-1070. (56th Congress, 1st sess. House doc. no. 481, pt. 1). 1900, vol. 1, pp. 212, 1202. (56th Congress, 2d sess. House doc. no. 380). Special consular reports Washington: Government printing office, 1899-1900. 8°. (Continues set issued by the Bureau of statistics.) 1899. Samoa duties, taxes, and licenses. (Extract from Berlin act, proclaimed May 21, 1890). Vol. 16, pt. 3, pp. 641-642. 1900. Paper trade. Samoa. L. W. Osborn. Jan. 23, 1899. Vol. 19, p. 448. 1900. Foreign markets for American coal. Samoa. Vol. 21, pt. 1, р. 303. Bureau of statistics. treasury department. Monthly summary of commerce and finance . . . Feb. 1899. 1745-2014 pp. Folded table. 4°. (House Doc. no. 573, pt. 8, 55th Congress, 2d sess.). The Samoan islands, their area, population, form of government and commerce, and the relation of the United States thereto, pp. 2005-2014. - Monthly summary of commerce and finance... Nov. 1899. 1244-1561 pp. 4°. (House Doc. no. 15, pt. 5, 56th Congress, 1st sess.). Cuba, Puerto Rico, the Hawaiian, Philippine, and Samoan islands, pp. 1253-1399. Bureau of statistics. Department of state. Special consular Washington: Government printing office, reports . . . *1890–1897.* 8°. 1889. Samoa. Cultivation of tropical fruits. Report by W. Blacklock, Dec. 6, 1889. Vol. 1, p. 936. 1894. Extension of markets for American flour. Report by W. Blacklock, Apr. 24, 1894. Vol. 10, p. 513. 1894. American lumber in foreign markets—Samoa—with list of Samoan woods. Apr. 24, 1893. Vol. 2, pp. 216-217.

(For continuation see U. S. Bureau of foreign commerce).

United States. Department of state. Papers relating to the foreign relations of the United States . . .

Washington: Government printing office, 1878-1901. 82.

- 1878. Attack upon the United States consulate, at Apia, Sept. 21, 1877, pp. 165-166.
- 1879. Text of German treaty with Samoa, signed Jan. 24, 1879, pp. 381-383. Debate in the Reichstag upon the treaty, pp. 388-392, 397.
- 1887. Treaty of political confederation between Samoa and Hawaii, Feb. 17, 1887, pp. 569-570.
- 1888. Affairs in Samoa, pp. 574, 575, 577, 578, 591, 594, 613, 627, 648, 651, 662, 675, 676, 704, 714, 725, 738, 743, 752, 780, 790, 794.
- ,1889. Renewal of Samoan conference proposed, p. 193. Approved, p. 194. Protocols of the Samoan conference of 1887, pp. 204-236. Proposals of the United States, pp. 204, 205, 231-236. Proposals of Germany, pp. 205, 206, 212-217. Proposals of Great Britain, pp. 206, 207.
- 1889. Instructions to United States commissioners to the Samoan conference of 1889, pp. 195-204. Report by the Secretary of State, pp. 349-353. General act, pp. 353-364. Protocols, pp. 364-420. Corrections in protocols, p. 423.
- 1889. Samoan affairs. Agreement with foreign consuls (1879), pp. 295, 296. Agreement made on U. S. S. Lockawanna, (1881), pp. 196, 296, 297. Agreement made on U. S. S. Mohican (1886), pp. 320, 321. Annexation to Great Britain requested by the King and chiefs of Samoa, pp. 297–300. Annexation to New Zealand proposed, pp. 253–259. History of Samoa, pp. 239–248. Raising of American flag at Mulinuu in 1877, p. 286. Raising of German flag at Mulinuu in 1885, p. 300. Report of George H. Bates, pp. 237–248; Samoan constitution (1875), pp. 283–286, 320–324. Samoan declaration of rights (1875), p. 282. Correspondence with Germany, etc., pp. 287, et seq.
- 1894. Affairs in the Samoan islands. Report of the Secretary of State, Appendix I, pp. 504-513. Correspondence between the Department of State and the British embassy, Appendix I, pp. 513-625. Samoan customs ordinance, 1892, Appendix I, pp. 546-563. Correspondence between the Department of State and the German embassy, Appendix I, pp. 625-755.
- 1894. Embassy from Hawaii to Samoa, Jan., 1887, Appendix II, p. 659.
- 1895. Samoa. Correspondence with the German embassy at Washington, pp. 1126-1149. Correspondence with the British embassy at Washington, pp. 1150-1159.
- 1896. Samoa. Correspondence with the embassy of Germany at Washington, pp. 531-548. Correspondence with the embassy of Great Britain at Washington, pp. 548-561.
- 1897. Samoa. Correspondence with Germany (preservation of records of land commission, etc.), pp. 448-453. Correspondence with Great Britain (performance of duties of Chief Justice by consular board, criminal jurisdiction over men-of-war's men), pp. 454-460.

United States. Department of state—Continued.

1899. Samoan affairs, correspondence with Germany and Great Britain, etc. pp. 604-673. Appointment of, and instructions to. Bartlett Tripp as commissioner on behalf of the United States, pp. 615-616. Reports by Mr. Tripp, pp. 616-636, 648-663. Report of the commissioner to the Secretary of State, pp. 636-640. Declaration respecting the nutrality of the islands, etc., pp. 640-648. Convention for the settlement of Samoan questions, pp. 665-667. Proclamation by President McKinley, February 16, 1900, pp. 667-669. Convention for the settlement of Samoan claims, pp. 671-673.

- Victoria. Parliament. Australasian convention, 1883.
 See Powell, J.; also, Seed, William.
- Vossion, Louis. Les îles Samoa ou des Navigateurs et l'arrangement anglo- allemand-américain. Avec une carte des îles et cinq gravures.

Augustin Challemel, Paris, 1900. 27 pp. Plates. 83.

- Wakeman. [Report on harbor at Tutuila]. See Seed, William.
- Walpole, Frederick. Four years in the Pacific. In Her Majesty's ship "Collingwood." From 1844 to 1848, . . . In two volumes.
 - London: Richard Bentley, 1849. Frontispiece. Illustrations. 8°.

The Navigators' islands, vol. 2, pp. 320-390.

- Wharton, Francis. A digest of the international law of the United States . . . (2d ed.)
 - Washington: Government printing office, 1887. 3 vols. 8. Samoa, Caroline, and other Pacific islands, vol. 1, pp. 436-441 (sec. 63).
- Wilkes, Charles. Narrative of the United States exploring expedition during the years 1838, 1839, 1840, 1841, 1842.

Philadelphia: Printed by C. Sherman, 1844. 5 vols. 4° . Atlas, 1 vol. F° .

- Same

Philadelphia: Lee and Blanchard, 1845. 5 vols. 8°. Atlas, 4°.

——— Same. In 5 vols.

Philadelphia: 1850. Plates. Folded maps. 8°.

Note.—The narrative forms vols. 1-5 of the series of Reports of the Wilkes Expedition. The scientific reports follow:

Vol. 6. Hale, H. Ethnography and philology. 1846. xii, 666 pp., 2 maps. 4°.

Vol. 7. Dana, J. D. Zoophytes. Text, 740 pp. 4°. Atlas, F°.

Wilkes, Charles—Continued.

Vol. 8. Cassin, J. Mammalogy and ornithology. 1858. Text, xiii, 466 pp. 4°. Atlas, F°.

Vol. 9. Pickering, C. Races of man. 1848. 447 pp. Map. Col. plates. 4°.

Vol. 10. Dana, J. D. Geology. 1849. Text. 4°.

Vol. 11. Wilkes, C. Meteorology. 1851. 4°.

Vol. 12. Gould, A. A. Mollusca and shells. Text, xv, 510 pp. 4°. Atlas, F°.

Vol. 13–14. Dana, J. D. Crustacea. 1 vol. in 2. viii, 1618 pp. 4°. Atlas, F°.

Vol. 15. Gray, A. Botany. Phanerogamia. 1854-56. Text, 777 pp. 4°. Atlas, F°.

Vol. 16. Brackenridge, W. D. Botany. Cryptogamia. 1854–56. Text, viii, 357 pp. 4°. Atlas, F°.

Vol. 17. Gray, A. Botany. Cryptogamia and phanerogamia. 1874. (2), 514 pp. 4°.

Vol. 18. Not published.

Vol. 19. Not published.

Vol. 20. Baird, S. F. Herpetology. 1858. Text, xv, 492 pp. Atlas, F°.

Vols. 21, 22. Not published.

Vol. 23. Wilkes, C. Hydrography. 1858-61. Text. 4°. Atlas, 2 v., F°.

The Narrative, vol. 2, pp. 74–88 describes Tutuila; pp. 91–120, Upolu, Manono, Savaii; pp. 123–262 are devoted to the Samoan group in general; pp. 453–455 treat of the commercial regulations in 1839. The natural history, ethnology, etc., of the islands are treated in the volumes devoted to these subjects.

- Voyage around the world, embracing the principal events of the narrative of the United States exploring expedition.

 In one volume. Illustrated with 178 engravings on wood.

 New York: George P. Putnam, 1851. xr, 668 pp. 8°.
- Williams, John. Missionary enterprises in the South-Sea islands. With an introduction by Wm. P. Breed.

Philadelphia: Presbyterian Board of Publication [1888]. 416 pp. Frontispiece. 12.

Wise, John C. A brief consideration of elephantiasis arabum as observed in the Samoan islands.

(In Pan-American Medical Congress. Transactions, 1893, part 2, pp. 2035–2038.)

SAMOA: ARTICLES IN PERIODICALS.

- 1840. Extracts from the remarks of H. M. S. Conway, Capt. R. D. Bethune, on a voyage from Port Jackson to the South Sea
 - Nautical mag., vol. 9 (Oct.-Nov. 1840): pp. 681-685; 754-761. Samoan Group, or Navigator's islands, pp. 754-757.
- Notes among the islands of the Pacific . . . J. Everard **1850**.
 - Nautical mag., vol. 19 (Apr. 1850): pp. 218-224. Upolu, pp. 218-222.
- 1850. Samoan, or Navigator islands. Nautical mag., vol. 19 (June, 1850): pp. 324-326.
- 1850. Hurricane at the Navigators' islands, Pacific. Samuel Ashmore. Nautical mag., vol. 19 (Dec. 1850): pp. 666-669.
- 1851. Proceedings at the South Sea islands. Samoan or Navigator islands. J. E. Erskine. Royal geographical society, Journal, vol. 21, 1851, pp. 222-
- Voyage of H. M. S. Calypso, Captain Worth, to the Pacific. **1852**. Henry J. Worth. Nautical mag., vol. 21 (Oct. 1852): pp. 539-544. Navigators' islands, pp. 540-544.
- **1856**. Samoa (Groupe des Navigateurs). H. de Coux. Revue contemporaine, vol. 27 (Sept. 15, 1856): pp. 424-457; vol. 28 (Nov. 15, 1856): pp. 600-620; (Nov 30, 1856): 806-832. Extract from H. de Coux, "Sept ans en Océanie."
- **1870**. Navigation of the Pacific Ocean: The Samoa group Nautical mag., vol. 39 (Dec. 1870): pp. 651-653. (From the New Zealand Herald, June 14, 1870.)
- 1870. The outbreak in Samoa. Nautical mag., vol. 39 (Dec. 1870): pp. 653-654. (From the Melbourne Herald.)
- 1871. Upolu. James Craig. Overland, vol. 6 (Apr. 1871): pp. 320-326.

- 1871. Politische und commercielle Zustände der Samoa-Inseln. Nach T. Aube.
 Globus, vol. 19 (July, 1871): pp. 359-361.
- 1872. A fragment of Samoan history. John Manning.

 Overland, vol. 9 (July, 1872): pp. 67-72.
- 1873. Die Insel-Upolu im Samoa-Archipel.

 Gesellschaft für Erdkunde zu Berlin. Zeitschrift, vol. 8

 (1873): 91-94.
- 1875. Navigator islands. Litton Forbes.

 Overland, vol. 15 (Sept. 1875): pp. 209-218; (Nov. 1875):

 pp. 422-433.
- 1876. Die Samoas- oder Schiffer-Inseln. Ernst Böhr.

 Deutsche Rundschau, vol. 6 (Mar. 1876): pp. 426-434.
- 1879. Die Samoa- oder Schifferinseln.

 Deutsche Rundschau für Geographie, vol. 1 (Aug. 1879):

 pp. 566-568.
- 1879. Die Samoa-Inseln und ihre Bewohner. Spiridion Gopcević.

 Unsere Zeit, n. s. vol. 15, pt. 2 (Nov. 1, 1879): pp. 641-648.
- 1880. Die Samoa-Inseln. Wesenberg.

 Globus, vol. 37 (1880): pp. 105-108; 125-128; 167-170;
 186-191.
- 1885. Aus dem samoanischen Familienleben. J. S. Kubary.

 Globus, vol. 47 (1885): no. 5, pp. 70-72; no. 6, pp. 86-88.
- 1885. New Zealand and Samoa.

 The Scottish geographical magazine, vol. 1 (June, 1885): p. 268.
- 1885. Samoa.

 All the year round, vol. 56 (Aug. 1, 1885): pp. 461-467.
- 1885. The truth about Samoa.

 The Scottish geographical magazine, vol. 1 (Aug. 1885): pp. 391-393.
- 1885. Erinnerungen aus Samoa. H. Ahner.

 Deutsche Kolonialzeitung, vol. 2 (Sept.-Nov. 1885): pt. 1, pp. 573-576; pt. 2, pp. 640-643; pt. 3, pp. 703-706.
- 1886. Von den Samoainseln.

 Globus, vol. 50 (1886): no. 6, pp. 81-86.
- 1886. Samoa.

 Saturday rev., vol. 61 (Jun. 16, 1886): pp. 77-78.

- 1886. Samoa. C. Kinloch Cook. Nineteenth century, vol. 19 (Feb. 1886): pp. 291-311. Gives a statement of the relation between Godeffroy & Son, of Hamburg, and A. B. Steinberger; also a statement of German negotiations with Samoa.
- 1886. Die Zukunft der Samoa-Inseln.

 Deutsche Kolonialzeitung, vol. 3 (Sept. 1886): p. 515.
- 1887. Die Lage auf Samoa.

 Deutsche Kolonialzeitung, vol. 4 (Sept. 1887): pp. 541-542.
- 1888. Samoa and its people. Elizabeth Scott Parker. Cosmopolitan, vol. 6 (Nov. 1888): pp. 33-45.
- **1888.** German conduct in Samoa. W. L. Rees.

 Nineteenth century, vol. 24 (Nov. 1888): pp. 734-752.
- 1889. Die erste Kreuzung deutscher und amerikanischer Interessen auf Samoa. B. von Werner.

 Unsere Zeit, vol. 1 (1889): pp. 162-176.
- 1889. The Samoan affair. H. White.

 Nation, vol. 48 (Jan. 31, 1889): p. 84.
- **1889.** Samoa and the Samoans. Titus Munson Coan. *Independent (N. Y.)*, vol. 41 (Feb. 7, 1889): pp. 161–162.
- 1889. Genesis of our Samoan trouble. E. L. Godkin. Nation, vol. 48 (Feb. 7, 1889): p. 108.
- 1889. The Samoan trouble.

 Public opinion, vol. 6 (Feb. 9, 1889): pp. 365-366.
- **1889.** Samoa in the National Museum. Walter Hough. *American*, vol. 17 (Mar. 9, 1889): p. 329.
- 1889. Some aspects of the Samoan question. By the special commissioner sent by the United States to Samoa in 1886. George H. Bates.

 Century, n. s. vol. 15 (Apr. 1889): pp. 945-949; vol. 16 (May, 1889), pp. 25-33.
- 1889. Die Samoa-Inseln. Mit Karte.

 Deutsche Kolonialzeitung, vol. 6 (Apr. 6, 1889): 106-111.
- 1889. Samoa: The isles of the navigators. Hervey W. Whitaker. Century, n. s. vol. 16 (May, 1889): pp. 12-25.
- **1889.** The "Tuscarora's" mission to Samoa. Henry Erbin. *Century*, n. s. vol. 16 (May, 1889): pp. 34-37.
- 1889. Life in Samoa. S. S. Boynton.

 Overland, n. s. vol. 13 (May, 1889): pp. 533-540.

- 1889. Samoa. George A. Turner.

 The Scottish geographical magazine, vol. 5 (May, 1889): pp.
 235-256. Folded map.
- 1889. Scientific earth-knowledge as an aid to commerce. Hugh Robert Mill.

 The Scottish geographical magazine, vol. 5 (June, 1889), pp. 302-319.

Importance of Samoan group, p. 317.

- **1889.** Der nautische Wert von Samoa. Heinrich Becker. *Ausland*, vol. 62 (Sept. 30, 1889): 761-764.
- **1890.** Treaty about Samoa, 1889.

 Public opinion, vol. 8 (Jan. 25, 1890): p. 403.
- 1891. The Samoan hurricane of March, 1889. Everett Hayden.

 United States naval institute. Proceedings, vol. 17 (1891):

 pp. 283-297.
- 1891. The rainfall of Samoa.

 The Scottish geographical magazine, vol. 7 (Feb. 1891): pp. 96-97.
- **1891.** The Samoan settlement.

 Public opinion, vol. 26 (Mar. 23, 1899): pp. 360-361.
- 1891. L'archipel Samoa.

 Revue géographique internationale, vol. 16 (Sept. 1891): 193194; (Nov. 1891), 241-243. Maps.
- 1891. The Samoan cyclone of Mar. 16, 1889. H. F. B. Nature, vol. 45 (Dec. 17, 1891), pp. 161-162.
- 1891-92. Samoan tales. J. Abercromby.

 Folk-lore, vol. 2 (Dec. 1891): pp. 455-467; vol. 3 (June, 1892):

 pp. 158-165.
- 1892. Three weeks in Samoa. M. E. Jersey (Countess of Jersey).

 Nineteenth Century, vol. 33 (Jan., 1893): pp. 52-64; (Feb. 1893): pp. 249-260.

 Living age, vol. 197 (Apr. 15, 1892): pp. 178-187; (Apr. 22, 1892), pp. 215-224.
- 1893. Bei den Gegenkönigen der Samoa-Inseln. A. Vollmer. Globus, vol. 64, (1893): 129-130.
- 1893. Reiseskizzen aus der Südsee. Samoa (Schiffer-Insel). Von Carl Grafen Lanjus.

 Petermanns Mitteilungen, vol. 39 (1893): 67-69.
 6505-01-3

- 1893. Bericht des Kommandanten S. M. Kreuzer "Bussard," Korvettenkapitän Flichtenhöfer, über Witterungsverhältnisse in Samoa.
 Marine-Rundschau, vol. 4 (May, June, 1893): 228-230.
- 1894. Our Samoan troubles. E. L. Godkin.

 Nation, vol. 58 (May 17, 1894): pp. 358-359; (June 28, 1894),

 pp. 480-481.
- 1894. "Scuttling" out of Samoa. E. L. Godkin. Nation, vol. 58 (May 24, 1894): p. 380.
- 1894. In the land of the bread-fruit. F. M. Turner.

 Outing, vol. 24 (June-Sept. 1894): pp. 178-183; 266-272;
 354-359; 477-480.
- 1894. Sport in Samoan craft. F. M. Turner.

 Outing, vol. 25 (Oct. 1894): pp. 17-21.
- 1893. Boating trip in Samoan waters. F. M. Turner. Outing, vol. 25 (Dec. 1894): pp. 199-205.
- 1894-95. Samoa. Bottler.

 Verein für Erdkunde zu Metz. Jahresbericht, (1894-95):
 36-54.
- 1895. Samoanische Sagen. Gesammelt von W. von Bülow. Globus, vol. 68 (1895): pp. 139-141; 157-159, 365-368. Vol. 69, (1896): 322-327.
- 1895. A visit to Samoa, and the home of R. L. Stephenson. J. E. B. B. Westminster, vol. 143 (May, 1895): pp. 551-560. Ecl. Mag. vol. 125 (July, 1895): pp. 61-68.
- 1895. The story of the Samoan disaster. Told by an eye-witness.

 J. Lyon Woodruff.

 Cosmopolitan, vol. 20 (Nov. 1895): pp. 5-16.
- 1895. Die Seidenzucht in Samoa. W. von Bülow. Export, vol. 17 (1895): pp. 641-642; 654-655; 671-673.
- 1896. Das ungeschriebene Gesetz der Samoaner. W. von Bülow Globus, vol. 69 (Mar. 1896): pp. 191-195.
- 1896. Die letzten vulkanischen Bildungen auf den Samoa-Inseln. Dr. Reinecke.

 Globus, vol. 69 (Apr. 1896): pp. 265-267.
- 1896. Glimpses of Samoa. Hugh H. Lusk.

 Monthly illustrator, vol. 13 (Sept. 1896): pp. 107-115.
- 1896. German and English interests in Samoa. J. F. Rose-Soley. Westminster, vol. 146 (Sept. 1896): pp. 277-295.

- 1896. A Samoan elopement. Arthur Mahaffy.

 Blackwood's, vol. 160 (Oct. 1896): pp. 508-512.
- 1897. Die Dürre des Jahres 1896 auf der Insel Savaii, Samoa-Inseln. W. von Bülow.

 Petermanns Mitteilungen, vol. 43 (1897): pp. 68-70.
- 1897. Visit to the Samoan Islands.

 Catholic world, vol. 64 (Mar. 1897): pp. 749-758.
- **1897.** Der Stammbaum der Könige von Samoa. W. von Bülow. *Globus*, vol. 71 (*Mar.* 6, 1897): pp. 149-152.
- 1897. Samoanische Schöpfungssage und Urgeschichte. Zur Kritik der ethnologischen Forschung in der Südsee. W. von Bülow.

 Globus, vol. 71 (June 12, 1897): pp. 375-379.
- 1897. Our interests in Samoa. Henry C. Ide.

 North American, vol. 165 (Aug. 1897): pp. 155-173.
- 1897. The Lotus land of the Pacific. John Harrison Wagner. Harper's magazine, vol. 95 (Sept. 1897): pp. 620-629.
- 1898. Mata'afa in exile. William Churchill.

 Harper's weekly, vol. 42 (Apr. 23, 1898): pp. 393-394.
- 1898. German menace: At Samoa.

 Outlook (Eng.), vol. 1 (July 16, 1898): p. 748.
- 1899. Notizen über Samoa. B. Friedländer.

 Zeitschrift für Ethnologie, vol. 31 (1899): pp. 7-55.
- 1899. The powers and Samoa. John G. Leigh.

 Fortnightly review, vol. 71 (Jan. 1899): pp. 54-73.
- 1899. Revolution in Samoa. With map.

 Independent, vol. 51 (Jan. 26, 1899): p. 242.
- 1899. Samoa as an example.

 Nation, vol. 68 (Jan. 26, 1899): pp. 60-61.
- 1899. Trouble in Samoa.

 Outlook, vol. 61 (Jan. 28, 1899): p. 202.
- 1899. Samoan girl's letter. (Siniua).

 Outlook, vol. 61 (Jan. 28, 1899): pp. 226-227.
- 1899. Revolution in Samoa.

 Public opinion, vol. 26 (Jan. 26, 1899): p. 104; (Feb. 2, 1899): pp. 135-136.

- 1899. Zur Samoa-Frage. H. von Kusserow.

 Deutsche Kolonialzeitung, vol. 16 (Feb. 9, 1899): pp. 46-51;

 (Feb. 16, 1899): pp. 54-57; (Aug. 31, 1899): pp. 315-316;

 (Oct. 26, 1899): pp. 403-404. Map, p. 403.
- 1899. Sind die Samoaner bildungsfähig. W. von Bülow.

 Deutsche Kolonialzeitung, vol. 16 (Feb. 16, 1899): pp. 57-58.
- 1899. Samoa. M. W. *Harper's weekly, vol. 43 (Feb. 25, 1899): p. 189.*
- 1899. Samoa. Henry C. Ide.

 Independent, vol. 51 (Feb. 2, 1899): pp. 323-326.
- 1899. Samoa question.

 Independent, vol. 51 (Feb. 9, 1899): p. 385; (Feb. 23, 1899):
 p. 526.
- 1899. The Samoan armies. Llewella Pierce Churchill.

 Independent, vol. 51 (Feb. 16, 1899): pp. 482-485.
- 1899. Stevenson and Samoa.

 Literary world, vol. 30 (Feb. 18, 1899): pp. 54-55.
- 1899: Samoan question.

 Outlook, vol. 61 (Feb. 18, 1899): p. 391; (Feb. 25, 1899): p. 436.
- 1899. A visit to the Samoan out-stations. John Marriott.

 Chronicle of the London missionary society, n. s. (Mar. 1899):

 pp. 57-63.
- 1899. Die Vorgänge in Samoa.

 Deutsche Kolonialzeitung, vol. 16 (Mar. 9, 1899): pp. 81-82;

 (Apr. 13, 1899): pp. 125-126.

 Second article by A. Seidel.
- 1899. Die Bildung der Samoaner. R. Grundemann.

 Deutsche Kolonialzeitung, vol. 16 (Mar. 30, 1899): pp. 108-109.
- 1899. Die samoanische Königsfrage im Hinblick auf die letzten Ereignisse zu Apia. Augustin Krämer. Globus, vol. 75 (Mar. 25, 1899): pp. 185-189.
- **1899.** Niveauveränderungen auf Samoa. W. von Bülow. *Globus*, vol. 75 (Mar. 25, 1899): p. 198.
- 1899. Mataafa, the fighting chief of Samoa.

 Harper's weekly, vol. 43 (Mar. 11, 1899): p. 237.
- 1899. American duty in Samoa.

 Independent, vol. 51 (Mar. 2, 1899): pp. 640-641.

- 1899. Solution of the Samoan question.

 Independent, vol. 51 (Mar. 23, 1899): p. 797.
- 1899. Samoan war. From a Samoan girl's point of view. (Siniua.)

 Outlook, vol. 61, (Mar. 11, 1899): pp. 590-591.
- 1899. Samoa illustrated. J. F. Rose-Soley.

 Overland, n. s., vol. 23 (Mar. 1899): pp. 245-253.
- 1899. The troubles in Samoa.

 Amer. review of reviews, vol. 19 (Mar. 1899): pp. 272-274.
- 1899. In tolafaa land. Mary F. Nixon.

 Catholic World, vol. 69 (Apr. 1899): pp. 88-100.
- 1899. Zur Samoa-Frage. A. Seidel.

 Deutsche Kolonialzeitung, vol. 16 (Apr. 20, 1899): pp. 134–135.
- **1899.** Die Samoaner und die Kokospalme. Dr. Reinecke. *Globus, vol. 75 (Apr. 8, 1899): pp. 227-230.*
- 1899. Samoan bombardment.

 *Harper's weekly, vol. 43 (Apr. 8, 1899): p. 348.
- 1899. The fight in Samoa.

 Harper's weekly, vol. 43 (Apr. 22, 1899): p. 394.
- 1899. Samoan question.

 Independent, vol. 51 (Apr. 6, 1899): pp. 932, 973-974; (Apr. 27, 1899): p. 1120.
- **1899.** Joint commission for Samoa.

 Outlook, vol. 61 (Apr. 8, 1899): p. 801.
- 1899. More trouble at Samoa.

 Public opinion, vol. 26 (Apr. 6, 1899): pp. 420-421; (Apr. 20, 1899): pp. 483-484.
- 1899. The Samoan Islands.

 Scientific American sup., vol. 47 (Apr. 22, 1899): pp. 19494–19495.
- 1899. Samoa. Dr. Reinecke.

 Deutsche Kolonialzeitung, vol. 16 (May 11, 1899): pp. 160161; 165-168.
- 1899. Samoan crisis and its causes. John George Leigh. Fortnightly, vol. 71 (May, 1899): pp. 723-734.
- 1899. Samoan treaty. Henry Loomis Nelson.

 Harper's weekly, vol. 43 (May 6, 1899): p. 460.
- 1899. The United States in Samoa. Katherine Osbourne. Nation, vol. 68 (May 18, 1899): p. 375.

- 1899. Truce in Samoa.

 Outlook, vol. 62 (May 13, 1899): p. 98.
- 1899. Vailima: the place of the five rivers. A. R. Rose-Soley. Overland, n. s., vol. 33 (May, 1899): pp. 389-399.
- 1899. A little light on Samoa. Lloyd Osbourne.

 Public opinion, vol. 26 (May 18, 1899): p. 616.
- 1899. The Samoan muddle.

 Amer. review of reviews, vol. 19 (May, 1899): pp. 535-538.
- 1899. Other side of the Samoan question. Lloyd Osbourne. Independent, vol. 51 (June 15, 1899): pp. 1597-1601.
- 1899. Plea for Mataafa.

 Independent, vol. 51 (June 15, 1899): pp. 1639-1640.
- 1899. The new Samoan government.

 Independent, vol. 51 (June 29, 1899): pp. 1726, 1767.
- 1899. Samoan feast of Pilaui. Owen Hall.

 Lippincott's Mag., vol. 63 (June, 1899): pp. 838-843.
- 1899. Samoa; its people and missions. James M. Alexander.

 Missionary rev., vol. 22 (June, 1899): pp. 415-423.
- 1899. Samoa: Navigators islands. H. Webster.

 National geographic mag., vol. 10 (June, 1899): pp. 207-217.
- 1899. The commercial importance of Samoa. O. P. Austin.

 National geographic mag., vol. 10 (June, 1899): pp. 218-220.
- 1899. The imbroglio in Samoa. Henry C. Ide.

 North Amer. review, vol. 168 (June, 1899): pp. 679-693.
- 1899. A Samoan Joan of Arc.

 Public opinion, vol. 26 (June 22, 1899): p. 792.
- 1899. Samoa's latest troubles.

 Scientific Amer. sup., vol. 47 (June 3, 1899): pp. 19590-19592.
- 1899. La valeur économique de Samoa. Daniel Bellet.

 Annales de géographie, vol. 8 (July 15, 1899): pp. 369-373.
- 1899. Samoan types of beauty. William Churchill. Cosmopolitan, vol. 27 (July, 1899): pp. 246-248.
- 1899. Die Samoa-Kommission. Erich Prager.

 Deutsche Kolonialzeitung, vol. 16 (July 13, 1899): p. 251.
- 1899. Samoa in war-time. Malcolm Ross.

 Harper's weekly, vol. 43 (July 1, 1899): pp. 645-646.

- 1899. Settlement of the Samoan question. H. H. L. Harper's weekly, vol. 43 (July 1, 1899): p. 657.
- 1899. The Samoan problem.

 Outlook, vol. 62 (July 1, 1899): pp. 461-462.
- 1899. Proclamation of the tripartite commission. Chautauquan, vol. 29 (Aug. 1899): p. 503.
- 1899. Report of the Samoan commission.

 Public opinion, vol. 27 (Aug. 10, 1899): pp. 167-168.
- 1899. Die wirtschaftliche Lage auf Samoa und in der umgebenden Südsee. Augustin Krämer.

 Geographische Zeitschrift, vol. 5 (Sept. 7, 1899): pp. 489-508.
- 1899. Partition of Samoa.

 Harper's weekly, vol. 43 (Oct. 28, 1899): p. 1082.
- 1899. Repeated history in Samoa.

 Independent, vol. 51 (Oct. 19, 1899): pp. 2839-2840.
- 1899. Sailing alone around the world. Pt. 3. Joshua Slocum.

 Century, vol. 59 (Nov. 1899): pp. 134-148; (Dec. 1899):

 pp. 243-256. (Map.)
- 1899. Die Lösung der Samoafrage. H. von Kusserow. (With maps.)

 Deutsche Kolonialzeitung, vol. 16 (Nov. 16, 1899): p. 448.

 "The maps show the division of the Solomon Islands and of the Samoa group, and the harbour of Apia."
- 1899. Das britisch-deutsche Uebereinkommen vom 14. November 1899, bezüglich Samoas und anderer Fragen.

 Deutsche Kolonialzeitung, vol. 16 (Nov. 30, 1899): p. 487.
- 1899. Cheap suburban lots of the world.

 Independent, vol. 51 (Nov. 9, 1899): pp. 3038-3039.
- 1899. The division of Samoa.

 Outlook, vol. 63 (Nov. 18, 1899): p. 660.
- 1899. New Samoan question.

 Public opinion, vol. 27 (Nov. 9, 1899): pp. 580-581.
- 1899. Partition of Samoa.

 Public opinion, vol. 27 (Nov. 16, 1899): p. 616.
- 1899. The Samoa agreement in plain English. Basil Thomson.

 *Rlackwood's mag., vol. 166 (Dec. 1899): pp. 847-851.

 Living age, vol. 224 (Jan. 20, 1900): pp. 155-158.
- 1899. Tutuila—Our share of the Samoan islands. Hugh H. Lusk. Harper's weekly, vol. 43 (Dec. 2, 1899): p. 1214. (Map.)

- 1899. Tutuila: its people and its harbor. Hugh H. Lusk. Outlook, vol. 63 (Dec. 23, 1899): pp. 973-974.
- 1899. England, Germany, and Samoa.

 Amer. review of reviews, vol. 20 (Dec. 1899): p. 652. (Map.)
- 1900. Die angeblichen Hebungen und Senkungen in Samoa, nebst einigen geographischen Notizen von Dr. Augustin Krämer. Petermanns Mitteilungen, vol. 46 (1900): pp. 8-12.
- 1900. Recent island acquisitions—Tutuila.

 Bureau of the American Republics. Monthly bulletin, vol. 8

 (Jan. 1900): pp. 61-62.
- 1900. Gains and losses in the Pacific. John George Leigh. Fortnightly, vol. 73 (Jan. 1900): pp. 45-58.
- 1900. The Anglo-German agreement.

 The geographical journal, vol. 15 (Jan. 1900): pp. 72-73.
- 1900. Malietoa on Samoan partition.

 Independent, vol. 52 (Jan. 18, 1900): pp. 199-200.
- 1900. Tutuila, the latest American acquisition.

 Public opinion, vol. 28 (Jan. 18, 1900): p. 87.
- 1900. Samoa. R. Wardlaw Thompson.

 Contemporary rev., vol. 77 (Feb. 1900): pp. 231-242.
- 1900. Der erste Gouverneur auf Samoa. (Mit Bildnis.)

 Deutsche Kolonialzeitung, vol. 17 (Mar. 22, 1900): p. 121.

 Sketch of Dr. Solf.
- 1900. America's first and latest colony. John George Leigh. Forum, vol. 29 (Mar. 1900): pp. 104-115.
- 1900. Supposed fluctuations of level in Samoa.

 The geographical journal, vol. 15 (Mar. 1900): pp. 285-286.
- 1900. Die wirthschaftliche Bedeutung Samoas und die deutscher Pflanzungen. With map. Dr. Reinecke. Globus, vol. 77 (Mar. 3, 1900): pp. 117-123.
- 1900. Building wharf at Pango Pango. Scientific Amer., vol. 96 (Mar. 3, 1900): p. 139.
- 1900. [United States flag raised at Tutuila.]

 Independent, vol. 52 (May 17, 1900): pp. 1194-1195.
- 1900. Die Namen der Samoa-Inseln. W. von Bülow. *Globus, vol. 78 (July 14, 1900): pp. 31-33.*
- 1900. Trade and agriculture of Samoa.

 The geographical journal, vol. 16 (Aug. 1900): p. 231.

- 1900. United States in Samoa. B. F. Tilley.

 Independent, vol. 52 (Aug. 2, 1900): pp. 1838-1847.
- 1900. Gustav Truppel. E. Tappenbeck. (Mit Bildnis.)

 Deutsche Kolonialzeitung, vol. 17 (Nov. 15, 1900): p. 521.
- 1900. Samoamünzen. E. Tappenbeck.

 Deutsche Kolonialzeitung, vol. 17 (Nov. 22, 1900): pp. 534-536.
- 1900. Description of Samoan Islands. Edwin V. Morgan.
 Scientific Amer. sup., vol. 50 (Dec. 1, 1900): pp. 20843-20844.
- 1901. Two Samoas.

 Independent, vol. 53 (Apr. 18, 1901): p. 872.
- 1901. Aus Samoa.

 Kolonial Zeitschrift, vol. 2 (Apr. 1901): pp. 92-95.
- 1901. Christian governor in Samoa.

 Missionary rev., vol. 24 (Apr. 1901): p. 320.
- 1901. Passages from a diary in the Pacific. John La Farge. Scribner's mag., vol. 29 (June, 1901): pp. 670-684.
- **1901.** Samoa unter deutscher Herrschaft. *Globus*, vol. 80 (July 25, 1901): pp. 53-55.
- 1901. Die Fahrzeuge der Samoaner. Dr. Thilenius. Globus, vol. 80 (Sept. 19, 1901): pp. 167-173.
- 1091. A colonial experiment. J. F. Rose-Soley.

 Overland, vol. 38 (Sept. 1901): pp. 173-183.

SAMOA: ARTICLES IN UNITED STATES CONSULAR REPORTS.

1881. Commerce and products of Samoa. Trade with the United States.

Report by Thomas M. Dawson, Sept. 13, 1880. Vol. 2, no. 3, Jan. 1881. pp. 179-180.

1881. Copra monopoly in Samoa.

Report by Thomas M. Dawson, Sept. 27, 1880. Vol. 2, no. 4, Feb. 1881. p. 341.

1881. Trade of Samoa.

Vol. 2, no. 7, May, 1881. p. 779.

1882. American trade with Samoa.

Report by Thomas M. Dawson, Aug. 11, 1882. Vol 8, no. 25, Nov. 1882. pp. 16, 17.

1882. General trade of Samoa.

Report by Thomas M. Dawson, Oct. 17, 1881. Vol. 8, no. 25, Nov. 1882. pp. 17, 18.

1882. The labor traffic in Samoa.

Report by Thomas M. Dawson, Aug. 10, 1882. Vol. 8, no. 25, Nov. 1882. pp. 18, 19.

1883. Commerce and products of Samoa. American vs. British and German trade.

Report by Theodore Canisius, Dec. 31, 1882. Vol. 10, no. 31, July, 1883. pp. 98-101.

1883. American trade with the South Sea Islands.

Report by Theodore Canisius, June 30, 1883.

Vol. 10, no. 34, Oct. 1883. pp. 778–780.

1883. American trade in Samoa.

Report by Theodore Canisius, Sept. 30, 1883. Vol. 11, no. 36, Dec. 1883. p. 227.

1884. Trade with Samoa.

Vol. 12, no. 40, Apr. 1884. p. 351.

1884. Trade of the South Sea Islands.

Report by Theodore Canisius, Feb. 14, 1884. Vol. 12, no. 41, May, 1884. pp. 427, 428.

1884. Credit and trade systems in Polynesia. Samoa.

Report by Theodore Canisius, Oct. 6, 1883. Vol. 13, no. 43, July, 1884. pp. 551-552.

- 1884. American sugar and coffee planters wanted in Samoa.

 Report by Theodore Canisius, Mar. 31, 1884.

 Vol. 13, no. 44, Aug. 1884. p. 624.
- 1884. Commerce of Samoa.

 Report by Theodore Canisius, June 30, 1884.

 Vol. 14, no. 45, Sept. 1884. pp. 100-101.
- 1884. Germany in the western Pacific.

 Report by Theodore Canisius, Aug. 20, 1884.

 Vol. 14, no. 46, Oct. 1884. pp. 192–193.
- 1884. Samoa. Agricultural machinery.

 Report by Theodore Canisius, May 16, 1884.

 Vol. 14, no. 48, Dec. 1884. p. 768.
- 1885. Trade of Samoa.

 Report by Theodore Canisius, Sept. 30, 1884.

 Vol. 15, no. 50, Feb. 1885. p. 403.
- **1885.** Trade of Samoa. Vol. 16, no. 53, June, 1885. pp. 203, 204.
- 1885. Trade of Samoa, 1884.

 Report by Theodore Canisius, Dec. 31, 1884.

 Vol. 16, no. 54, July, 1885. pp. 409-411.
- 1885. Agriculture in Samoa.
 Report by Theodore Canisius, Dec. 31, 1884.
 Vol. 16, no. 54, July, 1885. pp. 488–492.
- 1888. German plantations in Samoa.

 Report by Harold Marsh Sewell, Aug. 15, 1888.

 Vol. 27, no. 97, Sept. 1888. pp. 409-411.
- 1889. American trade in Samoa.

 Report by W. Blacklock, Sept. 2, 1889.

 Vol. 31, no. 109, Oct. 1889. pp. 194–195.
- 1889. German trade in Samoa.

 Report by W. Blacklock, Sept. 2, 1889.

 Vol. 31, no. 109, Oct. 1889. pp. 195–196.
- 1891. Trade of Samoa.

 Report by Harold M. Sewell, July, 1891.

 Vol. 37, no. 133, Oct. 1891. pp. 232–233.
- 1894. Markets for American flour. Samoa.

 Report by W. Blacklock, Apr. 24, 1894.

 Vol. 45, no. 165, June, 1894. pp. 343.
- 1895. Samoan trade.
 Vol. 49, no. 181, Oct. 1895. pp. 241-242.
- 1896. Exports declared for the United States from Samoa.
 Vol. 50, no. 184, Jan. 1896. p. 41.

44 SAMOA: UNITED STATES CONSULAR REPORTS.

1896. Samoa: Government, commerce, products, and people. Results of the Berlin treaty.

Report by James H. Mulligan, Sept. 1, 1895.

Vol. 51, no. 191, Aug. 1896. pp. 656-748.

1898. Agricultural products in Samoa.

Report by L. W. Osborn. Feb. 17, 1898.

Vol. 57, no. 212, May, 1898. pp. 65–68.

1898. Export bounties, Samoa.

Vol. 58, no. 219, Dec. 1898. p. 592.

1899. Trade in Samoa. Vol. 59, no. 320, Jan. 1899. p. 139.

1899. Cocoa planting in Samoa. Vol. 59, no. 222, Mar. 1899. pp. 539-540.

1899. Copra in Samoa: Freight rates from America.
Vol. 60, no. 224, May, 1899. pp. 184-185.

1900. Cacao in Samoa. H. J. Moors. Vol. 62, no. 233, Feb. 1900, pp. 219–221.

1900. Trade of Samoa, 1899. Vol. 63, no. 288, July, 1900. pp. 381-382.

1901. Development of Samoa.

Vol. 65, no. 246, Mar. 1901. p. 402.

1901. Alleged gold discoveries in Samoa.
 L. W. Osborn, Mar. 23, 1901.
 Vol. 66, no. 250, July, 1901. p. 314.

1901. Finances of German Samoa.
Vol. 66, no. 250, July, 1901. p. 453.

LIST OF BOOKS ON GUAM.

- Alvarez Guerra, Juan. Viajes por Filipinas. De Manila á Marianas. Madrid: Imp. de Fortanet, 1887. 307 pp. 16°. Anson, George. A voyage round the world, in the years MDCCXL, I, II, III, IV. Compiled . . . by Richard Walter [pseud.]. Illustrated with forty-two copperplates. London: Printed for the author by John and Paul Knapton, 1748. (34), 417 (2) pp. Folded plates. 8°. Guam, pp. 337-339. Arago, Jacques Etienne Victor. Narrative of a voyage round the world in the Uranie and Physicienne corvettes, commanded by Captain Freycinet, during the years 1817, 1818, 1819, and 1820. London: Treuttel & Wurtz [etc.], 1823. 2 pts. in 1 vol. vi, xxvii, (5), 285, (3), 297, (2), pp. Plates. Maps. 4°. Guam, pt. 1, pp. 238-268; pt. 2, pp. 1-55. Souvenirs d'un aveugle, voyage autour du monde Paris: Hortet et Ozanne, 1839. 4 vols. Plates. 8°. Guam, vol. 2, pp. 205-290. - Voyage autour du monde de l'Astrolabe et de la Zélée sous les ordres du contre-amiral Dumont d'Urville, pendant les années 1837, 38, 39, et 40. 2e éd. Paris: Berquet et Pétion, 1843. 2 vols. Plates. 8°. Guam, v. 1, pp. 220-222. Aragon, Yldefonso de. Estados de la población de Filipinas, corre-
- Brickwood, E. D. Ladrone or Mariana islands.

 In Encyclopaedia Britannica, vol. 14, pp. 199-200. London, 1882.

de Zamboanga; Yslas Marianas . . .

[Manila]. Impreso en 15 Octobre de 1820. En la imprenta de D. M. M. por Anastacio Gonzaga. 12 folded sheets. 4°. No. 12, Provincia de Misamis, ysla de Mindanao; Plaza y presidio

spondientes al año de 1818 . .

- Burney, James. A chronological history of the discoveries in the South Sea or Pacific Ocean. Commencing with an account of the earliest discovery of that sea by Europeans to 1764. Illustrated with charts.
 - London: Printed by Luke Hansard, 1803-1817. Plates. Folded charts. 4°.

Guahan, vol. 1, pp. 255-258; vol. 2, p. 90; vol. 3, pp. 33, 34, 281-315; vol. 4, pp. 161, 162, 238-241, 482, 483, 554-556; vol. 5, pp. 18-20.

Choris, Louis. Voyage pittoresque autour du monde, avec des portraits des sauvages d'Amérique, d'Asie, d'Afrique Paris: Didot, 1822. F° .

Three plates and three pages of description of Mariana Islands.

- Christian, F.W. The Caroline Islands, travel in the sea of the little lands. Metheuen & co., London, 1899. xiii, 412 pp. Plates. Folded maps. Plans. 8°. Mariana Islands, pp. 20, 22, 53, 262.
 - Guam, pp. 20, 52-56, 228-233.
- Comyn, Thomas de. State of the Philippine Islands; being an historical, statistical, and descriptive account of that interesting portion of the Indian archipelago. Translated from the Spanish with notes and a preliminary discourse by William Walton. London: Printed for T. and J. Allman, 1821. ciii, 306 pp. 8°. Ladrones, (Guam), see Preliminary discourse, pp. lxxvi-lxxix.
- Copeland, Thomas Campbell. American colonial handbook. A ready reference book of facts and figures, historical, geographical, and commercial about Cuba, Porto Rico, the Philippines, Hawaii, and Guam.
 - Funk and Wagnalls Co., New York and London, 1899. 180 (1), pp. Maps. 16°.
- Crozat's voyage to Tasmania, New Zealand, the Ladrone islands, and the Philippines in the years 1771-1772. Translated by H. Ling Roth . . . with a preface and a brief reference to the literature of New Zealand, by Jas. R. Boosé.

London: Truelove & Shirley, 1891. xxiii, (1), 148 pp. Illustrations. Plates. Folded charts. 8°. Guam, pp. 80-99.

- **Dampier**, William. A new voyage round the world describing particularly the Isthmus of America, several coasts and islands of the West Indies . . . the isle of Guam, one of the Ladrones . . . 7th ed. corrected.
 - London: Printed for James & John Knapton, 1729. 4 vols. *Maps.* 8[◦].

Guam, v. 1, Chap. X. Library has various editions.



Dana, James D. Corals and coral islands.

New York: Dodd & Mead, 1872. 398 pp. Illustrations.

Plates. Maps. 8°.

Ladrones, pp. 306, 307, 344.

Guam, pp. 307, 345.

Dewar, J. Cumming. Voyage of the Nyanza, R. N. Y. C. Being the record of a three-years' cruise in a schooner yacht in the Atlantic and Pacific . . . With a map and illustrations.

William Blackwood & sons, Edinburgh and London, 1892. wviii, 466 pp. Frontispiece. Plates. 8°. The Ladrones, pp. 319-326.

D'Hane-Steenhuyse, Charles François. Les archipels des îsles Philippines, Jolo, Palaos et Mariannes.

In Société belge de géographie. Bulletin, vol. 12, (Sept.-Oct., 1888), pp. 469-514.

See particularly pp. 511-514.

Dumont d'Urville, Jules Sebastien César. Voyage au pole Sud et dans l'Océanie sur les corvettes l'Astrolabe et la Zélée . . . pendant les années 1837-1838-1839-1840.

Paris: Gide et cie, 1841–1854. 23 vols. 8°. Atlas 7 vols. F° .

Atlas, vol. 2, contains plates illustrating scenes in the Mariana islands.

- Voyage autour du monde. Nouv. éd. revue et corrigée. Paris: Furne et cie, 1853. 2 vols. Plates. 4°.
 Gouaham, vol. 2, pp. 474-484.
- Featherman, A. Social history of the races of mankind. Second division: Oceano-Melanesians.

London: Trübner & co., 1888. xxxii, 420 pp. 8°. Chamorres, (Mariana Islands), pp. 376-403.

Findlay, Alexander G. A directory for the navigation of the Pacific Ocean; . . . Part 2. The islands, etc., of the Pacific Ocean

London: Printed for R. II. Laurie, 1851. xxx, 651-1388 pp. 8°.

Mariana or Ladrone islands, pp. 1107-1120. Guam, pp. 1110-1111.

Finsch, Otto. Carolinen und Marianen.

Hamburg, Verlagsanstalt und druckerei a-g (vormals J. F. Richter), 1900. 60 pp. 8°. (Sammlung gemeinverständlicher wissenschaftlicher vorträge, n. f. ser. 14. h. 331–332).

Foreman, John. The Philippine islands; a political, geographical, ethnographical, social, and commercial history of the Philippine archipelago, and its political dependencies, embracing the whole period of Spanish rule.

New York: Charles Scribner's sons, 1899. xvi, 653 pp. Illustrations. Maps. Plans. 8°.
Ladrone Islands, pp. 22, 35–38.

Freycinet, Louis de.

See Arago Jacques Etienne Victor. Narrative of voyage . . .

Hamm, Margherita Arlina. Manila and the Philippines.

F. Tennyson Neely, London, New York. [1898.] viii, (2), 218 pp. Plates. 12°.
Ladrones, pp. 188-190.

Ibañez y Garcia, Luis de. Historia de las islas Marianas con su derrotero, y de las Carolinas y Palaos.

Granda: Paulino V. Sabatel, 1886. xvii, 208. 8°. See particularly pp. 95-132.

Jurien de La Gravière, Jean Pierre Edmond. Voyage en Chine et dans les mers et archipels de cet empire pendant les années 1847, 1848, 1849, 1850.

Paris: Charpentier, 1854. 2 vols. Maps. 12°. Guam, vol. 1, pp. 181-211.

Kotzebue, Otto von. Entdeckungsreise in die Südsee und nach der Berings-Strasse zur Erforschung einer nordöstlichen Durchfahrt. Unternommen in den Jahren 1815, 1816, 1817, und 1818 . . .

Wien: Kaulfuss und Krammer, 1825. 3 vols. Plate. Folded maps. Folded tables. 8°.

Vol. 2, pp. 154-198: Von den St. Lorenz-Inseln nach Guaham. Vol.
2, pp. 198-216: Von Guaham nach St. Helena. (See also notes by Dr. Eschscholtz, vol. 2, pp. 249-252.)

Vol. 3, pp. 74-89: Vocabularium der Dialecte Chamori (Marianen-Inseln), und von Eap, Ulea, und Radack, by Adalbert von Chamisso.

Vol. 3, pp. 104-112: Die Marianen-Inseln, Guaham.

A voyage of discovery into the South Sea and Bering's straits, for the purpose of exploring a north-east passage, undertaken in the years 1815-1818 . . .

London: Printed for Longman, Hurst, [etc.], 1821. 3 vols. Plutes. Maps. 8°.

Vol. 2, pp. 178-253; From the St. Lawrence islands to Guahon.
Vol. 2, pp. 254-285; From Guahon to St. Helena. (See also notes by Frederick Eschscholtz, vol. 2, pp. 337-342).

Vol. 2, pp. 409-433: Vocabulary of the dialects Chamori, (Mariana islands), and of Eap, Ulea, and Radack, by Adalbert von Chamisso.
 Vol. 3, pp. 76-89: The Mariana islands, Guahon.



- Kotzebue, Otto von. A new voyage round the world, in the years 1823, 24, 25, and 26.
 - London: Henry Colburn and Richard Bentley, 1830. 2 vols. Frontispieces (vol. 2, portrait). Maps. 12°.

 The Ladrones and the Philippine islands, vol. 2, pp. 279-304.
- Le Gobien, Charles. Histoire des îles Marianes, nouvellement converties à la religion chrestienne; et de la mort glorieuse de premiers missionaires qui y ont pêché la foy.

Paris: Nicholas Pepie, MDCC. (22), 433, (12), pp. Maps. 16°.

- March, Alden. The history and conquest of the Philippines and our other island possessions . . .
 - John C. Winston & co., Philadelphia, Chicago, [etc.] [1899]. The Ladrone islands (Guam), Chap. XIV, pp. 253-260.
- Marche, Alfred. Mon voyage aux îles Mariannes.

 In Société de géographie de Marseille. Bulletin, vol. 14, pp. 22-30.
 1890.
- Maunoir, C. La mission de M. A. Marche aux îles Mariannes.

 In Bulletin de géographie, historique et descriptive, 1890, pp. 121-122.
- Mendoza, Juan Gonzalez de. History of the great and mighty kingdom of China... Edited by Sir George T. Staunton... London: Printed for the Hakluyt Society, 1853-54. 2 vols. 8. Ladrone islands in 1584, vol. 2, pp. 253-257.
- Montero y Vidal, José. El Archipiélago Filipino y las islas Marianas.

 Madrid: M. Tello, 1886. xv, (1), 511, (1), pp. 2 folded

 maps. 8°.

 Islas Marianas, pp. 438-442.
- Pagés, Pierre Marie François de. Travels round the world in the years 1767, 1768, 1769, 1770, 1771. Translated from the French.
 - Lindon: J. Murray, 1791-1792. 3 vols. 8². Guam, vol. 1, pp. 157-164.
- Ratzel, Friedrich. The history of mankind . . . Translated from the second German edition by A. J. Butler, with introduction by E. B. Tylor.
 - London: Macmillan and co., 1896–1898. 3 vols. Illustrations. Colored plates. Maps. 8°. Marianne islands, vol. 1, pp. 155, 164, 173, 214, 311, 470; vol. 3, p. 440.

6505-01-4

- Reclus, Jean Jacques Élisée. The earth and its inhabitants. The universal geography. . . . Edited by A. H. Keane, . . . Vol. 14. Australasia. Illustrated by numerous engravings and maps.
 - London: J. S. Virtue & co., [1890]. vii, (1), 512 pp. Plates.
 Maps. 4^c.
 Mariana or Ladrone islands, pp. 274-277.
- Russell, M. Polynesia: or, an historical account of the principal islands in the South Sea, . . . With a map and vignette. 3d ed.
 - Edinburgh: Oliver & Boyd [etc.], 1845. 440 pp. 16°. The Ladrones, pp. 291-295.
- Taylor, W. A. The Philippine islands. Compiled from various sources.

In Scottish Geographical Magazine, vol. 5, 1889, pp. 81-90. Government of the Ladrone islands, pp. 87, 88.

- **United States.** President. A compilation of the messages and papers of the Presidents, 1789-1897.
 - Washington: Government printing office, 1896–1899. 10 vols. Illustrations. Portraits. 8°.

Cable communication with the island of Guam, recommended by President McKinley, vol. 10, pp. 201-202.

- ---- 55th Congress, 3d session. Senate doc. no. 62. Message of the President of the United States transmitting a treaty of peace between the United States and Spain, . . . 3 parts. Folded map. 8°.
- ---- 56th Congress, 1st session. House report no. 690. American Trans-Pacific cable. Report [of] the committee on interstate and foreign commerce, . . . Mar. 15, 1900. 17 pp. 8°.

Includes two minority reports. Designed to accompany House bill no. 2980, providing for the establishment of an American trans-Pacific cable connecting the Pacific coast with the Hawaiian Islands, Guam, and the Philippines.

United States. 56th Congress, 2d session. House document no. 3.

Annual reports of the Navy Department for the year 1900.

Report of the Secretary of the Navy. Miscellaneous reports. 1258 pp. Plates. Maps. Plans. 8°.

Guam. Report of the Secretary of the Navy, pp. 8, 17, 25; Report of the Assistant Secretary of the Navy, pp. 68, 107; Report of the Bureau of Yards and Docks, pp. 173, 205; Report of Bureau of Equipment, pp. 281, 292, 293, 381; Report of Bureau of Steam Engineering, p. 873; Report of Bureau of Medicine and Surgery, pp. 1080, 1081; Marine battalion, island of Guam, pp. 1099-1103.

- Bureau of medicine and surgery. Report of the Surgeon-General, U. S. Navy, . . . 1899, 1900.
 - Washington: Government printing office, 1899-1900. 2 vols. in 1. 8°.
 - Report for 1899: Establishment of naval hospital at Guam, p. 4; Notes on the prevalence of syphilis and leprosy in Guam, by B. R. Ward, pp. 203–204.
 - Report for 1900: Medical work and improvements on naval station at Guam, pp. 4, 24, 25; Sanitary report on Guam (Aug. 7, 1899-Dec. 31, 1899), by Philip Leach, pp. 208-212; Report on an epidemic of acute anterior poliomyelitis of adults on the island of Guam, Ladrone islands, by Alfred G. Grunwell, pp. 224-227.
- ----- Nary department. Customs tariff and regulations for the island of Guam. (Feb. 1, 1900.)
 - Washington: Government printing office, 1900. 25 pp. 8°.

 Note.—An additional page of "errata" was issued Feb. 1, 1900, to accompany this publication.
- War department. Adjutant-General's office. No. XXVIII. (Doc. no. 123.) Report on the island of Guam by Brig. Gen. Joseph Wheeler, U. S. Army. June, 1900.
 - Washington: Government printing office, 1900. 51 pp. Plates. 2 folded maps. 8°.
 - Describes conditions in Guam, physical features, flora, fauna, climate, health, etc. Also gives orders issued by Governor Leary, pp. 35, 36; Proclamations, p. 36; Printed copies of proclamations and orders, pp. 38-49, including tariff rates for Guam, pp. 42-46.
- ----- War department. Rules and instructions to carry into effect the Executive orders relating to the military government by the United States in the islands of the Philippine archipelago and the island of Guam, during the maintenance of such military government. [1899] 15 pp. 8°.
- Vollmer, W. F. A. Die Inseln des indischen und stillen Meeres.

 Reise . . . Ein Natur- und Sittengemälde der tropischen Regionen des grossen Oceans. Nach brieflichen Mittheilungen, den neuesten Quellen und eigenen Anschauungen von Dr. W. F. A. Zimmermann [pseud.].

Vollmer, W. F. A.—Continued.

Berlin: Theodor Thiele, 1863–1865. 3 vols. Frontispiece. Illustrations. Map. 8°.

Vol. 3, pp. 175-217: "Die Bewohner der Mariannen-Inseln, ein kleines Paradies, die Insel Guam," etc.

Wallace, Alfred Russel, Australasia. . . . Edited and greatly extended by F. H. H. Guillemard.

London: Edward Stanford, 1893-94. 2 vols. Illustrations. Maps. 12°. (Stanford's Compendium of geography and travel. New issue).

Guam, vol. 2, pp. 555-556.

Wheeler, Joseph. Report on the island of Guam

See United States. War Department. Adjutant-General's office.

GUAM: ARTICLES IN PERIODICALS.

- 1862. Micronesia of the Pacific Ocean. L. H. Gulick.

 Nautical mag., vol. 31 (Apr. 1862): pp. 169-182.

 Ladrone islands, pp. 170-172.
- 1865. The Marianas islands. Discovery and population: Narrative of E. Sanchez y Zayas. Translated from the Spanish.

 Nautical magazine, vol. 34, (1865): pp. 449-460; 641-649; vol. 35 (1866): pp. 209-213; 253-266; 297-309; 356-363; 462-472.

 Guajan or Guam: vol. 34, pp. 455-460; 641-649.
- 1883. Die Marianen-Inseln. Nach Alvarez Guerra. F. Blumentritt. *Globus*, vol. 44, (1883). no. 9, pp. 136-139.
- 1884. Neue Nachrichten von den Marianen-Inseln. F. B. Ausland, vol. 57, (1884). no. 26, p. 518.
- 1898. The Ladrone islands.

 Bureau of the American Republics. Monthly bulletin, vol.

 6. (Aug. 1898): pp. 276-277.
- 1898. Taking of Guam. Oscar King Davis.

 **Itarper's weekly, vol. 42, (Aug. 20, 1898): pp. 829-830. (Map.)
- 1898. Our Pacific islands. P. Duncan.

 Current literature, vol. 24, (Oct. 1898): p. 340.
- 1899. Expedition to the island Guam. L. M. Nulton. Independent, vol. 51, (May 18, 1899): pp. 1357-1358.
- 1899. Die Marianen und Karolinen. F. Blumentritt.

 Daheim, vol. 35, (July 29, 1899): no. 43, pp. 684-687.
- 1899. Guam. Ladrone islands.

 Outlook, vol. 62, (Aug. 19, 1899): pp. 906, 907.
- 1899. Guam: our miniature colony in mid-Pacific. C. L. Poor. Harper's weekly, vol. 43, (Nov. 11. 1899): p. 1135.
- 1899. American in Guam.

 Independent, vol. 51, (Nov. 30, 1899): p. 3196.
- 1899. Natives of Guam. C. L. Poor.

 **IIarper's weekly, vol. 43, (Dec. 16, 1899): p. 29.

- 1900 Zur Geschichte der Marianen. Dr. Schulz.

 Deutsche Kolonialzeitung, neue Folge, vol. 13, no. 6. (Feb. 8, 1900): p 52. no. 7, (Feb. 15, 1900): p. 68.
- 1900. Reise des Gouverneurs von Bennigsen durch den Karolinen and Marianenarchipel.

 Globus, vol. 77, (Mar. 24, 1900): pp. 199-200.
- 1900. Capture of the island of Guam; the true story. Douglas White.

 Overland, n. s., vol. 35, (Mar. 1900): pp. 225-233.
- 1900. Guam and its governor. E. C. Rost.

 Munsey's mag., vol. 23, (Apr. 1900): pp. 15-25. (Map.)
- 1900. Some unique wards of Uncle Sam. C. L. Poor. Harper's weekly, vol. 44, (July 14, 1900): p. 659.
- 1900. Disaster at Guam.

 **Harper's weekly, vol. 44, (Dec. 15, 1900): pp. 1206, 1219.
- 1901. The opening of Guam.

 The Missionary herald, vol. 97 (June, 1901): pp. 231-233.



			•	
·	·			
			•	
		· .		
·				



. • • •

		•
•		
·		
	•	

