



Ņ



JOHN A SEAVERNS



FOX-HUNTER'S GUIDE:

THE

CONTAINING

THE PLACES OF MEETING OF ALL THE PRINCIPAL HUNTS IN ENGLAND AND WALES;

DESCRIBING

THEIR LOCALITY, DISTANCE FROM THE NEAREST FOWNS, THE RAILWAY STATIONS AVAILABLE FOR EACH HUNT, AND A LIST OF INNS WHERE PROPER ACCOMMODATION CAN BE HAD FOR HUNTERS AND

RACE HORSES.

Br "CECIL." Cortic Train

والأكار المراجعات والمترين مردر مادين ومعاد والامتنان وماليه

LONDON:

PUBLISHED BY PITTMAN, WARWICK SQUARE;

AND

R. ACKERMANN, 191, REGENT STREET.

LONDON :

PRINTED BY J. P. PITTMAN, WARWICK SQUARE.



PREFACE.

THE Editor was induced to undertake the compilation of the following Work from upwards of twenty-five years experience of the difficulty that besets a Sportsman in finding the exact locality of, and nearest route to, the Fixtures, when inclined to visit a Hunt in which he is a stranger, and for the convenience also of those who are only partially acquainted with the country in which they may be sojourning. The temptation to try the pace of other Hounds than those we have been accustomed to has not been diminished by the development of Railways. On the contrary, the facilities they offer to forward horses into the heart of the best Hunting Countries are readily accepted, and to Railways is in some measure to be charged the necessity of a Work of this nature.

Imagine a lover of the "Noble Science" from the North established at his Inn in some *terra incognita* of the West. He finds the Fixture of the day, and applies to those about him for a description of the locality. Perhaps he gets it, perhaps he does not, or he may succeed in realising only a certain amount of information. With that he goes on his way, but the description is so bad, and the directions so devious and uncertain, that he soon doubts whether he is pursuing the nearest route, and lost time, and lost temper,

to say nothing of going over twice the ground necessary, are the result, for it is astonishing how little knowledge of these matters people possess in country towns. This the Editor has not unfrequently experienced, and resorted to the only alleviation in such cases—"grin and bear it;" but as it was sorrowful comfort at the best, he has undertaken the task of procuring the Places of Meeting of the principal Hunts in England and Wales, and by the assistance of Masters of Hounds, Friends, and others, and the necessary Statistical Authorities, has been able to give such a description of each Place of Meeting, with its distance from the nearest towns, as he trusts will save other Sportsmen the like most uncomfortable solace. He has likewise added a list of Inns at which proper accommodation for Hunters can be procured, a matter of no small importance to a stranger, who can thus name his Inn and send his groom forward with the horses without misgiving or hesitation.


In the prosecution of his somewhat tedious work, the Editor has to thank many Friends and Masters of Hounds for kindness and urbanity in affording him information, for which he expresses his best thanks; and if there be any inaccuracies or change in any Hunt that come more immediately under their notice, and they will kindly take the trouble to inform him of them, he will be most happy to correct them.

In describing the position of the Fixtures, when the expression "right" or "left of the road" is used, it implies that they are so situate as respects the first town from which the distance is stated. By the term "cross road," is meant the distance computed by the nearest route, which may not on all occasions be favorable for wheels, but it is not invariably to be understood that some direct road does not lead to the Place of Meeting by another more distant route.

As it frequently happens that no correct authority can be obtained for the distances of Places of Meeting by cross roads, the distances are computed as nearly as can be deap without admeasurement, and are generally calculated rather above than under the actual distances, in order that a Sportsman may not be disappointed by having farther to ride to Covert than he expected.

As changes occasionally take place in the boundaries of Hunting Countries, it may happen that some of the Places of Meeting may not be found in the list of a particular Hunt to which such Fixtures have been added, but by reference to the adjoining Hunt, from which the Fixtures have been derived, the one required will in all probability be found.

In compiling this Work every care has been taken to render the lists of Places of Meeting as ample, correct, and complete as possible, but as new Fixtures are sometimes adopted, the omission of such cannot be avoided.



INDEX.

• 13 · 1 · 1 · 1 · ·	1 10	1 - 11 6 2 1 2	0.0	34.0
Albrighton	$1, 18 \\ 5, 18$		90,	196
	$10^{-5, 18}$		92	100
Ashdale	11, 18	Hoar Cross		196
Badsworth	,		-)	197
Beaufort's, Duke of	13, 18		100,	
Belvoir	17	Ledbury	101,	
Berkshire, Old	21, 18		103,	
Berkshire, South	24	Ludlow	105,	
Brand's, Mr.	36, 18			198
Bramshill	26	Lushington's, Hon. S. R.	109,	
Broeklesby	29, 18			
Burton	32, 18		112,	
Cambridgeshire	38	Napper's, Mr.	115,	
Carmarthenshire	41, 18		117,	
Cheshire	47, 18		118,	
Cottesmore	52, 18		122,	
Craven	42, 18		123,	201
Crawley and Horsham	44, 18	6 Pytchley	126,	201
Cresselly	56, 18	7 Quorn	131,	202
Devon, North	18		135,	202
Devon, South	57, 18	9 Seale's, Sir H.		202
Donnington	58	Shropshire and Wheatland	137,	203
Down, South	61, 18	9 Smith's, Mr. T. A.	140,	
Drake's, Mr	63, 18	9 Somerset, West	144,	204
Eggesford	67, 18	9 Southampton's, Lord	145,	205
Essex, East	68, 19	0 South Wold	148,	205
Essex, South	70, 19	0 Staffordshire, North	152,	205
Essex and Suffolk	73, 19	1 Suffolk	154,	206
Essex Union	71, 19	1 Surrey Union	156,	206
Farquharson's, Mr.	75, 19	2 Tiverton	158,	207
Fitzhardinge's, Earl (Chel-		Tivyside	161	
tenham Country)	79	Vale of White Horse	162.	208
Fitzwilliam's, Earl	19		166	
Four Barrow	19		169,	208
Furse's, Mr	82, 19		,	209
Goggerdan	84	Wheble's, Mr.		211
Grindon	19		173,	
Hambledon	85, 19		176,	
Hampshire	87, 19		178	
1		the second se	. 10,	10 0 14



ALBRIGHTON HUNT.

warman is with the second

KENNELS AT SUMMER HOUSE, 6 MILES FROM WOLVERHAMFTON; AND AT ENVILLE, 5 MILES FROM STOURBRIDGE.

......

Apley, 4 miles from Bridgnorth, 8 from Shiffnal, 14 from Wolverhampton—left of the road.

Aqualate, 2 miles from Newport, 12 from Stafford, $7\frac{1}{2}$ from Eccleshall—left of the road.

Badger, $5\frac{1}{2}$ miles from Shiffnal, 6 from Bridgnorth, 11 from Wolverhampton—cross road.

Barton, 4 miles from Penkridge, 5 from Stafford, 6 from Brewood—cross road.

Belbroughton, 4 miles from Bromesgrove, 5 from Stourbridge—left of the road.—This covert is neutral with the Worcestershire.

Bell, Tong Norton, 3 miles from Shiffnal, $7\frac{1}{2}$ from Newport, 11 from Wolverhampton—on the road.

Bishops Wood, 6 miles from Shifinal, 9 from Newport, $10\frac{1}{2}$ from Wolverhampton — left of the Watling Street Road.

Black Hill Finger Post, 7 miles from Wolverhampton, 7 from Dudley, 7 from Stourbridge--cross road.

Blymhill, $5\frac{1}{2}$ miles from Shiffnal, 9 from Penkridge, $12\frac{1}{2}$ from Wolverhampton—cross road.

Broad Bridge, 7 miles from Shifinal, $4\frac{1}{2}$ from Bridgnorth, 11 from Wolverhampton—cross road.

Broad Oak, $5\frac{1}{2}$ miles from Bridgnorth, $8\frac{1}{2}$ from Stourbridge, $11\frac{1}{2}$ from Wolverhampton—on the road.

Burnel Green, $5\frac{1}{2}$ miles from Shifhal, 7 from Bridgnorth, 8 from Wolverhampton—cross road.

Castle Hill, 6 miles from Stourbridge, 10 from Bridgnorth, 13 from Wolverhampton—cross road.

B

Chetwynd Park, 1 mile from Newport-left of the road to Market Drayton.

Chicknel, 4 miles from Bridgnorth, $10\frac{1}{2}$ from Wolverhampton-cross road.

Chillington, 2 miles from Brewood, 8 from Wolverhampton —left of the road from Wolverhampton to Stafford.

Coton, 6 miles from Bridgnorth, 8 from Kidderminster, 13 from Wolverhampton—left of the road.

Davenport House, 4 miles from Bridgnorth, 11 from Wolverhampton, 12 from Stourbridge—left of the road.

Dudmaston, 3 miles from Bridgnorth, 11 from Kidderminster--right of the road.

Enville, 5 miles from Stourbridge, 9 from Bridgnorth, $10\frac{1}{2}$ from Wolverhampton—on the road.

Flashbrook, $3\frac{1}{2}$ miles from Newport, $9\frac{1}{2}$ from Market Drayton, S from Eccleshall—right of the road from Newport to Drayton.

For Shipley, 6 miles from Wolverhampton, $7\frac{1}{2}$ from Bridgnorth—on the road.

 \tilde{G} atacre Hall, 5 miles from Bridgnorth, 9 from Stourbridge, 11 from Wolverhampton--left of the road.

Hagley, $2\frac{1}{2}$ miles from Stourbridge, 6 from Bromesgrove --on the road.

Hatton Hall, 3 miles from Shiffnal, 10 from Wolverhampton -right of the road.

Haughton Hall, 1 mile from Shiffnal, 6 from Wellington —on the road.

Hem Gate or Kemberton Gate, 2 miles from Shiffhal, $10\frac{1}{2}$ from Bridgnorth, $12\frac{1}{2}$ from Wolverhampton—on the road.

Highgate, 6 miles from Stourbridge, $7\frac{1}{2}$ from Wolverhampton, 8 from Dudley--cross road.

High Onn, $5\frac{1}{2}$ miles from Newport, 8 from Shiffnal, 15 from Wolverhampton—cross road.

Hilton Hall, $5\frac{1}{2}$ miles from Wolverhampton, 5 from Cannock, 6 from Penkridge—right of the road.

Himley, 4 miles from Dudley, $4\frac{1}{2}$ from Stourbridge, $5\frac{1}{2}$ from Wolverhampton--right of the road from Stourbridge to Wolverhampton.

Hunnington, $2\frac{1}{2}$ miles from Hales Owen, 7 from Bromesgrove—cross road.

Hurcot, $1\frac{1}{2}$ mile from Kidderminster, 5 from Stourbridge right of the road.

Island Pool, $2\frac{1}{2}$ miles from Kidderminster, 3 from Stourpridge—cross road. Knighton, 5 miles from Newport, 6 from Eccleshall, 7 from Market Drayton—cross road.

Lightwood, 5 miles from Bridgnorth, 7 from Wenlock--on the road to Ditton.

Lizard, 2 miles from Shifinal, 6 from Newport, 13 from Wolverhampton—right of the road.

Longford, 1 mile from Newport, $7\frac{1}{2}$ from Wellington, 13 from Market Drayton—right of the road.

Lowney or Lanely Green or Shareshill Village, $2\frac{1}{2}$ miles from Cannock, $7\frac{1}{2}$ from Wolverhampton—on the road.

Middleton Gorse or Hall, $6\frac{1}{2}$ miles from Bridgnorth, 9 from Wenlock--cross road.

Moseley, $3\frac{1}{2}$ miles from Wolverhampton, $7\frac{1}{2}$ from Cannock, $7\frac{1}{2}$ from Penkridge—right of the road to Stafford.

² New Inn, Rudge Heath, 6 miles from Bridgnorth, $7\frac{1}{2}$ from Wolverhampton—left of the road.

Orslow, 5 miles from Newport, $6\frac{1}{2}$ from Penkridge, 14 from Wolverhampton—cross road.

Patshull, $6\frac{1}{2}$ miles from Shifinal, 7 from Bridgnorth, $7\frac{1}{2}$ from Wolverhampton—left of the Holyhead road.

Pendeford, $3\frac{1}{2}$ miles from Wolverhampton, S from Penkridge, $9\frac{1}{2}$ from Shiffnal—left of the road.

Plough Weston, $4\frac{1}{2}$ miles from Newport, 5 from Shifinal, $14\frac{1}{3}$ from Wolverhampton—on the road.

^{\tilde{P}}*Prestwood*, $3\frac{1}{2}$ miles from Stourbridge, 9 from Wolverhampton, 11 from Bridgnorth—left of the Stourbridge and Bridgnorth road.

Ran Dans, 4 miles from Bromesgrove, 7 from Stourbridge —cross road.—This covert is neutral with the Worcestershire.

Ranton, 5 miles from Stafford, 4 from Eccleshall—cross road.

Ruckley, 2 miles from Shiffnal, 8 from Newport, 11 from Wolverhampton—left of the road from Shiffnal to Wolverhampton.

Seighford, $3\frac{1}{2}$ miles from Stafford, 4 from Eccleshall—cross road.

Shatterford Gate, 4 miles from Kidderminster, 10 from Bridgnorth—on the road.—This covert is neutral with the Worcestershire.

Sherriff Hales, 3 miles from Shiffnal, 5 from Newport, 14 from Wolverhampton—on the road.

Smestow Gate, 6 miles from Wolverhampton, $6\frac{1}{2}$ from

Dudley, 7 from Stourbridge—on the road from Dudley to Iron Bridge.

Somerford, $4\frac{1}{2}$ miles from Penkridge, 7 from Wolverhampton -right of the road.

Spittle Brook, 5 miles from Stourbridge, 9 from Wolverhampton, 10 from Bridgnorth—cross road.

Stewponey, 3 miles from Stourbridge, 10 from Wolverhampton, 11 from Bridgnorth—on the Stourbridge and Bridguorth road.

Stretton, 2 miles from Brewood, 3 from Penkridge, 10 from Wolverhampton—left of the Stafford road.

Summer House Kennels, 6 miles from Wolverhampton, $6\frac{1}{2}$ from Shiffnal—on the road.

Sutton, $5\frac{1}{2}$ miles from Shiffnal, 6 from Bridgnorth, 13 from Wolverhampton—on the road.

Teddesley, $2\frac{1}{2}$ miles from Penkridge, $4\frac{1}{2}$ from Stafford, $4\frac{1}{2}$ from Cannock—right of the road.

Three Tuns, 2 miles from Wolverhampton, $S_{\frac{1}{2}}^{1}$ from Penkridge —on the road.

Tong Village, 3 miles from Shiffnal, 10 from Wolverhampton-on the road from Shiffnal to Newport.

 $\hat{T}uck Hill$, $6\frac{1}{2}$ miles from Bridgnorth, $\hat{7}$ from Stourbridge, 12 from Wolverhampton—right of the road.

Wassal Top, $2\frac{1}{2}$ miles from Kidderminster, 3 from Bewdley,

12 from Bridgnorth—cross road.—This covert is neutral with the Worcestershire.

Weston, $4\frac{1}{2}$ miles from Shiffnal, 13 from Wolverhampton on the Watling Street Road.

Wheel Gate, $3\frac{1}{2}$ miles from Bridgnorth, 10 from Wolverhampton, 11 from Stourbridge—on the road.

Whiston Cross, $4\frac{1}{2}$ miles from Shiffnal, 8 from Wolver-hampton—on the road.

Woodcote, 3 miles from Newport, 5 from Shiffnal, 15 from Wolverhampton—right of the road.

Worf Gate, 2 miles from Bridgnorth, $9\frac{1}{2}$ from Shiffnal on the road.

Wrottesley, $5\frac{1}{2}$ miles from Wolverhampton, $7\frac{1}{2}$ from Shiffnal —left of the road.

The Railway Stations on the Liverpool and Birmingham

Junction are at Wolverhampton Spread Eagle, $2\frac{1}{2}$ miles from Brewood and Stafford.

Miles. $15\frac{3}{4}$ from Stafford.19 from Newport. $12\frac{1}{2}$ from Shiffnal. $13\frac{1}{4}$ from Bridgnorth.15 from Kidderminster. $18\frac{1}{2}$ from Bromesgrove.

Proper Accommodation for Hunters and Race Horses will be found at the Inns at the following Places :--

Stafford, The Swan, The Maid's Head, The Junction Inn. ——Newport, The Victoria Hotel, The Crown.——Penkridge, The King's Arms.——Haygate, near Wellington.——Shiffnal, The Jerningham Arms, The Star, The Lion.——Ivetsey Bank Inn.——Bridgnorth, The Castle, The Crown, The Swan, The King's Head.——New Inn, Rudge Heath.——Wolverhampton, The Swan, The Star and Garter, The Peacock.——Stewponey Inn.——Stourbridge, The Talbot, The Crown, The Falcon.—— Kidderminster, The Lion, The Black Horse.

ATHERSTONE HUNT.

KENNELS, 1 MILE FROM ATHERSTONE, ON THE LEFT OF THE ROAD TO HINCKLEY.

Alvecote, $3\frac{1}{2}$ miles from Tamworth, $6\frac{1}{2}$ from Atherstone—cross road.

Arbury Hall, 4 miles from Nuneaton, 4 from Coventry, 14 from Learnington-cross country.

Attleborough Gorse, 1 mile from Nuneaton, 7 from Ather-

Annesley Hall, 4 miles from Nuneaton, 6 from Atherstone, 22 from Learnington-cross country.

stone, $8\frac{1}{2}$ from Coventry, 17 from Learnington-between Nuneaton and Coventry.

Bacons End, $1\frac{1}{2}$ mile from Coleshill, $2\frac{1}{2}$ from Castle Bromwich, $11\frac{1}{2}$ from Coventry—on the road.

Barton in the Beans, 2 miles from Market Bosworth, 8 from Ashby De La Zouch-cross road.

Basset's Pole, 5 miles from Tamworth, 8 from Coleshill, 7 from Lichfield—on the road from Coleshill to Lichfield.

Birchley Hayes, 5 miles from Coventry, 5 from Coleshill, 13 from Learnington—cross country.

Bitteswell, $1\frac{1}{2}$ from Lutterworth, 10 from Leicester, 22 from Learnington—left of the road.

Black Swan, $2\frac{1}{2}$ miles from Atherstone, $5\frac{1}{2}$ from Tamworth —on the road.

Bonehill, 2 miles from Tamworth, 11 from Coleshill, $6\frac{1}{2}$ from Atherstone—right of the road.

Bosworth, 7 miles from Hinckley, 10 from Ashby, 12 from Tamworth—left of the road from Hinckley to Ashby.

Cadeby Toll Bar, $5\frac{1}{2}$ miles from Hinckley, 11 from Ashby —on the road.

Canwell Gate, 3 miles from Sutton Coldfield, $5\frac{1}{2}$ from Tamworth, 5 from Lichfield—on the road.

Churchover, 4 miles from Rugby, 4 from Lutterworth, 7 from Learnington—left of the road from Rugby to Lutterworth.

Clifton, 2 miles from Rugby, $6\frac{1}{2}$ from Lutterworth, 17 from Learnington—on the road from Market Harborough.

Coomb Abbey, 4 miles from Coventry, 7 from Rugby, 12 from Learnington—left of the road from Coventry to Lutterworth.

Corley, $4\frac{1}{2}$ miles from Coventry, 10 from Nuneaton, 15 from Tamworth—on the road from Coventry to Tamworth.

Coton Hall or House, 3 miles from Rugby, 5 from Lutterworth, 18 from Learnington-right of the road.

Crickets' Inn, 5 miles from Ashby De La Zouch, $7\frac{1}{2}$ from Burton-on-Trent, $12\frac{1}{2}$ from Atherstone—on the road.

Elford Bridge, 4 miles from Tamworth, 5 from Lichfield, 10 from Burton—between Tamworth and Burton.

Fillongley, $6\frac{1}{2}$ miles from Coventry, 13 from Tamworth, 15 from Learnington—on the road.

Fisherwick, 3 miles from Lichtield, 5 from Tamworth-left of the road.

Gopsal, 6 miles from Atherstone, 7 from Ashby, $9\frac{1}{2}$ from Tamworth—right of the road from Atherstone to Ashby.

Hams Hall, 3 miles from Coleshill, 9 from Tamworth, 11 from Birmingham, 20 from Learnington—right of the road from Coleshill to Tamworth.

Harris Bridge, 5 miles from Atherstone, 10 from Ashby De La Zouch-right of the road.

Harrow Inn, 2 miles from Hinckley, 7 from Atherstone, 10 from Coventry—on the road.

High Cross, $4\frac{1}{2}$ from Hinckley, 6 from Lutterworth, 10 from Coventry, 19 from Learnington—on the road.

Hints, 5 miles from Lichfield, 5 from Coleshill, 5 from Tamworth—right of the road from Lichfield to Atherstone.

Hoar Park, $4\frac{1}{2}$ from Atherstone, $4\frac{1}{2}$ from Coleshill, 10 from Tamworth—on the road.

Hopwas Bridge, 2 miles from Tamworth, 5 from Lichfield —on the road.

Kingsbury Wood, 5 miles from Tamworth, 6 from Coleshill, 6 from Atherstone—on the road from Tamworth to Coleshill.

Lindley, 4 miles from Atherstone, $5\frac{1}{2}$ from Hinckley, $11\frac{1}{2}$ from Tanworth, 23 from Learnington—left of the road.

Martenshaw, 6 miles from Leicester, 11 from Ashby cross country.

Mastoke Castle, 1 mile from Coleshill, 10 from Birmingham, 11 from Tamworth, 15 from Learnington—cross country.

Middleton Hall, 5 miles from Tamworth, 6 from Coleshill, 9 from Atherstone—left of the road from Tamworth to Coleshill.

Nailstone, 8 miles from Ashby, $8\frac{1}{2}$ from Hinckley—on the road.

Newbold Gate, 3 miles from Bosworth, 7 from Hinckleycross country.

Newnham, 3 miles from Lutterworth, 5 from Rugby, 11 from Coventry, 15 from Learnington--between Lutterworth and Coventry.

Newtown Linford, $5\frac{1}{2}$ miles from Leicester, $12\frac{1}{2}$ from Ashby De La Zouch—right of the road.

No Man's Heath, 6 miles from Tamworth, 8 from Ashby-between Ashby and Tamworth.

Odstone, 7 miles from Ashby, 10 from Hinckley-left of the road.

Orton-on-the-Hill, 4 miles from Atherstone, 7 from Tamworth, 10 from Ashby—left of the road from Atherstone to Ashby.

Osbaston, 7 miles from Hinckley, 10 from Ashby, 11 from Leicester-between Hinckley and Ashby.

Pailton Village, 5 miles from Lutterworth, $10\frac{1}{2}$ from Coventry—on the road.

Peckelton, $6\frac{1}{2}$ miles from Hinckley, $7\frac{1}{2}$ from Leicester—left of the road.

Ratby Burrows, $5\frac{1}{2}$ miles from Leicester, $12\frac{1}{2}$ from Ashby De La Zouch—cross road.

Redgate, 3 miles from Atherstone, $5\frac{1}{2}$ from Hinckley, $2\frac{1}{2}$ from Nuneaton, 22 from Learnington—between Atherstone and Hinckley.

Red Lion Appleby, 6 miles from Ashby De La Zouch, $7\frac{1}{2}$ from Tamworth—on the road.

Seal Wood, 5 miles from Ashby, 7 from Burton, 10 from Tamworth-between Atherstone and Burton.

Seckington, 4 miles from Tamworth, $8\frac{1}{2}$ from Ashby De La Zouch—on the road.

Shinton, $5\frac{1}{2}$ miles from Atherstone, $5\frac{1}{2}$ from Hinckley, $12\frac{1}{2}$ from Ashby De La Zouch—cross road.

Shuttington Bridge, 4 miles from Tamworth, 10 from Ashby-right of the road.

Sibson, 4 miles from Bosworth, 5 from Atherstone, $9\frac{1}{2}$ from Tamworth—cross country.

Stapleton Village, 3 miles from Hinckley, $13\frac{1}{2}$ from Ashby De La Zouch—on the road.

Stretton, 6 miles from Lutterworth, $9\frac{1}{2}$ from Coventry on the road.

Sutton Ambion, $4\frac{1}{2}$ miles from Hinckley, 6 from Atherstone, 12 from Ashby—left of the road from Hinckley to Ashby.

Sutton Park, 7 miles from Birmingham, $8\frac{1}{2}$ from Lich-field—left of the road.

Three Pots, 2 miles from Hinckley, 10 from Coventry, 20 from Learnington—on the cross road.

Twycross, $5\frac{1}{2}$ miles from Athenstone, 8 from Ashby, 9 from Tamworth—on the road.

Ullesthorpe Station, 3 miles from Lutterworth, $7\frac{1}{2}$ from Hinckley—on the road.

Weddington Castle, $1\frac{1}{2}$ mile from Nuneaton, 4 from Atherstone, 21 from Learnington—cross country.

Wharton Village or Waverton Village, 4 miles from Tamworth, 10 from Ashby, $4\frac{1}{2}$ from Atherstone—cross country.

Willesley, 2 miles from Ashby, 10 from Burton, $11\frac{1}{2}$ from Tamworth—between Ashby and Tamworth.

Railway Stations on the London and Birmingham Line: Rugby, Brandon, and Hampton Junction.—On the Birmingham and Derby Line: Castle Bromwich, Whitacre, Kingsbury, and Tamworth.—On the Leicester and Swannington Line: Glenfield, Dexford, and Bagworth.

 $\begin{array}{l} \mbox{Miles.} \\ & \mbox{Miles.} \\ & \mbox{24} \quad \mbox{from Learnington.} \\ & \mbox{14}_4^{\frac{1}{4}} \mbox{ from Coventry.} \\ & \mbox{21}_{\frac{1}{2}} \mbox{ from Birmingham by Sutton Coldfield.} \\ & \mbox{18}_4^{\frac{3}{4}} \mbox{ from Birmingham by Coleshill.} \\ & \mbox{9} \quad \mbox{from Coleshill.} \\ & \mbox{9} \quad \mbox{from Coleshill.} \\ & \mbox{14}_4^{\frac{1}{4}} \mbox{ from Sutton Coldfield.} \\ & \mbox{16}_4^{\frac{1}{4}} \mbox{ from Lichfield.} \\ & \mbox{16}_4^{\frac{1}{4}} \mbox{ from Tamworth.} \\ & \mbox{13}_{\frac{1}{3}}^{\frac{1}{3}} \mbox{ from Lutterworth.} \\ & \mbox{18}_{\frac{3}{4}}^{\frac{3}{4}} \mbox{ from Lutterworth.} \end{array}$

Proper Accommodation for Hunters and Race Horses will be found at the Inns at the following Places :--

Ashby De La Zouch, The Moira Arms, The Royal Hotel. ——Tamworth, The Castle.——Atherstone, The Bull's Head, The George, The 'Three Tuns.——Hinckley, The Bull, The George.——Lichfield, 'The George, The Swan, 'The Crown (George Calloway).——Lutterworth, The Denbigh Arms.—— Coventry, The King's Head, The White Lion, The Pitt's Head.——Leamington, 'The Regent, The Bedford; Coate's Livery Stables.——Birmingham, The Hen and Chickens, The Royal Hotel, Bretherton's Stables, The White Hart.

c

ASHDALE HUNT.

KENNELS AT ASHDALE.

Ashdale Lodge Gate, 6 miles from Haverfordwest. Broadway, 9 miles from Haverfordwest. Cinnarnon Grove, 3 miles from Haverfordwest. Denant. 3 miles from Haverfordwest. Hill Mountain, 6 miles from Haverfordwest. Lethen House, 9 miles from Haverfordwest. Llanhaden Bridge, 9 miles from Haverfordwest. Llanstrinan Lodge, 11 miles from Haverfordwest. Merlin's Bridge, 1 mile from Haverfordwest. New Bridge, 3 miles from Haverfordwest. Pentrose Mill, 7 miles from Haverfordwest. Picton Castle, $4\frac{1}{2}$ miles from Haverfordwest, 8 from Narbeth-right of the road. Priskilly, 10 miles from Haverfordwest. Roch Gate, 6 miles from Haverfordwest. Scolton, 5 miles from Haverfordwest. Scoviston, 6 miles from Haverfordwest. Slebech Hall, $5\frac{1}{2}$ miles from Haverfordwest, 7 from Narbeth-right of the road. Sletherston, 10 miles from Haverfordwest. Tealyhan, 8 miles from Haverfordwest. The Mote, 10 miles from Haverfordwest. Trecoon, 12 miles from Haverfordwest. Trefgarn Bridge, 4 miles from Haverfordwest. Uzmaston, 2 miles from Haverfordwest. Walterston, 9 miles from Haverfordwest. Williamson, 7 miles from Haverfordwest. Withy Bush, 2 miles from Haverfordwest. Woodstock, 8 miles from Haverfordwest.

10

BADSWORTH HUNT.

KENNELS AT EADSWORTH, $4\frac{1}{2}$ MILES FROM PONTEFRACT.

.4ckworth Moor Top, $3\frac{1}{2}$ miles from Pontefract, 12 from Doncaster—cross road.

Askerne, 7 miles from Doncaster, 12 from Ferrybridge-cross road.

Badsworth Bar, $5\frac{1}{2}$ miles from Pontefract, 8 from Doncaster —on the road.

Badsworth House, $4\frac{1}{2}$ miles from Pontefract, 10 from Doncaster—right of the road.

Barnsdale Bar, $6\frac{1}{2}$ miles from Pontefract, $7\frac{1}{2}$ from Doncaster—on the road.

Brodsworth, 4 milss from Doncaster, $10\frac{1}{2}$ from Pontefract — left of the road.

Brierley, 5 miles from Barnesley, 8 from Pontefract-on the road.

Campsmount, S miles from Doncaster, 9 from Pontefractright of the road.

Darfield, $5\frac{1}{2}$ miles from Barnesley, 10 from Doncaster —on the road.

Darrington, 2 miles from Pontefract, $12\frac{1}{2}$ from Doncaster ----on the road from Doncaster to Ferrybridge.

Fenwick, $5\frac{1}{2}$ miles from Snaith, $9\frac{1}{2}$ from Doncaster—cross road.

Ferrybridge, 9 miles from Abberford, $15\frac{1}{2}$ from Doncaster —on the road.

Fryston, 1 mile from Ferrybridge.

Grove Hall, $1\frac{1}{2}$ mile from Ferrybridge, 2 from Pontefract -right of the road from Doncaster.

Hampole Inn, $6\frac{1}{2}$ miles from Doncaster, 8 from Pontefract —left of the road.

Havercroft, $6\frac{1}{2}$ miles from Barnesley, 7 from Pontefract cross road.

11

Hemsworth Lane End, $4\frac{1}{2}$ miles from Pontefract, $8\frac{1}{2}$ from Barnesley—on the road.

Hickleton, 6 miles from Doncaster, $9\frac{1}{2}$ from Barnesley —on the road.

Marr Village, 4 miles from Doncaster, $11\frac{1}{2}$ from Barnesley —on the road.

Notion Village, $5\frac{1}{2}$ miles from Barnesley, 6 from Wakefield—right of the road.

Owstone, $\breve{5}$ miles from Doncaster, 10 from Ferrybridge—right of the road.

Rawcliffe, 3 miles from Snaith, 6 from Howden-cross road.

Robin Hood's Well, 7 miles from Doncaster, 7 from Pontefract—on the road.

Skelbrook Park, $6\frac{1}{2}$ miles from Pontefract, $7\frac{1}{2}$ from Doncaster—right of the road.

Snydal Hall, $3\frac{1}{2}$ miles from Pontefract, 6 from Wakefield —right of the road.

Streethouse Bar, 5 miles from Wakefield, $6\frac{1}{2}$ from Pontefract—on the road.

Wentbridge, $3\frac{1}{2}$ miles from Pontefract, $10\frac{1}{2}$ from Doncaster—cross road.

Womersley, 5 miles from Pontefract, $10\frac{1}{2}$ from Doncaster —left of the road.

Railway Stations.- Doncaster, Askerne, Knottingley, Wakefield, Pontefract, Darfield, and Notton.

Proper Accommodation for Hunters and Race Horses will be found at the Inns at the following Places :---

Doncaster, The Rockingham, The Salutation. --- Ferrybridge, The Salutation.

DUKE OF BEAUFORT'S HUNT.

KENNELS AT BADMINTON, 14 MILES FROM BATH.

Alderley, 6 miles from Badminton, 2 from Wootton Underedge, 3 from Wickwar—cross road.

Alderton, 3 miles from Badminton, 8 from Chippenham $6\frac{1}{2}$ from Malmesbury—right of the road from Badminton to Malmesbury.

Avening Village, 2 miles from Minchin Hampton, 4 from Tetbury, 10 from Badminton—on the road.

Badminton Lawn, 14 miles from Bath, $10\frac{1}{2}$ from Chippenham, $8\frac{1}{2}$ from Tetbury.

Bath Lodge, 1 mile from Badminton-Eastern entrance.

Bell, Old Sodbury, 5 miles from Badminton, $10\frac{1}{2}$ from Bristol, 13 from Tetbury—on the road from Chipping Sodbury to Cross Hands.

Boxwell Lodge, or Long Ash Toll Bar, 6 miles from Badminton, 4 from Wootten Underedge, $5\frac{1}{2}$ from Tetbury—road from Badminton to Minchin Hampton.

Bowood, $2\frac{1}{2}$ miles from Calne, 6 from Devizes, 15 from Badminton—right of the road.

Bushton, 4 miles from Wootton Bassett, 7 from Calne, 18 from Badminton—left of the road.

Calcot, $3\frac{1}{2}$ miles from Tetbury, $6\frac{1}{2}$ from Dursley, 9 from Badminton—on the road.

Castle Combe, 5 miles from Badminton, 6 from Chippenham, 10 from Chipping Sodbury—on the road.

Chavenage Green, 9 miles from Badminton, 2 from Tetbury, $3\frac{1}{2}$ from Minchin Hampton—left of the road from Minchin Hampton to Tetbury.

Chippenham Lodge, Bowood, $2\frac{1}{2}$ miles from Chippenham, 3 from Calne—right of the road.

Christian Malford, The Mermaid, 6 miles from Chippenham, 9 from Wooden Bassett, $11\frac{1}{2}$ from Badminton—on the road.

Coal Pit Heath, $10\frac{1}{2}$ miles from Badminton, 7 from Wickwar, $7\frac{1}{2}$ from Bristol—on the road from Bristol to Wickwar.

Codrington Village, $5\frac{1}{2}$ miles from Badminton, 11 from Bath—cross road.

Compton Bassett, $2\frac{1}{2}$ miles from Calne, $8\frac{1}{2}$ from Wootten Bassett, 20 from Badminton—right of the road.

Corsham, $9\frac{1}{2}$ miles from Bath, 10 from Badminton—on the Bath and London road.

Cross Hands, $3\frac{1}{2}$ miles from Badminton, $11\frac{1}{2}$ from Bath —on the road.

Dauntsey Turnpike, 6 miles from Malmesbury, 9 from Calne, 14 from Badminton—between Malmesbury and Calne.

Dodington Park, $4\frac{1}{2}$ miles from Badminton, $2\frac{1}{2}$ from Chipping Sodbury, 9 from Bath—right of the road from Badminton to Bath.

Draycot Park, 9 miles from Badminton, $4\frac{1}{2}$ from Chippenham, $4\frac{1}{2}$ from Malmesbury—right of the road from Chippenham to Malmesbury.

Dumb Post, 2 miles from Calne, 4 from Chippenham, 15 from Badminton—cross road.

Dyrham Park, $7\frac{1}{2}$ miles from Badminton, 7 from Bath, 12 from Chippenham—right of the road from Badminton to Bath.

Foss Gate, 4 miles from Badminton, 7 from Chippenham —on the road from Cirencester to Bath.

Foxley, 7 miles from Badminton, 2 from Malmesbury-cross road.

Giddy Hall, S_2^1 miles from Badminton, $4\frac{1}{2}$ from Chippenham, $4\frac{1}{2}$ from Marshfield—on the road from Chippenham to Marshfield.

Hare and Hounds, 6 miles from Badminton, $2\frac{1}{2}$ from Tetbury, 5 from Malmesbury—on the road from Badminton to Tetbury.

Hartham Park, 1 mile from Corsham, $9\frac{1}{2}$ from Bath, 9 from Badminton—right of the road from Corsham to Bath.

Hawkesbury Upton, 3 miles from Badminton, 4 from Wickwar, 4¹/₂ from Chipping Sodbury—cross road.

Hullavington, 7 miles from Badminton, 5 from Malmesbury, $6\frac{1}{2}$ from Chippenham—cross road.

Highway Common, $3\frac{1}{2}$ miles from Calne, 8 from Wootton Bassett, 17 from Badminton—right of the road.

Iron Acton, 9 miles from Badminton, $3\frac{1}{2}$ from Chipping Sodbury, 9 from Bristol—on the road to Old Passage.

Kellaways Mill, $1\frac{1}{2}$ mile from Chippenham, $7\frac{1}{2}$ from Malmesbury, 12 from Badminton.

Kington Langley, 10 miles from Badminton, 2 from Chippenham, 7 from Malmesbury—on the road from Chippenham to Malmesbury.

Kington St. Michael, $8\frac{1}{2}$ miles from Badminton, $2\frac{1}{2}$ from Chippenham—cross country.

Lackham, $2\frac{1}{2}$ miles from Chippenham, 5 from Calne—right of the road.

Langley Burrel, 11 miles from Badminton, $1\frac{1}{2}$ from Chippenham, $7\frac{1}{2}$ from Malmesbury—right of the road from Chippenham to Malmesbury.

Lansdown Arms, Sandy Lane, 5 miles from Chippenham, 5 from Devizes, 14 from Badminton—on the road.

Lower Woods, 5 miles from Badminton, $1\frac{1}{2}$ from Wickwar, 4 from Chipping Sodbury—left of the road from Wickwar to Chipping Sodbury.

Lyncham Green, 4 miles from Wootton Bassett, 11 from Chippenham, $15\frac{1}{2}$ from Badminton—on the road.

Maidford, $\tilde{3}$ miles from Malmesbury, 7 from Badminton—cross road.

Nantows Tump, 4 miles from Badminton, $4\frac{1}{2}$ from Wootton Underedge, 6 from Tetbury—road from Badminton to Minchin Hampton.

Newark Park, 7 miles from Badminton, 2 from Wootton Underedge—cross road.

New Park, 1 mile from Devizes, 9 from Chippenham, 20 from Badminton—right of the road.

Nibley, $2\frac{1}{2}$ miles from Chipping Sodbury, 9 from Bristol on the road.

North Wraxhall, 6 miles from Badminton, 8 from Bath, 8 from Chippenham—on the road from Chippenham to Bristol.

Petty France, 2 miles from Badminton, 14 from Bath, $14\frac{1}{2}$ from Stroud—road from Bath to Stroud.

Quemerford Turnpike, $1\frac{1}{2}$ mile from Calne, $11\frac{1}{2}$ from Marlborough, 18 from Badminton—on the road.

Rowde, 2 miles from Devizes, 8 from Chippenham, 19 from Badminton-on the road.

Silk Wood, 4 miles from Badminton, 4 from Tetbury, 6 from Malmesbury—road from Badminton to Minchin Hampton.

Siston Court, 11 miles from Badminton, 6 from Bristol, 14 from Chippenham—left of the road.

Shipton Moyne, 7 miles from Badminton, 2 from Tetbury, 3 from Malmesbury—right of the road from Tetbury to Malmesbury.

Stanton, $6\frac{1}{2}$ miles from Badminton, 4 from Chippenham, 6 from Malmesbury—left of the road from Chippenham to Malmesbury.

Stoke Park, $3\frac{1}{2}$ miles from Bristol, $6\frac{1}{2}$ from Sodbury—left of the road from Sodbury to Bristol.

Swallot's Turnpike, 6 miles from Wootton Bassett, 9 from Chippenham, 14 from Badminton—on the road.

Tetbury Newnton, $8\frac{1}{2}$ miles from Badminton, 10 from Cirencester—close to the town of Tetbury.

The George Inn, Sandy Lane, 6 miles from Chippenham, 4 from Devizes, 15 from Badminton-on the road.

Tiltup's Inn, 9 miles from Badminton, 3 from Minchin Hampton, 4 from Tetbury—left of the road from Minchin Hampton to Tetbury.

Tormarton or *Dodington* Ash, $4\frac{1}{2}$ miles from Badminton, $9\frac{1}{2}$ from Bath—on the road from Badminton to Bath.

^{\sim} Trouble House, $10\frac{1}{2}$ miles from Badminton, 2 from Tetbury, 8 from Cirencester—on the road from Badminton to Cirencester.

West Keynton, 4 miles from Badminton, $9\frac{1}{2}$ from Bath left of the road from Badminton to Bath.

Weston Birh, 3 miles from Tetbury, $5\frac{1}{2}$ from Badminton, 5 from Malmesbury—left of the road.

Wick Wick Rocks, 10 miles from Badminton, 6 from Bristol, 14 from Chippenham—on the road from Chippenham to Bristol.

Yate Rocks, 6 miles from Badminton, 2 from Chipping Sodbury, 2 from Wickwar—on the road.

Yale Toll Bar, 7 miles from Badminton, 1 from Chipping Sodbury, 3 from Wickwar—on the road from Chipping Sodbury to Wickwar. The Railway Station is at Chippenham.

Miles.

- 10 from Dursley to Tetbury.
- $4\frac{1}{2}$ from Tetbury to Mahnesbury.
- $13\frac{1}{2}$ from Malmesbury to Chippenham.
- 9 from Marshfield to Chippenham.
- 11 from Bristol to Marshfield.
- $10\frac{1}{2}$ from Bristol to Chipping Sodbury.
- $14\frac{1}{2}$ from Gloucester to Dursley.
- $10\frac{1}{4}$ from Cirencester to Tetbury.
- $11\frac{1}{2}$ from Bath to Cross Hands Inn.
- 15⁻ from Bath to Chipping Sodbury.
- $11\frac{1}{2}$ from Circncester to Malmesbury.
- 19[°] from Gloucester to Tetbury.
- 14 from Tetbury to Chipping Sodbury.

Proper Accommodation for Hunters and Race Horses will be found at the Inns at the following Places :---

Dursley, The Old Bell, The Castle.— Tetbury, The White Hart, The Talbot, The Three Cups.— North Nibley, The White Hart.— Wootton Underedge, The Swan, The White Lion.— Marshfield, Dixon's Stables.— Cross Hands Inn. — Malmesbury, The Lion.— Chippenham, The Angel.— Bath, The York House, The White Lion; Haddy's Livery Stables.— Swindon, The Goddard's Arms, The Bell.— Chipping Sodbury, The Portcullis.— Badminton, The Portcullis.— The Hare and Hounds.

BELVOIR HUNT.

KENNELS AT BELVOIR, 6 MILES FROM GRANTHAM.

Ancaster, $4\frac{1}{2}$ miles from Sleaford, 7 from Grantham—cross road.

Aswarby Park, $4\frac{1}{2}$ miles from Sleaford, 6 from Folkingham —on the road.

Barkston-in-the-Willows, $3\frac{1}{2}$ miles from Grantham, 10 from Sleaford—on the road from Grantham to Lincoln.

Barrowby, 2 miles from Grantham, 13 from Bingham left of the road.

Bayard's Leap, $5\frac{1}{2}$ miles from Sleaford, 10 from Grantham, 15 from Lincoln—on the road from London to Lincoln by Coltersworth.

Belton Park, 2 miles from Grantham, 11 from Sleaford on the road from Grantham to Lincoln.

Bitchfield, 3 miles from Corby, 6 from Grantham, 16 from Melton—cross country.

Bloxholm, $5\frac{1}{2}$ miles from Sleaford, 13 from Lincoln—cross road.

Boothby Hall, 4 miles from Corby, 5 from Grantham, 16 from Melton—cross country.

Bottesford, 7 miles from Bingham, $7\frac{1}{2}$ from Grantham —on the road.

Burton Coggles or Long Wood, $1\frac{1}{2}$ mile from Corby, 8 from Grantham, 15 from Melton—right of the North Road.

Caythorpe, 10 miles from Grantham, 16 from Lincoln on the Grantham and Lincoln Road near Fulbeck.

Cold Harbor, $3\frac{1}{2}$ miles from Grantham, 13 from Sleaford, 17

from Donnington—on the road from Grantham to Donnington. Coltersworth, 8 miles from Grantham, 13 from Stamford—

on the Great North Road.

Cranwell, $3\frac{1}{2}$ miles from Sleaford, 13 from Lincoln—left of the road.

Croxton Park, $6\frac{1}{2}$ miles from Melton, 10 from Grantham—right of the road.

Denton, $3\frac{1}{2}$ miles from Grantham, 12 from Melton—on the right of the road.

Dry Doddington, 6 miles from Newark, 9 from Grantham —left of the road.

Easton Park, 6 miles from Grantham, 14 from Melton, $14\frac{1}{2}$ from Stamford—on the Great North Road.

Eastwell, $5\frac{1}{2}$ miles from Melton, $10\frac{1}{2}$ from Grantham cross country.

Elton, $4\frac{1}{2}$ miles from Bingham, 10 from Grantham, 13 from Nottingham—on the road.

Evedon Wood, 3 miles from Sleaford, $9\frac{1}{2}$ from Tattershall right of the road.

Foston, 6 miles from Grantham, 8 from Newark-on the road.

Fulbeck, $10\frac{1}{2}$ miles from Newark, 11 from Grantham, 15 from Lincoln—on the road from Grantham to Lincoln.

Gipple, $4\frac{1}{2}$ miles from Grantham—on the old Ermine Street Road to Lincoln.

Goadby Park, $5\frac{1}{2}$ miles from Melton, 11 from Grantham — cross country.

Gonerby, 2 miles from Grantham, 12 from Newark-on the road.

Harby, $5\frac{1}{2}$ miles from Bingham, S from Melton, $11\frac{1}{2}$ from Nottingham—cross country.

Haverholme Priory, 4 miles from Sleaford, 9 from Tattershall-right of the road.

Herrings Lodge, 7 miles from Grantham, 8 from Melton-

Hough-on-lhe-Hill, $9\frac{1}{2}$ miles from Newark, 9 from Grantham, 17 from Lincoln—on the road from Grantham.

Hungerton Hall, 4 miles from Grantham, 12 from Melton —left of the road to Melton.

Irnham House, 1 mile from Corby, 8 from Grantham, 17 from Melton—cross country.

Kirby Laythorpe, $1\frac{1}{2}$ mile from Sleaford, 10 from Tattershall—left of the road from Sleaford to Swineshead.

Langar, 4 miles from Bingham, 10 from Nottingham, 10 from Melton—cross country.

Leadenham, 10 miles from Newark, 12 from Grantham, 14 from Lincoln—on the road from Grantham to Lincoln.

Lenton Village, 8 miles from Grantham, $5\frac{1}{2}$ from Folkingham—cross country.

Newton Toll Bar, 9 miles from Grantham, 11 from Donnington—on the road.

. North Rauceby, $3\frac{1}{2}$ miles from Sleaford, 9 from Grantham — cross country.

Piper Hole, $4\frac{1}{2}$ miles from Melton, 12 from Grantham cross country.

Plungar, 5 miles from Bingham, 9 from Melton, 11 from Nottingham—cross country.

Ponton, 3 miles from Grantham, $13\frac{1}{2}$ from Melton—on the Great North Road.

Ropsley Rise Wood, 5 miles from Grantham, 15 from Donnington—right of the road.

Sallby, $6\frac{1}{2}$ miles from Melton, $9\frac{1}{2}$ from Grantham—right of the road.

Scrimshaws Mill, 6 miles from Bingham, $9\frac{1}{2}$ from Grantham—right of the road. Somerby, 4 miles from Grantham, $16\frac{1}{2}$ from Donnington—right of the road.

Staunton, 7 miles from Newark, 8 from Grantham—cross road.

Stoke Park or Stoke Rochford, 6 miles from Grantham, 14 from Melton, 15 from Stamford—on the Great North Road.

Stonesby, 5 miles from Melton, 10 from Grantham-

Stratherne Point, $6\frac{1}{2}$ miles from Bingham, 9 from Melton, 12 from Nottingham—cross country.

Stubton, $4\frac{1}{2}$ miles from Newark, $10\frac{1}{2}$ from Grantham right of the road from Grantham to Newark.

System Park, 3 miles from Grantham, $10\frac{1}{2}$ from Sleaford on the road from Grantham to Lincoln.

Threekingham Toll Bar, $7\frac{1}{2}$ miles from Donnington, $12\frac{1}{2}$ from Grantham—on the road.

Three Queens, 6 miles from Grantham, 9 from Meltoncross country.

Weavers Lodge, 6 miles from Grantham, 10 from Sleaford —left of the road.

Miles.

 $\begin{array}{c} 14 \quad \text{from Newark.} \\ 11\frac{1}{2} \quad \text{from Sleaford.} \\ 12 \quad \text{from Folkingham.} \\ 20\frac{1}{2} \quad \text{from Folkingham.} \\ 20\frac{1}{2} \quad \text{from Corby.} \\ 16 \quad \text{from Melton.} \\ 21 \quad \text{from Melton.} \\ 21 \quad \text{from Stamford.} \\ 14\frac{1}{2} \quad \text{from Bingham.} \\ 24 \quad \text{from Nottingham.} \\ 21\frac{1}{2} \quad \text{from Lincoln.} \\ 25\frac{1}{2} \quad \text{from Tattershall.} \end{array}$

Proper Accommodation for Hunters and Race Horses will be found at the Inns at the following Places :---

Sleaford, The Angel, The George, The Lion Hotel. —Newark, The Elephant and Castle.—Coltersworth, The Angel, The Blue Lion.—Grantham, The George, The Angel, The Blue Horse.—Melton Mowbray, The George, The Bell and Swan, The Harborough Arms.—Folkingham, The Greyhound.

- 64

° x

OLD BERKSHIRE HUNT.

KENNELS AT TUBNEY, $4\frac{1}{2}$ MILES FROM ABINGDON, 7 FROM OXFORD.

the second company and company

Appleford, $1\frac{1}{2}$ mile from Didcot Junction Station, $1\frac{1}{2}$ from Abingdon Road Station—right of the line.

 $\overset{ \ }{\times} \quad \begin{array}{l} Badbury \ Hill, \ 2\frac{1}{2} \ \text{from Faringdon-leading to Coleshill.} \\ Basselsleigh, \ 4 \ \text{miles from Abingdon}, \ 5\frac{1}{2} \ \text{from Oxford-cross} \\ \text{road.} \end{array}$

 \times Baulking Green, 3 miles from Faringdon Road Station, $5\frac{1}{2}$ from Shrivenham Station—cross road.

Bean Wood, 3 miles from Oxford, $8\frac{1}{2}$ from Witney—on the road.

Becket House, 1 mile from Shrivenham Station, 5 from Faringdon-on the road.

×

X

Blake's Oaks, 3 miles from Oxford—on the Abingdon Road. Blowing Stone, 5 miles from Wantage, $5\frac{1}{2}$ from Shrivenham Station—cross road.

 \times Bowling Green Farm, $1\frac{1}{2}$ mile from Faringdon, 4 from Faringdon Road Station.

Bradley Farm, $3\frac{1}{2}$ miles from Oxford, 4 from the Kennel —on Faringdon Road.

 χ Buckland, 4 miles from Faringdon, $10\frac{1}{2}$ from Abingdon —on the road.

 \times Buscot Park, 3 miles from Faringdon, 3 from Lechlade—left of the road.

Cholsey Village, 3 miles from Wallingford Road Station, 4 from Didcot.

Cockthorpe Park, 3 miles from Witney, $9\frac{1}{2}$ from Oxford — cross road.

 χ Coleshill, $2\frac{1}{2}$ miles from Highworth, 4 from Faringdon —on the road, Compton, 3 miles from Shrivenham Station, 8 from Wantage-cross road.

Coxwell, $1\frac{1}{2}$ mile from Faringdon, $4\frac{1}{2}$ from Shrivenham Station—right of the road.

Coxwell Wood, $1\frac{1}{2}$ mile from Faringdon, 5 from Lechlade cross road.

Faringdon Clumps, $1\frac{1}{2}$ mile from Faringdon.

 \checkmark

K

¥ ¥

X

X

×

X

Х

Faringdon Road Stalion, 4 miles from Wantage, $5\frac{1}{2}$ from Faringdon—Great Western Railway.

Forcomb Hill, 31 miles from Oxford, 4 from the Kennel.

Frilford, $3\frac{1}{2}$ miles from Abingdon, 11 from Faringdon—on the lower road.

Fulford, 7 miles from Oxford, 7 from Wantage-on the road.

 $Fy field, 5\frac{1}{2}$ from Abingdon, $9\frac{1}{2}$ from Faringdon—on the road.

Hatford, $3\frac{1}{2}$ miles from Faringdon, $11\frac{1}{2}$ from Abingdon — cross road.

Hinton, 6 miles from Faringdon, $8\frac{1}{2}$ from Abingdon—left of the road.

Kingston Bagpuze, $6\frac{1}{2}$ miles from Abingdon, S from Faringdon—on the road

 χ Lamb and Flag, Longworth, 7 miles from Faringdon, $7\frac{1}{2}$ from Abingdon—on the road.

Leather Bottle, $\frac{1}{2}$ mile from Faringdon Road Station.

Little Coxwell, $1\frac{1}{2}$ mile from Faringdon, $4\frac{1}{2}$ from Shrivenham Station—right of the road.

 χ Longcol, $3\frac{1}{2}$ miles from Shrivenham Station, $4\frac{1}{2}$ from Faringdon—cross road.

Longworth, 8 miles from Abingdon, 8 from Faringdon -- cross road.

Marcham Park, $2\frac{1}{2}$ miles from Abingdon, 12 from Faringdon—on the lower road.

Nuncham, 6 miles from Oxford, 7 from Wallingford—right of the road.

⁷ Pusey, $4\frac{1}{2}$ miles from Faringdon, $9\frac{1}{2}$ from Abingdon right of the road.

Radcot Bridge, $2\frac{1}{2}$ from Faringdon, 9 from Burford—on the road.

Step Farm, 1 mile from Faringdon, 5 from Lechlade left of the road. Tar Wood, 4 miles from Witney, 7 from Oxford—cross road.

 \neq Tubney, $4\frac{1}{2}$ miles from Abingdon, 10 from Faringdon—on the road.

 \neq Uffington Village, $3\frac{1}{2}$ miles from Faringdon Road Station, 5 from Shrivenham Station—left of the line.

Wallingford Town End, 10 miles from Abingdon, 14 from Wantage.

 χ Watchfield, 1¹/₂ mile from Shrivenham Station, 4¹/₂ from Faringdon—left of the road from Shrivenham to Faringdon.

Wet Sandford, $3\frac{1}{2}$ miles from Oxford, $3\frac{1}{2}$ from Nuncham Park.

Wittenham Brick Kiln, 4 miles from Wallingford, 3 from Dideot Junction—cross road.

Wittenham Wood, $3\frac{1}{2}$ miles from Wallingford, $3\frac{1}{2}$ from Dideot Junction—cross road.

Wytham, $3\frac{1}{2}$ miles from Oxford, $8\frac{1}{2}$ from Witney—cross road.

Railway Stations on the Great Western Line: Didcot Junction, Abingdon Road, Oxford, Steventon, Wantage Road, Faringdon Road, and Shrivenham.

Proper Accommodation for Hunters and Race Horses will be found at the Inns at the following Places :---

Abingdon, The New Inn, The Crown and Thistle, The Lamb. — Witney, The Crown Inn, Staple Hall. — Faringdon, The Crown. — Ensham, The Red Lion. — Wantage, The Bear. — Oxford, The Mitre. — Wallingford, The Lamb. — Faringdon Road Station, Thompson's. — Kingston Bagpuze, The Hind's Head. — Pusey, The Pusey Inn. — Nuncham, Harcourt Arms. — Shrivenham, The Barrington Arms. — Wallingford Road Station, The Hotel. — Highworth, The Crown.

SOUTH BERKSHIRE HUNT.

KENNELS AT TILEHURST, $2\frac{1}{2}$ MILES FROM READING.

Aldermaston, 6 miles from King's Clere, $10\frac{1}{2}$ from Reading —on the road.

Ashamstead Village, 5 miles from Pangbourne Station, 6 from East Ilsley—cross road.

Basildon Park, $1\frac{1}{2}$ mile from Pangbourne Station, 6 from Wallingford—on the road.

Blade Bone Bucklebury, 6 miles from Newbury, $12\frac{1}{2}$ from Reading—cross road.

Bowden Farm, 2 miles from Pangbourne Station-Tattendon road.

Bradfield, 3 miles from Theale, $3\frac{1}{2}$ from Pangbourne Station—cross road.

Burghfield, $4\frac{1}{2}$ miles from Reading, 5 from Aldermaston — cross road.

Burnt Hill, 6 miles from Pangbourne Station, 7 from Newbury—cross road.

Compton, 2 miles from East Ilsley, 9 from Pangbourne Station-on the road.

De la Bere, 2 miles from Pangbourne Station, $8\frac{1}{2}$ from Aldermaston—cross road.

Hall Place, $3\frac{1}{2}$ miles from Maidenhead, $3\frac{1}{2}$ from Marlow—cross road.

Hamstead Norris, $4\frac{1}{2}$ miles from East Ilsley, 7 from Pangbourne Station—cross road.

Hare and Hounds, Beenham, 8 miles from Reading, 9 from Newbury—on the road.

Jacks Booth, $6\frac{1}{2}$ miles from Reading, 11 from Newbury —on the road.

Knowle Hill, $3\frac{1}{2}$ miles from Maidenhead, $9\frac{1}{2}$ from Reading —on the road.

Maidenhead Thicket, 2 miles from Maidenhead, 11 from Reading—on the road.

Marlston Farm, $5\frac{1}{2}$ miles from Newbury, 7 from East Ilsley — cross road.

Midgham House, 6 miles from Newbury, 11 from Reading —on the road.

Pinkney Green, 2 miles from Maidenhead, $3\frac{1}{2}$ from Marlow — cross road.

Stamford Street, 8 miles from Newbury, 10 from Reading — cross road.

Streatley, 3 miles from Pangbourne Station, 6 from Wallingford, 6 from East Ilsley—on the road.

Sulhampstead House, $6\frac{1}{2}$ miles from Reading, $11\frac{1}{2}$ from Newbury—left of the road.

Thatcham Gate, 3 miles from Newbury, 14 from Reading —on the road.

Theale, $4\frac{1}{2}$ miles from Reading, $12\frac{1}{2}$ from Newbury—on the road.

The Grotto, Basildon, $1\frac{1}{2}$ mile from Pangbourne Station, 6 from Wallingford—on the road.

Three Crowns, Bucklebury, 5 miles from Newbury, 13 from Reading—cross road.

Tidmarsh, 1 mile from Pangbourne, 2 from Theale.

Unhill, 2 miles from Streatley Station, 2 from Goring Station—on the Oxford road.

Upton Court, 2 miles from Aldermaston, $7\frac{1}{2}$ from Reading — cross road.

Westrop Green or Fence, 5 miles from Newbury, 14 from Reading—cross road.

Yattendon, 6 miles from East Ilsley, 6 from Pangbourne Station—cross road.

The Railway Stations on the Great Western Line are, Reading, Theale, Aldermaston, Woolhampton, Thatcham, Newbury, Pangbourne, Goring, and Wallingford Road.

Proper Accommodation for Hunters and Race Horses will be found at the Inns at the following Places :--

Maidenhead, The White Hart, The Bear.—Wokingham, The Rose.—Sunning Hill Wells.—Farnborough, The Tumbledown Dick.—Hartford Bridge Inn.—Winchfield Station.—Strathfieldsaye, The Wellington Arms, The New Inn.—Basingstoke, The Red Lion, The Angel.—Reading, The Railway Station, Chinnock's Livery Stables, The Bear.

Е

BRAMSHILL HUNT.

KENNELS AT BRAMSHILL HOUSE.

Bear Wood Lodge, $2\frac{1}{2}$ from Wokingham, $5\frac{1}{2}$ from Twyford Station (on the Great Western Railway), $5\frac{1}{2}$ from Reading—left of the road from Wokingham to Reading.

Bramshill House, The Kennels, $3\frac{1}{2}$ miles from Winchfield Station (on the South Western Railway), 10 from Reading, 11 from Bagshot, 11 from Basingstoke—left of the road from Reading to Odiham.

Brink Bridge, 5 miles from Maidenhead, 8 from Windsor, 11 from Reading—cross road.

Bull Marsh Court, $2\frac{1}{2}$ miles from Reading, 11 from Maidenhead—right of the road.

Casar's Camp, 4 miles from Wokingham, 4 from Bagshot, $6\frac{1}{2}$ from Farnborough Station (on the South Western Railway) cross road.

Crondall Marsh, $3\frac{1}{2}$ miles from Farnham, 4 from Odiham, 9 from Alton—cross road.

Crookham Street, $2\frac{1}{2}$ miles from Winchfield Station (on the South Western Railway), $3\frac{1}{2}$ from Odiham—cross road.

Dogmersfield, $1\frac{1}{2}$ mile from Odiham, 2 from Winchfield Station (on the South Western Railway), 6 from Farnham—left of the road from Odiham to Farnham.

Elvetham, 2 miles from Winchfield Station (on the South Western Railway), 10 from Bagshot, 10 from Basingstoke—left of the road.

Eversley Bridge, $5\frac{1}{2}$ miles from Winchfield Station (on the South Western Railway), $9\frac{1}{2}$ from Bagshot, $S\frac{1}{2}$ from Reading—cross road.

Farley Hill, $6\frac{1}{2}$ miles from Reading, 7 from Winchfield Station (on the South Western Railway), $11\frac{1}{2}$ from Basingstoke —left of the road from Reading to Odiham.

Farnborough Place or Station, 33 miles from London (on the South Western Railway).

Fleet Farm, $3\frac{1}{2}$ miles from Farnborough Station (on the South Western Railway), 4 from Winchfield Station (on the South Western Railway), 6 from Odiham—right of the South Western Railway.

Golden Farmer, $1\frac{1}{2}$ mile from Bagshot, 4 from Farnborough Station (on the South Western Railway)—on the Old Western Road.

Greywell Hill, 2 miles from Odiham, $4\frac{1}{2}$ from Winchfield Station (on the South Western Railway), 5 from Basingstoke between Basingstoke and Odiham.

Haines Hill, 2 miles from Twyford Station (on the Great Western Railway), 4 from Wokingham—cross road.

Hartford Bridge, 3 miles from Winchfield Station (on the South Western Railway), 9 from Bagshot, 10 from Basingstoke --on the road.

Hartley Row, 2 miles from Winchfield Station (on the South Western Railway), $4\frac{1}{2}$ from Odiham, 10 from Bagshot—on the road.

Hawley Green, 3 miles from Farnborough Station (on the South Western Railway), 5 from Bagshot—right of the South Western Railway.

Hinton Halch or House, $1\frac{1}{2}$ mile from Twyford Station (Great Western Railway), $4\frac{1}{2}$ from Wokingham, 6 from Reading —left of the Great Western Railway.

Holdshot Mill, $4\frac{1}{2}$ miles from Winchfield Station (on the South Western Railway), $9\frac{1}{2}$ from Reading—cross road.

Laurence Waltham, 5 miles from Maidenhead, 8 from Reading—left of the Great Western Railway.

Lock's Farm, $1\frac{1}{2}$ mile from Wokingham, $6\frac{1}{2}$ from Bagshotleft of the road from Ascot to Wokingham.

Loddon Bridge Farm, 3 miles from Twyford Station (on the Great Western Railway), 3 from Wokingham, 4 from Reading—right of the road from Wokingham to Reading.

Mortimer Fair Place, $7\frac{1}{2}$ miles from Reading, $\overline{8}\frac{1}{2}$ from Basingstoke—cross road.

New Warren House, 3 miles from Twyford Station (on the Great Western Railway), $11\frac{1}{2}$ from Windsor, 7 from Reading—cross road.

Odiham, $2\frac{1}{2}$ miles from Winchfield Station (on the South Western Railway), 7 from Basingstoke, 8 from Alton (a market town).

Pinge Wood, $3\frac{1}{2}$ miles from Reading, $12\frac{1}{2}$ from Basingstoke — cross road.

Riseley Mill, 6 miles from Winchfield Station (on the South Western Railway), 8 from Reading, $9\frac{1}{2}$ from Basingstoke—cross road.

Rye Common, $2\frac{1}{2}$ miles from Odiham, 5 from Farnham cross road, Sherfield Green, 5 miles from Basingstoke, 11 from Reading—on the road.

Silchester Dials, 7 miles from Basingstoke, $9\frac{1}{2}$ from Reading—cross road.

Slade Heath, $3\frac{1}{2}$ miles from Farnham, $5\frac{1}{2}$ from Odiham cross road.

Stag and Hounds, Binfield, 5 miles from Twyford Station (on the Great Western Railway), 8 from Reading, 10 from Windsor—on the road from Windsor to Reading.

Strathfieldsaye, 7 miles from Reading, 9 from Basingstoke —on the right of the road.

Swallow Field, $5\frac{1}{2}$ miles from Reading, 7 from Winchfield Station (on the South Western Railway), $10\frac{1}{2}$ from Basingstoke —on the road from Reading to Odiham.

The Bull, Arborfield, $\tilde{3}$ miles from Wokingham, $4\frac{1}{2}$ from Reading—cross road.

The Bull, Barkham, $2\frac{1}{2}$ miles from Wokingham, $6\frac{1}{2}$ from Reading—cross road.

West Green, 2 miles from Winchfield Station (on the South Western Railway), S from Basingstoke, $11\frac{1}{2}$ from Bagshot—left of the road from Basingstoke to Bagshot.

The White Hart, Frimley, $1\frac{1}{2}$ mile from Farnborough Station (on the South Western Railway), $4\frac{1}{2}$ from Bagshot—right of the South Western Railway.

White Waltham, $3\frac{1}{2}$ miles from Maidenhead, $9\frac{1}{2}$ from Reading, 8 from Windsor—left of the Great Western Railway.

Winchfield House or Station, 40 miles from London--on the South Western Railway.

The following Stations on the Great Western Railway and on the South Western Railway are available for various places of meeting in this Hunt :—

Great Western Railway.

 $\begin{array}{c} \text{Miles.}\\ \text{Maidenhead,} & 22\frac{1}{2}\\ \text{Twyford,} & 30\\ \text{Reading,} & 35 \end{array} \right\} \text{ from London.}$

South Western Railway.

Miles.

Farnborough, 33 Winchfield, 40 Basingstoke, 48

Proper Accommodation for Hunters and Race Horses will be found at the Inns at the following Places :--

Maidenhead, The White Hart, The Bear.—-Wokingham, The Rose.—-Sunning Hill Wells.—Farnborough, The Tumbledown Dick.—Hartford Bridge Inn.—Winchfield Station.—Strathfieldsaye, The Wellington Arms, The New Inn.—Basingstoke, The Red Lion, The Angel.

BROCKLESBY HUNT.

KENNELS AT BROCKLESBY PARK, $6\frac{1}{2}$ miles from caistor, 10 from great grimsby, $9\frac{1}{2}$ from barton-on-humber,

10 FROM BRIGG.

Blyton Village, $4\frac{1}{2}$ miles from Gainsborough, $6\frac{1}{2}$ from Kirton—on the road.

Cadney Bridge, 10 miles from Caistor, 3 from Brigg-left of the road.

Chace Hill, 10 miles from Barton, 13 from Grimsby-cross road.

Croxby Village, 5 miles from Caistor, $10\frac{1}{2}$ from Grimsby — cross road.

Elsham Hall, 4 miles from Brigg, 6 from Barton-on the road.

Fendy Wood, 6 miles from Grimsby, 11 from Louth—right of the road.

Girsby House, 6 from Rasen, 10 from Louth-right of the road.

Greyingham Barr, $2\frac{1}{2}$ miles from Kirton, $15\frac{1}{2}$ from Lincoln —on the road.

Hainton Hall, 5 miles from Rasen, 11 from Louthright of the road.

Hainton Le Vale, $6\frac{1}{2}$ miles from Rasen, 11 from Louth cross road.

Hatcliff Mill, 6½ from Grimsby, 9 from Caistor—cross road. Hendale Lodge, 5 miles from Caistor, 10 from Barton cross road.

Hingerby Wood, $4\frac{1}{2}$ miles from Market Rasen, 11 from Kirton—right of the road.

Kelsey R:ver Head, 4 miles from Caistor, 7 from Brigg-left of the road.

Kirmond, $5\frac{1}{2}$ miles from Rasen, 10 from Louth—on the road.

Laceby Cross Roads, $4\frac{1}{2}$ miles from Grimsby, $6\frac{1}{2}$ from Caistor—on the road.

Langmere Furze, $8\frac{1}{2}$ from Barton, 15 from Grimsby-cross road.

Laughton Wood, $6\frac{1}{2}$ miles from Gainsborough, 5 from Kirton—left of the road.

Linwood Warren House, 2 miles from Market Rasen, 13 from Louth-right of the road.

Little Limber Lodge, 6 miles from Caistor, $9\frac{1}{2}$ from Barton—on the road.

Nettleton Lodge, 2 miles from Caistor, 8 from Brigg-left of the road.

Newsham Lodge, 8 miles from Barton, 8 from Caistorleft of the road.

Normanby Clump, 4 miles from Caistor, $5\frac{1}{2}$ from Market Rasen—cross road.

Northorpe Station, 3 miles from Kirton, 8 from Gainsborough-on the road.

Ormsby Mill, 10 miles from Rasen, 5 from Louth-left of the road.

Pelham's Pillar, 2 miles from Caistor, 11 from Grimsby-left of the road.

Ravendale, 7 miles from Grimsby, 11 from Louth-right of the road.

Redbourne Hall, 2 miles from Kirton, 6 from Brigg-on the read.

Riby Cross Roads, 3 miles from Caistor, 6 from Grimsby-

Roxton Wood, 8 miles from Caistor, 9 from Grimsby-

Rye Hill, S miles from Barton, $12\frac{1}{2}$ from Grimby—left of the road.

Saxby Mill, $3\frac{1}{2}$ miles from Barton, 8 from Brigg—cross road.

Scartho Mill, 2 miles from Grimsby, 14 from Louth —on the road.

Swallow Cross Roads, 6 miles from Caistor, 8 from Grimsby-left of the road.

Swallow Village, $4\frac{1}{2}$ miles from Caistor, $6\frac{1}{2}$ from Grimsby —on the road.

Thonock Hall, $9\frac{1}{2}$ miles from Kirton, 2 from Gainsborough —left of the road.

Thorganby, $6\frac{1}{2}$ miles from Caistor, 9 from Grimsby—cross road.

Thornton Abbey, $5\frac{1}{2}$ miles from Barton, 15 from Grimsby —left of the road.

Usselby House, 3 miles from Market Rasen, $5\frac{1}{2}$ from Caistor —on the road.

Utterby Green, $4\frac{1}{2}$ miles from Louth, $11\frac{1}{2}$ from Grimsby —on the road.

Weelsby House, 2 miles from Grimsby, 15 from Louthleft of the road.

Willingham Corner Inn, $3\frac{1}{2}$ miles from Market Rasen, 11 from Louth—on the road.

Wootton House, 5 miles from Barton, $8\frac{1}{2}$ from Briggcross road.

Wrawby Mill, 2 miles from Brigg, 9 from Barton-right of the road.

Yarborough Camp, 7 miles from Brigg, 8 from Bartonright of the road. The Railway Stations on the Manchester, Sheffield, and Lincoln Line are, Lincoln, Market Rasen, Usselby, Holton, Moortown, North Kelsey, Howsham, Glandford Brigg, Kirton, Lindsey, Scawby, Barnetby, and Brocklesby.

Proper Accommodation for Hunters and Race Horses will be found at the Inns at the following Places :---

Caistor, The Red Lion, The Talbot, The George. Brigg, The Angel. Kirton-on-Lindsey, The George. Gainsborough, The White Hart. Redbourne, The Red Lion. Market Rasen, The White Hart. Louth, The King's Head, The Mason's Arms. Great Grimsby, The Marquis of Granby. Laceby, The Waterloo. Great Limber, near Brocklesby, The New Inn. Barton-on-Humber, The George. New Holland, The Yarborough Arms.



BURTON HUNT.

KENNELS AT BURTON, $2\frac{1}{2}$ MILES FROM LINCOLN.

Ashby, 7 miles from Sleaford, $9\frac{1}{2}$ from Lincoln—right of the road.

Auborn Village, $6\frac{1}{2}$ miles from Lincoln, 10 from Newark—left of the road.

Austacre Wood, $4\frac{1}{2}$ miles from Wragby, 11 from Lincoln—cross road.

Bardney, 9 miles from Lincoln, $9\frac{1}{2}$ from Horncastlecross country.

Blackmoor Causeway, 6 miles from Lincoln, 11 from Newark, 11 from Sleaford-cross country.

Blankney, 9 miles from Lincoln, 9 from Sleaford, 9 from Tattershall—cross country.

Boulsham, 1 mile from Lindsey, 15 from Newark-right of the road.

Branston Wood, $5\frac{1}{2}$ miles from Lincoln, 9 from Wragby left of the road from Lincoln to Sleaford, cross country. Brattleby, 6 miles from Lincoln, 12 from Gainsboro', 13 from Kirton—a by-road on the left of road from Lincoln to Kirton.

Caenby, $9\frac{1}{2}$ miles from Gainsborough, 11 from Lincoln on the Lincoln and Brigg Road.

Carleton-le-Moorland, 6 miles from Newark, 10 from Lincoln-by-road.

Coddington Plantation, 3 miles from Newark, $14\frac{1}{2}$ from Lincoln, 17 from Grantham—left of road Newark to Sleaford.

Coleby, 7 miles from Lincoln, 13 from Sleaford, 19 from Grantham—on the by-road from Lincoln to Grantham.

 $Digby, 6\frac{1}{2}$ miles from Sleaford, $7\frac{1}{2}$ from Tattershall, 12 from Lincoln—by-road.

Dunholme Corner, 5 miles from Lincoln, 6 from Wragby, 8 from Market Rasen—cross country.

Eagle Wood, 7 miles from Lincoln, $10\frac{1}{2}$ from Newark cross country on the right of road from Lincoln to Newark.

East Barkwith, 4 miles from Wragby, 8 from Market Rasen-on the road.

Faldingworth Grange, 5 miles from Market Rasen, 7 from Wragby, $9\frac{1}{2}$ from Lincoln—cross country.

Fiskerton Long Wood, 6 miles from Lincoln, 7 from Wragby—cross country.

Gate Burton, 4 miles from Gainsborough, 14 from Lincoln —left of the road.

Gautby, $4\frac{1}{2}$ miles from Horncastle, 6 from Wragby cross country.

Glentworth, 9 miles from Gainsborough, $S_{\frac{1}{2}}$ from Kirton, 10 from Lincoln—by-road left of road Lincoln to Kirton.

Goltho, 2 miles from Wragby, 10 from Lincoln, 10 from Horncastle—on the right of Wragby.

Green Man Inn, 8 miles from Lincoln, 9 from Sleaford—on the road from Lincoln to Sleaford.

Hackthorne House, 7 miles from Lincoln, $8\frac{1}{2}$ from Market Rasen—cross country.

Halfway House Newark Road, 8 miles from Lincoln, 8 from Newark-on the road.

Harmston, 6 miles from Lincoln, $12\frac{1}{2}$ from Newark, 20 from Grantham—on the Lincoln and Grantham Road.

Harpswell, 8 miles from Gainsboro', $11\frac{1}{2}$ from Lincoln, 12 from Market Rasen—on road from Gainsboro' to Market Rasen.

Kettlethorpe, $9\frac{1}{2}$ miles from Lincoln, 9 from Gainsboro', 10 from East Retford—left of the road from Lincoln to Gainsboro'.

F

Lea, 2 miles from Gainsborough, 9 from East Retford, 16 from Lincoln—on the road from Gainsborough to Lincoln.

Legsby, 4 miles from Market Rasen, 15 from Lincolncross road.

Linwood Church, $2\frac{1}{2}$ miles from Market Rasen, 6 from Wragby, 13 from Lincoln—cross country.

Magin Moor, 6 miles from Gainsborough-on the road to Market Rasen.

Martin by Blankney, 6 miles from Tattershall, 9 from Sleaford, 12 from Lincoln—cross country.

Midge Inn, $3\frac{1}{2}$ miles from Wragby, $6\frac{1}{2}$ from Horncastle on the road from Wragby to Horncastle.

7th-Mile Stone, Newark Road, 7 miles from Lincoln, 9 from Newark—on the road.

Sth-Mile Stone, Spittal Road, S miles from Lincoln, $14\frac{1}{2}$ from Kirton—on the road.

Minting Lodge, $3\frac{1}{2}$ miles from Wragby, 7 from Horncastle —right of the road.

Mr. Dudding's Plantation, Panton House, 3 miles from Wragby, 9 from Market Rasen, 12 from Lincoln—right of the road from Wragby to Louth.

Normanby, by Stow, $4\frac{1}{2}$ miles from Gainsborough, 12 from Lincoln—cross road.

North Carlton, 4 miles from Lincoln, 8 from Spittal-left of the road.

North Spring Wood, 7 miles from Horncastle, 6 from Lincoln—cross country.

Norton Place, 9 miles from Gainsborough, 12 from Lincoln, 10 from Market Rasen—on the Lincoln and Brigg road. Panton, 3 miles from Wragby, Sfrom Horncastle—cross road. Roulston Village, 7¹/₂ miles from Sleaford, 11 from Lincoln,

8 from Tattershall-by-road.

Saxelby, 6 miles from Lincoln, 12 from Gainsborough—on the road.

Scopwick, 8 miles from Sleaford, 10 from Lincoln—cross country.

Scotgrove Wood, 8 miles from Horncastle, 11 from Lincoln, 5 from Wragby—cross country.

Skellingthorpe, $3\frac{1}{2}$ miles from Lincoln—on the South of the Foss Dyke.

Somerby Hall, $2\frac{1}{2}$ from Gainsborough—on the road to Market Rasen.

Stainfield Hall, 41/2 miles from Wragby, 8 from Lincolncross country.

Stanleford Moor, 5 miles from Newark, 121 from Lincoln, 18 from Grantham-right of the road from Newark to Lincoln.

Sudbrook, 4 miles from Lincoln, 6¹/₂ from Wragby-on the road,

Swallow Beck, 3 miles from Lincoln, 13 from Newarkright of the road.

Swarford Bridge, 71 miles from Lincoln, 71 from Market Rasen-cross road.

Thonock House, 2 miles from Gainsborough, 18 from Market Rasen—left of the road.

Thorney, 7 miles from Lincoln, 12 from Tuxford-cross country.

Tile House Beck, 51 miles from Wragby, 10 from Lincolncross road.

Water Dyke House, 31 miles from Lincoln, 8 from Spittal -on the road.

 \longrightarrow Wellingore, 8¹/₂ miles from Sleaford, 9¹/₂ from Lincoln, 16¹/₂ from Grantham-on cross road from Lincoln to Grantham.

Wickenby, 5 miles from Wragby, 7 from Market Rasen, 10 from Lincoln—cross country.

Wragby, 10 miles from Lincoln, $10\frac{1}{2}$ from Horncastle-on the road.

Railway Stations : Lincoln, Market Rasen.

Miles.

(18 from Gainsborough.

19 from East Retford.

16 from Newark.

30 from Grantham by Newark, $21\frac{1}{2}$ by

Wellingore. Lincoln is $\langle 17\frac{1}{2}$ from Sleaford.

 $20\frac{2}{1}$ from Horncastle (by-road). 10 from Wragby. 25 from Louth.

154 from Market Rasen by Stainton.

Proper Accommodation for Hunters and Race Horses will be found at the Inns at the following Places :---

Lincoln, The Saracen's Head, The Monson's Arms, The White Hart above Hill, and Haines's below Hill.——Gains-borough, The White Hart.——Brigg, The Angel.——East Retford, The Robin Hood.——Horncastle, The Bull, The Red Lion, The Fighting Cocks.——Newark, The Elephant and Castle, The Spittal.____Sleaford, The Angel, The George.____ Louth, The King's Head. Wragby, The Turner's Arms. -----Grantham, The George.

MR. BRAND'S HUNT.

KENNELS AT THE HOO, $3\frac{1}{2}$ miles from luton, 2 from HARPENDEN.

Aldbury Village, 1 mile from Tring Station.

Aston $\hat{B}ury$, $3\frac{1}{2}$ miles from Stevenage, $6\frac{1}{2}$ from Hertford on the road.

Bendish, 5 miles from Luton, 5 from Hitchin, 10 from St. Alban's—cross road between Kimpton and King's Walden.

Berkhamstead Common, 1 mile from Berkhamstead—on the London and North Western Railway.

Breachwood, 1 mile from Markyate Street, 6 from Hemel Hempsted, 9 from St. Alban's—cross country.

Bricket Wood, 3 miles from St. Alban's, 4 from Watford-

Broad Water, $2\frac{1}{2}$ miles from Stevenage, $4\frac{1}{2}$ from Welwyn on the road.

Bower Heath, $1\frac{1}{2}$ mile from Harpenden, 4 from Luton, 8 from Hemel Hempstead—left of road from Luton to Wheathamstead.

Box Wood, 1 mile from Walkern, 2 from Stevenage—cross country.

Cheverell's Green, $\frac{1}{2}$ mile from Markyate Street, 6 from Hemel Hempsted—cross road from Markyate Street to Hempsted.

Chicksands, $1\frac{1}{2}$ mile from Shefford, 4 from Silso, 5 from Biggleswade—on the road to Bedford.

Coleman Green, $3\frac{1}{2}$ miles from Hatfield, 4 from St. Alban's, 4 from Welwyn—on the road from St. Alban's to Welwyn.

Colney Chapel, $\frac{1}{2}$ mile from London Colney, $1\frac{1}{2}$ from Colney Street, 4 from St. Alban's—between London Colney and Colney Street.

Colney Heath, 2 miles from Hatfield, 2 from London Colney, $3\frac{1}{2}$ from St. Alban's—cross road between Colney and Hatfield.

Datchworth, 2 miles from Watton, 3 from Welwyn, $5\frac{1}{2}$ from Hertford—cross road between Welwyn and Watton.

Digswell Hill, 4 miles from Welwyn, $4\frac{1}{2}$ from Hatfield—left of the road.

Farley Green, 1 mile from Luton, 3 from Markyate Street, $4\frac{1}{2}$ from Dunstable—right of road from Luton to Markyate Street.

Friar's or *Fly's Wash*, 2 miles from Markyate Street, $6\frac{1}{2}$ from St. Alban's—on the road.

Gaddesden, 3 miles from Hemel Hempstead, $2\frac{1}{2}$ from Berkhamstead Station—on the road from Hemel Hempstead to Leighton Buzzard.

Gorhambury, $2\frac{1}{2}$ miles from St. Alban's, 3 from Redbourn, $4\frac{1}{2}$ from Hemel Hempstead—on the road.

Haresfoot, 1 mile from Berkhamstead—between Berkhamstead and Chesham.

Harmer Green, 1 mile from Welwyn, $4\frac{1}{2}$ from Watton, 5 from Hertford—cross country.

Harpenden Common, $4\frac{1}{2}$ miles from St. Alban's, $5\frac{1}{2}$ from Luton—on the road.

Hexton, $6\frac{1}{2}$ miles from Luton, $7\frac{1}{2}$ from Ampthill—right of the road.

Hudnal Common, 1 mile from Little Gaddesden, $4\frac{1}{2}$ from Hemel Hempsted—on the road from Hempsted to Dagnal.

Kimpton Mill, 3 miles from Welwyn, 7 from Hitchin-left of the road.

King's Wood, 1 mile from Ampthill.

Langley Bottom, 4 miles from Hitchin, 5 from Welwyn-cross road.

Lilley Hoo, $4\frac{1}{2}$ miles from Hitchin, 8 from Dunstable cross road,

Luton Hoo, 2 miles from Luton, 3 from Harpenden—on the road.

No Man's Land, $3\frac{1}{2}$ miles from St. Alban's, 5 from Welwyn — cross road.

Offley Hoo, $3\frac{1}{2}$ miles from Hitchin, 5 from Luton—cross road.

Redbourn Common, $4\frac{1}{2}$ miles from St. Alban's, $8\frac{1}{2}$ from Dunstable—on the road.

Silsoe, 4 miles from Ampthill, $9\frac{1}{2}$ from Luton—on the road. Stanborough, $1\frac{1}{2}$ mile from Hatfield, $3\frac{1}{2}$ from Welwyn—on the road.

Stagenhoe, 5 miles from Hitchin, 5 from Welwyn-right of the road.

Tewin, 3 miles from Welwyn, 3 from Hertford—cross road between Welwyn and Hertford.

Three Houses, 3 miles from Welwyn, $6\frac{1}{2}$ from Hitchin—left of the road.

Warden Hill, $3\frac{1}{2}$ miles from Luton, 3 from Barton-in-the-Clay, 5 from Dunstable—right of road from Luton to Barton. Whipsnade, $2\frac{1}{2}$ miles from Dunstable, $5\frac{1}{2}$ from Berk-hamstead—cross road.

Wilstead or Willshamstead Wood, 1 mile from Willshamstead, 5 from Silso-right of road from Silso to Willshamstead.

Woolmer Green, 2 miles from Welwyn, 4 from Stevenage, 6 from Hertford—on the road from Welwyn to Stevenage.

Wrest Park, $4\frac{1}{2}$ miles from Ampthill, $9\frac{1}{2}$ from Luton—left of the road.

Railway Stations : Berkhamstead, Tring, the Aylesbury Junction, Leighton Buzzard.

Proper Accommodation for Hunters and Race Horses will be found at the Inns at the following Places :---

Kimpton, The Two Brewers. Welwyn, The White Hart. Luton, The George. St. Alban's, The Pea Hen. Hertford, The White Hart, The Salisbury Arms, The Dimsdale Arms. Hatfield, The Salisbury Arms, The Red Lion. Hatfield Woodside, The Greyhound. Stevenage, The White Horse. Hitchin, The Swan, The Crown. Berkhamstead, The King's Arms. Hemel Hempsted, The King's Arms, The Rose and Crown. Watford, The Essex Arms, The Rose and Crown. Harpenden, The Bull. Redbourne, The White Hart. Brickwall, near Welwyn, Messer's Hunting Stables.

CAMBRIDGESHIRE HUNT.

Abbotsley Downs, $3\frac{1}{2}$ miles from St. Neots, 5 from Potton .-- cross road.

Agden Wood, $2\frac{1}{2}$ miles from Kimbolton, $5\frac{1}{2}$ from St. Neots, $7\frac{1}{2}$ from Huntingdon-cross country.

⁷ Bleak Hall, ³ miles from Biggleswade, 5 from Baldock, 19 from Cambridge—on the road.

Brampton Wood, 4 miles from Huntingdon, 6 from Kimbolton—cross country.

Calfer Wood, 4 miles from Kimbolton, $6\frac{1}{2}$ from Huntingdon—cross country.

Caxton Gibbet, 1 mile from Caxton, 8 from Huntingdon, 10 from Cambridge—on the road from Cambridge to St. Neots.

Childerley Gate, $5\frac{1}{2}$ miles from Cambridge, 13 from St, Neots—on the road.

Conington, 6 miles from Huntingdon, $9\frac{1}{2}$ from Cambridgeright of the road.

Downing Arms, $6\frac{1}{2}$ miles from Royston, 9 from Biggleswade, 11 from Cambridge—on the road from Cambridge to Biggleswade.

Eltisley, 6 miles from St. Neots, 9 from Huntingdon, 12 from Cambridge-on the road from St. Neots to Cambridge.

Everton House, 2 miles from Potton, 6 from St. Neots, $15\frac{1}{2}$ from Cambridge—left of the road from Potton to St. Neots.

Galley Hill, Sutton, $1\frac{1}{2}$ mile from Potton, $2\frac{1}{2}$ from Biggleswade—left of the road.

Hardwick Arms, in Arrington Village, 6 miles from Royston, $10\frac{1}{2}$ from Cambridge, 15 from Huntingdon—on the road from Royston to Huntingdon.

Hayley Wood, 5 miles from Potton, 9 from Royston, $11\frac{1}{3}$ from Cambridge—cross road.

Henlow, 2 miles from Shefford, $4\frac{1}{2}$ from Biggleswade, 6 from Baldock—left of the road from Shefford to Baldock.

Hinxworth Place, 4 miles from Baldock, 5 from Biggleswade—right of the road.

Ickwell Green, 3 miles from Biggleswade, $8\frac{1}{2}$ from Bedford — cross country.

Kingston Village, $3\frac{1}{2}$ miles from Caxton, $S\frac{1}{2}$ from Cambridge—cross road.

Knapwell Grove, 9 miles from Cambridge, $9\frac{1}{2}$ from Huntingdon—cross road.

Kneesworth, $2\frac{1}{2}$ miles from Royston, 11 from Cambridge, $18\frac{1}{2}$ from Huntingdon—on the Royston and Huntingdon road.

Long Stanton, 6 miles from Cambridge, 10 from Huntingdon-right of the road.

Lymage Wood, 3 miles from Kimbolton, 7 from Huntingdon—cross road.

Maddingley, $3\frac{1}{2}$ miles from Cambridge, 15 from St. Neots —right of the road.

Midloe Wood, 4 miles from Kimbolton, 4 from St. Neots, 7 from Huntingdon—cross country.

Morden Heath, $2\frac{1}{2}$ miles from Royston, 7 from Baldock, $15\frac{1}{2}$ from Cambridge—right of the road.

Odsey House, 4 miles from Royston, $4\frac{1}{2}$ from Baldock, 17 from Cambridge—on the road.

Potton Wood, $1\frac{1}{2}$ mile from Potton, 7 from St. Neots, 13 from Cambridge—cross country.

Sandy Warren, 2 miles from Potton, 3 from Biggleswade, 19 from Cambridge—cross country.

Sheerhatch Wood, 5 miles from Biggleswade, 6 from Bedford-cross country.

Southill Park, 31 miles from Biggleswade, 11 from Shefford, 71 from Bedford-right of the road.

Staughton Bridge, 3 miles from Kimbolton, 41 from St. Neots, $S\frac{1}{2}$ from Huntingdon—on the road.

Stow Fox, 10 miles from Royston, 11 from Huntingdon, 10 from Cambridge-on the road from Royston to Huntingdon.

Tempsford, 5 miles from St. Neots, 6 from Biggleswade, 17 from Cambridge-on the North road.

Tetworth, 3 miles from Potton, 5 from St. Neots, 15 from Cambridge—cross country.

Toft Windmill, 6 miles from Cambridge, 13 from St. Neots, 13 from Huntingdon-cross country.

Two Pot House, $6\frac{1}{2}$ miles from Cambridge, 12 from St. Neots—on the road.

Waddon, 31 miles from Royston, 10 from Cambridgecross country.

Warden Village, 3 miles from Biggleswade, 3 from Shefford, 71 from Bedford—right of the road from Shefford to Bedford.

Waresley Village, 4 miles from Potton, 12 from Huntingdon, 13 from Cambridge—on the road.

Wheat Sheaf, Harlton, 6 miles from Cambridge, 81 from Royston, 14 from Biggleswade-on the road from Cambridge to Biggleswade.

Whitehall, 4 miles from St. Neots, $8\frac{1}{2}$ from Huntingdon, 14 from Cambridge-on the road from St. Neots to Cambridge.

Miles.

Biggleswade is $\begin{cases} \frac{8\frac{1}{2}}{2} \text{ from Baldock.} \\ \frac{3\frac{1}{2}}{2} \text{ from Potton.} \\ 11 \text{ from St. Neots.} \end{cases}$

Cambridge is $\begin{cases} 15\frac{1}{3} \text{ from Huntingdon.} \\ 18\frac{1}{2} \text{ from St. Neots.} \\ 13\frac{1}{4} \text{ from Royston.} \\ 21 \text{ from Biggleswade.} \end{cases}$

Proper Accommodation for Hunters and Race Horses will be found at the Inns at the following Places :-

Huntingdon, The George, The Chequers, The Fountain. -Cambridge, The Greyhound, The University Arms, The Hoop, The Red Lion, The Bull, The King's Head. ---- Bedford, The Swan. ---- Royston, The Red Lion, The Bull. ---- Newmarket, The Rutland Arms, The White Hart, The Golden Lion. ——Fenny Stanton, The George.

41

CARMARTHENSHIRE HUNT.

KENNELS AT LLANLWCH, 1 MILE FROM CARMARTHEN.

Abergwilly, 2 miles from Carmarthen-on the Llandilo road.

Altywallis, 10 miles from Carmarthen-on the Lampeter road.

Bankyfelin, $4\frac{1}{2}$ miles from St. Clare, 5 from Carmarthen —on the road.

Blenycoed, 7 miles from Carmarthen-left of Cardigan road.

Bronwydd Arms, 3 miles from Carmarthen — on the Cardigan road.

Conwill, 6 miles from Carmarthen-on the Cardigan road.

Cothey Bridge or Pont-ar Cothi, $6\frac{1}{2}$ miles from Carmarthen, $8\frac{1}{2}$ from Llandilo—on the road.

Cwm near Mydrim, $4\frac{1}{2}$ miles from Carmarthen—St. Clare's road.

Green Castle, $3\frac{1}{2}$ miles from Carmarthen—on the Llanstephan road.

Llanarthny, 9 miles from Carmarthen—on the lower Llandilo road.

Llandeveilog, $6\frac{1}{2}$ miles from Carmarthen—on the Swansea road.

Llangwilly Gate, 2 miles from Carmarthen-on the Lampeter road.

Llanpumpsaint, 6 miles from Carmarthen—left of the road to Lampeter.

Llanstephan, 8 miles from Carmarthen-Llanstephan road.

Llwynteg Gate, 1 mile from Carmarthen-on the old Cardigan road.

Morgan Arms, 4¹/₂ miles from Carmarthen—Cardigan road. Mydrim, 8 mile from Carmarthen—right of St. Clare's road. New Inn, Lampeter Road, 11 miles from Carmarthen, 12 from Lampeter—on the road.

Pass By, 4 miles from Carmarthen, 6 from St. Clare-on the St. Clear's road.

Penlan, 1 mile from Carmarthen-old Cardigan road.

Plough and Harrow, $2\frac{1}{2}$ miles from Carmarthen-old Cardigan Road.

Pontantwn, 5 miles from Carmarthen-Swansea road.

Raymond Lodge, 5 miles from Carmarthen—on the Swansea road.

Ricket's Mill, 5 miles from Carmarthen—right of St. Clare's road.

Stag and Pheasant, 5 miles from Carmarthen, 18 from Lampeter—on the road.

The Star, Llangannor, 1 mile from Carmarthen-lower Llandilo road.

White Mill, 4 miles from Carmarthen—on the Llandilo road.

Ystraed Lodge Gate, $1\frac{1}{2}$ mile from Carmarthen—on the Llanstephan road.

Proper Accommodation for Hunters and Race Horses will be found at the Inns at the following Places :--

Carmarthen, 'The Ivy Bush, The Boar's Head.——Conwill, St. Clare, Llanarthing, and Mydrim.

CRAVEN HUNT.

KENNELS AT GREENHAM, 1 MILE FROM NEWBURY.

Albourne Chase, 8 miles from Swindon, 8 from Hungerford —cross road.

Ashdown Park, $3\frac{1}{2}$ miles from Lambourne, 9 from Swindon —cross road.

×

Ashridge, $2\frac{1}{2}$ miles from East Ilsley, 7 from Newbury on the road.

Bedwin Brail, 7 miles from Marlborough, $9\frac{1}{2}$ from Ludgershall—cross road.

Brinslade, 5 miles from Marlborough, 11 from Ludgershall —right of the road.

Catmore Farm, 3 miles from East Ilsley, 9 from Lambourne—cross road.

7

20

Chisbury, 5 miles from Hungerford, 6 from Marlborough-cross road.

Coombe Wood, $6\frac{1}{2}$ miles from Hungerford, $10\frac{1}{2}$ from Andover — cross road.

Crookham, $4\frac{1}{2}$ miles from Kingsclere, $4\frac{1}{2}$ from Newbury—right of the road.

Domnington Gate or Castle, 1 mile from Newbury, $8\frac{1}{2}$ from East Ilsley—left of the road.

East $\check{W}oodhay$ Down, $6\frac{1}{2}$ miles from Hungerford, 9 from Kingsclere—cross road.

 $\bar{F}rox$ field, 3 miles from Hungerford, S from Marlborough on the road.

Hare and Hounds, Lambourne, $2\frac{1}{2}$ miles from Lambourne, $5\frac{1}{2}$ from Hungerford—cross road.

Haycroft, $3\frac{1}{2}$ miles from Hungerford, $5\frac{1}{2}$ from Newbury.

Henswood, 4 miles from Marlborough, 7 from Hungerford—left of the road.

Hermitage, 4 miles from Newbury, $6\frac{1}{2}$ from East Ilsley—cross road.

Hungerford Park, 1 mile from Hungerford.

Hunts Green, 3 miles from Newbury, 9 from Lambourne-

Knightsbridge, 3 miles from Kingsclere, 4 from Newbury —on the road.

Pen Wood, 3 miles from Newbury, 10 from Whitchurch on the road.

Prior's Court, $4\frac{1}{2}$ miles from Newbury, 5 from East Ilsley —right of the road.

Ramsbury Manor, 5 miles from Marlborough, 6 from Hungerford—right of the road.

Sidmonton Brick Kiln, $1\frac{1}{2}$ mile from Kingsclere, $7\frac{1}{2}$ from Newbury-cross road.

Sidmonton Common, $3\frac{1}{2}$ miles from Kingsclere, $5\frac{1}{2}$ from Newbury—cross road.

The Bells, Wickham, 4 miles from Newbury, 8 from Lambourne-on the road.

X

The Crown, Highclere, $5\frac{1}{2}$ miles from Newbury, S from Whitchurch—on the road from Newbury to Andover.

Tottenham Park, $5\frac{1}{2}$ miles from Marlborough, 10 from Ludgershall—left of the road.

Welford Wood, 7 miles from Newbury, 7 from East Ilsley — cross road.

West Woodhay, 5 miles from Hungerford, 10 from Kingsclere—cross road.

Proper Accommodation for Hunters and Race Horses will be found at the Inns at the following Places :---

Andover, The Star and Garter, The Catherine Wheel. Hungerford, The Black Bear. The Marlborough, The Castle, The Marlborough Arms. Newbury, The George and Pelican, The Three Tuns, The Jack of Newbury.

CRAWLEY & HORSHAM HUNT.

KENNELS AT CRAWLEY, 1 MILE FROM THE THREE BRIDGES STATION.

Ashfold Lodge, 1 mile from Three Bridges Station.

Balcombe Village, $4\frac{1}{2}$ miles from Cuckfield, $4\frac{1}{2}$ from Three Bridges Station—on the London and Brighton road.

Black Corner, $2\frac{1}{2}$ miles from Three Bridges Station, $7\frac{1}{2}$ from Reigate—on the road from London to Brighton through Horley.

Bolney Common, $9\frac{1}{2}$ miles from Hicksted, $8\frac{1}{2}$ from Crawley ---on the London and Brighton Road.

Brantridge, 4 miles from Cuckfield, 5 from Three Bridges Station—cross road.

Broadfield, 1 mile from Crawley Village-on the Brighton road.

Broadbridge Heath, 2 miles from Horsham-on the road to Guildford.

Capel Village, 6 miles from Dorking, 7 from Horsham—on the London road.

Charlwood Village, 3 miles from Crawley Village—left of the London road.

Coalhurst Lodge, 1 mile from Horsham—on the Brighton Road.

Crabbet Park, 1 mile from Three Bridges Station-left of the line from London to Brighton.

Crab Tree, 5 miles from Horsham, $6\frac{1}{2}$ from Henfield—on the road from Horsham to Brighton.

Crawley Village, $1\frac{1}{2}$ mile from Three Bridges Station, $8\frac{1}{2}$ from Reigate—on the London and Brighton road.

Cuckfield, $14\frac{1}{2}$ miles from Brighton, $38\frac{1}{2}$ from London—on the road.

Denne Park, 1 mile from Horsham-on the Worthing road.

Gravetye, 6 miles from Three Bridges Station, $\hat{\mathbf{S}}$ from Cuckfield—cross road.

Hayward's Heath, 2 miles from Cuckfield, a Station on the Brighton Railway.

Hoathley Village, 6 miles from Three Bridges Station, 7 from Cuckfield—cross road.

Holbrook, 2 miles from Horsham, 12 from Dorking-right of the road.

Holmbush Lodge, 4 miles from Horsham, 5 from Three Bridges Station—cross road.

Horsham Gate, $\frac{1}{2}$ mile from Horsham, 7 from Crawley—on the road.

Ifield Common, 1 mile from Crawley Village, 3 from Three Bridges Station, 8 from Horsham—cross road.

Kingsfold, $4\frac{1}{2}$ miles from Horsham, $8\frac{1}{2}$ from Dorking—on the road.

Lowfield Heath, 2 miles from Crawley Station, $6\frac{1}{2}$ from Reigate—cross road.

New Inn, Clinsfold, 4 miles from Horsham—on the Ockley Road.

Norfolk Arms Gate, 2 miles from Three Bridges Station, 6 from Cuckfield.

Nuthurst Village, 4 miles from Horsham, 4 from West Grinsted—cross road.

Ockley Court, 6 miles from Dorking, 7 from Horshamright of the road.

Peas Pottage Gate, 2 miles from Crawley, 7 from Cuckfield —on the road.

Pitt's Head near Bolney, $3\frac{1}{2}$ miles from Hicksted, $7\frac{1}{2}$ from Crawley—on the London and Brighton Road.

Plaw Hatch, 4 miles from East Grinsted, 9 from Uckfield —cross road.

Pound Hill, 1 mile from Three Bridges Station.

Rowfant House, 3 miles from Three Bridges Station, 5 from East Grinsted—cross road.

Rusper Village, 5 miles from Horsham, 6 from Three Bridges Station—cross road.

Slinfold, 4 miles from Horsham, 12 from Petworth—cross road.

Staplefield Common, 3 miles from Cuckfield, 6 from Crawley —on the road.

Star Inn, Horsham Common, 1 mile from Horsham town on the Crawley road.

Strood Park, 2 miles from Horsham—on the Guildford Road.

The Beeches, Handcross Village, 4 miles from Crawley, $5\frac{1}{2}$ from Cuckfield—left of the road.

The Cock, Southwater, 2 miles from Horsham, 3 from West Grinsted—on the London and Worthing road.

The Duke's Head, Copthorpe, 5 miles from Crawley Village, 9 from Godstone.

The Fox, Three Bridges, close to the Railway Station on the Brighton Line.

Tilgate Lodge, 2 miles from Three Bridges Station, $6\frac{1}{2}$ from Cuckfield—on the London and Brighton Road.

Turner's Hill, 3 miles from Three Bridges Station, 5 from Crawley, 4 from East Grinsted.

Warninglid Village, $4\frac{1}{2}$ miles from Hickstead, $7\frac{1}{2}$ from Crawley—left of the road.

Warnham Court, 2 miles from Horsham—on the London Road.

West Grinsted, 5 miles from Horsham, 8 from Steyning on the road.

Worth Park, 4 miles from Crawley, 2 from Three Bridges Station.

Worth Park, $1\frac{1}{2}$ mile from Three Bridges Station, $7\frac{1}{2}$ from Cuckfield—left of the London and Brighton road.

Wych Cross, $5\frac{1}{2}$ miles from East Grinsted, $7\frac{1}{2}$ from Uckfield—on the road.

Railway Stations on the Brighton Line : Three Bridges, Hayward's Heath.

Proper Accommodation for Hunters and Race Horses will be found at the Inns at the following Places :---

Crawley, The George.——Horsham, The King's Head.—— Three Bridges, The Fox.

CHESHIRE HUNT.

KENNELS AT SANDIWAY HEAD, $2\frac{1}{2}$ miles from Hartford Station.

......

Abbeyfield, 2 miles from Sandbach, 5 from Crewe Station.

Acton Village, 1 mile from Nantwich, 9 from Tarporley, 8 from Highway Side Station—on the road.

Alvanley, 3 miles from Frodsham, 8 from Chester-left of the road.

Appleton Hall, 2 miles from Warrington, 10 from Northwich, 3 from Moore Station-Warrington road.

Arley Hall, 5 miles from Northwich, 6 from Knutsford, 3 from Great Budworth—cross country.

Astle Hall, 5 miles from Knutsford, 7 from Macclesfieldright of the road.

Bartington Heath, 5 miles from Northwich, 6 from Warrington, $2\frac{1}{2}$ from Acton Station—on the Northwich and Runcorn road.

Beeston Castle, 3 miles from Tarporley, 10 from Nantwich, $\frac{1}{2}$ from Beeston Station—cross country.

Black Dog, 7 miles from Malpass, 7 from Chester—on the Chester and Barnhill road.

Bolesworth Castle, 4 miles from Malpass, 14 from Nantwich, 4 from Beeston Station—on the road.

Booth Lane Smithy, 1 mile from Sandbach, 3 from Middlewich, 7 from Crewe Station—on the road.

Booth's Obelisk, 2 miles from Knutsford, 10 from Macclesfield—on the road.

Bostock Green, 4 miles from Northwich, 2 from Middlewich, 4 from Hartford Station—on the road.

Bradfield Green, 5 miles from Nantwich, 2 from Minshull Vernon Station—on the Nantwich and Middlewich road.

Brereton Green, 4 miles from Knutsford, 4 from Middlewich, 2 from Holmes Chapel Station—cross country.

Bunbury Heath, 7 miles from Nantwich, 1 from Bunbury, 4 from Highway Side Station—cross road.

Castle Hill, 9 miles from Northwich, 6 from Weverham, 5 from Frodsham—cross country.

Cholmondeley Castle, 9 miles from Nantwich, 4 from Malpass, 6 from Beeston Station—cross country.

Crewe Hall, 5 miles from Nantwich, 5 from Sandbach, 1 from Crewe Station—right of the road.

Darnhall, 9 miles from Northwich, 14 from Nantwich, 3 from Over—cross country.

Davenham Hall, $2\frac{1}{2}$ miles from Northwich, 5 from Middlewich—on the road.

Delamere House, 6 miles from Northwich, 4 from Sandiway Head, 3 from Weverham—cross country.

Dudden Heath, 2 miles from Tarvin, 2 from Tarporley, 3 from Willington—on the road.

Dunham Massey, 2 miles from Altringham, 6 from Knutsford, 2 from Bucklow Hill—Northwich road.

Dutton Hall, 6 miles from Northwich, 6 from Runcorn, 3 from Preston Brook Station—on the Northwich and Runcorn road.

Fox and Barrel, 3 miles from Tarporley, 9 from Northwich, $3\frac{1}{2}$ from the Kennels—on the road.

Hankelow Hall, 4 miles from Nantwich, 3 from Audlem, S from Drayton-Nantwich road.

Hartford Bridge, $1\frac{1}{2}$ mile from Hartford Station, 2 from Northwich, 5 from Middlewich—on the road.

Hurleston Village, 2 miles from Nantwich, S from Tarporley, 1 from Acton—on the road.

Hatherton Lodge, $4\frac{1}{2}$ miles from Nantwich, 5 from Woore —right of the road.

High Legh, 9 miles from Northwich, 6 from Knutsford on the Knutsford and Warrington road.

Highway Side, 2 miles from Tarporley, 8 from Nantwich, $\frac{1}{2}$ from Highway Side Station of Crewe and Chester Railway.

Holdford Hall, 3 miles from Northwich, 4 from Knutsford ---on the road.

Holmes Chapel, 7 miles from Knutsford, 4 from Middlewich, near to the Crewe and Stockport Railroad.

Hough Green or Heath, 1 mile from Barford Station, 6 from Nantwich—left of the road.

Huxley Gorse, 12 miles from Nantwich, 3 from Tarporley, 6 from Tarvin—cross country.

Kelsall Toll Bar, 7 miles from Chester, 2 from Tarvin, 10 from Hartford Station—on the Chester road to Northwich.

Kinderton Guide Post, 2 miles from Middlewich, 3 from Holmes Chapel, 6 from Northwich—Holmes Chapel road.

Kingsley Windmill, 8 miles from Northwich, 4 from Weverham, 4 from Frodsham—cross country.

Manor House, $\frac{1}{2}$ mile from Middlewich, 4 from Sandbach, 11 from Nantwich, 2 from Minshull Vernon Station.

Marbury Hall, 2 miles from Northwich, 4 from Hartford Station—right of the road from Northwich to Warrington.

Mere Hall, 9 miles from Northwich, 2 from Knutsford, $1\frac{1}{2}$ from Bucklow Hill—Manchester road.

Mickledale, 1 mile from Frodsham, 9 from Chester, 10 from Northwich—left of the road from Frodsham to Chester.

Minshull Village, 6 miles from Nantwich, 6 from Middlewich, $2\frac{1}{2}$ from Minshull Vernon Station.

Norton Priory, 2 miles from Runcorn, 6 from Warrington, 2 from Preston Brook Station.

Oulton Park, 9 miles from Northwich, 3 from Tarporley, 7 from Hartford Station—cross country.

Ox Hayes Farm, 2 miles from Tarporley, 9 from Middlewich—cross road.

Peover Hall, 4 miles from Knutsford, 8 from Middlewichleft of the road.

Ravensmoor Windmill, $1\frac{1}{2}$ mile from Nantwich, $\frac{1}{2}$ from Acton—on the Nantwich and Cholmondeley road.

 \mathbf{H}^{-1}

Ridley's Toll Bar, 7 miles from Nantwich, 5 from Malpass —on the Whitchurch and Tarporley road.

Rocksavage, $2\frac{1}{2}$ miles from Frodsham, 3 from Runcorn, $3\frac{1}{2}$ from Preston Station—cross road.

Saighton, $4\frac{1}{2}$ miles from Chester, $8\frac{1}{2}$ from Tarporley—right of the road from Chester to Malpass.

Saltersford Bridge, 4 miles from Macclesfield, 8 from Knutsford, 2 from Chelford Station—on the road.

Sandiway Head, 5 miles from Northwich, 7 from Tarporley, 2 from Hartford Station—Northwich and Chester road.

Shipbrooke Bridge, 2 miles from Northwich, 1 from Davenham, 4 from Middlewich—cross country.

Sutton Penfold, 2 miles from Frodsham, 2 from Preston Brook Station—on the Frodsham and Warrington road.

Tabley House, $1\frac{1}{2}$ mile from Knutsford, 6 from Northwich, 7 from Altringham—on the road.

Tarporley, 9 miles from Nantwich, $10\frac{1}{2}$ from Chester—on the road.

Tarvin, 5 miles from Tarporley, 5 from Chester, 3 from Kelsall—on the road.

Tatton Hall, 2 miles from Knutsford, 4 from Altringham, 9 from Northwich—cross country.

The Abbey Arms, 10 miles from Northwich, 5 from Tarven, 4 from the Kennels—Chester road.

Three Greyhounds, 5 miles from Northwich, 3 from Davenham, 6 from Knutsford—cross country.

Tilstone Lodge, $1\frac{1}{2}$ mile from Tarporley, 8 from Nantwich —left of the road.

Toft Hall, $1\frac{1}{2}$ mile from Knutsford, 11 from Macclesfield on the road from Knutsford to Holmes Chapel.

Tweemlow Hall, 5 miles from Sandbach, $7\frac{1}{2}$ from Knustford — cross road.

Vale Royal, $1\frac{1}{2}$ mile from Hartford, $3\frac{1}{2}$ from Northwich, $5\frac{1}{2}$ from Middlewich—left of the road.

Walgerton Guide Post, 4 miles from Nantwich, 5 from Woore—on the road.

Warmingham Wood, 6 miles from Nantwich, 3 from Middlewich, 4 from Sandbach—cross country.

Wilkesley Village, 5 miles from Wrenbury, 3 from Audlem, 9 from Nantwich—Whitchurch road.

Wimboldsley, $1\frac{1}{2}$ mile from Minshull Vernon Station, 2 from Middlewich—cross road.

Wistaston Hall, 3 miles from Nantwich, $1\frac{1}{2}$ from Crewe Station—on the Nantwich and Santach road.

Withington Hall, 7 miles from Knutsfield, 5 from Macclesfield, 1 from Chelford Station—cross country.

Wrenbury Kennels, 5 miles from Nantwich, 6 from Audlem, 5 from Whitchurch—cross country.

Railway Stations, Manchester Line: Crewe, Sandbach, Holmes Chapel, and Chelford.—Chester Line: Nantwich, Calveley, Beeston, Tattershall, and Waverton.—Warrington Line: Minshull Vernon, Winsford, Hartford, Acton, Preston Brook, Moore, Basford.

 $\begin{array}{l} \text{Miles.} \\ \text{Tarporley is} \begin{cases} 10\frac{1}{2} \text{ from Chester.} \\ 9\frac{1}{2} \text{ from Nantwich.} \\ 10 \text{ from Northwich.} \\ 15\frac{1}{2} \text{ from Whitchurch.} \end{cases}$

Chester to Northwich 18 miles.
Runcorn to Northwich 12 miles.
Altringham to Northwich 13 miles.
Warrington to Northwich, by Stretton and Great Budworth, 11 miles.
Northwich to Middlewich 7 miles.
Northwich to Sandbach 12 miles.
Northwich to Manchester 21 miles.
Altringham to Manchester 8 miles.
Macclesfield to Nether Knutsford 11¹/₂ miles.
Sandbach to Nantwich 10¹/₂ miles.
Nantwich to Newcastle-under-Lyne 24¹/₂ miles.

Proper Accommodation for Hunters and Race Horses will be found at the Inns at the following Places :---

Knutsford, 'The George, The Angel.—Tarporley, The Swan.—Sandbach, The George, The Wheatsheaf.—Sandiway Head Inn.—Nantwich, The Legh Arms.—Chester, The Albion, The Royal Hotel; Tempest's Stables.—Whitchurch, The Lion.

COTTESMORE HUNT.

KENNELS AT COTTESMORE, $4\frac{1}{2}$ MILES FROM OAKHAM.

Ayston, 1 mile from Uppingham, $5\frac{1}{2}$ from Oakham, $15\frac{1}{2}$ from Melton—left of the road.

Barleythorpe, 1 mile from Oakham, $S_{\frac{1}{2}}^{1}$ from Melton—on the road.

Belton, 3 miles from Uppingham, 17 from Leicester, 15 from Melton-right of the road.

Brooke Hall, $2\frac{1}{2}$ miles from Oakham, 4 from Uppingham, 12 from Melton—cross country, left of the road.

Bull, Witham Common, 10 miles from Grantham, $11\frac{1}{2}$ from Stamford, 14 from Melton—on the Great North Road.

Burley, 2 miles from Oakham, $10\frac{1}{2}$ from Coltersworth, 11 from Melton—on the road.

Burton Coggles or Long Wood, $1\frac{1}{2}$ mile from Corby, 8 from Grantham, 15 from Melton—cross country, right of North Road.

Careby, $6\frac{1}{2}$ miles from Stamford, $6\frac{1}{2}$ from Corby—on the road.

Carlby Mill, 5 miles from Stamford, 5 from Bourn-on the road.

Casewick, 3 miles from Stamford, $5\frac{1}{2}$ from Market Deeping —left of the road.

Castle Bytham, $8\frac{1}{2}$ miles from Stamford, 12 from Grantham —right of North Road.

 \overline{C} lipsham, 9 $\frac{1}{2}$ miles from Stamford, 11 from Grantham, 15 from Melton—right of North Road.

Coles Lodge, 4 miles from Oakham, 5 from Uppingham, 11 from Melton—cross country.

Coltersworth, 8 miles from Grantham, 13 from Stamford, 14 from Melton—on the Great North Road.

Corby Toll Bar, 15 miles from Oakham, $9\frac{1}{2}$ from Bourn.

Cottesmore, $4\frac{1}{2}$ miles from Oakham, 14 from Grantham, $11\frac{1}{2}$ from Melton—cross country.

52

Edenham, $4\frac{1}{2}$ miles from Bourn, 5 from Corby—on the road.

Edith Weston, 5 miles from Oakham, 6 from Uppingham, $6\frac{1}{2}$ from Stamford—cross road.

⁷ Elsthorpe, $4\frac{1}{2}$ miles from Corby, $5\frac{1}{2}$ from Bourn—left of the road.

Empingham Old Wood, $4\frac{1}{2}$ miles from Stamford, S from Oakham, 16 from Melton—one mile left of the Great North Road.

Exton, $6\frac{1}{2}$ miles from Stamford, 5 from Oakham, 14 from Melton—left of the road from Oakham to Stamford.

Foster's Bridge, $5\frac{1}{2}$ miles from Stamford, $6\frac{1}{2}$ from Uppingham, 17 from Melton—on the road.

Glaston or Glayston, 2 miles from Uppingham, 10 from Stamford, 15 from Melton—on the road.

Greetham New Inn, 6 miles from Oakham, 7 from Coltersworth, 14 from Melton—on the road side.

Grimsthorpe Castle, 3 miles from Corby, 6 from Bournright of the road.

Hambleton, 3 miles from Oakham, 7 from Uppingham, 9 from Stamford—cross road.

Hanthorpe, 5 miles from Corby, 5 from Bourn-left of the road.

Holywell, 7 miles from Stamford, 14 from Grantham, 16 from Melton—right of North Road.

Horne Lane Toll Bar or Mill, 6 miles from Stamford, 15 from Grantham, 16 from Melton—Great North Road.

Irnham House, 1 mile from Corby, 8 from Grantham, 17 from Melton—cross country, right of North Road.

Knossington, 4 miles from Oakham, 8 from Melton—cross road.

Langham, 2 miles from Oakham, $7\frac{1}{2}$ from Melton—on the road.

Laund Wood, 6 miles from Uppingham, 15 from Leicester, 10 from Melton—right of the road.

Leesthorpe, $4\frac{1}{2}$ miles from Melton, $5\frac{1}{2}$ from Oakham—left of the road.

Little Dalby, 4 miles from Melton, $5\frac{1}{2}$ from Oakham—on the road.

Loddington Rise, 6 miles from Uppingham, 14 from Leicester, 11 from Melton—right of the road.

Lyndon, 4 miles from Oakham, 4 from Uppingham, 14 from Melton—cross country.

Manton, $3\frac{1}{2}$ miles from Uppingham, 3 from Oakham, $12\frac{1}{2}$ from Melton—on the road.

Market Overton, 7 miles from Oakham, 10 from Meltonleft of North Road.

Normanton Lodge, 6 miles from Stamford, $6\frac{1}{2}$ from Oakham, 16 from Melton—left of the road from Stamford to Oakham.

Owston Wood, 5 miles from Oakham, 11 from Leicester, 9 from Melton—right of the road, cross country.

Park House, $\overline{4}$ miles from Corby, 10 from Stamford, 11 from Grantham—cross country.

Pickworth, 6 miles from Stamford, 15 from Grantham, 16 from Melton—cross country.

Preston, $1\frac{1}{2}$ mile from Uppingham, 5 from Oakham, $14\frac{1}{2}$ from Melton—on the road.

Rocart, 4 miles from Oakham, 6 from Melton—left of the road.

Ryhall, 3 miles from Stamford, 9 from Bourn, 18 from Melton—on the road.

Scottlethorpe, 4 miles from Bourn, $5\frac{1}{2}$ from Corby—left of the road.

Seaton Windmill, 2 miles from Uppingham, 10 from Stamford, 17 from Melton-right of the road.

Somerby, 5 miles from Oakham, 12 from Leicester, $7\frac{1}{2}$ from Melton—cross country.

South Luffenham, $5\frac{1}{2}$ miles from Uppingham, $6\frac{1}{2}$ from Stamford, 16 from Melton—on the road.

Stocken Hall, 10 miles from Stamford, 11 from Grantham, 16 from Melton—right of North Road.

Stretton, 8 miles from Stamford, 13 from Grantham—right of the North Road.

Swayfield, 2 miles from Corby, 15 from Stamford—cross country.

Swinestead, 3 miles from Corby, 7 from Bourn-cross country, right of the road.

Teigh Lodge, 5 miles from Oakham, $S_{\frac{1}{2}}^{1}$ from Melton-

Thistleton, $8\frac{1}{2}$ miles from Oakham, $10\frac{1}{2}$ from Melton, $10\frac{1}{2}$ from Stamford—cross road.

Thurlby, $2\frac{1}{2}$ miles from Bourn, 5 from Market Deeping on the road.

Tickencote, 3 miles from Stamford, 18 from Grantham—left of North Road.

Tilton Wood, 9 miles from Uppingham, 11 from Leicester, $11\frac{1}{2}$ from Melton—right of the road, cross country.

Tolthorpe Oaks, 4 miles from Stamford, 9 from Bourn, 18 from Melton-left of the road from Stamford to Bourn.

Uffington Wood, $2\frac{1}{2}$ miles from Stamford, 6 from Market Deeping-left of the road.

Wardley Toll Bar, 2 miles from Uppingham, 18 from Leicester, 15 from Melton-on the road.

Whissendine, 4 miles from Oakham, 7 from Melton-right of the road from Oakham to Melton.

Whitwell, $4\frac{1}{2}$ miles from Oakham, 9 from Stamford, 16 from Melton-on the road.

Wing, 3 miles from Uppingham, 10 from Stamford, 14 from Melton—cross country.

Witchley Warren, 5 miles from Stamford, $7\frac{1}{2}$ from Oak-ham, 17 from Melton—left of the road from Stamford to Oakham.

Railway Stations: Melton and Stamford.

Miles.

Oakham is $\begin{cases} 6\frac{1}{2} \text{ from Uppingham.} \\ 9\frac{3}{4} \text{ from Melton.} \\ 12\frac{1}{2} \text{ from Melton.} \\ 15 \text{ from Corby.} \\ 18 \text{ from Leicester (cross country).} \\ 20\frac{3}{4} \text{ from Grantham.} \\ 21 \text{ from Bourn (cross country).} \\ 22 \text{ from Market Deeping.} \end{cases}$

Stamford is $11\frac{1}{2}$ miles from Bourn.

Proper Accommodation for Hunters and Race Horses will be found at the Inns at the following Places :---

Grantham, 'The George, The Angel, The Blue Horse. Melton Mowbray, The George, The Bell and Swan, The Harborough Arms.— Leicester, The Bell, The Swan with Two Necks, The Three Crowns.— Uppingham, The Falcon.— Market Harborough, The Angel, The Swan.— Stamford, The Royal Hotel, The Bull and Swan.— Kettering, The George, 'The White Hart.— Oakham, 'The Crown, The George.—Coltersworth, The Angel, The Blue Lion.— Witham Common, The Bull.—Greetham, The New Inn.— Bourn, The Angel.—Warket Deeping, 'The White Horse. -Peterborough, The 'Talbot.-Grimsthorpe, The Black Horse.

CRESSELLY HUNT.

KENNELS AT CRESSELLY, 7 MILES FROM PEMBROKE, 7 FROM TENBY.

Amroth, 15 miles from Pembroke, 5 from 'Tenby.

Blackpool Bridge, 12 miles from Pembroke, 11 from Tenby.

Bush, 1 mile from Pembroke, 11 from Tenby.

Cilgetty, 12 from Pembroke, 6 from Tenby.

Cilriw, 16 miles from Pembroke, 10 from Tenby.

Colby Lodge, 14 miles from Pembroke, 5 from Tenby.

Corston House, 4 miles from Pembroke, 14 from Tenby.

Cosheston, 2 miles from Pembroke, 10 from Tenby.

Freshwater East, $4\frac{1}{2}$ miles from Pembroke, 6 from Tenby

Knighton, 11 miles from Pembroke, 1 from Tenby.

Lamptrey, 2 miles from Pembroke, 8 from Tenby

Lawrenny Wood, 5 miles from Pembroke, 10 from Tenby.

Manorbier, 7 miles from Pembroke, 5 from Tenby. Norchard Gate, 7 miles from Pembroke, 3 from Tenby. North Wood, 9 miles from Pembroke, 11 from Tenby. Orielton, 3 miles from Pembroke, 13 from 'Tenby. Road Wood, 12 miles from Pembroke, 2 from Tenby. Stang, 7 miles from Pembroke, 8 from 'Tenby.

Wallaston Cross, 4 miles from Pembroke, 14 from Tenby.

*

Proper Accommodation for Hunters and Race Horses will be found at Pembroke and Tenby.

SOUTH DEVON HUNT.

KENNELS AT WOODOVIS, 4 MILES FROM TAVISTOCK.

Birch Wood, 2 miles from Tavistock.

Callington New Bridge, $1\frac{1}{2}$ mile from Callington, $6\frac{1}{2}$ from Liskeard—on the road.

Carpenter's Arms, Chillaton, 6 miles from Tavistock.

Dedham Bridge, 6 miles from Tavistock, 8 from Plymouth.

Dunterton, 5 miles from Launceston, 7 from Tavistock—right of the road.

Greystone Bridge, 4 miles from Launceston, 8 from Tavistock-on the rood.

Horse Bridge, 4 miles from Callington, 7 from Tavistock.

Long Cross, 2 miles from Milton Abbott, 5 from Tavistock.

Luscombe Plantation, 3 miles from Tavistock, $6\frac{1}{2}$ from Callington—cross road.

Newbridge Hill, Tavistock, 31 miles from Tavistock.

Pitland Corner, Heathfield, $2\frac{1}{2}$ miles from Tavistock.

Race Course, Whitchurch Down, 2 miles from Tavistock.

Southwood Buckland Abbey, 6 miles from Tavistock, 6 from Plymouth.

St. Ive Village, 4 miles from Callington, 4 from Liskeard —on the road.

Toll Bar, Morwell Down, 4 miles from Tavistock.

Viverdown, 2 miles from Callington, 6 from Saltash-cross road.

Proper Accommodation for Hunters and Race Horses will be found at Tavistock and Plymouth.

DONNINGTON HUNT.

KENNELS AT KEGWORTH, 6 MILES FROM LOUGHBOROUGH.

Aston Hall, 4 miles from Castle Donnington, $6\frac{1}{2}$ from Derby—cross road.

Barton Guide Post, 5 miles from Nottingham, 10 from Loughborough—cross country.

Belton Village, 6 miles from Loughborough, 7 from Ashby De La Zouch—cross road.

Blackfordby, 3 miles from Ashby De La Zouch, 7 from Burton—left of the road.

Breadsal Priory, 3 miles from Derby, $5\frac{1}{2}$ from Belper— -right of the road.

Breedon Cloud, 5 miles from Castle Donnington, 5 from Ashby De La Zouch—left of the road.

Bunny, 7 miles from Nottingham, 8 from Loughborough on the road.

Calke Abbey, 5 miles from Ashby, $9\frac{1}{2}$ from Derby—left of the road.

Cavendish Bridge, 4 miles from Kegworth, 7 from Derby, 10 from Nottingham--on the road from Kegworth to Derby.

Chaddesden Hall, 2 miles from Derby—on the road from Derby to Nottingham.

Clifton Village, 3 miles from Nottingham, 8 from Castle Donnington—cross country in the direction of Loughborough.

Coleorton Hall, 2 miles from Ashby De La Zouch, 10 from Loughborough—on the road.

Colston Basset, $9\frac{1}{2}$ miles from Nottingham, 10 from Melton — cross road.

Costock Village, $5\frac{1}{2}$ miles from Loughborough, $9\frac{1}{2}$ from Nottingham—on the road.

Cotes Toll Bar, $1\frac{1}{2}$ mile from Loughborough, $7\frac{1}{2}$ from Kegworth—on the road from Loughborough to Nottingham.

Gotham Village, 7 miles from Nottingham, 7 from Loughborough-cross road.

Gracedieu,^{*}5 miles from Ashby, 5 from Loughborough—on the road.

Hartshorn Village, 4 miles from Ashby De La Zouch, 6 from Burton-right of the road from Ashby to Burton.

Hathern Turn, 3 miles from Loughborough, 3 from Kegworth, 10 from Ashby De La Zouch—left of the road from Loughborough to Kegworth.

 $\bar{k}egwort\bar{h}$, 6 miles from Loughborough—on the road to Derby.

Kitbourne Village, 2 miles from Belper, $6\frac{1}{2}$ from Derbycross road.

Langley Priory, $3\frac{1}{2}$ miles from Castle Donnington, 7 from Ashby De La Zouch, 6 from Kegworth Station—cross road.

Leek Pit House, 5 miles from Loughborough, 8 from Nottingham—cross country.

Little Eaton, 3 miles from Derby, 10 from Alfreton—on the road.

Lockington Hall, 1 mile from Kegworth, 10 from Derby on the road.

Lount Toll Bar, 3 miles from Ashby De La Zouch, 6 from Castle Donnington—on the road.

Moira Baths, $3\frac{1}{2}$ miles from Ashby De La Zouch, $6\frac{1}{2}$ from Burton—on the road.

Morley Toll Bar, $4\frac{1}{2}$ miles from Derby—on the road from Derby to Mansfield.

 \dot{Mr} . Sandy's House, Holme Lane, Notts, or Manvers Arms, Ratcliffe-on-Trent, $3\frac{1}{2}$ miles from Nottingham, $4\frac{1}{2}$ from Bingham—on the road.

Plumtree Village, 6 miles from Nottingham, 13 from Melton —on the road.

Prestwold, 3 miles from Loughborough, 12 from Melton—right of the road from Loughborough to Nottingham.

Ravenstone, $3\frac{1}{2}$ miles from Ashby De La Zouch—on the road from Ashby De La Zouch to Leicester.

Redwood Gate, 4 miles from Castle Donnington, $6\frac{1}{2}$ from Ashby De La Zouch—left of the road from Castle Donnington to Ashby De La Zouch.

Risley, $7\frac{1}{2}$ miles from Derby, S from Nottingham—on the road.

Shipley, $4\frac{1}{2}$ miles from Belper, 6 from Derby, 8 from Alfreton—cross country, right of the road from Derby to Alfreton. Smisby, 1 mile from Ashby De La Zouch, $13\frac{1}{2}$ from Derby --left of the road.

Stanford Park, 3 miles from Loughborough—in the direction of Nottingham.

Stanton-by-Dale, $8\frac{1}{2}$ miles from Derby, 8 from Nottingham —left of the road.

Staunton Harrold, $4\frac{1}{2}$ miles from Ashby De La Zouch, $10\frac{1}{2}$ from Derby—on the road from Ashby to Derby.

Swarkestone Bridge, $5\frac{1}{2}$ miles from Derby, $5\frac{1}{2}$ from Castle Donnington, 8 from Ashby De La Zouch—on the road from Derby to Ashby De La Zouch.

Thrumpton, 7 miles from Nottingham, 8 from Loughborough-left of the road from Nottingham to Castle Donnington.

Ticknall Village, 5 miles from Ashby De La Zouch, 8 from Derby, 6 from Castle Donnington—left of the road from Ashby De La Zouch to Derby.

West Hallam, 7 miles from Nottingham, 9 from Derby, 10 from Belper—cross country.

White Horse Wood, $4\frac{1}{2}$ miles from Loughborough, $7\frac{1}{2}$ from Ashby De La Zouch—on the road.

Wilson Village, 2 miles from Castle Donnington, 7 from Ashby De La Zouch-right of the road.

Wooden Box, 4 miles from Ashby De La Zouch, 5 from Burton-on the road.

Zouch Mills, 2 miles from Kegworth, 4 from Loughborough —left of the road.

The Railway Stations are at Loughborough, Kegworth, Long Eaton, Beeston, Nottingham, Sawley, Borrowash, Spondon, Derby, Duffield, and Belper.

The First Class Stations at which horses can be put on or taken off are—On the Midland Counties Railway: Loughborough, Nottingham, and Derby.—On the Birmingham and Derby Railway: Burton.

Swarkeston Bridge is neutral with the Donnington and Mr. Meynell.

Bunny is neutral with the Donnington and the Quorn.

Miles.Castle Donnington is9 from Derby.12 from Nottingham.9 from Loughborough. $9\frac{1}{2}$ from Ashby.25 from Leicester.Nottingham to Loughborough $15\frac{1}{4}$ miles.Loughborough to Ashby $12\frac{1}{4}$ miles.Tamworth to Ashby $13\frac{1}{2}$ miles.Atherstone to Ashby 14 miles.Derby to Nottingham 15 miles.

Proper Accommodation for Hunters and Race Horses will be found at the Inns at the following Places :---

Nottingham, The Flying Horse, The Maypole, The Windmill, The George the Fourth, The White Lion, Kewney Stables.—Derby, The Bell, The King's Head.—Casile Donnington, The Rawdon Hotel.—Kegworth, The Horse and Groom, The Flying Horse.—Loughborough, The King's Head, The Black Horse.—Melton, The George, The Bell and Swan, The Harborough Arms.—Syston Railway Station. —Leicester, The Bell, The Swan-with-two-Necks, The Three Crowns.

SOUTH DOWN HUNT.

KENNELS AT EASTBOURNE, 19 MILES FROM HASTINGS, 21 FROM BRIGHTON.

~~~~~~~~~~~~~~~~~

Alpiston Race Course.

Alfriston, 6 miles from Eastbourne, S from Lewes-cross road.

.*Ashcombe*, 2 miles from Lewes,  $5\frac{1}{2}$  from Brighton—on the road.

Barley Mow, Semelstone,  $6\frac{1}{2}$  miles from Lewes,  $8\frac{1}{2}$  from Eastbourne-cross road.

Beddingham Hill,  $4\frac{1}{2}$  miles from Lewes, 5 from Seafordon the road.

Berwick Common,  $7\frac{1}{2}$  miles from Lewes,  $7\frac{1}{2}$  from Eastbourne-cross road.

Bourn Hill, 1 mile from the Kennels, 16 from Lewes.

Exceat Bridge,  $2\frac{1}{2}$  miles from Seaford, 6 from Eastbourne -on the road.

Folkington Cross Roads, 1 mile from Polegate Station. Hellingley, 2 miles from Hailsham, 10 from Lewes-right of the road.

Jevington Holt, 3 miles from Eastbourne, 6 from Seaford -cross road.

King's Head Hailsham, 7 miles from Eastbourne, 12 from Lewes-cross road.

Laughton Pound, 6 miles from Lewes,  $6\frac{1}{2}$  from Hailsham -on the road.

Mickleham Common, 8 miles from Eastbourne,  $8\frac{1}{2}$  from Lewes-cross road.

Pevensey Railway Station, 10 miles from Hastings, 221 from Brighton.

Polegate, 14 miles from Hastings, 19 from Brighton-near the Railway Station.

Preston Mill, 1 mile from Brighton.

Seaford, 10 miles from Eastbourne, 121 from Brightonon the road.

Trevor Arms, Glynde Station,  $2\frac{1}{2}$  miles from Lewes.

Windmill Hill, 8 miles from Battel, 91 from Eastbournecross road.

Windore Hill, 7 miles from Eastbourne,  $8\frac{1}{2}$  from Lewescross road.

Proper Accommodation for Hunters and Race Horses will be found at the Inns at the following Places :---

Brighton, Holman's Livery Stables, Bird's Livery Stables. -Lewes, The White Hart, The Black Horse. --- Eastbourne, The Lamb.

MR. DRAKE'S HUNT.

KENNELS AT BUCKNELL, 3 MILES FROM BICESTER.

Ardley,  $3\frac{1}{2}$  miles from Bicester, 7 from Brackley 14 from Oxford—on the road from Oxford to Brackley.

Arncott Bridge,  $3\frac{1}{2}$  miles Bicester, 10 from Thame, 13 from Aylesbury—cross country.

Astrop House, 5 miles from Brackley,  $5\frac{1}{2}$  from Banbury, 11 from Bicester—left of the road from Banbury to Bicester.

Aynhoe, 3 miles from Deddington, 12 from Buckingham, 8 from Bicester—on the right of the road.

Barley Mow, 3 miles from Brackley, 7 from Bicester, 8 from Buckingham—on the road from Buckingham to Deddington.

Barton Common, 4 miles from Buckingham,  $6\frac{1}{2}$  from Bicester—cross country.

Bicester Windmill, 1 mile from Bicester, 10 from Buckingham—on the road side.

Bletchington, 3 miles from Woodstock, 6 from Bicester, 8 from Oxford—cross country.

Boarstall Wood or Village, 6 miles from Bicester, 7 from Thame, 8 from Oxford—cross country.

Bourton Village, 3 miles from Banbury, 11 from Southam —on the road.

Brill, 6 miles from Bicester, 7 from Thame, 10 from Oxford — cross country.

Byfield Bar,  $6\frac{1}{2}$  miles from Daventry,  $9\frac{1}{2}$  from Banbury, 14 from Learnington—on the road from Daventry to Banbury.

Charlton Newbottle,  $3\frac{1}{2}$  miles from Brackley, 7 from Banbury,  $9\frac{1}{2}$  from Bicester—cross country.

Charndon Common, 7 miles from Buckingham, 7 from Bicester—cross road.

63

Chesterton, 2 miles from Bicester, 10 from Oxtord-right of the road.

Chilton, 5 miles from Thame, 8 from Aylesbury, 10 from Bicester—cross country.

Chipping Warden, 7 miles from Banbury, 10 from Daventry, 17 miles from Learnington-on the road from Daventry to Banbury.

Collcolt Village, 5 miles from Bicester, 10 from Brackley, 12 from Oxford—left of the road from Bicester to Enstone.

Croughton, 5 miles from Deddington, 8 from Bicester, 10 from Buckingham—on the road from Buckingham to Deddington.

Edgcot,  $7\frac{1}{2}$  miles from Bicester, 10 from Buckingham cross country.

Evenly, 1 mile from Brackley, 6 from Buckingham—left of the road.

Eythorpe,  $2\frac{1}{2}$  miles from Aylesbury, 14 from Bicestercross country.

Farthingho, 4 miles from Brackley, 5 from Banbury, 12 from Bicester—on the road.

Fenny Compton, 6 miles from Southam, 8 from Banbury,  $12\frac{1}{2}$  from Learnington—on the road.

<sup>2</sup> Finmere, 4 miles from Buckingham,  $6\frac{1}{2}$  from Bicester, 10 from Deddington—on the road from Buckingham to Deddington.

Fringford Bridge,  $4\frac{1}{2}$  miles from Bicester,  $6\frac{1}{2}$  from Buckingham—on the road.

Fritwell, 4 miles from Deddington, 5 from Bicester, 12 from Buckingham—cross country.

Gibraltar, 3 miles from Woodstock, 7 from Bicester, 8 from Oxford—cross country.

Grendon, 7 miles from Bicester, 9 from Aylesbury—left of the road from Bicester to Aylesbury.

Ham Green, 8 miles from Aylesbury,  $8\frac{1}{2}$  from Bicester—on the road.

Helidon, 4 miles from Daventry, 5 from Southam,  $11\frac{1}{2}$  from Learnington—cross country,

*Hinton-in-the-Hedges*,  $1\frac{1}{2}$  mile from Brackley,  $7\frac{1}{2}$  from Banbury—cross road.

Horton Common, 6 miles from Oxford, 8 from Thame, 8 from Bicester—cross country.

Islip, 6 miles from Oxford, 7 from Bicester-cross country.

Kirtlington Roundabout,  $3\frac{1}{2}$  miles from Bicester, 11 from Oxford—between Middleton Park and Kirtlington Park.

Lower Boddington, 8 miles from Southam, 8 from Banbury, -cross road.

Lower Shuckborough, 5 miles from Daventry, 5 from Southam,  $11\frac{1}{2}$  from Learnington—left of the road from Southam to Daventry

Ludgershall, 7 miles from Bicester,  $10\frac{1}{2}$  from Aylesbury, 14 from Oxford—cross country.

Menmarsh Guide Post,  $4\frac{1}{2}$  miles from Thame, 7 from Oxford,  $9\frac{1}{2}$  from Bicester—cross country.

 $\mathcal{M}idd\overline{l}eton$  Cheney, 4 miles from Banbury, 6 from Brackley, 13<sup>1</sup>/<sub>2</sub> from Bicester—left of the road.

*Middleton Toll Bar*, 9 miles from Brackley, 12 from Oxford,  $4\frac{1}{2}$  from Bicester—on the road.

Mixbury Lodge or Gate, 2 miles from Brackley, 6 from Buckingham, 7 from Bicester—on the road side.

**Priors Marston**,  $5\frac{1}{2}$  miles from Southam,  $5\frac{1}{2}$  from Daventry, 12 from Learnington—cross country.

Rycote,  $2\frac{1}{2}$  miles from Thame, 10 from Oxford,  $10\frac{1}{2}$  from Aylesbury—on the road from Thame to Wallingford.

Shelswell,  $5\frac{1}{2}$  miles from Bicester,  $6\frac{1}{2}$  from Buckingham, 5 from Brackley—cross country.

Souldern Gate, 4 miles from Deddington, 7 from Bicester, 12 from Buckingham—on the road.

Stratton Audley, 3 miles from Bicester, 8 from Brackley, 8 from Buckingham—right of the road.

Swift's House or Stoke Village, 4 miles from Bicester,  $5\frac{1}{2}$  from Deddington, 10 from Buckingham—cross country.

Thame, Town End, 10 miles from Aylesbury, 13 from Oxford—Post Town.

Thenford House, 4 miles from Banbury,  $5\frac{1}{2}$  from Brackley —left of the road.

Trafford Bridge, 7 miles from Banbury,  $10\frac{1}{2}$  from Daventry, 14 from Blisworth—cross country.

Tusmore, 5 miles from Brackley, 5 from Bicester, 9 from Buckingham—left of the road from Brackley to Buckingham.

Tythorpe, 2 miles from Thame, 9 from Aylesbury, 15 from Oxford—cross country.

Waddesden,  $6\frac{1}{2}$  miles from Aylesbury, 10 from Bicester on the road.

Warden Kennel, at Chipping Warden.

*Warkworth Village*,  $1\frac{1}{2}$  mile from Banbury,  $7\frac{1}{2}$  from Brackley—cross road.

Walerperry Common,  $4\frac{1}{2}$  miles from Thame, 7 from Oxford,  $9\frac{1}{2}$  from Bicester—cross country.

Weston Peat Pits or Weston-on-the-Green, 4 miles from Bicester,  $1\frac{1}{2}$  from Oxford—right of the road.

White Cross Green, 6 miles from Bicester, 7 from Oxford, 13 from Aylesbury—cross country.

The Stations on the London and Birmingham Railway, within reach of several Places of Meeting in this Hunt, are, Aylesbury, Weedon, and Wolverton. 'The latter is 10 miles from Buckingham.

Miles.

Bicester is  $\begin{cases} 20 & \text{from Banbury.} \\ 14 & \text{from Deddington.} \\ 10\frac{1}{2} & \text{from Brackley.} \\ 11\frac{1}{2} & \text{from Buckingham.} \\ 16 & \text{from Aylesbury.} \\ 13 & \text{from Thame.} \\ 13 & \text{from Oxford.} \end{cases}$ 

Southam to Banbury 14 miles. Daventry to Banbury 17 miles. Oxford to Banbury 23 miles. Towcester to Brackley 11 miles.

Proper Accommodation for Hunters and Race Horses will be found at the Inns at the following Places :---

Banbury, The Lion.—Daventry, The Wheatsheaf.— Rugby, The Spread Eagle.—Towcester, The White Hart. Brackley, The Red Lion.—Buckingham, The Cobham Arms.—Bicester, The King's Arms.—Woodstock, 'The Bear.—Oxford, The Angel, The Star, The Mitre, The Horse and Jockey; Figg's, Symond's, and Tollitt's Livery Stables.—Aylesbury, The White Hart, The George.— Abingdon, The Lamb, The Crown and Thistle.—Thame, The Grevhound.

## EGGESFORD HUNT.

KENNELS NEAR EGGESFORD BRIDGE,  $2\frac{1}{2}$  MILES FROM CHUM-LEIGH; AND AT WEST ANSTEY,  $4\frac{1}{2}$  FROM DULVERTON.

Alswear, 2 miles from South Molton, 6 from Chumleighon the road from South Molton to Exeter. Anstey Burrows, 5 miles from Dulverton-cross road.

Ash Moor, S miles from South Molton, 10 from Tiverton-

Bish Mill, 1 mile from South Molton, 9 from Dulverton.

Chumleigh Bacon, 1 mile from Chumleigh, 7 from South Molton—cross road.

Drayford Bridge, 2 miles from Witheridge, 9 from South Molton-cross road.

Farleigh's Grave, 7 miles from Chumleigh.

Romansleigh Bacon, 4 miles from South Molton,  $4\frac{1}{2}$  from Chumleigh—cross road.

Tarr Steps, 5 miles from Dulverton-cross road.

The Gidley Arms, 4 miles from Witheridge, 6 from South Molton-on the road.

Three Hammers, 6 miles from Chumleigh, 10 from South Molton—cross road.

West Molland House, 6 miles from Dulverton.

Withypool Village, 6 miles from Dulverton, 12 from South Molton—cross road.

The foregoing are the most favorite Fixtures, and some of them have only been allotted to the Eggesford Hunt since the Season of 1848 and 1849.

Proper Accommodation for Hunters and Race Horses will be found at the Inns at the following Places :---

Dulverton, The Red Lion, The White Hart. --- South Molton, The George.

# EAST ESSEX HUNT.

KENNELS AT ABBOT'S HALL,  $4\frac{1}{2}$  MILES FROM BRAINTREE.

Aldham Hall,  $3\frac{1}{2}$  miles from Coggeshall, 7 from Colchester —left of the road.

Baythorn End,  $3\frac{1}{2}$  miles from Haverhill,  $3\frac{1}{2}$  from Clare—right of the road.

Bebmarsh Street, 3 miles from Halstead,  $5\frac{1}{2}$  from Sudbury -right of the road.

Belchamp Bells,  $4\frac{1}{2}$  miles from Sudbury, 6 from Clare cross road.

Birdbrook Hall, 4 miles from Haverhill,  $4\frac{1}{2}$  from Clare—right of the road.

Blackwater Street, 3 miles from Coggeshall, 3 from Braintree—on the road.

Blue Bridge, 1 mile from Halstead, 6 from Braintree—on the road from Halstead to Colchester.

Boreham House, 4 miles from Chelmsford Station, 4 from Witham—on the road.

Braintree Gate,  $\frac{1}{2}$  mile from Braintree Station, 5 from Coggeshall—on the road.

Braxtead, Green Man, 2 miles from Witham, 4 from Maldon—on the road from Kelvedon to Maldon.

Bulmer Plough, 3 miles from Sudbury, 5 from Halstead on the road.

Chalkney Wood, 4 miles from Coggeshall,  $4\frac{1}{2}$  from Halstead—cross road.

Chapel Street, 5 miles from Halstead, 9 from Colchester on the road.

Crouch Fair Green,  $4\frac{1}{2}$  miles from Halstead, 10 from Haverhill—on the road.

Duke's Wood, 4 miles from Chelmsford, 5 from Witham-left of the road.

Felix Hall, 1 mile from Kelvedon Station, 4 from Witham ----left of the road.

Finchingfield Town, 5 miles from Thaxted, 8 from Braintree—cross road.

Gosfield, King's Head, 3 miles from Halstead,  $4\frac{1}{2}$  from Braintree—left of the road.

Great Northey Wood, 3 miles from Hedingham, 5 from Sudbury-left of the road.

Green Dragon Wood,  $3\frac{1}{2}$  miles from Braintree, S from Chelmsford—on the road.

Helions Bumpstead,  $3\frac{1}{2}$  miles from Haverhill, 7 from Walden—cross road.

Kelton Village, 2 miles from Haverhill,  $4\frac{1}{2}$  from Clare—left of the road.

Kelvedon Angel, 1 mile from Kelvedon Station,  $3\frac{1}{2}$  from Witham—on the road from Kelvedon to Chelmsford.

*Mark's Hall*, 2 miles from Coggeshall,  $4\frac{1}{2}$  from Halstead—cross road.

Messing Street,  $2\frac{1}{2}$  miles from Kelvedon Station, 8 from Colchester—cross road.

Moor Gardens, 2 miles from Hatfield Station,  $4\frac{1}{2}$  from Maldon—right of the road from Chelmsford to Witham.

Moynes Park,  $4\frac{1}{2}$  miles from Haverhill, 6 from Clare— —cross road.

Notley Gate, 2 miles from Braintree, 5 from Witham Station—on the road from Witham to Braintree.

Oxley Wood, 6 miles from Witham,  $9\frac{1}{2}$  from Colchester—on the road from Halstead to Sudbury.

Rivenhall Hall,  $2\frac{1}{2}$  miles from Kelvedon Station,  $5\frac{1}{2}$  from Braintree—cross road.

Stambourn Village,  $5\frac{1}{2}$  miles from Clare, 8 from Thattead — cross road.

St. Anne's Castle, 4 miles from Braintree,  $7\frac{1}{2}$  from Chelmsford—right of the road.

Stoke College,  $2\frac{1}{2}$  miles from Clare, 4 from Haverhill—on the road.

Sturmer, Lion, 2 miles from Haverhill,  $4\frac{1}{2}$  from Clare—on the road.

Tiptree Windmill, 3 miles from Kelvedon, 5 from Maldon —right of the road from Kelvedon to Colchester.

Tolleshunt Darcy Street, 4 miles from Maldon, 6 from Witham—cross road.

Totham Maypole,  $2\frac{1}{2}$  miles from Maldon, 4 from Witham —on the road.

Waltham, White Hart, 4 miles from Chelmsford, 8 from Braintree—on the road.

Wethersfield Town, 7 miles from Braintree, 7 from Halstead-cross road.

White Notley Street, 4 miles from Witham, 4 from Braintree—on the road.

Yeldham, White Hart,  $6\frac{1}{2}$  miles from Halstead, 8 from Haverhill—on the road from Braintree to Haverhill.

Railway Stations at Chelmsford, Witham, Marks Tey, and Colchester.

Proper Accommodation for Hunters and Race Horses will be found at the Inns at Colchester, Chelmsford, Braintree, Thaxted, and Witham.

-----

## SOUTH ESSEX HUNT.

Areley Bridge,  $1\frac{1}{2}$  mile from Purfleet.

Corringham Street,  $1\frac{1}{2}$  mile from Stanford-le-Hope (which see).

) Dog and Partridge, Stifford,  $7\frac{1}{2}$  from Tilbury Fort, 10 from Romford—on the road.

Dunton Blacksmith, 2 miles from Langdon Hill, 5 from Billericay—cross road.

Hockley Bull, 2 miles from Rayleigh, 4 from Rochford on the road.

Horndon, S miles from Billericay,  $5\frac{1}{2}$  from Tilbury Fort on the road.

Ingrave Church, 2 miles from Brentwood—on the road to Tilbury Fort.

Langdon Hills,  $5\frac{1}{2}$  miles from Billericay,  $8\frac{1}{2}$  from Tilbury Fort—on the road.

Lennard's Arm's, Wennington,  $1\frac{1}{2}$  mile from Purfleet, 7 from Barking—on the road.

Mucking,  $1\frac{1}{2}$  mile from Stanford-le-Hope—near the River Thames.

Nevendon, 5 miles from Billericay, 6 from Rayleigh-cross road.

North Ockendon,  $5\frac{1}{2}$  miles from Romford, 6 from Grays Thurrock—on the road.

Orselt Cock,  $15\frac{1}{2}$  miles from Barking—on the road to Stanford-le-Hope.

Orsett Heath,  $3\frac{1}{2}$  miles from Tilbury Fort,  $9\frac{1}{2}$  from Brentwood—left of the road.

South Ockendon, 5 miles from Grays Thurrock,  $6\frac{1}{2}$  from Romford—on the road.

Stanford-le-Hope,  $17\frac{1}{2}$  miles from Barking—on the Turnpike Road to Southend.

Tilbury Mill,  $2\frac{1}{2}$  from Tilbury Fort,  $11\frac{1}{2}$  from Billericay—on the road.

Turner's Gate, Hadleigh, 2 miles from Rayleigh,  $5\frac{1}{2}$  from Southend—on the road.

Proper Accommodation for Hunters and Race Horses will be found at the Inns at Romford and Rochford.



## ESSEX UNION HUNT.

Althorne Street,  $4\frac{1}{2}$  miles from Burnham,  $7\frac{1}{2}$  from Maldon — cross road.

Asheldham Wood, 10 miles from Maldon-near the Southminster Marshes.

Hadleigh Common, 2 miles from Rayleigh,  $5\frac{1}{2}$  from Southend ---on the road Heybridge Street, 1 mile from Maldon,  $5\frac{1}{2}$  from Witham on the road.

Hockley Bull, 2 miles from Rayleigh, 4 from Rochford—on the road.

Hazeleigh Hall, 4 miles from Maldon-near Purleigh.

Kits  $H\tilde{i}ll$ ,  $5\frac{1}{2}$  miles from Rochford, 6 from Maldon—on the road.

Mayland Hill, 5 miles from Burnham, 8 from Maldon-cross road.

Messing Maypole,  $3\frac{1}{2}$  miles from Kelvedon Station,  $8\frac{1}{2}$  from Colchester—cross road.

Messing Street,  $2\frac{1}{2}$  miles from Kelvedon Station,  $3\frac{1}{2}$  from Colchester—cross road.

Purleigh Wash, 3 miles from Maldon,  $8\frac{1}{2}$  from Rochford on the road.

Ramsden Heath, 3 miles from Billericay, 7 from Rayleigh — cross road.

Rettendon Bells,  $5\frac{1}{2}$  miles from Chelmsford,  $7\frac{1}{2}$  from Rayleigh—on the road.

Rettendon Common, 6 miles from Rayleigh, 7 from Chelmsford—on the road.

Runsell Green,  $3\frac{1}{2}$  miles from Maldon, 6 from Chelmsford —on the road.

South Hanningfield Tye,  $5\frac{1}{2}$  miles from Billericay, S from Chelmsford—cross road.

Southminster Street,  $2\frac{1}{2}$  miles from Burnham-near the Southminster Marshes.

Stock Mills,  $3\frac{1}{2}$  miles from Billericay, 5 from Chelmsford —right of the road.

Stock Ship, 4 miles from Chelmsford,  $4\frac{1}{2}$  from Billericay on the road.

Sparkey Wood,  $1\frac{1}{2}$  mile from Witham, 4 from Maldon-cross road.

Tiptree Windmill, 2 miles from Kelvedon Station,  $4\frac{1}{2}$  from Coggeshall—cross road.

Woodham Mortimer Grange, 2 miles from Maldon,  $7\frac{1}{2}$  from Chelmsford—on the road.

Proper Accommodation for Hunters and Race Horses will be found at the Inns at Chelmsford, Colchester, and Maldon. ESSEX & SUFFOLK HUNT.

KENNELS AT LITTLE BROMLEY HALL, 4 MILES FROM MANNINGTREE, 7 FROM COLCHESTER.

Ardleigh Crown, 3 miles from Colchester, 7 from Manningtree—left of the road.

Berechurch Hall, 2 miles from Colchester, 10 from Manningtree—cross road.

Boxford Street, 5 miles from Hadleigh,  $6\frac{1}{2}$  from Sudbury cross road.

Boxtead Hall,  $1\frac{1}{2}$  mile from Nayland, 8 from Manningtree—cross road.

Bradfield Street, 3 miles from Manningtree, 15 from Ipswich —on the road.

Bramford Angel,  $2\frac{1}{2}$  miles from Ipswich, 7 from Hadleigh — cross road.

Causeway End, Manningtree Station,  $\frac{1}{2}$  mile from Manningtree Town.

Dedham Brick, 4 miles from Manningtree, 5 from Colchester-right of the road.

Dodnish, 3 miles from Manningtree, 9 from Ipswich-cross road.

Donyland Heath, 4 miles from Colchester, 21 from Ipswich -- cross road.

Elmstead Market, 4 miles from Colchester, 7 from Manningtree—left of the road.

Flowton Brook, 6 miles from Hadleigh, 6 from Ipswich-

Gol Grove, 4 miles from Colchester, 16 from Ipswich-

Hadleigh Town, 9 miles from Ipswich, 13 from Sudbury-

Hintlesham Park Gate, 4 miles from Hadleigh,  $5\frac{1}{2}$  from Ipswich—on the road.

Justice Wood, 3 miles from Hadleigh, 8 from Sudbury-cross road.

Lexden Street, 2 miles from Colchester, 8 from Kelvedon on the road.

Little Bentley Hall, 6 miles from Manningtree, 7 from Colchester—cross road.

Rivers Hall,  $2\frac{1}{2}$  miles from Nayland, 7 from Manningtree cross road.

Sproughton Wild Man,  $2\frac{1}{2}$  miles from Ipswich, 7 from Hadleigh—on the road.

St. Osyth Flag, 1 mile from St. Osyth, 10 from Colchester —on the road.

Stow Wood, 6 miles from Manningtree, 6 from Harwich on the road.

Stratford Hills, 8 miles from Colchester, 10 from Ipswich —on the road.

Tattingstone White Horse, 4 miles from Ipswich, 8 from Manningtree—on the road.

Thorpe Street, 9 miles from Manningtree, 12 from Colchester—on the road.

Theorington Hall,  $3\frac{1}{2}$  miles from St. Osyth, 3 from Colchester—left of the road.

Weeley Street,  $4\frac{1}{2}$  miles from St. Osyth,  $9\frac{1}{2}$  from Colchester — cross road.

Wiston,  $3\frac{1}{2}$  miles from Stoke, 6 from Hadleigh—cross road.

The Railway Stations are at Colchester, Ipswich, Ardleigh, Bentley, and Manningtree.

Proper Accommodation for Hunters and Race Horses will be found at the Inns at the following Places :---

Colchester, The Three Cups.—Sudbury, The Crown. —Manningtree, The White Hart.—Ipswich, The White Horse.—Hadleigh, The White Lion.—Thorpe Street, The Maid's Head.—Boxford Street, The Fleece.—Kelvedon, The Swan. MR. FARQUHARSON'S HUNT.

KENNELS AT EASTBURY PARK,  $5\frac{1}{2}$  miles from blandford : AND AT CATTISTOCK, 9 miles from dorchester.

Armswell,  $4\frac{1}{2}$  miles from Cerne, 13 from Blandford—cross road.

Ashley Wood,  $2\frac{1}{2}$  miles from Blandford,  $7\frac{1}{2}$  from Wimborne —left of the road.

Bewlay Wood,  $4\frac{1}{2}$  miles from Cerne, 7 from Sherborne, 11 from Dorchester—cross road.

Bishop's Caundle, 5 miles from Sherborne, 18 from Blandford—on the road.

Bradford Plantations,  $2\frac{1}{2}$  miles from Dorchester, 15 from Beaminster—left of the road.

Buckland Newton,  $7\frac{1}{2}$  miles from Sherborne, 10 from Dorchester—left of the road.

Buckland Ripers,  $3\frac{1}{2}$  miles from Weymouth, 5 from Dorchester—left of the road.

Chalmington, 5 miles from Cerne,  $8\frac{1}{2}$  from Beamister, 10 from Dorchester—right of the road from Beamister to Dorchester.

Chetnole, 6 miles from Yeovil, 11 from Dorchester-left of the road.

Chilcombe,  $4\frac{1}{2}$  miles from Bridport, 11 from Dorchesterright of the road.

Coker Wood, 4 miles from Yeovil, 7 from Crewkerne, 8 from Beaminster—cross road.

Corscomb,  $3\frac{1}{2}$  miles from Beaminster,  $6\frac{1}{2}$  from Crewkerne cross road.

Corton,  $5\frac{1}{2}$  miles from Dorchester—cross road.

Critchell,  $\tilde{4}$  miles from Cranborne,  $7\frac{1}{2}$  from Wimborneright of the road.

Dewlish, 2 miles from Piddletown, 7 from Dorchester,  $9\frac{1}{2}$  from Blandford—on the road.

Dole Ash,  $3\frac{1}{2}$  miles from Cerne,  $7\frac{1}{2}$  from Dorchester, 11 from Sherborne—cross road.

Doncliffe, 2 miles from Shaftesbury, 9 from Stalbridge-crossroad.

Druce, 1 mile from Piddletown-on the road.

Durweston, 3 miles from Blandford, 6 from Sturminster—on the road.

East Compton, 7 miles from Dorchester, 8 from Bridport, 10 from Beaminster—cross road.

Fern, 5 miles from Shaftesbury,  $15\frac{1}{2}$  from Salisbury—right of the road.

Forston, 3 miles from Cerne,  $4\frac{1}{2}$  from Dorchester—on the road.

Frampton, 6 miles from Dorchester,  $11\frac{1}{2}$  from Beaminster —on the road.

Gaunts, 3 miles from Wimborne, 8 from Cranborne,  $8\frac{1}{2}$  from Blandford—right of the road.

Glanville's Wootton, 6 miles from Sherborne, 11 from Dorchester—left of the road.

Godmanstone,  $2\frac{1}{2}$  miles from Cerne, 5 from Dorchester—on the road.

Handley Common,  $6\frac{1}{2}$  miles from Cranborne, 8 from Shaftesbury—cross road.

Harley Wood,  $8\frac{1}{2}$  miles from Blandford, 4 from Woodyate Inn,  $3\frac{1}{2}$  from Cranborne—right of the road from Blandford to Salisbury.

High Hall, 2 miles from Wimborne, 9 from Cranborne, 9 from Blandford—right of the road.

Holcombe, 4 miles from Piddletown,  $4\frac{1}{2}$  from Cerne, 5 from Dorchester—cross road.

Honeycombe,  $1\frac{1}{2}$  mile from Sherborne, 5 from Yeovil, 10 from Cerne—left of the road.

Hook Park,  $3\frac{1}{2}$  miles from Beaminster, 5 from Bridport, 14 from Dorchester—right of the road.

King Grove, 2 miles from Cerne,  $5\frac{1}{2}$  from Dorchester right of the road.

King's Settle,  $1\frac{1}{2}$  mile from Shaftesbury, 13 from Warminster, 10 from Wincanton—on the road.

Kingston Lacy, 2 miles from Wimborne,  $7\frac{1}{2}$  from Blandford —on the road.

Kingston Russel, 7 miles from Bridport,  $7\frac{1}{2}$  from Dorchester —on the road.

Knoyle Windmill,  $5\frac{1}{2}$  miles from Shaftesbury,  $10\frac{1}{2}$  from Warminster, 12 from Wincanton—right of the road.

Long Burton, 3 miles from Sherborne,  $14\frac{1}{2}$  from Dorchester —on the road.

Maiden Newton, 5 miles from Cerne, 8 from Dorchester,  $9\frac{1}{2}$  from Beaminster—on the road from Dorchester to Beaminster.

Marten Wood, 4 miles from Cranborne, 10 from Salisbury, 13 from Blandford—left of the road from Salisbury to Blandford.

Melbury Wood, 6 miles from Yeovil,  $7\frac{1}{2}$  from Beaminster, 16 from Dorchester—cross road.

Melcombe Park, 6 miles from Cerne, 11 from Blandford left of the road.

Milborne Wood,  $S_{\frac{1}{2}}$  miles from Blandford,  $S_{\frac{1}{2}}$  from Dorchester—right of the road.

Moreton East Lodge, 3 miles from Bere, 4 from Piddletown, 8 from Dorchester—left of the road.

Moreton, 4 miles from Bere, 5 from Piddletown, 7 from Dorchester—left of the road from Dorchester to Wareham.

Pen Wood, 5 miles from Crewkerne, 6 from Beaminster, 6 from Yeovil—cross road.

Piddles Wood, 1 mile from Sturminster Newton, 7 from Blandford--right of the road.

Pulham Church, 7 miles from Sherborne, 12 from Dorchester, 14 from Blandford—cross road.

Punknoll, 6 miles from Bridport, 10 from Dorchester-cross road.

Rampisham,  $5\frac{1}{2}$  miles from Beaminster, 8 from Cerne cross road.

Revels Inn, 7 miles from Sherborne,  $10\frac{1}{2}$  from Dorchester — on the road.

Rushmore Lodge,  $8\frac{1}{2}$  miles from Blandford,  $7\frac{1}{2}$  from Cranborne, 7 from Shaftesbury—in the Chase.

Short Wood,  $5\frac{1}{2}$  miles from Cerne, 9 from Sherborne,  $11\frac{1}{2}$  from Blandford—cross road.

Sydling Barn,  $2\frac{1}{2}$  miles from Cerne, 10 from Dorchester,  $11\frac{1}{2}$  from Yeovil—right of the road from Dorchester to Yeovil.

Uddens, 3 miles from Wimborne,  $8\frac{1}{2}$  from Cranborne, 8 from Ringwood—right of the road.

Upcerne, 2 miles from Cerne, 9 from Sherborne, 12 from Beaminster—left of the road.

*Warmwell*, 5 miles from Dorchester, 14 from Wareham,  $8\frac{1}{2}$  from Weymouth—right of the road.

West Lodge,  $5\frac{1}{2}$  miles from Shaftesbury,  $6\frac{1}{2}$  from Blandford —on the road.

Whitfield Wood, 4 miles from Sherborne, S from Cerne-cross road.

Winford Coppice, 7 miles from Cerne, 8 from Dorchester, 9 from Beaminster—cross road.

Winiard's Gap, 4 miles from Beaminster,  $4\frac{1}{2}$  from Crewkerne—cross road.

Winterborne, 5 miles from Dorchester, 9 from Bridport-on the road.

Witherstone,  $4\frac{1}{2}$  miles from Beaminster, 5 from Bridport, 14 from Dorchester—cross road.

Woodcot Common, 8 miles from Blandford, 7 from Cranborne, 8 from Shaftesbury—in the Chase.

Yellowham Wood,  $1\frac{1}{2}$  mile from Piddletown, 3 from Dorchester—on the road.

Miles.

| Blandford is {   | $     \begin{array}{r}       12 \\       23 \\       22\frac{1}{2} \\       10 \\       16 \\     \end{array} $                                                    | from<br>from<br>from<br>from         | Shaftesbury.<br>Sherborne.<br>Salisbury.<br>Wimborne.<br>Dorchester.     |
|------------------|--------------------------------------------------------------------------------------------------------------------------------------------------------------------|--------------------------------------|--------------------------------------------------------------------------|
| Shaftesbury is { | $14\frac{1}{2}$<br>20<br>$10\frac{1}{2}$                                                                                                                           | from<br>from<br>from                 | Warminster.<br>Salisbury.<br>Wincanton.                                  |
| Sherborne is     | 11                                                                                                                                                                 | from                                 | Cerne.                                                                   |
| Dorchester is {  | $     \begin{array}{r} 17 \\             21\frac{1}{2} \\             17\frac{1}{2} \\             6 \\             14 \\             8 \\             8         $ | from<br>from<br>from<br>from<br>from | Sherborne.<br>Yeovil.<br>Beaminster.<br>Cerne.<br>Bridport.<br>Weymouth. |

Proper Accommodation for Hunters and Race Horses will be found at the Inns at the following Places :--

Dorchester, The King's Arms.—Wimborne Minster, The Crown.—Ringwood, The White Hart.—Blandford, The Crown.—Sturminster, The Crown.—Stalbridge, The Red Lion.—Yeovil, The Mermaid.—Crewkerne, The George. —Salisbury, The White Hart.—Milborne Port, The King's Head.—Shaftesbury, The Grosvenor Arms.— Cranborne, The Sheat of Arrows.—Wincanton, The Greyhound, The Bear.—Hentstridge Ash Inn.

-----

## EARL FITZHARDINGE'S HUNT.

KENNELS AT BERKELEY CASTLE AND CHELTENHAM.

Andoversford, 6 miles from Cheltenham, 7 from Northleach—on the road.

Badgworth, 4 miles from Cheltenham,  $5\frac{1}{2}$  from Gloucester, 14 from Northleach—cross road.

Bourton Wood, 17 miles from Cheltenham, 3 from Moreton-in-the-Marsh, 6 from Broadway-right of the road.

Brockhampton Park,  $4\frac{1}{2}$  miles from Winchcomb,  $5\frac{1}{2}$  from Cheltenham, S from Northleach—cross country.

Chatcombe, 4 miles from Cheltenham, 10 from Northleach, 11 from Cirencester—left of the road from Cheltenham to Cirencester.

Colesbourn,  $7\frac{1}{2}$  miles from Cirencester,  $8\frac{1}{2}$  from Cheltenham —on the road.

Combend, 8 miles from Cheltenham, 8 from Cirencester, 10 from Northleach—cross country.

Cowley or Cockleford Inn,  $5\frac{1}{2}$  miles from Cheltenham, 10 from Northleach,  $10\frac{1}{2}$  from Cirencester—on the road from Cirencester to Cheltenham.

Dixon Wood,  $4\frac{1}{2}$  miles from Tewkesbury,  $5\frac{1}{2}$  from Cheltenham,  $6\frac{1}{2}$  from Winchcomb—cross road.

Down Hatherley, 5 miles from Cheltenham, 3 from Gloucester, 14 from Northleach—cross road.

Dumbleton, 12 miles from Cheltenham,  $5\frac{1}{2}$  from Evesham, S from Pershore—cross road.

Foxcote House,  $4\frac{1}{2}$  miles from Shipston,  $4\frac{1}{2}$  from Chipping Campden—right of the road from Campden to Ilmington.

Greet Grove, 8 miles from Cheltenham, 2 from Winchcomb, 8 from Evesham—right of the road.

Hayleswood, 9 miles from Cheltenham, 11 from Northleach,  $2\frac{1}{2}$  from Winchcomb—cross road.

Hazleton Grove or Puzedown, 9 miles from Cheltenham, 4 from Northleach, 9 from Stow—right of the road from Northleach to Cheltenham.

Kilkenny, 5 miles from Cheltenham, 8 from Northleach—right of the road.

Lidcomb Wood,  $11\frac{1}{2}$  miles from Cheltenham, 4 from Broadway—cross road.

Lygons Kennel, 5 miles from Broadway, 6 from Stow, 6 from Moreton-in-the-Marsh—cross road.

Naunton Inn, 11 miles from Cheltenham,  $5\frac{1}{2}$  from Stow,  $6\frac{1}{2}$  from Northleach—on the road from Stow to Cheltenham.

Northwick Park, 20 miles from Cheltenham,  $4\frac{1}{2}$  from Broadway, 4 from Moreton-in-the-Marsh—right of the road.

Norton, 6 miles from Cheltenham,  $6\frac{1}{2}$  from Tewkesbury, 4 from Gloucester—right of the road.

Pump Bottom or Guiting Woods, 9 miles from Cheltenham, 9 from Northleach, 8 from Stow—cross country.

Queen's Wood, 2 miles from Cheltenham, 12 from Northleach—cross road.

Rendcomb, 10 miles from Cheltenham, 6 from Cirencester, 8 from Northleach—on the road.

Sezincote,  $17\frac{1}{2}$  miles from Cheltenham, 4 from Stow, 6 from Broadway—right of the road.

Side Bottom, 8 miles from Cheltenham, 11 from Northleach, 7 from Cirencester—cross country.

Square Ditch Gate,  $6\frac{1}{2}$  miles from Cheltenham, 7 from Northleach, 11 from Stow—on the road from Stow to Cheltenham.

Star Wood,  $8\frac{1}{2}$  miles from Cheltenham, 4 from Northleach — cross country,

Sudely Castle,  $7\frac{1}{2}$  miles from Cheltenham—adjoining the town of Winchcomb.

Talbot's Plantation, 11 miles from Cheltenham,  $8\frac{1}{2}$  from Northleach, 6 from Stow—cross road.

Weston Park, 19 miles from Cheltenham, 2 from Broadway, 2 from Chipping Campden—left of the road.

Westwood, 4 miles from Cheltenham, 9 from Northleach-

Withington, 7 miles from Cheltenham, 6 from Northleach — cross country.

Railway at Cirencester, 15 miles from Cheltenham.

Miles.

Cheltenham is  $\begin{cases} 9\frac{1}{2} \text{ from Gloucester.} \\ 9 \text{ from Tewkesbury.} \\ 7 \text{ from Winchcomb.} \\ 20 \text{ from Stow (by Winchcomb).} \\ 17\frac{1}{2} \text{ from Stow (by Dowdeswell).} \\ 13 \text{ from Northleach.} \\ 16 \text{ from Cirencester.} \\ 14 \text{ from Stroud.} \end{cases}$ 

Circncester is  $10\frac{1}{2}$  miles from Northleach.

Proper Accommodation for Hunters and Race Horses will be found at the Inns at the following Places :---

Broadway, The Sun. Upton-on-Severn, The Lion. Tewkesbury, The Swan, The Fountain. Naunton Inn. Winchcomb, The White Hart. Moreton-in-the-Marsh, The White Hart, The Unicorn. Shipston, The Bull, The George. Stow, The Unicorn, The White Hart. Chipping Norton, The Fox, The White Hart. Chiltenham, The Plough, The Queen's, The Fleece; Humphries', Jacobs' (late Griffiths'), and Holman's Livery Stables. Gloucester, The King's Head, The Bell, The Ram. Northleach, The King's Head, The Sherborne Arms, New Barn Inn (two miles on the London Road), Foss Bridge (three miles on the Cirencester Road). Cirencester, The Ram, The White Hart.

## MR. FURSE'S HUNT.

## KENNELS AT HALSDON, 7 MILES FROM TORRINGTON, ON THE EXETER ROAD.

Ash Corner, Hatherleigh, 3 miles from Hatherleigh,  $7\frac{1}{2}$  from Torrington—on the road.

Ash Cross, Petrockstow, 3 miles from Hatherleigh, 8 from Torrington—on the road.

Ashreigny Village, 4 miles from Chumleigh,  $9\frac{1}{2}$  from Hatherleigh-cross road.

Ashwell, Daltons, 1 mile from the Kennel, 6 from Torrington, Turnpike Road.

Beaford Fords Fourches or Crossway near Beaford Moor, 6 miles from Torrington, 8 from Hatherleigh—cross road.

Belle Vue St. Giles,  $2\frac{1}{2}$  miles from Torrington,  $5\frac{1}{2}$  from Bideford—cross road.

Berry Moor, Petrockstow, 4 miles from Hatherleigh,  $6\frac{1}{2}$  from Torrington—on the road.

Bramble Combe, Iddisleigh,  $3\frac{1}{2}$  miles from Hatherleigh, 9 from Torrington—cross road.

Bremridge Wood, Hatherleigh, 2 miles from Hatherleigh, 9 from Torrington—cross road.

Buckland Brewer,  $5\frac{1}{2}$  miles from Bideford,  $6\frac{1}{2}$  from Torrington—cross road.

Buckland Filleigh, 7 miles from Hatherleigh, 8 from Torrington-cross road.

Burredge Hill, Roborough, 5 miles from Torrington.

Dowland,  $4\frac{1}{2}$  miles from Hatherleigh, 9 from Chumleighcross road.

Friar's Hele, Hatherleigh, 2 miles from Hatherleigh, 9 from Torrington—right of the road. Gammaton Moor, Bideford, 2 miles from Bideford,  $4\frac{1}{2}$  from Torrington—left of the road.

Handsford Ashreigny,  $1\frac{1}{2}$  mile from Chumleigh, 12 from Torrington.

Harpur Brake, Beaford, 5 miles from Torrington-turnpike road.

Huntsham Wood,  $2\frac{1}{2}$  miles from Torrington, 4 from Bideford — cross road.

Iddesleigh Village, 4 miles from Hatherleigh, 9 from Chumleigh—cross road.

Jackman's Down, Hatherleigh, 2 miles from Hatherleigh, 9 from Torrington.

Lambert Brake, Petersmorland, 6 miles from Hatherleigh, 6 miles from Torrington-on the road.

Meeth, 3 miles from Hatherleigh, 8 from Torrington-right of the road.

Passaford, Hatherleigh, 1 mile from Hatherleigh, 7 from Oakhampton, 13 from Torrington—on the road.

Pencleave, Torrington, 1 mile from Torrington.

Putheridge Merton, 6 miles from Hatherleigh, 7 from Torrington—cross road.

Riddlecombe Ashreigney, 5 miles from Chumleigh, 9 from Torrington—cross road.

Roborough Mill, 6 miles from Torrington, 8 from Chumleigh-cross road.

Stafford Barton, Dalton, 6 miles from Hatherleigh, 8 from Chumleigh—cross road.

The Hillies, Merton, 5 miles from Hatherleigh, 7 from Torrington-cross road.

Torrington Wood, 1 mile from Torrington-turnpike road.

Winswell Water, Marland, 4 miles from Torrington, 6 from Hatherleigh—on the road.

Wolley Pound, Beaford, 3 miles from Torrington, 9 from Hatherleigh—cross road.

Proper Accommodation for Hunters and Race Horses will be found at the Inns at the following Places :--

Torrington, The Globe Hotel.—Bideford, The New Inn.—Hatherleigh, The George.

## GOGERDDAN HUNT.

KENNELS AT GOGERDDAN, 3 MILES FROM ABERYSTWITH: AND AT ABERAYRON, 17 FROM ABERYSTWITH, ON THE ROAD TO CARDIGAN.

.....

Aberayron or the Kennel.

Alltlwyd, 12 miles from the Kennel, 10 from Aberystwith. Broginnin, 2<sup>1</sup>/<sub>2</sub> miles from the Kennel, 5<sup>1</sup>/<sub>2</sub> from Aberystwith. Ceniarth, 4 miles from Machynelleth, 13 from the Kennel, 17 from Aberystwith.

Crosswood, 8 miles from the Kennel, 8 from Aberystwith. Cwmcynfelin, 1 mile from the Kennel, 2 from Aberystwith. Eglwysfach, 9 miles from the Kennel, 12 from Aberystwith. Glanrheidol and Cwmrheidol, 3 miles from the Kennel, 4

#### from Aberystwith.

Glaspiell, 3 miles from Machynelleth, 12 from the Kennel, 15 from Aberystwith.

Greenfields, 14 miles from the Kennel, 17 from Aberystwith —close to the town of Machynelleth.

Llanayron, 2 miles from Aberayron.

Llanina, 7 miles from Aberayron.

Llanllear, 6 from Lampeter, 8 miles from Aberayron, 18 from Aberystwith.

Llanrhystid and Cwmwirrai, 9 miles from Aberystwith, 11 from the Kennel.

Lodge Park, 7 miles from the Kennel, 10 from Aberystwith. Mabus, 11 miles from Aberystwith, 13 from the Kennel.

Monachty, 4 miles from Aberayron, 14 from Aberystwith.

Nanteos,  $2\frac{1}{5}$  miles from Aberystwith, 5 from the Kennel.

Noyadd, 5 miles from Aberayron.

Penpompren,  $4\frac{1}{2}$  miles from the Kennel,  $7\frac{1}{2}$  from Aberystwith.

Sonter Turnpike, 1 mile from Aberystwith, 4 from the Kennel.

Talybont, 4 miles from the Kennel, 7 from Aberystwith.

Tanybulch, 1 mile from Aberystwith, 5 from the Kennel.

The Three Horse Shoes, 1 mile from the Kennel, 4 from Aberystwith.

Tymant, 6 miles from Aberayron.

Walker's Gorse,  $1\frac{3}{4}$  mile from the Kennel, 5 from Aberystwith.

Wallog, 3 miles from the Kennel, 3 from Aberystwith.

-----

## HAMBLEDON HUNT.

KENNELS AT FIR HILL, DROXFORD,  $4\frac{1}{2}$  MILES FROM BISHOPS WALTHAM, AND 15 FROM ALTON.

Allington, 5 miles from Southampton, 8 from Winchester-cross road.

Barn Green,  $6\frac{1}{2}$  miles from Fareham,  $9\frac{1}{2}$  from Petersfield — cross road.

Basing Park, 6 miles from Petersfield, 8 from Alton-left of the road.

Bold Forester, Soberton Heath, 4 miles from Bishops Waltham, 7 from Fareham—cross road.

Bordeau House, 3 miles from Petersfield.

Broad Halfpenny Down, 7 miles from Petersfield, 8 from Bishops Waltham—cross road.

Botley Gate, 4 miles from Bishops Waltham,  $5\frac{1}{2}$  from Southampton—on the road.

Buriton, 3 miles from Petersfield, 9 from Havant-left of the road.

Bursledon Windmill,  $5\frac{1}{2}$  miles from Southampton,  $6\frac{1}{2}$  from Fareham—left of the road.

Bury Lodge, Hambledon, 9 miles from Fareham Station.

Butser Hill, 3 miles from Petersfield,  $S_{\frac{1}{2}}$  from Havant—on the road.

Chalton Windmill, 4 miles from Havant Station, 10 from Portsmouth.

Corhampton Down,  $2\frac{1}{2}$  miles from Bishops Waltham, 10 from Winchester—cross road.

Curbridge Common,  $2\frac{1}{2}$  miles from Bishops Waltham,  $7\frac{1}{2}$  from Southampton—on the road.

Fisher's Pond,  $5\frac{1}{2}$  miles from Winchester, S from Southampton—cross road.

Hill Place, 2 miles from Bishops Waltham,  $7\frac{1}{2}$  from Fareham—right of the road.

Hollywell House,  $3\frac{1}{2}$  miles from Bishops Waltham, 5 from Fareham—cross road.

Horndean,  $7\frac{1}{2}$  miles from Petersfield, 11 from Portsmouth on the road.

Hogg's Lodge, 4 miles from Petersfield, 5 from Havant Station.

Idsworth House,  $5\frac{1}{2}$  miles from Havant, 7 from Petersfield — cross road.

Longwood House, 4 miles from Winchester.

Owslebury Down, 5 miles from Winchester, 5 from Bishops Waltham—on the road.

Preshaw House, 4 miles from Bishops Waltham, 6 from Alresford—right of the road.

Rowland's Castle,  $3\frac{1}{2}$  miles from Havant, 8 from Peters-field—cross road.

Soberton Down,  $4\frac{1}{2}$  miles from Bishops Waltham, 6 from Fareham—cross road.

Southwick,  $3\frac{1}{2}$  miles from Fareham,  $6\frac{1}{2}$  from Havant—left of the road.

Stoke Park, 6 miles from Southampton, 7 from Winchester — cross road.

Swanmore,  $1\frac{1}{2}$  mile from Bishops Waltham, 7 from Fareham —on the road.

The Holt, Stephens Castle Down,  $3\frac{1}{2}$  miles from Bishops Waltham, 8 from Winchester—right of the road.

The Old Vine, 4 miles from Fareham Station.

Titchfield Common,  $4\frac{1}{2}$  miles from Fareham,  $8\frac{1}{2}$  from Southampton—on the road.

Upham,  $2\frac{1}{2}$  miles from Bishops Waltham, S from Winchester—left of the road.

Waltham Pound, 4 miles from Botley Station, 10 from Southampton—cross road.

Warnford Park,  $12\frac{1}{2}$  miles from Farcham, 13 from Alton on the road.

Westbury House, 7 miles from Petersfield, 9 from Bishops Waltham—cross road.

West Lodge, 4 miles from Fareham Station.

West Meon Hut,  $6\frac{1}{2}$  miles from Petersfield,  $11\frac{1}{2}$  from Winchester—on the road.

Wickham Gate, 4 miles from Bishops Waltham, 4 from Fareham—on the road.

Wintershill Common, 4 miles from Botley Station.

Woodlands House, Emsworth Common, 2 miles from Havant Station.

Railway Stations on the South Western Line: Winchester, Bishopstoke, Southampton, Botley, Fareham, Portsmouth.

Proper Accommodation for Hunters and Race Horses will be found at the Inns at the following Places :--

Winchester, The White Hart, The Black Swan, The George.—Petersfield, The Red Lion, The Dolphin.— Fareham, The Red Lion, The White Hart.—Bishops Waltham, The Crown.—Wheelbarrow Inn, 1 mile from Bishops Waltham; and at Droxford and Hambledon.

### HAMPSHIRE HUNT.

KENNELS AT ROPLEY,  $2\frac{1}{2}$  MILES FROM ALRESFORD,  $7\frac{1}{2}$  FROM ALTON.

Anchor, Ropley,  $2\frac{1}{2}$  miles from Alresford,  $7\frac{1}{2}$  from Alton on the road.

Armsworth House or Lanham,  $3\frac{1}{2}$  miles from Alresford, 10 from Basingstoke—cross road.

Atkins' Lone Barn, 9 miles from Basingstoke, 9 from Winchester-on the road.

Avington House, 4 miles from Winchester, 4 from Alresford — cross road.

Bentley Green, 4 miles from Farnham, 5 from Alton-on the road.

Bighton House, 2 miles from Alresford,  $7\frac{1}{2}$  from Alton—cross road.

Blounce's Farm, 4 miles from Alton, 4 from Odiham—on the road.

Bradley, 7 miles from Basingstoke, 7 from Alresford—cross road.

Bramdean Common,  $3\frac{1}{2}$  miles from Alresford,  $9\frac{1}{2}$  from Petersfield—cross road.

Brookwood,  $8\frac{1}{2}$  miles from Petersfield, 10 from Winchester left of the road.

Candover Church, 5 miles from Alresford, 8 from Basingstoke—on the road.

Chawton House,  $1\frac{1}{2}$  mile from Alton,  $8\frac{1}{2}$  from Alresford—left of the road.

Chilton Old House, 5 miles from Alresford, 8 from Basingstoke-left of the road.

Colemore Church, 6 miles from Alton,  $7\frac{1}{2}$  from Petersfield left of the road.

Ellisfield, 5 miles from Basingstoke, 6 from Alton-cross road.

Ellisfield Down or Common, 6 miles from Basingstoke, 8 from Alresford—cross road.

Farleigh House, 4 miles from Basingstoke, 7 from Altonleft of the road from Basingstoke to Alresford.

Five Lanes, Hollybourne,  $1\frac{1}{2}$  mile from Alton, 8 from Farnham—on the road.

Four Lanes, Beauworth,  $7\frac{1}{2}$  miles from Winchester,  $9\frac{1}{2}$  from Petersfield—on the road.

Golden Pot,  $2\frac{1}{2}$  miles from Alton,  $6\frac{1}{2}$  from Odiham—on the road.

Hartley Church,  $2\frac{1}{2}$  miles from Alton, 9 from Petersfield cross road.

Herriard Common,  $5\frac{1}{2}$  miles from Basingstoke,  $5\frac{1}{2}$  from Alton—cross road.

Herriard Park, 4 miles from Basingstoke, 7 from Alton-

Hinton House,  $8\frac{1}{2}$  miles from Winchester,  $9\frac{1}{2}$  from Petersfield—on the road. Hoddington House, 3 miles from Odiham,  $6\frac{1}{2}$  from Altonright of the road.

Lanway's Inn, 5 miles from Winchester,  $12\frac{1}{2}$  from Basingstoke—on the road.

Lassham, 4 miles from Alton, 7 from Basingstoke-on the road.

Matterley Gate,  $2\frac{1}{2}$  miles from Alresford,  $5\frac{1}{2}$  from Winchester —on the road.

Medstead Green, 5 miles from Alresford, 5 from Alton-

Newtown Common, 5 miles from Alton, 9 from Petersfield right of the road.

Nutley Church, 5 miles from Basingstoke, 8 from Alresford —on the road.

Preston Candover, 6 miles from Alresford, 7 from Basingstoke-on the road.

Rotherfield Park, 5 miles from Alton,  $S_{\frac{1}{2}}$  from Petersfield —right of the road.

Selbourne, 41 miles from Alton, 7 from Petersfield—crossroad.

Shaldon Green,  $2\frac{1}{2}$  miles from Alton,  $6\frac{1}{2}$  from Odiham cross road.

South Warnborough,  $2\frac{1}{2}$  miles from Odiham,  $6\frac{1}{2}$  from Alton —on the road.

Sutton Common, 4 miles from Odiham, 5 from Alton—cross road.

Thedden Grange, 2 miles from Alton, 8 from Alresford—cross road.

Tichbourne Down, 1 mile from Alresford, 7 from Winchester —left of the road.

Tichbourne Park,  $1\frac{1}{2}$  mile from Alresford,  $6\frac{1}{2}$  from Winchester—left of the road.

Tunworth, 4 miles from Basingstoke, 5 from Odiham-cross road.

Upton Grey, 4 miles from Odiham, 5 from Basingstoke-

Weald Wood, 6 miles from Alresford, 8 from Basingstoke-cross road.

Weston Common,  $3\frac{1}{2}$  miles from Alton, 7 from Basingstoke — cross road.

. West Tisted,  $4\frac{1}{2}$  miles from Alresford, 8 frc m Petersfield-cross road. Windmill Hill,  $3\frac{1}{2}$  miles from Alton,  $6\frac{1}{2}$  from Alresford—on the road.

Woodmancote,  $8\frac{1}{2}$  miles from Basingstoke, 9 from Winchester—left of the road.

Railway Stations on the South Western Line: Winchfield, Basingstoke, Andover Road, and Winchester.

Proper Accommodation for Hunters and Race Horses will be found at the Inns at the following Places :---

Basingstoke, The Angel, The Red Lion.—Ropley, The Anchor.—Winchester, The White Hart, The Black Swan, The George.—Alton, The Dolphin, The Red Lion.—Petersfield, The George.—Odiham, The Bush, The Lion and Lamb. —Farnham, The Swan.—Alresford, The George.— Lunway's Inn.—Popham Lane.

## HEREFORDSHIRE HUNT.

KENNELS AT THE MYNDE PARK; AND OCCASIONALLY AT COVARNE, AT ENGLAND'S GATE, AT LEOMINSTER, AND AT LUGWARDINE.

Aconbury Priory, 5 miles from Hereford, 7 from Ross--cross road.

Berrington,  $3\frac{1}{2}$  miles from Leominster, 8 from Tenbury cross road.

Bredwardine, 7 miles from Hay,  $12\frac{1}{2}$  from Hereford—on the road.

Brockhall Gate, 4 miles from Hereford—on the Hay road. Burley Gate, 6 miles from Bromyard, 8 from Hereford.

Byford,  $7\frac{1}{2}$  miles from Hereford,  $12\frac{1}{2}$  from Kington—on the road.

Callow Gate, 5 miles from Hereford, 13 from Monmouth on the road.

Canon Frome Wharf or House, 6 miles from Ledbury, 10 from Hereford—cross road.

Chilston Gate, 8 miles from Hereford, 12 from Hay—on the old road.

Clanston, 10 miles from Hereford-cross road.

Cornets Bridge, 4 miles from Bromyard,  $10\frac{1}{2}$  from Hereford —left of the road.

Credenhill, 5 miles from Hereford, 15 from Kington-on the road.

Dewsall, 5 miles from Hereford, 13 from Monmouth—right of the road.

Dormington, 6 miles from Hereford,  $10\frac{1}{2}$  from Ledbury on the road.

Eastwood Oaks,  $4\frac{1}{2}$  miles from Ledbury,  $9\frac{1}{2}$  from Hereford —left of the road.

England's Gate Inn,  $6\frac{1}{2}$  miles from Leominster, 8 from Hereford—on the road from Ledbury to Leominster (a Posting House).

Hall Court, 4 miles from Bromyard, 12 from Hereford.

Hampton Court,  $4\frac{1}{2}$  miles from Leominster,  $8\frac{1}{2}$  from Hereford—left of the road.

Harewood End, 5 miles from Ross, 9 from Hereford—on the road.

Holme Lacy, 5 miles from Hereford-cross road.

Hope Turnpike, 4 miles from Leominster, 9 from Hereford —on the road.

Kilpeck Castle, 7 miles from Hereford,  $12\frac{1}{2}$  from Monmouth—on the road.

Lugwardine, 3 miles from Hereford, 12 from Ledbury-on the road.

10th Mile Stone, Abergavenny Road, 14 miles from Abergavenny—on the road.

*Moccas*, 9 miles from Hay,  $11\frac{1}{2}$  from Hereford—cross road.

Mynde Park, 7 miles from Hereford, 11 from Monmouth —right of the road.

Newport House, 4 miles from Kington, 16 from Hereford—cross road.

Newtown Turnpike, 8 miles from Hereford, 8 from Ledbury —Frome's Hill road.

Pank's Bridge, 10 miles from Hereford-cross road.

Perrystone, 4 miles from Ross, 8 from Ledbury-left of the road.

Rotherwas, 2 miles from Hereford—on the road to Holme Lacy.

Ruckhall Wood, 31 miles from Hereford-cross road.

Thruxton, 6 miles from Hereford-cross road.

Tibberton, 9 miles from Hereford, 11 from Hay—on the old road.

Westhide, or 5th Mile Stone Frome's Hill Road,  $5\frac{1}{2}$  miles from Hereford, 9 from Bromyard—Frome's Hill road.

Whitfield, 7 miles from Hereford—cross road.

Wormelow Tump,  $6\frac{1}{2}$  miles from Hereford,  $11\frac{1}{2}$  from Monmouth—on the road.

Yazor,  $8\frac{1}{2}$  miles from Hereford, 12 from Kington—on the road.

Proper Accommodation for Hunters and Race Horses will be found at the Inns at the following Places :--

Hereford, The Hotel, The Green Dragon, The Mitre. Ledbury, The Feathers.—Bromyard, 'The Falcon, The Bay Horse.—Leominster, The Oak, The Lion.—Ross, Barrett's Hotel, The Crown.—Kington, The Oxford Arms.— England's Gate.—Harewood's End.—Wormelow Tump. -—Tarrington, The Foley Arms.

-----

## HEYTHROP HUNT.

KENNELS AT HEYTHROF, 2 MILES FROM ENSTONE.

Addlestrop Gate, 3 miles from Stow, 4 from Moreton-in-the-Marsh, 4 from Chipping Norton-on the road.

Barrington Park, 5 miles from Burford,  $5\frac{1}{2}$  from Northeach—right of the road. Barton Gate,  $3\frac{1}{2}$  miles from Enstone, 10 from Bicester on the road.

Begbrook,  $2\frac{1}{2}$  miles from Woodstock,  $5\frac{1}{2}$  from Oxford—on the road.

Bleddington Mill, 4 miles from Chipping Norton,  $4\frac{1}{2}$  from Stow—cross country.

Blenheim, 1 mile from Woodstock.

Boullers Barn,  $1\frac{1}{2}$  mile from Chipping Norton, 7 from Stow — cross country.

Bourton Bridge, 4 miles from Stow, 5 from Northleach—on the road.

Bradwell Grove,  $2\frac{1}{2}$  miles from Burford,  $5\frac{1}{2}$  from Lechlade, 19 from Oxford—left of the road.

Bruern, 5 miles from Chipping Norton, 7 from Burford-

\* Capps Lodge,  $2\frac{1}{2}$  miles from Burford, 7 from Witney—on the Burford side.

\*Chadlington Gate, 5 miles from Chipping Norton, 6 from Witney, 17 from Oxford—on the road, upper end of the Forest.

Chappel House, 1 mile from Chipping Norton, 10 from Shipston,  $10\frac{1}{2}$  from Woodstock—on the Holyhead road.

Cold Asion, 4 miles from Northleach,  $5\frac{1}{2}$  from Stow, 13 from Cheltenham.

\*Cornbury Park,  $5\frac{1}{2}$  miles from Witney,  $7\frac{1}{2}$  from Chipping Norton—on the right-hand side of the Forest.

Ditchley,  $4\frac{1}{2}$  miles from Woodstock, 7 from Chipping Norton —left of the road.

Eyford,  $2\frac{1}{2}$  miles from Stow,  $14\frac{1}{2}$  from Cheltenham—on the road.

\*Fair Spear, 4 miles from Burford,  $4\frac{1}{2}$  from Witney—centre of the Forest.

Farmington Grove, 3 miles from Northleach,  $6\frac{1}{2}$  from Burford—cross country.

Gawcomb,  $3\frac{1}{2}$  miles from Stow, 6 from Burford, 16 from Cheltenham—left of the road.

Hopscrofts Holl, 4 miles from Deddington, 12 from Oxford —left of the road.

Kiddington Gate, 4 miles from Woodstock, 7 from Chipping Norton-on the Holyhead road.

Ledwell Village, 7 miles from Chipping Norton, 8 from Banbury-cross road.

Longborough Gate,  $2\frac{1}{2}$  miles from Stow,  $1\frac{1}{2}$  from Moretonin-the-Marsh—on the road.

New Barn, 2 miles from Northleach,  $6\frac{1}{2}$  from Burford—right of the road.

North Aston, 2 miles from Deddington, 8 from Woodstock, 16 from Buckingham—left of the road.

Northleigh,  $4\frac{1}{2}$  miles from Woodstock, 4 from Witney—on the road.

Parkers Arms,  $4\frac{1}{2}$  miles from Woodstock, 4 from Witney on the road.

Pomfret Castle,  $3\frac{1}{2}$  miles from Chipping Norton, 9 from Banbury, 19 from Oxford—on the road.

\*Potters Lodge, 3 miles from Burford, 7 from Chipping Norton—left of the Forest.

Ranger's Lodge, 5 miles from Chipping Norton, 6 from Witney, 17 from Oxford—on the road, upper end of the Forest.

\*Ringwood Oak,  $2\frac{1}{2}$  miles from Witney, 5 from Burford on the Witney side.

Sandford Park,  $3\frac{1}{2}$  miles from Enstone,  $10\frac{1}{2}$  from Bicester left of the road.

Sarsdon Pillar,  $2\frac{1}{2}$  miles from Chipping Norton,  $8\frac{1}{2}$  from Burford—on the cross road.

Spilsbury, 2 miles from Enstone,  $7\frac{1}{2}$  from Witney, 17 from Oxford—cross country.

Stockbridge,  $1\frac{1}{2}$  mile from Stow, 3 from Moreton-in-the Marsh—cross country.

Tangley Wood, 5 miles from Burford, 5 from Stow,  $5\frac{1}{2}$  from Northleach—cross country.

Tar Wood, 4 miles from Witney,  $6\frac{1}{2}$  from Oxford—cross country.

Westwell Village,  $2\frac{1}{2}$  miles from Burford, 6 from Lechlade —left of the road.

\*White Oak Green or Wittey Green, 3 miles from Witney,  $6\frac{1}{2}$  from Enstone,  $13\frac{1}{2}$  from Oxford—Woodstock side of the Forest on the road to Ramsden.

Wilcote House, 4 miles from Witney, 6 from Woodstock, 13 from Oxford—cross country.

The Fixtures marked thus \* are all in and around Wychwood Forest.

 $\begin{array}{l} \text{Miles.} \\ \left\{ \begin{array}{l} 11 \quad \text{from Woodstock.} \\ 1 \underline{\psi}_{4}^{1} \quad \text{from Deddington.} \\ 1 \underline{\psi}_{4}^{1} \quad \text{from Deddington.} \\ 1 \underline{\psi}_{4}^{1} \quad \text{from Shipston.} \\ 1 \underline{s}_{4}^{3} \quad \text{from Bicester.} \\ 1 1 \quad \text{from Burford.} \\ 8 \quad \text{from Stow.} \\ \underline{s}_{4}^{1} \quad \text{from Moreton-in-the-Marsh.} \\ 1 \underline{s}_{2}^{1} \quad \text{from Moreton-in-the-Marsh.} \\ 1 \underline{s}_{4}^{1} \quad \text{from Oxford.} \\ 1 \underline{s}_{4}^{1} \quad \text{from Worcester.} \end{array} \right.$ 

#### Proper Accommodation for Hunters and Race Horses will be found at the Inns at the following Places :---

Moreton-in-the-Marsh, The Unicorn, The White Hart. — Chipping Norton, The Fox, The White Hart. — Chapel House (one mile from Chipping Norton). — Woodstock, The Bear. — Burford, The Bull. — Bird in Hand (one mile from Burford). — Wilney, Staple Hall, The Crown. — Buckland, The Lamb. — Northleach, The King's Head, The Sherborne Arms, New Barn Inn (two miles on the London road). — Oxford, The Mitre, The Star, The Angel, The Horse and Jockey; Figg's, Symmonds's, and Tollett's Livery Stables. — Stow, The Unicorn, The White Hart. — Shipston, The George, The White Horse. — Broadway Inn. — Naunton Inn. — Foss Bridge (three miles from Northleach on the Cirencester Road). — Abingdon, 'The Lamb, The Crown and Thistle.

95

## HOAR CROSS HUNT.

#### KENNELS AT HOAR CROSS, $2\frac{1}{2}$ MILES FROM ABBOTTS BROMLEY.

Bagot's Park, 2 miles from Abbotts Bromley, 5 from Uttoxeter, 10 from Stafford—cross country.

-----

Black Slough, 3 miles from Lichfield, 6 from Rugeleyright of the road from Lichfield to Ashborne.

Blithbury,  $7\frac{1}{2}$  miles from Lichfield, 10 from Uttoxeter—on the road.

Blithfield,  $2\frac{1}{2}$  miles from Abbotts Bromley, 6 from Stafford, 10 from Lichfield—cross country.

Bradley,  $2\frac{1}{2}$  miles from Ashborne, 8 from Belper—right of the road.

Brereton,  $1\frac{1}{2}$  mile from Rugeley, 6 from Lichfield—on the road.

Bretby Park,  $3\frac{1}{2}$  miles from Burton,  $6\frac{1}{2}$  from Ashby—left of the road from Burton to Ashby De La Zouch.

Catton Hall, 6 miles from Burton-on-Trent, 7 from Lichfield, 10 from Ashby De La Zouch—left of the Burton and Lichfield road.

Chartley Park, 6 miles from Uttoxeter, 8 from Stafford on the road.

Cubley Toll Bar, 5 miles from Ashborne,  $5\frac{1}{2}$  from Uttoxeter —on the road from Ashborne to Lichfield.

Doveridge, 2 miles from Uttoxeter.

Drakelow Hall, 2 miles from Burton, 11 from Lichfield, 9 from Ashby De La Zouch—right of the Burton and Lichfield road.

*Ednaston Lodge*,  $4\frac{1}{2}$  miles from Ashborne,  $8\frac{1}{2}$  from Derby —on the road.

Egginton,  $4\frac{1}{2}$  miles from Burton, 8 from Derby—left of the road.

Foston, 7 miles from Uttoxeter,  $11\frac{1}{2}$  from Derby—on the road.

Gresley Wood,  $4\frac{1}{2}$  miles from Burton, 6 from Ashby De La Zouch, 10 from Lichfield—left of the road from Burton to Atherstone.

Henhurst, 2 miles from Burton, 4 from Tutbury, 10 from Uttoxeter—right of the road from Burton to Uttoxeter.

Holly Bush Hall, 8 miles from Uttoxeter, 8 from Burton, 12 from Lichfield—right of the road from Uttoxeter to Burton.

Ingleby, 7 miles from Burton, 7 from Derby, 7 from Ashby De La Zouch—cross country.

Kedleston Inn, 4 miles from Derby, 4 from Belper, 9 from Wirksworth—on the road from Derby to Wirksworth.

Langley, 5 miles from Derby, 8 from Ashborne-on the road.

Longford Hall, 5 miles from Ashborne, 8 from Derby, 10 from Burton—cross country.

Loxley,  $2\frac{1}{2}$  miles from Uttoxeter,  $11\frac{1}{2}$  from Stafford—on the road.

Needwood House, 5 miles from Burton, 5 from Abbotts Bromley, 10 from Lichfield—right of the road from Burton to Uttoxeter.

New Lodge or Needwood, 7 miles from Burton, 8 from Uttoxeter—right of the road.

Orgreave, 5 miles from Lichfield, 8 from Rugeley, 9 from Burton—on the left of the road from Lichfield to Burton.

Radburn Hall, 4 miles from Derby, 10 from Ashborne-left of the road.

Rangemoor House, 5 miles from Burton, 9 from Abbotts Bromley—left of the road from Burton to Abbotts Bromley.

Rolleston,  $1\frac{1}{2}$  mile from Tetbury, 4 from Burton—left of the road from Tetbury to Burton.

Shirley Park, 3 miles from Ashborne, 10 from Derby-

Shugborough, 4 miles from Rugeley, 5 from Stafford—right of the road.

Snelston, 2 miles from Ashborne,  $7\frac{1}{2}$  from Uttoxeter—right of the road from Ashborne to Lichfield.

Spread Eagle,  $5\frac{1}{2}$  miles from Derby, 6 from Burton—on the road.

Sudbury Coppice, 5 miles from Uttoxeter, 8 from Ashborne, 8 from Burton—on the road from Ashborne to Lichfield.

Swarkstone Bridge, 5 miles from Derby,  $5\frac{1}{2}$  from Castle Donnington, 6 from Ashby De La Zouch—on the road from Derby to Ashby.

Wichnor Park, 6 miles from Lichfield, 7 from Burton-left of the road.

At Burton on Trent there is a First Class Station of the Birmingham and Derby Railway.

Miles.

 $10\frac{1}{2}$  from Ashborne to Uttoxeter.

 $13\frac{1}{2}$  from Ashborne to Derby.

 $1S\frac{1}{3}$  from Derby to Uttoxeter.

- 11 from Derby to Burton.
- 121 from Burton to Lichfield.
- $28\frac{1}{2}$  from Leicester to Derby.
- $17\frac{1}{2}$  from Leicester to Ashby.
  - 9<sup>-</sup> from Ashby to Burton.
- 12 from Burton to Abbotts Bromley.
- 12 from Burton to Uttoxeter.
- 15 from Burton to Tamworth.

Proper Accommodation for Hunters and Race Horses will be found at the Inns at the following Places :--

Ashborne, The Blackmoor's Head. Uttoxeter, The White Hart. Derby, The Bell, The King's Head. Burton-on-Trent, The Queen's Head, The King's Head. Stafford, The Swan, The Maid's Head. The Junction Inn. Ashby De La Zouch, The Moira Arms, The Royal Hotel, The Queen's Head. Lichfield, The George, The Swan, The Crown (George Calloway's).

# HURSLEY HUNT.

KENNELS AT CRAWLEY, 2 MILES FROM WINCHESTER.

~~~~~~~~~

Chilworth Clump, 4 miles from Southampton, $8\frac{1}{2}$ from Winchester—left of the road.

Compton House, $4\frac{1}{2}$ miles from Stockbridge, 6 from Romsey —left of the road.

Crabwood Farm, $2\frac{1}{2}$ miles from Winchester, 7 from Stockbridge—right of the Roman road from Winchester to Salisbury.

Cranbery Park, 5 miles from Winchester, 7 from Southampton—right of the road.

Farley Mount, 5 miles from Winchester, $5\frac{1}{2}$ from Stockbridge—left of the Roman road from Winchester to Salisbury.

Kings Somborne, 3 miles from Stockbridge, $7\frac{1}{2}$ from Romsey—on the road.

Leckford Hut, $3\frac{1}{2}$ miles from Stockbridge, 12 from Popham Lane—on the road.

Lee House, $2\frac{1}{2}$ miles from Romsey, 6 from Southampton—right of the road.

Rookley Pond, 3 miles from Stockbridge, 5 from Winchester —left of the road.

Stackstead House, $4\frac{1}{2}$ miles from Romsey, $6\frac{1}{2}$ from Winchester—cross road.

Standan Gate, 4 miles from Winchester, $6\frac{1}{2}$ from Romsey —on the road.

Toothill, 2 miles from Romsey, 6 from Southampton-left of the road.

Woodman Inn, Sparsholt, 2 miles from Winchester, $6\frac{1}{2}$ from Stockbridge—left of the road.

Railway Stations on the South Western Railway: Winchester, Bishop Stoke, Southampton, and Romsey.

Proper Accommodation for Hunters and Race Horses will be found at the Inns at the following Places :--

Stockbridge, The Grosvenor Arms, Young King's Training Stables.-----Winchester, The George, The Black Swan.

EAST KENT HUNT.

Acrise Mill or Ellore Mill, 6, miles from Folkestone, $12\frac{1}{2}$ from Canterbury—on the road.

Aldington Corner, 6 miles from Ashford, 11 from Folkestone—cross road.

Barham Street, 6 miles from Canterbury, 8 from Doverright of the road.

Bossingham Street, 6 miles from Canterbury, 11 from Folkestone—cross road.

Elham Park, $8\frac{1}{2}$ miles from Folkestone, 9 from Canterbury — cross road.

Horton Park, $S_{\frac{1}{2}}^{1}$ miles from Folkestone, $9_{\frac{1}{2}}^{1}$ from Ashford —right of the road.

Lydden, 4 miles from Dover, $10\frac{1}{2}$ from Canterbury—on the road.

Mock Beggar, $S_{\frac{1}{2}}^1$ miles from Folkestone, $S_{\frac{1}{2}}^1$ from Canterbury—cross road.

New Inn Green, $7\frac{1}{2}$ miles from Folkestone, 9 from Ashford —on the road.

Postling Lees, 7 miles from Folkestone, $10\frac{1}{2}$ from Ashford —right of the road.

Reindean, 4 miles from Folkestone, $14\frac{1}{2}$ from Canterbury on the road.

Sellinge Lees, 3 miles from Faversham, $7\frac{1}{2}$ from Charingcross road.

Sibton Gate, 7 miles from Folkestone, 10 from Canterbury —cross road.

Swingfield Park, 4 miles from Dover, 12 from Canterbury ----left of the road.

West Braburne, $4\frac{1}{2}$ miles from Ashford, 12 from Folkestone — cross road.

Woolwich Wood, 7 miles from Dover, 7 from Canterbury-

Railway Stations : Ashford and Folkestone.

Proper Accommodation for Hunters and Race Horses will be found at the Inns at Ashford, Canterbury, Dover, and Folkestone.

LEDBURY HUNT.

KENNELS AT LEDBURY.

Ashperton Village, 5 miles from Ledbury, 9 from Hereford —on the road.

Aston Ingham, $3\frac{1}{2}$ miles from Newent, $3\frac{1}{2}$ from Mitcheldean —on the road.

Bosbury Village, 4 miles from Ledbury, 8 from Bromyard —right of the road.

Bromesberrow Heath, 4 miles from Ledbury, 5 from Newent, 12 from Horten—on the road from Ledbury. Bronsil, Eastnor, 3 miles from Ledbury, 6 from Malvern-

Chances Pitch Gate, $3\frac{1}{2}$ miles from Ledbury, $4\frac{1}{2}$ from Malvern—on the road.

Colin Park, $2\frac{1}{2}$ miles from Newent, 7 from Ledbury—cross road.

Cradley Workhouse, 3 miles from Malvern, 7 from Ledbury -cross road.

Duke of York, Berrow, 6 miles from Ledbury, 8 from Tewkesbury-on the road.

Dymock, 4 miles from Newent, 4 from Ledbury—on the road.

Halesend Cradley, $3\frac{1}{2}$ miles from Malvern, 7 from Ledbury — cross road.

Hethel Pit Turnpike, Staunton, $7\frac{1}{2}$ miles from Ledbury, $8\frac{1}{2}$ from Gloucester—on the road.

Highnam, 3 miles from Gloucester, 5 from Newent-on the road.

Hope End, $2\frac{1}{2}$ miles from Ledbury, 6 from Malvern—cross road.

2nd-Mile Stone from Bromyard on the Tenbury Road, 9 from Tenbury, 14 from Ledbury.

Munderfield Stocks, $2\frac{1}{2}$ from Bromyard, $9\frac{1}{2}$ from Ledbury on the road.

Newent Wood, 2 miles from Newent, 4 from Mitcheldean—cross road.

Preston Cross, 3 miles from Ledbury 9 from Ross-on the road.

Red Lion, Huntley, $6\frac{1}{2}$ from Gloucester, $9\frac{1}{2}$ from Ross—on the road.

Roughborough, 3 miles from Malvern, 5 from Ledbury-cross road.

Somers Arms, Easton, 2 miles from Ledbury, $6\frac{1}{2}$ from Malvern—right of the road.

Stanley Hill Turnpike, 5 miles from Ledbury, 7 from Bromyard—on the road.

The Feathers, Staunton, $7\frac{1}{2}$ miles from Ledbury, 11 from Cheltenham—on the road.

The Pheasant, Welland Common, 3 miles from Upton-on-

Severn, 5 from Malvern, $6\frac{1}{2}$ from Ledbury—on the road through Little Malvern.

Wall Hills, 2 miles from Ledbury, 13 from Hereford—on the road.

Proper Accommodation for Hunters and Race Horses will be found at the Inns at the following Places :---

Ledbury, The Feathers.—Staunton, The Feathers.— Tewkesbury, The Swan.—Gloucester, The King's Head, The Bell, Booth Hall, The Ram.—Newent, The George.— Upton, The Lion.—Bromyard, The Falcon.—Malvern, The Foley Arms, The Belle Vue.

MR. SELBY LOWNDES' HUNT.

KENNELS AT WHADDEN HALL, 4 MILES FROM BLETCHLEY STATION.

Adstock, 3 miles from Winslow, 4 from Buckingham-on the road.

Beachampton Grove, $2\frac{1}{2}$ miles from Stoney Stratford, $4\frac{1}{2}$ from Wolverton Station, $6\frac{1}{2}$ from Buckingham—cross country.

Bletchley, 1 mile from the Station, which is 46 from London, 6 from Wolverton Station.

Bradwell Abbey, $1\frac{1}{2}$ mile from Stoney Stratford, $1\frac{1}{2}$ from Wolverton Station, $6\frac{1}{2}$ from Fenny Stratford—left of the road from Stoney to Fenny Stratford.

Creslow, $4\frac{1}{2}$ miles from Winslow, 6 from Aylesbury, 7 from Leighton Buzzard Station—right of the road from Aylesbury to Winslow.

Drayton Cross Road, 4 miles from Stoney Stratford, $3\frac{1}{2}$ from Leighton Buzzard Station-cross country.

Fenny Stratford, 1 mile from Bletchley Station, 7 from Stoney Stratford, $12\frac{1}{2}$ from Dunstable-on the road from Dunstable to Stoney Stratford.

Furzen Field, 4 miles from Buckingham, 4 from Stoney Stratford, 6 from Wolverton Station-cross country.

Great Horwood, $2\frac{1}{2}$ miles from Winslow, $4\frac{1}{2}$ from Buckingham, 5 from Stoney Stratford-cross country.

Linford Wood, $1\frac{1}{2}$ mile from Wolverton Station, 3 from Stoney Stratford, 3 from Newport Pagnel-right of the road.

Little Horwood, 5 miles from Buckingham, 5 from Stoney Stratford, 6 from Fenny Stratford, 71 from Wolverton Stationcross country.

Mursley, 3 miles from Winslow, $4\frac{1}{2}$ from Fenny Stratford, $10\frac{1}{3}$ from Aylesbury—cross country.

Nash Čommon, 4 miles from Winslow, 5 from Stoney Stratford, 7 from Wolverton Station—cross country.

Salden Mill, 5 miles from Bletchley Station, 7 from Leighton Buzzard Station—cross country.

Shenley Inn, $3\frac{1}{2}$ miles from Stoney Stratford, $3\frac{1}{2}$ from Fenny Stratford, 41 from Wolverton Station-on the Fenny and Stoney Stratford road.

Swanbourn, $1\frac{1}{2}$ mile from Winslow, $5\frac{1}{2}$ from Fenny Stratford, 9¹/₂ from Aylesbury—cross country.

1 wo Mile Ash, 2 miles from Stoney Stratford, 21 from Wolverton Station, 5 from Fenny Stratford-on the road from Stoney to Fenny Stratford.

Whadden Hall (Kennels), 4 miles from Bletchley Station, 41 from Stoney Stratford, 5 from Winslow, 6 from Buckingham --- cross country.

Wolverton Great Ground, 1 mile from Wolverton Station, 1 from Stoney Stratford-left of the road.

N.B.—There are other places at which these Hounds meet generally on Saturdays, but which are not advertised, as they belong to the Oakley Country. For guide to them refer to that Hunt.

Miles.

Winslow is

 $\begin{cases} 10\frac{1}{2} \text{ from Aylesbury.} \\ 7 \text{ from Buckingham.} \\ 8 \text{ from Bletchley Station.} \end{cases}$

Proper Accommodation for Hunters and Race Horses will be found at the Inns at the following Places :--

Newport Pagnel, The Swan, The Lothbury Inn.—Fenny Stratford, The Swan.—Leighton Buzzard, The Swan.— Aylesbury, The White Hart, The George.—Winslow, The Bell.—Woburn, The George, The Goat.—Buckingham, The Cobham Arms, The White Hart.—Tingewick, Painter's, Bradbury's.—Stoney Stratford, The Cock.—Baffler's Oat, two miles from Buckingham on the road to Brackley.— Tring, The Station, The Crown, The Bull.

LUDLOW HUNT.

KENNELS AT THE WETMOOR, 5 MILES FROM LUDLOW, $11\frac{1}{2}$ FROM KNIGHTON-ON THE RIGHT OF THE ROAD.

Bedstone, 6 miles from Knighton, 10 from Ludlow-cross road.

Bitterley, 5 miles from Ludlow, 5 from Cleobury Mortimer —left of the road.

Bowden Village, 7 miles from Ludlow, 13 from Wenlock-cross road.

Brampton Brian Gate, 6 miles from Knighton, 11 from Ludlow—on the road.

Bucknell Village, 5 miles from Knighton, 12 from Ludlow —left of the road.

Burtley Gate, 3 miles from Leintwardine, 11 from Ludlow —on the cross road to Presteign.

Burwarton, 9 miles from Bridgnorth, 11 from Ludlow-on the road.

Caynham Bridge, 2 miles from Ludlow, 5 from Tenbury-cross road.

Clungunford, 9½ miles from Ludlow—near Hopton Castle. Cookridge Coppice, 4 miles from Ludlow, 5 from Leintwardine—on the road.

Dinchope, 6 miles from Ludlow—cross road to the right of the Craven Arms.

Downton Castle, $2\frac{1}{2}$ miles from Leintwardine, 5 from Ludlow—cross road.

Easton Court, 3 miles from Tenbury, 6 from Ludlow-on the road.

Gatley Coppice, $5\frac{1}{2}$ miles from Ludlow—cross road to Mortimer Cross.

Hope Bagot, 4 miles from Tenbury, 5 from Ludlow-cross road.

Hopton Castle or Park, 5 miles from Clun, 11 from Ludlow — cross road.

Insham Coppice, 6 miles from Ludlow, 6 from Tenbury on the old road.

Kinsley-close to Kington.

Little Hereford Gate, $\overline{4}$ miles from Tenbury, 5 from Ludlow —on the road.

Mary Knowl, 2 miles from Ludlow-on the road to Wigmore.

Milsom Wood, 4 miles from Cleobury Mortimer, 9 from Ludlow—cross road.

Mocktree Hayes, $1\frac{1}{2}$ mile from Leintwardine, 8 from Ludlow —left of the road.

Munslow, 10 miles from Ludlow, 10 from Wenlock—on the road.

Norton's Camp, $6\frac{1}{2}$ miles from Ludlow, 9 from Church Stretton—right of the road.

Oaker, $\overline{3}$ miles from Leominster, 7 from Ludlow—cross road.

Onibury, 5 miles from Ludlow, 11 from Church Stretton on the road.

Orleton Gorse-near Gatley Long Coppice.

Pipe Aston, 4 miles from Ludlow, 12 from Presteign—on the road.

Soudley-close to Clunton, on the left of the road from Craven Arms to Clun.

Stanage, 3 miles from Knighton, 14 from Ludlow-right of the road.

Stanton Lacy, 3 miles from Ludlow, 17 from Wenlock-

The Serpent, 2 miles from Ludlow, 6 from Tenbury-on the old road.

Twitchen Turnpike, 4 miles from Clare, 11 from Ludlow-cross road.

Wigmore Rolls, $7\frac{1}{2}$ miles from Presteign, 8 from Ludlow — cross road.

Proper Accommodation for Hunters and Race Horses will be found at the Inns at the following Places :---

Ludlow, The Crown, The Angel, The Feathers. Bromfield, $2\frac{1}{2}$ miles from Ludlow on the Shrewsbury road. *Tenbury*, The Swan, The Oak. *Cleobury Mortimer*, The Crown. *Presteign*, The Radnorshire Arms. *Knighton*, The Chandos Arms. *Leominster*, The Oak, The Lion. Burwarton. The Craven Arms, 8 miles from Ludlow on the Shrewsbury road. *Caughton*, The Sun.

MR. LUMLEY'S HUNT.

WENNELS AT TICKHILL CASTLE, $7\frac{1}{2}$ MILES FROM DONCASTER, 9 FROM WORKSOP.

~~~~~

Apley Head, 4 miles from Worksop, 5 from East Retford-cross road.

Armsthorpe, 3 miles from Doncaster,  $7\frac{1}{2}$  from Thornecross road.

Barlborough Hall,  $7\frac{1}{2}$  miles from Worksop, 9 from Chester field—right of the road.

Barnby Moor, 3 miles from East Retford,  $5\frac{1}{2}$  from Bawtry —on the road.

Blythe Hall, 3 miles from Barnby Moor, 4 from Bawtry on the road from Allerton to Bawtry.

Blythe Law,  $1\frac{1}{2}$  mile from Barnby Moor, 6 from Bawtry ---on the road from Ollerton to Bawtry.

Bole Guide Post, 3 miles from Gainsborough, 10 from Bawtry—cross road.

Clayworth, 7 miles from Bawtry,  $7\frac{1}{2}$  from Gainsborough—cross road.

Crookhill, 6 miles from Doncaster,  $7\frac{1}{2}$  from Rotheram—left of the road.

Darlton Bar, 3 miles from 'Tuxford—on the road to Dunham.

Dinnington, 7 miles from Tickhill, 7 from Worksop-cross road.

Drakeholes,  $4\frac{1}{2}$  miles from Bawtry, 9 from Gainsborough —on the road.

Gringley-on-the-Hill,  $6\frac{1}{2}$  miles from Gainsborough, 7 from Bawtry—on the road.

Grove Gate,  $1\frac{1}{2}$  mile from East Retford, 6 from Tuxford—right of the road.

Headon Clump, 3 miles from East Retford,  $5\frac{1}{2}$  from Tuxford—cross road.

Hodsock Priory,  $4\frac{1}{2}$  miles from Worksop, 6 from Tickhillcross road.

Jockey House, 4 miles from East Retford, 7 from Ollerton — cross road.

North Carlton, 4 miles from Worksop,  $5\frac{1}{2}$  from Tickhill —on the road.

Osberton, 3 miles from Worksop, 5 from East Retford-

Rossington Bridge,  $4\frac{1}{2}$  miles from Doncaster,  $4\frac{1}{2}$  from Bawtry—on the road.

Sandbeck Park,  $2\frac{1}{2}$  miles from Tickhill, 8 from Worksopright of the road.

Scrooby Inn, 1 mile from Bawtry.

Shire Oaks, 3 miles from Worksop, 9 from Tickhill-

Shooters Hill,  $2\frac{1}{2}$  miles from Bawtry,  $6\frac{1}{2}$  from Doncaster — left of the road.

South Wheatley, 5 miles from East Retford, 5 from Gainsborough—on the road.

Sparkin Hill, 1 mile from Worksop, 8 from Ollerton-on the road.

Stainton Village,  $2\frac{1}{2}$  miles from Tickhill, 9 from Rotherham — cross road.

Stokeham,  $5\frac{1}{2}$  miles from Tuxford, 10 from Gainsborough — cross road.

Swinnow Wood,  $1\frac{1}{2}$  mile from Bawtry,  $2\frac{1}{2}$  from Tickhill on the road.

Thrybergh Park, 3 miles from Rotherham, 9 from Doncaster—on the road.

Trinningly Park, 3 miles from Bawtry, 6 from Doncasterright of the road.

Wickersley Bar,  $2\frac{1}{2}$  miles from Rotherham,  $8\frac{1}{2}$  from Tickhill —on the road.

Wigthorpe Bar, 3 miles from Worksop,  $13\frac{1}{2}$  from Doncaster —on the road.

Proper Accommodation for Hunters and Race Horses will be found at the Inns at the following Places :---

Doncaster, The Salutation, The Rockingham.——Tickhill, Tuxford, Rotherham, Gainsborough, East Retford, Bawtry.

RIGHT HON. S. R. LUSHINGTON'S HUNT.

-----

kennels at norton court,  $3\frac{1}{2}$  miles from faversham,  $4\frac{1}{2}$  from sittingeourne.

......

Belmont Park, 3 miles from Faversham.

Doddington,  $5\frac{1}{2}$  miles from Faversham, 10 from Maidstone —cross road.

Gore Court, 1 mile from Sittingbourne.

Hollingbourne House,  $4\frac{1}{2}$  miles from Lenham, 5 from Maidstone—right of the road.

Key Street, 2 miles from Sittingbourne, 8 from Maidstone and Chatham—on the road.

Leeds Castle,  $4\frac{1}{2}$  miles from Maidstone,  $4\frac{1}{2}$  from Lenhamright of the road.

Lees Court, 4 miles from Faversham.

Long Beach, 1 mile from Charing, 14 from Canterbury—on the road.

Otterden Park or Meadows, 3 miles from Charing, 7 from Faversham—cross road.

Rainham Street, 4 miles from Chatham and Maidstone, 6 from Sittingbourne—on the road.

Ringlestone or Hollingbourne Black Post, 7 miles from Maidstone, 9 from Faversham—cross road.

Rodmersham Lodge, 2 miles from Sittingbourne, 6 from Faversham—right of the road.

Stede Hill,  $2\frac{1}{2}$  miles from Lenham, 8 from Maidstone—right of the road.

The Squirrels, 5 miles from Sittingbourne, 6 from Maidstone.

Tunstal,  $1\frac{1}{2}$  mile from Sittingbourne.

Tyndal Gates and Park, 1 mile from Faversham, 8 from Canterbury.

White Hill, 1 mile from Faversham.

Railway Stations: Maidstone and Ashford.

Proper Accommodation for Hunters and Race Horses will be found at the Plough Inn near Norton Court, and at Green Street, one mile from the Kennel.

## LYNEHAM HUNT.

#### KENNELS AT LYNEHAM, 4 MILES FROM IVYBRIDGE, AND 8 FROM PLYMOUTH.

Bickleigh Bridge, 7 miles from Plymouth, 8 from Tavistock.

Bideford Bridge, 2 miles from South Brent,  $2\frac{1}{2}$  from Ivy Bridge—on the road.

Bullers Arms Dean,  $2\frac{1}{2}$  miles from South Brent, 5 from Ashburton—cross road.

CadoverBridge,  $7\frac{1}{2}$  miles from Tavistock,  $9\frac{1}{2}$  from Plymouth—cross road.

Delamere, 3 miles from Ivy Bridge, 11 from Plymouth-cross road.

Fawn Inn,  $l_{\frac{1}{2}}$  mile from Modbury,  $2\frac{1}{2}$  from Ivy Bridge on the road from Totnes to Plymouth.

Flete,  $2\frac{1}{2}$  miles from Modbury,  $10\frac{1}{2}$  from Plymouth—left of the road.

Flete Western Lodge, 9 miles from Plymouth, 13 from Totnes—on the road.

Gallantry Bower, 5 miles North of Ashburton.

Goodamoor, 5 miles from Ivy Bridge, S from Plymouth-cross road.

Hall Farm, 2 miles from Ivy Bridge, 12 from Plymouth-cross road.

Harburton Ford, 2 miles from South Brent,  $5\frac{1}{2}$  from Ashburton—on the road.

Harford Bridge,  $1\frac{1}{2}$  mile from Ivy Bridge, 12 from Plymouth—cross road.

Hemerdon House, 5 miles from Ivy Bridge, 7 from Plymouth ---right of the road.

Holne Cot, 5 miles North of Ashburton—on Dartmoor Forest.

111

Ivy Bridge,  $5\frac{1}{2}$  miles from South Brent,  $10\frac{1}{2}$  from Plymouth -on the road.

Leather Tor,  $5\frac{1}{2}$  miles from Tavistock,  $10\frac{1}{2}$  from Plymouth -on Dartmoor Forest. Lee Mill Bridge, 7 miles from South Brent, 8 from

Plymouth-on the road.

London Inn, South Brent,  $7\frac{1}{2}$  miles from Ashburton-on the road to Plymouth.

Long Bridge, 3 miles from Plymouth,  $7\frac{1}{2}$  from Ivy Bridge -on the road.

Marley, 5 miles from Totnes,  $17\frac{1}{2}$  from Plymouth—cross road.

Meavy,  $5\frac{1}{2}$  from Tavistock,  $9\frac{1}{2}$  from Plymouth-cross road.

Newnham Park, 6 miles from Plymouth, 7 from Ivy Bridge -left of the road.

Old Marley Lodge, near Harburton Ford,  $1\frac{1}{2}$  mile from South Brent,  $6\frac{1}{2}$  from Ashburton—cross road.

Plym Bridge, 4 miles from Plymouth, 8 from Ivy Bridgeon the road.

Puslinch Bridge, 6 miles from Plymouth, 6 from Modbury -left of the road.

Scobscombe, 4 miles from Modbury, 13 from Plymouth-on the Sea Coast.

Shaugh Bridge, 7 miles from Plymouth, 7 from Tavistock -cross road.

Shipley Bridge,  $2\frac{1}{2}$  miles from South Brent,  $7\frac{1}{2}$  from Ivy Bridge-cross road.

Slade Hall, 41 miles from Ivy Bridge, 10 from Plymouthcross road.

Tolchmoor Gate, 9 miles from Plymouth,  $9\frac{1}{2}$  from Tavistock.

Train Brake,  $4\frac{1}{2}$  miles from Plymouth—on the Sea Coast. Wadham, 9 miles from Plymouth-on the Sea Coast.

Proper Accommodation for Hunters and Race Horses will be found at the Inns at the following Places :-

Ivy Bridge, The London Inn.-The Fawn Inn, half-way between Totnes and Plymouth.——Ashburton.——Totnes.—— Tavistock, The Bedford Arms.——Buckfastleigh. MONMOUTHSHIRE HUNT.

113

KENNELS AT LLANFOIST, 1 MILE FROM ABERGAVENNY.

Broad Oak,  $6\frac{1}{2}$  miles from Monmouth, 9 from Ross-on new Ross road.

Brynderwen,  $2\frac{1}{2}$  miles from Uske, 7 from Abergavenny— —cross road, turn off at Clytha Lodge on the mail road.

Campstown Wood, 4 miles from Grosmont, 8 from Abergavenny-cross road.

Coldbrook Park,  $1\frac{1}{2}$  mile from Abergavenny, 9 from Pontypool—left of the road.

Crowfield, 2 miles from Abergavenny, 15 from Monmouth on new Ross road.

Dingestow Bridge,  $3\frac{1}{2}$  miles from Monmouth, 13 from Abergavenny—on the road.

Graig Finger Post, 7 miles from Monmouth,  $8\frac{1}{2}$  from Abergavenny—new Ross road.

King of Prussia, 3 miles from Abergavenny, 14 from Monmouth—on the mail road.

Llanarth Village, 6 miles from Abergavenny, 9 from Monmouth-left of the road.

Llandewy Court, 3 miles from Abergavenny, 14 from Monmouth-new Ross road.

Llantilio House,  $6\frac{1}{2}$  miles from Abergavenny,  $7\frac{1}{2}$  from Monmouth—old Monmouth road.

Llanvapley Village,  $4\frac{1}{2}$  miles from Abergavenny,  $10\frac{1}{2}$  from Monmouth—old Monmouth road.

, Llanvihangel Crucorney, 5 miles from Abergavenny, 19 from Hereford—on the mail road.

Mitchel Troy, 2 miles from Monmouth,  $14\frac{1}{2}$  from Abergavenny—on the mail road.

Penissa Pluid Toll Bar,  $6\frac{1}{2}$  miles from Abergavenny,  $17\frac{1}{2}$  from Hereford—on the Abergavenny and Hereford road.

Pernrose Church, 8 miles from Monmouth, 9 from Abergavenny-cross road.

Ragland,  $5\frac{1}{2}$  miles from Uske, 7 from Monmouth—on the mail road.

Rockfield, 2 miles from Monmouth, 12 from Abergavenny— —on old Monmouth road.

Skenfrith Bridge,  $9\frac{1}{2}$  miles from Ross, 12 from Abergavenny—on new Ross road.

Tallycoed Wood, 7 miles from Abergavenny, 7 from Monmouth-old Monmouth road.

The Onion, 6 miles from Abergavenny, 8 from Monmouth on old Monmouth road.

Traveller's Rest,  $5\frac{1}{2}$  miles from Monmouth,  $9\frac{1}{2}$  from Abergavenny—cross road,

Tregare Church,  $6\frac{1}{2}$  miles from Monmouth, 10 from Abergavenny—on the road.

Trostry Suspension Bridge, 4 miles from Uske, 7 from Abergavenny—Abergavenny and Uske road.

Proper Accommodation for Hunters and Race Horses will be found at the Inns at the following Places :---

Abergarenny, The Angel, The Swan, Morgan's Stables, Godwin's Stables.—. Monmouth, The Beaufort Arms, The King's Head.—. Ragland, The Beaufort Arms.—. Monmouth Cap Inn, on the road to Hereford.—. Ross, The Hotel, The Crown.

# MR. NAPPER'S HUNT.

**KENNELS AT IFOLD,**  $9\frac{1}{2}$  MILES FROM HASLEMERE, 10 FROM HORSHAM.

·····

Applesham, 2 miles from Shoreham, 2 from Bramber-left of the Adur.

Ashington Gate, 9 miles from Worthing,  $10\frac{1}{2}$  from Horsham —on the road.

Blackdown House, 3 miles from Haslemere, 6 from Petworth—cross road.

Crowell, 7 miles from West Grinstead, 8 from Petworth-cross road.

Daker's Lodge or Beggars Bush, 8 miles from Petworth, 9 from Horsham—cross road.

Denby House, 1 mile from Haslemere.

Dial Post,  $7\frac{1}{2}$  miles from Horsham, 12 from Worthing—on the road.

Dunsfold Common, 6 miles from Godalming, 11 from Horsham—on the road.

Findon Kennel,  $4\frac{1}{3}$  miles from Worthing, 9 from West Grinstead—on the road.

Fisher Street, 6 miles from Petworth,  $9\frac{1}{2}$  from Godalming. Five Oaks, 5 miles from Horsham,  $8\frac{1}{2}$  from Petworth—on the road.

Fox and Hounds, Round Street Common,  $7\frac{1}{2}$  miles from Petworth, 9 from Horsham—cross road.

Frith Hill, Northchapel, 6 miles from Petworth, 10 from Godalming-right of the road.

115

Hascombe Turnpike, 5 miles from Godalming, 11 from Horsham—cross road.

Hurston,  $8\frac{1}{2}$  miles from Steyning, 10 from Petworth—right of the road.

Idehurst, 5 miles from Petworth,  $10\frac{1}{2}$  from Horsham cross road.

Ingrams worze,  $4\frac{1}{2}$  miles from Petworth,  $10\frac{1}{2}$  from Horsham-

Leigh Fark miles from Billinghurst, 7 from Petworth—cross road.

Lisgate Common, 3 miles from Petworth,  $S_{\frac{1}{2}}^{1}$  from Arundel —on the road.

Lowwood  $Here_{1}^{p}$  for Bridge,  $9\frac{1}{2}$  miles from Horsham, 10 from Haslemere—cross, road.

Northchapel Turnpike, 5 miles from Petworth,  $10\frac{1}{2}$  from Godalming—on the road.

Oakhurst,  $6\frac{1}{2}$  miles from Horsham, 8 from Petworth cross road.

 $Pallinghurst Hill, 7\frac{1}{2}$  miles from Godalming, 8 from Petworth—on the road.

Parham Park, 8 miles from Steyning, 9 from Petworth-

Park Hatch,  $5\frac{1}{2}$  miles from Godalming,  $11\frac{1}{2}$  from Horsham — cross road.

Pulborough Mount, 6 miles from Petworth, 10 from Arundel — cross road.

Rowner Mill, 7 miles from Horsham, 7 from Petworth-

Rudgewick Poor House, 7 miles from Horsham, 12 from Guildford—on the road.

Shillinglee Park,  $6\frac{1}{2}$  miles from Petworth,  $9\frac{1}{2}$  from Godalming—right of the road.

Sladeland Kennel, 4 miles from Petworth, 9 from Haslemere-cross road.

Slinfold Lodge, 5 miles from Horsham, 11 from Petworth —cross road.

Storor's Hill,  $6\frac{1}{2}$  miles from Godalming, 10 from Horsham — cross road.

Thakeham Poor House,  $7\frac{1}{2}$  miles from Steyning,  $1\dot{c}\frac{1}{2}$  from Petworth—cross road.

The Compasses, 7 miles from Godalming, 9 from Horsham -cross road.

Wappingthorne Gate, 2 miles from Steyning, 6 from West Grinstead—on the road.

Washington Common,  $4\frac{1}{2}$  miles from Steyning, 12 from Petworth—on the road.

Proper Accommodation for Hunters and Race Horses will be found at Horsham, Godalming, Petworth, Steyning, and Haslemere.



# NEW FOREST HUNT.

KENNELS AT LYNDHURST.

Beaulieu,  $4\frac{1}{2}$  miles from Hythe,  $6\frac{1}{2}$  from Lymington—on the road.

Boldre Wood, 7 miles from Ringwood, 11 from Romseyright of the road.

Breamore, 3 miles from Fordingbridge,  $7\frac{1}{2}$  from Salisburyleft of the road.

Brockenhurst House,  $3\frac{1}{2}$  miles from Lyndhurst, 5 from Lymington—left of the road.

Cadnam Bridge, 6 miles from Romsey, 11<sup>1</sup>/<sub>2</sub> from Ringwood -on the road.

Denny Lodge, 6 miles from Hythe, 7 from Lymington-

Efford Bridge,  $2\frac{1}{2}$  miles from Lymington.

*Hill Top Gate*,  $3\frac{1}{2}$  miles from Hythe,  $7\frac{1}{2}$  from Lymington —on the road.

*Paultons*, 4 miles from Romsey,  $13\frac{1}{2}$  from Ringwood—right of the road.

Pennington Common, 1 mile from Lymington.

Picked Post, 3 miles from Ringwood,  $14\frac{1}{2}$  from Romsey on the road.

Pilewell, 2 miles from Lymington.

Queen's Head, Burley, 5 miles from Ringwood,  $8\frac{1}{2}$  from Lymington—cross road.

Rising Sun, Wootton,  $5\frac{1}{2}$  miles from Lymington, 9 from Ringwood—cross road.

Rockburn Village,  $3\frac{1}{2}$  miles from Fordingbridge, 8 from Salisbury—cross road.

Stoney Cross, S miles from Romsey,  $9\frac{1}{2}$  from Ringwood on the road.

West Park House, 3 miles from Fordingbridge, 9 from Salisbury—cross road.

White Parish, 8 miles from Salisbury, 8 from Romsey—on the road.

Proper Accommodation for Hunters and Race Horses will be found at Lyndhurst, Lymington, and Ringwood.

-----

## OAKLEY HUNT.

~~~~~~

KENNELS AT MILTON ERNEST, 5 MILES FROM BEDFORD.

Ashwood, 6 miles from Newport Pagnel, 7 from Bedford-

Battlesden Lodge Gate, 4 miles from Woburn, 6 from Dunstable—on the road.

Bedford Race Course, 3 miles from Bedford, $5\frac{1}{2}$ from Ampthill—on the road.

Bletsoe, $6\frac{1}{2}$ miles from Bedford, $8\frac{1}{2}$ from Higham Ferrars on the road. Bromham Hall, $2\frac{1}{2}$ miles from Bedford, $10\frac{1}{2}$ from Newport Pagnel—right of the road.

Broughton Gorse, 3 miles from Newport Pagnel, 5 from Fenny Stratford—cross road.

Bushmead, 4 miles from St. Neots, 9 from Bedford—cross country.

Carlton New Barn, 2 miles from Harrold, $4\frac{1}{2}$ from Olney, $7\frac{1}{3}$ from Bedford—cross country.

² Carlton Village, $1\frac{1}{2}$ mile from Harrold, 5 from Olney, 8 from Bedford—cross country.

Castle Ashby, 6 miles from Northampton, 7 from Olney-

Chalgrave, 4 miles from Dunstable, 8 from Ampthill-on the road.

Chicheley, $2\frac{1}{2}$ miles from Newport Pagnel, $10\frac{1}{2}$ from Bedford—on the road.

Clifton Spinnies, 3 miles from Newport Pagnel, 3 from Olney, 8 from Bedford—cross country.

Colmworth, 6 miles from Kimbolton, $7\frac{1}{2}$ from Bedfordcross country.

Colworth House, 3¹/₂ miles from Harrold, 6 from Higham Ferrars, 8 from Bedford—cross country.

Cowper's Oak, 3 miles from Olney, 7 from Northampton, 11 from Bedford—cross country.

Cranfield, 4 miles from Newport Pagnel, 9 from Bedford-

Dungey Corner, $2\frac{1}{2}$ miles from Harrold, 7 from Higham Ferrars, 11 from Bedford—cross country.

Easton Wood, 3 miles from Olney, 8 from Northampton, 10 from Bedford—left of the road from Northampton to Bedford.

Galsey, 7 miles from Kimbolton, 7 from Higham Ferrars, 8 from Bedford—on the road from Bletsoe to Kimbolton.

Great Oaks, $2\frac{1}{2}$ miles from Harrold, 10 from Newport Pagnel—cross road.

Hail Weston, 2 miles from St. Neots, S from Huntingdon, 13 from Bedford—on the road.

Halsey Wood, 5 miles from Higham Ferrars, $10\frac{1}{2}$ from Bedford—cross country, near Souldrop.

Harrold Park, 1 mile from Harrold, $8\frac{1}{2}$ from Higham Ferrars, 9 from Bedford—on the road.

.

Hinwick House, 6 miles from Wellingborough, 6 from Higham Ferrars, 10 from Bedford—cross country.

Howbury, $3\frac{1}{2}$ miles from Bedford, $8\frac{1}{2}$ from St. Neots—on the road.

Kempston Wood, 3 miles from Bedford, $9\frac{1}{2}$ from Newport Pagnel—cross country.

Knotting Fox, 5 miles from Higham Ferrars, 10 from Bedford—on the road.

Knuston Hall, $1\frac{1}{2}$ mile from Higham Ferrars, 14 from Bedford—right of the road.

Leighton King's Wood, 4 miles from Fenny Stratford, 7 from Dunstable—left of the road.

Lidlington, 3 miles from Ampthill, $4\frac{1}{2}$ from Woburn, 8 from Bedford—cross country.

Melchborne House, 5 miles from Kimbolton, 5 from Higham Ferrars, $11\frac{1}{2}$ from Bedford—cross country.

Milton House or The Kennels, 5 miles from Bedford, 10 from Higham Ferrars—left of the road.

Oakley House, 4 miles from Bedford, $6\frac{1}{2}$ from Olney, $11\frac{1}{2}$ from Higham Ferrars—left of the road from Bedford to Higham.

Odel Wood, $1\frac{1}{2}$ mile from Harrold, 8 from Higham Ferrars, 9 from Bedford—cross country.

Pavingham, 3 miles from Harrold, 5 from Bedford—cross country.

Renhold, 3 miles from Bedford, 10 from St. Neots-left of the road.

Ridgmont, 2 miles from Woburn, 5 from Ampthill, $12\frac{1}{2}$ from Bedford—on the road.

Riseley Village, 6 miles from Kimbolton, $7\frac{1}{2}$ from Higham Ferrars, 9 from Bedford—cross road.

Roxton, 4 miles from St. Neots, $7\frac{1}{2}$ from Bedford—on the road.

Salem Thrift, 4 miles from Bedford, $7\frac{1}{2}$ from Olney—on the side of the road.

Shelton Village, 5 miles from Kimbolton, 5 from Higham Ferrars, 14 from Bedford—cross country.

Sherrington Toll Bar, 2 miles from Olney, 3 from Newport Pagnel—on the road.

Snelson, $2\frac{1}{2}$ miles from Harrold, 3 from Olney, 7 from Bedford—cross country.

Steppingley Cross Road, 4 miles from Woburn, 4 from Ampthill, 14 from Bedford—cross conntry.

Swineshead, 31 miles from Kimbolton, 6 from Higham Ferrars, 12 from Bedford—cross country.

Thurleigh Windmill, 7 miles from Bedford, 7 from Kimbolton-cross country.

Tibworth, 4 miles from Dunstable, 5 from Woburn-right of the road.

Turvey Inn, 4 miles from Olney, 4 from Harrold, 8 from Bedford—on the road from Bedford to Olney.

Tyringham, 2 miles from Newport Pagnel, 4 from Olney, 14 from Northampton-right of the road from Newport Pagnel to Northampton.

Wavendon Hall, 3 miles from Woburn, 5 from Newport Pagnel-right of the road.

Weston Underwood, 1 mile from Olney, 5 from Newport Pagnel, 10 from Bedford—on the road.

Woburn Abbey, 1 mile from Woburn, 15 from Bedford, 8 from Newport Pagnel-road from Dunstable to Newport.

Wooton Wood, 5 miles from Bedford, 7 from Newport Pagnel—cross country.

Wyboston Village, 3 miles from St. Neots, 9 from Bedford -right of the road.

Miles.

 $\int 11\frac{3}{4}$ from Olney.

15^{*} from Higham Ferrars. 12 from Kimbolton.

1

Bedford is $\langle 12$ from St. Neots.

 $\begin{bmatrix} S_{\frac{1}{4}} & \text{from Ampthill.} \\ 15_{\frac{1}{2}} & \text{from Woburn.} \\ 13 & \text{from Newport Pagnel.} \end{bmatrix}$

Proper Accommodation for Hunters and Race Horses will be found at the Inns at the following Places :---

Higham Ferrars, The Dragon.—St. Neots, The Cross Keys.—Bletsoe, The Falcon.—Olney, The Ball.— Bedford, The Swan.—Newport Pagnel, The Swan, The Lathbury Inn. ---- Woburn, The George, The Goat. ---- Fenny Stratford, The Swan. ____ Ampthill, The White Hart. _____ Leighton Buzzard, The Swan. ____Biggleswade, The Cross Keys.

MR. PHLLIPS' HUNT.

KENNELS AT CULHAM, 1 MILE FROM ABINGDON.

Baldon, 6 miles from Oxford, 7 from Wallingford—left of the road.

Brightwell House, 2 miles from Watlington, 5 from Wallingford—cross road.

Cuxham, $1\frac{1}{2}$ mile from Watlington, 8 from Thame—left of the road.

Elsfield, 3 miles from Oxford, 11 from Bicester—left of the road.

Garsington, $5\frac{1}{2}$ miles from Oxford, $9\frac{1}{2}$ from Wallingford cross road.

Halton Wood, $5\frac{1}{2}$ miles from Oxford, 8 from Thame—left of the road.

Harpsden, 1 mile from Henley.

.

Ibstone House, 5 miles from Watlington, $6\frac{1}{2}$ from Henleycross road.

Kingwood Common, $4\frac{1}{2}$ miles from Henley, 8 from Wallingford—cross road.

Little Milton, $6\frac{1}{2}$ miles from Thame, $8\frac{1}{2}$ from Wallingford . —on the road.

Maple Durham, $3\frac{1}{2}$ miles from Reading, 3 from Pangbourn Station—on the North of the Thames.

Nettlebed, 5 miles from Henley, 6 from Benson-on the road.

Nuncham Park, 6 miles from Oxford, 7 from Wallingford—right of the road.

Nuffield Common, $4\frac{1}{2}$ miles from Wallingford, $6\frac{1}{2}$ from Henley—on the road.

Shirburn Wood, 1 mile from Watlington.

Shotover House, $4\frac{1}{2}$ miles from Oxford, 9 from Thame—on the road.

4

Stadhampton, 7 miles from Wallingford, $7\frac{1}{2}$ from Thame-on the road.

Stow Wood, 4 miles from Oxford, 9 from Bicester-on the road.

Swincombe, $3\frac{1}{2}$ miles from Watlington, 7 from Henley—cross road.

Thame Park, 1 mile from Thame.

Woodcote Common, 6 miles from Wallingford, $7\frac{1}{2}$ from Reading—cross road.

Proper Accommodation for Hunters and Race Horses will be found at the Inns at the following Places :--

Abingdon, The Lamb, The Crown and Thistle, The New Inn. — Oxford, The Mitre.

PUCKERIDGE HUNT.

KENNELS, 3 MILES FROM PUCKERIDGE.

Angel, Hadham, $4\frac{1}{2}$ miles from Bishop Stortford, 7 from Ware—cross country.

Bennington, 5 miles from Stevenage, 6 from Buntingford, $7\frac{1}{2}$ from Ware—cross country.

Brent Pelham, 5 miles from Buntingford, $6\frac{1}{2}$ from Newport, $7\frac{1}{2}$ from Bishop Stortford—cross country.

Chipping, $5\frac{1}{2}$ miles from Royston, 12 from Ware—on the road.

Cumbelow, 4 miles from Buntingford, 7 from Baldockcross road.

Darsels, $5\frac{1}{2}$ miles from Barkway, $8\frac{1}{2}$ from Ware—on the road from Ware to Cambridge.

Elsenham, 5 miles from Bishop Stortford, $6\frac{1}{2}$ from Newport —on the right of the Eastern Counties Railway.

Great Munden, $3\frac{1}{2}$ miles from Buntingford, 7 from Ware cross country.

Hadham Mill, 5 miles from Ware, 6 from Bishop Stortford —cross country.

Hazel End, 2 miles from Bishop Stortford, $7\frac{1}{2}$ from Newport—left of the road.

Langley Green, 6 miles from Newport, $7\frac{1}{2}$ from Royston, 11 from Bishop Stortford—cross country.

Layston, 1 mile from Buntingford, 7 from Royston—right of the road.

Littlebury Green, $3\frac{1}{2}$ miles from Saffron Walden, $9\frac{1}{2}$ from Royston, 14 from Cambridge—cross country.

Manuden, 4 miles from Bishop Stortford, 6 from Newport -cross country.

Measden Green, 7 miles from Newport, 8 from Royston cross country.

Patmore Heath, 5 miles from Bishop Stortford, 6 from Buntingford—cross country.

Peverels, 2 miles from Newport, 2 from Saffron Walden, 6 from Thaxted—cross country.

Sandon, $4\frac{1}{2}$ miles from Buntingford, 5 from Royston, $5\frac{1}{2}$ from Baldock—cross country.

Stanstead, 3 miles from Bishop Stortford, $6\frac{1}{2}$ from Newport —right of the Eastern Counties Railway.

Stondon, 6 miles from Ware, 7 from Bishop Stortford—right of the road from Ware to Puckeridge.

The Kennels, 3 miles from Puckeridge, 4 from Bishop Stortford, 8 from Ware—right of the road from Ware to Royston.

Thorley, 2 miles from Bishop Stortford, $5\frac{1}{2}$ from Harlow—left of the road.

Throcking, $1\frac{1}{2}$ mile from Buntingford, 7 from Royston—left of the road.

Walkern, $4\frac{1}{2}$ miles from Stevenage, $5\frac{1}{2}$ from Buntingford cross country.

Wallington, 4 miles from Baldock, 5 from Buntingford, $6\frac{1}{2}$ from Royston—cross country.

Watton, $5\frac{1}{2}$ miles from Hertford, 6 from Stevenage—on the road.

Widdington, $5\frac{1}{2}$ miles from Saffron Walden, S from Bishop Stortford—on the right of the Eastern Counties Railway.

Railway Stations on the Eastern Counties Line: Hertford, Ware, Sawbridgeworth, Bishop Stortford, Stanstead, Elsenham, Newport, Audley End, Chesterford, and Whittlesford.

Miles.

17 from Ware to Royston. 131 from Bishop Stortford to Ware. 71 from Hatfield to Hertford. 51 from Hatfield to Welwyn.

Proper Accommodation for Hunters and Race Horses will be found at the Inns at the following Places :---

Puckeridge, The White Hart, The Bell.—Ware, The New Bull, The Saracen's Head; Williams' Livery Stables. —The Wadesmill, 2 miles from Ware, on the road to Royston.—Royston, The Bull, The Crown.—Hoddesdon, The Bull.—Bishop Stortford, The George, The Crown.— Hatfield, The Red Lion.—Hertford, The Salisbury Arms, The Dimsdale Arms.—Stanstead, The Bell, The Feathers. —Harlow, The George.—Buntingford, The George, The Bell.—Stevenage, The White Horse.—Hitchin, The Crown.—Baldock, The White Horse.—Watton, The White Horse.—Hadham, The Angel.

PYTCHLEY HUNT.

KENNELS AT BRIXWORTH, 6 MILES FROM NORTHAMPTON.

Althorpe Park, $5\frac{1}{2}$ miles from Northampton, 14 from Towcester, 14 from Rugby—left of the road from Northampton to Rugby.

Arthingworth, 4 miles from Market Harborough, 13 from Northampton—left of the road.

Badby Wood, $2\frac{1}{2}$ miles from Daventry, 5 from Weedon Station, $18\frac{1}{2}$ from Learnington—cross country.

Barton Seagrave, 2 miles from Kettering, $7\frac{1}{2}$ from Thrapston, $13\frac{1}{2}$ from Northampton—on the road.

Bilton, $1\frac{1}{2}$ mile from Rugby Station, 12 from Learnington, 26 from Northampton—on the road.

Bilton Grange, $2\frac{1}{2}$ miles from Rugby Station, 12 from Learnington, $19\frac{1}{2}$ from Northampton—left of the road from Rugby to Dunchurch.

Boughton, 3 miles from Northampton, 14 from Market Harborough—on the road.

Brampton Wood, $2\frac{1}{2}$ miles from Market Harborough, $7\frac{1}{2}$ from Kettering, 14 from Uppingham—left of the road.

Braybrooke, $2\frac{1}{2}$ miles from Market Harborough, 15 from Northampton, 16 from Uppingham—left of the road.

Brixworth Kennels, 6 miles from Northampton, 10 from Wellingborough, 11 from Market Harborough—on the road.

Brock Hall, 2 miles from Weedon Station, 4 from Daventry, S from Northampton—cross country.

Bulwick, 8 miles from Uppingham, 10 from Stamford, 13 from Kettering—on the road from Stamford to Kettering.

Buttocks Booth, 3 miles from Northampton, 11 from Kettering—on the road.

Catthorpe, $3\frac{1}{2}$ miles from Rugby, $4\frac{1}{2}$ from Lutterworth, 16 from Northampton—cross country.

126

Causton, $2\frac{1}{2}$ miles from Rugby Station, 11 from Learnington, $20\frac{1}{2}$ from Northampton—left of the road.

Cold Ashby, 9 miles from Market Harborough, 11 from Rugby, 12 from Northampton—cross country.

Cottesbrook Park, 9 miles from Market Harborough, 9 from Northampton—right of the road.

Cransley, $2\frac{1}{2}$ miles from Kettering, 10 from Market Harborough, 12 from Northampton—right of the road.

Crick, $5\frac{1}{2}$ miles from Rugby, $13\frac{1}{2}$ from Northampton, 19 from Learnington—on the road.

Dallington, $1\frac{1}{2}$ mile from Northampton—right of the road from Northampton to Rugby.

Daventry, 12 miles from Northampton, 18 from Learnington, 19 from Coventry—on the road.

Desborough, 5 miles from Market Harborough, 6 from Kettering, 13 from Uppingham—on the road.

 $\hat{D}ingley$, $2\frac{1}{2}$ miles from Market Harborough, 9 from Kettering, 13 from Uppingham—cross country.

Dodford Village, 1 mile from Weedon Station, $3\frac{1}{2}$ from Daventry—right of the road.

Dunchurch, 3 miles from Rugby Station, 12 from Learnington, $19\frac{1}{2}$ from Northampton—on the Coventry road.

Duston, $1\frac{1}{2}$ mile from Northampton, $6\frac{1}{2}$ from Weedon Station—right of the road.

Ecton, 5 miles from Northampton, $5\frac{1}{2}$ from Wellingborough —on the road.

Everdon, $3\frac{1}{2}$ miles from Daventry, $3\frac{1}{2}$ from Weedon Station, $20\frac{1}{2}$ from Learnington—cross country.

Farming Wood, 6 miles from Thrapston, $11\frac{1}{2}$ from Uppingham, 16 from Stamford—cross country.

Finedon Poplars, 5 miles from Wellingborough, 6 from Kettering, 6 from Thrapston—on the road from Thrapston to Wellingborough.

Fox Hall Inn, 7 miles from Market Harborough, 11 from Northampton, 17 from Uppingham—left of the road.

Gibb Wood, $4\frac{1}{2}$ miles from Kettering, $9\frac{1}{2}$ from Northampton—on the road.

Great Billing, 4 miles from Northampton, 6 from Wellingborough—on the road.

Great Harrowden, 2 miles from Wellingborough, 5 from Kettering, 10 from Northampton—on the road.

Great Oakley, $4\frac{1}{2}$ miles from Kettering, 10 from Upping ham, 10 from Market Harborough—right of the road. Guilsborough, 9 miles from Northampton, 10 from Market Harborough—left of the road.

Harleston, 4 miles from Northampton, 14 from Towcester, 15 from Rugby—on the road.

Harrington, 5 miles from Market Harborough, 13 from Northampton, $15\frac{1}{2}$ from Uppingham—left of the road.

Hemplow Hills, 6 miles from Lutterworth, 10 from Market Harborough, 15 from Northampton—cross country.

Hotden by, $6\frac{1}{2}$ miles from Northampton, $12\frac{1}{2}$ from Market Harborough—left of the road.

Kelmarsh, $4\frac{1}{2}$ miles from Market Harborough, $12\frac{1}{2}$ from Northampton—on the road.

Kilsby, 5 miles from Rugby, 6 from Daventry-on the road.

Lamport, $S_{\frac{1}{2}}$ miles from Northampton, 9 from Market Harborough—on the road.

Maidwell, 7 miles from Market Harborough, 10 from Northampton—on the road.

Misterton, 1 mile from Lutterworth, 12 from Market Harborough, $6\frac{1}{2}$ from Rugby—left of the road.

Naseby, 7 miles from Market Harborough, 11 from Northampton—cross country.

Nobottle Wood, 5 miles from Northampton, 13 from Towcester, $14\frac{1}{2}$ from Rugby—cross country.

North Kilvorth, 5 miles from Lutterworth, 8 from Market Harborough, 9 from Rugby-on the road.

North Kilworth Lodge, 4 miles from Lutterworth, 9 from Market Harborough, $S\frac{1}{2}$ from Rugby—left of the road.

Orlingbury, $3\frac{1}{2}$ miles from Wellingborough, 5 from Kettering, 10 from Northampton—right of the road.

Oundle Wood, $1\frac{1}{2}$ mile from Oundle, 8 from Thrapstoncross road.

Oxendon, $2\frac{1}{2}$ miles from Market Harborough, $14\frac{1}{2}$ from Northampton—on the road from Market Harborough to Northampton.

Pipwell Wood, $5\frac{1}{2}$ miles from Market Harborough, $6\frac{1}{2}$ from Kettering, 10 from Uppingham—cross country.

Pitsford, 4 miles from Northampton, $9\frac{1}{2}$ from Wellingborough, 13 from Market Harborough—on the road.

Pytchley, 3 miles from Kettering, 11 from Northampton left of the road.

Sibbertoft, 5 miles from Market Harborough, 15 from Northampton—cross country.

Spratton, 6 miles from Northampton, 11 from Market Harborough—on the road from Northampton to Lutterworth.

Spring Wood, 7 miles from Thrapston, 11 from Uppingham, 15 from Stamford—cross country.

Stanford, 4 miles from Lutterworth, 6 from Rugby, 12 from Market Harborough—cross country.

Stowe Wood, 2 miles from Weedon Station, 5 from Daventry, 10 from Northampton—cross country.

Sulby, 6 miles from Market Harborough, 12 from Rugby, 15 from Northampton—right of the road from Market Harborough to Northampton.

Swinford, $3\frac{1}{2}$ miles from Lutterworth, 12 from Market Harborough, 5 from Rugby—cross country.

Sywell Wood, 5 miles from Wellingborough, 7 from Northampton, 7 from Kettering—right of the road.

Thornby, $9\frac{1}{2}$ miles from Market Harborough, 11 from Northampton, 11 from Rugby—cross country.

Thorpe Malsor, 2 miles from Kettering, 14 from Northampton, 14 from Uppingham—cross country.

Walcot Village, $1\frac{1}{2}$ mile from Lutterworth, $6\frac{1}{2}$ from Rugby, 12 from Market Harborough—right of the road.

Watford, 8 miles from Rugby, $4\frac{1}{2}$ from Daventry, 11 from Northampton—close to Crick Station.

Weekly Hall Wood, 2 miles from Kettering, 12 from Uppingham—on the road.

Welford, $\$_{\frac{1}{2}}$ miles from Lutterworth, S from Market Harborough, 15 from Northampton—road from Lutterworth to Northampton.

Welton, 3 miles from Daventry, $5\frac{1}{2}$ from Weedon Station, 12 from Northampton—left of the road from Northampton to Rugby.

Winnick Warren, 9 miles from Rugby, 12 from Northampton, 11 from Market Harborough—cross country.

Wootton, $2\frac{1}{2}$ miles from Northampton, $6\frac{1}{2}$ from Towcester, $10\frac{1}{2}$ from Stoney Stratford—left of the road from Northampton to Stoney Stratford.

Yelvertoft, 6 miles from Rugby, 14 from Northampton, 21 from Learnington—cross country.

Railway Stations : Wolverton, Roade, Blisworth, Weedon,

Crick, Rugby, Northampton, Billing Road, Castle Ashby, Wellingborough, Ditchfort, Higham Ferrars, Ringsted, Thrapston, Thorpe, Barnwell, Oundle.

Miles.

Northampton is $\begin{cases} 5 & \text{from Blisworth Railway Station.} \\ 12 & \text{from Daventry.} \\ 10\frac{1}{2} & \text{from Wellingborough.} \\ 17 & \text{from Market Harborough.} \\ 19 & \text{from Rugby.} \\ 15 & \text{from Newport Pagnel.} \\ 9 & \text{from Towcester.} \\ 13 & \text{from Stoney Stratford.} \end{cases}$

Leamington to Daventry 18 miles. Leicester to Market Harborough 15 miles. Melton to Uppingham 15 miles.

Proper Accommodation for Hunters and Race Horses will be found at the Inns at the following Places :-

Oakham, The Crown, The George, ---- Uppingham, The Falcon.—Hinckley, The Bull, The George. Lutterworth, The Denbigh Arms.—Market Harborough, The Angel, The Swan.——Kettering, The George, The White Hart.—— Rugby, The Spread Eagle.——Dunchurch, The Dun Cow. *Hagoy*, The Spread Eagle. — *Duncharch*, The Dun Cow. — *Higham Ferrars*, The Dragon. — *Brixworth*, The Red Lion. — *Daventry*, The Wheat Sheaf. — *Northampton*, The George. — *Towcester*, The Saracen's Head, The White Horse. — *Olney*, The Bull. — *Newport Pagnel*, The Swan. ------The Lathbury Inn.

QUORN HUNT.

KENNELS AT QUORNDON, $2\frac{1}{2}$ MILES FROM LOUGHBOROUGH.

Ab-Kettleby, $3\frac{1}{2}$ miles from Melton—on the road to Nottingham.

Allexton, 4 miles from Uppingham, $15\frac{1}{2}$ from Melton, 16 from Leicester—left of the road.

Ashford by, $3\frac{1}{2}$ miles from Melton, 7 from Syston Railway Station—right of the road.

Bardon Hall, $9\frac{1}{2}$ miles from Leicester, 21 from Melton right of the road from Leicester to Ashby.

Barkby Hall, $1\frac{1}{2}$ mile from Syston Railway Station, $4\frac{1}{2}$ from Leicester, 11 from Melton—cross country.

Beau Manor, $9\frac{1}{2}$ miles from Leicester, 11 from Syston Railway Station, 17 from Melton—left of the road from Leicester to Loughborough.

Beeby, 4 miles from Syston Railway Station, 5 from Leicester, 10 from Melton—cross country.

Billesdon, 9 miles from Leicester, 12 from Melton-on the road from Leicester to Uppingham.

Bradgate Park, $5\frac{1}{2}$ miles from Leicester, 18 from Melton —right of the road from Leicester to Ashby.

Brooksby Gate, $4\frac{1}{2}$ miles from Syston Railway Station, 6 from Melton, 9 from Leicester—on the road.

Bunny Park, 14 miles from Syston Railway Station, 15 from Melton, 17 from Leicester—on the road from Melton to Nottingham.

Burleigh, 1 mile from Loughborough, 4 from Mount Sorrel-cross road.

Burton-on-the-Wolds, 4 miles from Loughborough, 11 from Melton-cross road.

Church Langton, $3\frac{1}{2}$ miles from Market Harborough, 10 from Uppingham—cross road.

131

Cranhoe, 6 miles from Market Harborough, 8 from Uppingham, 12 from Leicester—cross road.

Enderby, 5 miles from Leicester, 20 from Melton—cross country.

Gaddesby, $4\frac{1}{2}$ miles from Syston Railway Station, $6\frac{1}{2}$ from Melton—cross country.

Great Dalby, 3 miles from Melton, $12\frac{1}{2}$ from Syston Railway Station, 13 from Leicester—cross country.

Great Glen, 6 miles from Leicester, 9 from Market Harborough, $17\frac{1}{2}$ from Melton—on the road.

Grooby, 4 miles from Leicester, 13 from Ashby De La Zouch—on the road.

Gumley, 12 miles from Leicester, 22 from Melton-cross country.

Gumstone Village, 5 miles from Melton, 10 from Loughborough-cross road.

Holt, 4 miles from Rockingham, 7 from Market Harborough, 20 from Melton—cross road.

Holwell, 4 miles from Melton, $14\frac{1}{2}$ from Syston Railway Station, 19 from Leicester—right of the road from Melton to Nottingham.

Houghton-on-the-Hill, 6 miles from Leicester, 13 from Melton—right of the road from Leicester to Uppingham.

Ingarsby, 6 miles from Leicester, 12 from Melton -left of the road from Leicester to Uppingham.

John-o'-Gaunt, 7 miles from Syston Railway Station, 9 from Leicester, 10 from Melton—cross country.

- Keythorpe, 12 miles from Leicester, 16 from Melton-right of the road from Leicester to Uppingham.

Kibworth, 6 miles from Harborough, 9 from Leicester, 19 from Melton—on the road.

Kilby Bridge or Wharf, 6 miles from Leicester, 21 from Melton—on the road from Leicester to Northampton.

Kirby Gate, $2\frac{1}{2}$ miles from Melton, S from Syston Railway Station, $12\frac{1}{2}$ from Leicester—on the road.

Loseby, $6\frac{1}{2}$ miles from Syston Railway Station, 9 from Leicester, 9 from Melton—cross country.

- 4th Mile Stone, Hinckley Road, 4 miles from Leicester, 10 from Hinckley—on the road.

Narborough, $4\frac{1}{2}$ miles from Leicester, $9\frac{1}{2}$ from Lutterworth -- on the old Fosse road.

Noseley, $7\frac{1}{2}$ miles from Market Harborough, S from Uppingham, $10\frac{1}{2}$ from Leicester—cross road. Oadby Toll Bar, 3 miles from Leicester, 17 from Melton on the road from Leicester to Market Harborough.

Prestwold, 3 miles from Loughborough, 12 from Meltonright of the road from Loughborough to Nottingham cross roads.

Quenby, $6\frac{1}{2}$ miles from Syston Railway Station, $8\frac{1}{2}$ from Leicester, 10 from Melton—cross country.

Quorn House or Wood, $1\frac{1}{2}$ mile from Mount Sorrel, 3 from Loughborough, 14 from Melton—on the road.

 $\bar{R}agdale$, 7 miles from Melton, 9 from Syston Railway Station, 15 from Leicester—cross country.

Ratby Burrows, $5\frac{1}{2}$ miles from Leicester, 18 from Melton cross country.

Ratcliffe, 3 miles from Syston Railway Station, 8 from Melton—cross country.

Roecliffe House, $6\frac{1}{2}$ miles from Leicester, 18 from Melton right of the road from Leicester to Ashby.

Rollestone, 10 miles from Leicester, 14 trom Melton—cross country, right of the road from Leicester to Uppingham.

Rothby Plain, $1\frac{1}{2}$ mile from Mount Sorrel, 6 from Leicester-cross road.

Scraptoft, 4 miles from Leicester, 13 from Melton-left of the road from Leicester to Uppingham.

Shankton Holt, 9 miles from Leicester, 16 from Meltoncross country.

Shearsby, 9 miles from Leicester, 24 from Melton—left of the road from Leicester to Northampton.

Six Hills, 6 miles from Loughborough, S from Melton, $11\frac{1}{2}$ from Leicester—cross country.

Staunton Wyville, 10 miles from Leicester, 19 from Melton — cross country.

Stewards Hay, 6 miles from Leicester, 19 from Melton right of the road from Leicester to Ashby.

Thrussington, 4 miles from Syston Railway Station, $7\frac{1}{2}$ from Melton—left of the road.

Wartnaby Stone Pits, 4 miles from Melton, 10 from Syston Railway Station, $15\frac{1}{2}$ from Leicester—cross country.

Widmerpool, $9\frac{1}{2}$ miles from Melton, 10 from Syston Railway Station, 16 from Leicester—cross country.

Wigstone, 4 miles from Leicester, 19 from Melton—on the road from Leicester to Northampton.

Wimeswold, 10 miles from Syston Railway Station, 11 from Melton, 13¹/₂ from Leicester—cross country (Notts side). Syston Railway Station is $4\frac{1}{2}$ miles from Leicester, and $10\frac{1}{2}$ from Melton.—The distance from this Station is not mentioned if Leicester be nearer.

There is a Railway Station at Leicester.

 $\begin{array}{l} \mbox{Miles.} \\ \mbox{26} \\ \mbox{Leicester} \ \ is \ \begin{cases} 26\frac{1}{2} \ from \ Burton-on-Trent. \\ 17 \ from \ Ashby \ De \ La \ Zouch. \\ 28\frac{1}{2} \ from \ Derby. \\ 14 \ from \ Hinckley. \\ 12\frac{1}{2} \ from \ Derby. \\ 14\frac{1}{2} \ from \ Lutterworth. \\ 14\frac{1}{2} \ from \ Market \ Harborough. \\ 20^{\circ} \ from \ Uppingham. \\ 15\frac{1}{2} \ from \ Melton. \\ \end{cases} \\ \mbox{Melton is} \ \begin{cases} 16 \ from \ Grantham. \\ 10 \ from \ Oakham. \\ 19 \ from \ Mottingham. \\ 19 \ from \ Bingham. \\ 17 \ from \ Loughborough \ (computed). \end{cases}$

Proper Accommodation for Hunters and Race Horses will be found at the Inns at the following Places :---

Grantham, The George, The Angel, The Blue Horse. Loughborough, The King's Head, The Black Horse. Melton, The George, The Bell and Swan, The Harborough Arms.—Leicester, The Bell, The Swan with Two Necks, The Three Crowns.—Hinckley, The Bull, The George. Market Harborough, The Angel, The Swan.—Ashhy De La Zouch, The Moira Arms, The Royal Hotel, The Queen's Head.—Lutterworth, The Denbigh Arms.—Newark, The Falcon.—Atherston, The Three Tuns, The Bull's Head, The George.—Widmerpool Inn.—Oakham, The Crown, The George.—Nottingham, The Flying Horse, The Maypole, The Windmill.—Uppingham, The Falcon.—Syston Railway Station.—Great Bowden Inn, 2 miles from Market Harborough, on the road to Billesdon and Melton.

RUFFORD HUNT.

KENNELS AT RUFFORD ABBEY, 2 MILES FROM OLLERTON, 12 FROM NEWARK.

Berry Hill, 1 mile from Mansfield.

Besthorpe, $6\frac{1}{2}$ miles from Newark, $6\frac{1}{2}$ from Ollerton—left of the road.

Clipstone Village, 4 miles from Ollerton, $5\frac{1}{2}$ from Mansfield — cross road.

Clown, 7 miles from Worksop, $8\frac{1}{2}$ from Chesterfield—cross road.

Cocking Moor, 3 miles from Ollerton, $4\frac{1}{2}$ from Tuxford—cross road.

Dean Hall, 5 miles from Newark, 8 from Ollerton-on the road.

Epperstone Village, 5 miles from Southwell, $7\frac{1}{2}$ from Nottingham—cross road.

Fox and Hounds Inn, 6 miles from Nottingham, 14 from Ollerton-on the road.

Kelham, $2\frac{1}{2}$ miles from Newark, 11 from Ollerton—on the road.

Kirklington, 7 miles from Newark, $9\frac{1}{2}$ from Mansfield—on the road.

Kneesall Green, 4 miles from Ollerton, $9\frac{1}{2}$ from Newark-right of the road

Labor in Vain, 4 miles from Ollerton—left of the road to Nottingham.

Langwith Lodge, 7 miles from Mansfield, 7 from Worksop —left of the road.

Laxton Village, 3 miles from Tuxford, $4\frac{1}{2}$ from Ollerton cross road.

Lound Hall, 3 miles from Tuxford, 5 from East Retford left of the road.

135

North Gate, Oxton Warren, $8\frac{1}{2}$ miles from Nottingham, $9\frac{1}{2}$ from Ollerton—on the road.

Norwood Park, 1 mile from Southwell.

Ossington, 5 miles from Tuxford, $9\frac{1}{2}$ from Newark—right of the road.

Oxton Toll Gate, 2 miles from Oxton Village—on the road to Southwell.

Oxton Village, $7\frac{1}{2}$ miles from Nottingham, 6 from South-well-cross road.

Park Hall, $2\frac{1}{2}$ miles from Mansfield, $9\frac{1}{2}$ from Worksop—left of the road.

Peafield House, $2\frac{1}{2}$ miles from Mansfield, $10\frac{1}{2}$ from Worksop —right of the road.

Rufford Abbey, 2 miles from Ollerton, 12 from Newark right of the road.

Thoresby Park, $3\frac{1}{2}$ miles from Ollerton, $6\frac{1}{2}$ from Worksop —right of the road.

Thurgarton Priory, $3\frac{1}{2}$ miles from Southwell, 9 from Nottingham—right of the road.

Uplon Village, 2 miles from Southwell, 4 from Newark—on the road.

Walesby Village, 3 miles from Ollerton, 4 from Tuxford-cross road.

White Posts, $7\frac{1}{2}$ miles from Ollerton, $10\frac{1}{2}$ from Nottingham —on the road.

Willow Green, 1 mile from Ollerton.

Winkburn Hall, 6 miles from Newark, $7\frac{1}{2}$ from Ollerton—left of the road.

Railway Stations on the Derby and Lincoln Line: Nottingham, Carlton, Barton Joyce, Lowdham, Thurgarton, Fiskerton, Southwell, Newark, and Chesterfield.

Proper Accommodation for Hunters and Race Horses will be found at the Inns at the following Places :---

Nottingham, The Flying Horse, The Maypole, The Windmill, The George the Fourth, The White Lion, Kewney Stables.——Newark, The Elephant and Castle.——Tuxford, Mansfield, Ollerton, and East Retford.

SHROPSHIRE & WHEATLAND HUNT.

KENNELS AT COUND, 6 MILES FROM SHREWSBURY, 6 FROM WENLOCK; AND AT BRIDGNORTH.

Atcham Bridge, 4 miles from Shrewsbury, $7\frac{1}{2}$ from Watling Street—on the road.

Battlefield, 3 miles from Shrewsbury, 9 from Wem-on the Whitchurch road.

Berrington Village, $4\frac{1}{2}$ miles from Shrewsbury, $11\frac{1}{2}$ from Iron Bridge—right of the road.

Bickley Coppice, $4\frac{1}{2}$ miles from Shrewsbury—on the right of Monford Bridge.

Bolas Village, 8 miles from Market Drayton, 12 from Shrewsbury-cross road.

Bomer, $3\frac{1}{2}$ miles from Shrewsbury, $10\frac{1}{2}$ from Church Stretton—cross road.

Chatford, 6 miles from Shrewsbury-cross road.

Condover, 5 miles from Shrewsbury, $S_{\frac{1}{2}}^{1}$ from Church Stretton —left of the road.

Cross Gates, Welshpool Road, 6 miles from Shrewsbury, 12 from Welshpool—on the road.

Hanwood Village, 4 miles from Shrewsbury, $17\frac{1}{2}$ from Montgomery—on the road.

Hardwick Lodge, $5\frac{1}{2}$ miles from Shrewsbury, $6\frac{1}{2}$ from Wem —on the road to Whitchurch.

High Ercal, 8 miles from Shrewsbury, 13 from Market Drayton-cross road.

Holly Coppice, $4\frac{1}{2}$ miles from Shrewsbury, 8 from Wellington—cross road.

Leaton Knowle, $3\frac{1}{2}$ miles from Shrewsbury, 5 from Baschurch—left of the road.

5th Mile Stone, Baschurch Road, 5 miles from Shrewsbury, 3 from Baschurch—on the road.

Oakwood, 10 miles from Shrewsbury-cross road.

Pimhill, 5 miles from Wem, $5\frac{1}{2}$ from Shrewsbury—on the road.

Pythians Gate, 5 miles from Shrewsbury, 7 from Church Stretton—on the road.

Sundorne, $2\frac{1}{2}$ miles from Shrewsbury, $10\frac{1}{2}$ from Wemright of the road from Shrewsbury to Whitchurch.

The Fox, Albrighton, $3\frac{1}{2}$ miles from Shrewsbury, 7 from Wem—on the road.

Wallop, 7 miles from Welshpool, 13 from Shrewsbury-cross road.

Witheford, 8 miles from Shrewsbury, 11 [from Market Drayton—cross road.

The above are in the Shropshire Country : the following are in the Wheatland :—

Acton Burnel, $7\frac{1}{2}$ miles from Church Stretton, $7\frac{1}{2}$ from Shrewsbury—cross road.

Benthall Hall, 1 mile from Broseley, 14 from Shrewsbury—left of the road.

Billingsley, $5\frac{1}{2}$ miles from Bridgnorth, 8 from Cleobury Mortimer—on the road.

Buildwas Bridge, $2\frac{1}{2}$ miles from Coalbrook Dale, $12\frac{1}{2}$ from Shrewsbury—on the road.

Burwarton, $1\frac{1}{2}$ mile from Bridgnorth, 10 from Ludlow—on the road.

Caughley, 2 miles from Broseley, $6\frac{1}{2}$ from Bridgnorthcross road.

Cleobury North, 9 miles from Bridgnorth, $10\frac{1}{2}$ from Ludlow —on the road.

Cound, 6 miles from Much Wenlock, $6\frac{1}{2}$ from Shrewsbury —left of the road.

Cressage Park, $2\frac{1}{2}$ miles from Much Wenlock, 10 from Shrewsbury—left of the road.

Dorrington, $6\frac{1}{2}$ miles from Church Stretton, 7 from Shrewsbury—on the road.

Endon, 4 miles from Bridgnorth, 11 from Bendley-cross road.

Faintree, 5 miles from Bridgnorth, $14\frac{1}{2}$ from Ludlow—on the road.

Hampton, 6 miles from Bridgnorth, 6 from Bewdley-cross road

Harpsford, 2 miles from Bridgnorth, 17 from Ludlow-on the road.

Lodge Coppice, $4\frac{1}{2}$ miles from Bridgnorth—on the road to Priors Ditton.

Meadowley Hills, 3 miles from Bridgnorth, 6 from Much Wenlock—cross road.

Monkhopton, $6\frac{1}{2}$ miles from Bridgnorth, $6\frac{1}{2}$ from Much Wenlock—cross road.

Morville, 3 miles from Bridgnorth, $5\frac{1}{2}$ from Much Wenlock —on the road.

Neenton, 7 miles from Bridgnorth, $12\frac{1}{2}$ from Ludlow—on the road.

Oldbury, 1 mile from Bridgnorth, $12\frac{1}{2}$ from Cleobury Mortimer—on the road.

Oxenbold, 10 miles from Bridgnorth—on the road leading to Corve Dale.

Sidbury, $5\frac{1}{2}$ miles from Bridgnorth, S from Cleobury Mortimer—cross road.

Spoonhill, $2\frac{1}{2}$ miles from Much Wenlock, $7\frac{1}{2}$ from Bridgnorth—cross road.

Stanley Hall, 2 miles from Bridgnorth, $5\frac{1}{2}$ from Broseley—right of the road.

The Dessarts, S miles from Bridgnorth, S from Bewdley-

Tickwood, 2 miles from Broseley, 12 from Shrewsbury-

Walsbatch Gorse, $3\frac{1}{2}$ miles from Bridgnorth, 16 from Ludlow—on the road.

Willey Park, 2 miles from Broseley, 5 from Bridgnorth-

Proper Accommodation for Hunters and Race Horses will be found at the Inns at the following Places :--

Shrewsbury, The Lion, The Raven, The Unicorn, The Raven and Ball; Weeks' Livery Stables.——Atcham Bridge, The Talbot.——Admaston, The Spa Hotel.——Hay Gate, The Falcon, The Windmill.——Cound End Lane Inn, near the Kennels.——(These are in the Shropshire Side.)——The Wheatland: at Monkhopton, Morville, Wenlock, Broseley, Ironbridge, Kinlet, Burwarton.——Bridgnorth, The Crown, The Castle, The Swan, The King's Head, The Hen and Chickens, The New Inn.

MR. T. A. SMITH'S HUNT.

KENNELS AT TIDWORTH HOUSE, 3 MILES FROM LUDGERSHALL, 5 FROM AMESBURY, 9 FROM ANDOVER.

manna and a second

Amesbury, $7\frac{1}{2}$ miles from Salisbury, $14\frac{1}{2}$ from Andover, 19 from Marlborough—market town.

Amport House, $4\frac{1}{2}$ miles from Andover, $5\frac{1}{2}$ from Ludgershall, 7 from Stockbridge—between Stockbridge and Ludgershall.

Ashmansworth, 7 miles from Whitchurch, 7 from Newbury, $8\frac{1}{2}$ from Andover—on the right of the road from Newbury to Andover.

Broughton Turnpike, $3\frac{1}{2}$ miles from Stockbridge, $10\frac{1}{2}$ from Salisbury—left of the road.

4 Chalderton Hall, 5 miles from Amesbury, 7 from Ludgershall, 9 from Andover-right of the road.

Chute Lodge, 3 miles from Ludgershall, 6 from Andover left of the road.

Clarendon Park, 3 miles from Salisbury, 12 from Stockbridge-left of the road.

Člatford Oak Cuts, $3\frac{1}{2}$ miles from Stockbridge, $4\frac{1}{2}$ from Andover—between Stockbridge and Andover.

Collingbourne Wood, 2 miles from Ludgershall, 9 from Andover, 12 from Marlborough—on the road.

Conholt Park, 4 miles from Ludgershall, 7 from Andover, 13 from Newbury—cross road.

Crawlboys Farm, 1 mile from Ludgershall—between Collingbourne Wood and Ludgershall—cross road.

Doles Wood, $4\frac{1}{2}$ miles from Andover, $6\frac{1}{2}$ from Whitchurch, 11 from Newbury—on the road.

East Everley, $4\frac{1}{2}$ miles from Ludgershall, 10 from Amesbury $10\frac{1}{2}$ from Marlborough, $15\frac{1}{2}$ from Salisbury—on the road.

^{*i*}Faccombe Wood, $6\frac{1}{2}$ miles from Andover, $6\frac{1}{2}$ from Whitchurch, 9 from Newbury—on the road from Andover to Newbury.

Fifield, 6 miles from Marlborough, 9 from Ludgershall-

Fullerton, 3 miles from Stockbridge, S_2^1 from Whitchurch between Stockbridge and Whitchurch.

Hurstborne Tarrant, $5\frac{1}{2}$ miles from Andover, 10 from Newbury—on the road.

Little Durnford, $2\frac{1}{2}$ miles from Salisbury, $5\frac{1}{2}$ from Amesbury—left of the road.

Lower Wick Farm, $3\frac{1}{2}$ miles from Andover, $3\frac{1}{2}$ from Whitchurch—left of the road.

Manningford, $7\frac{1}{2}$ miles from Marlborough, 10 from Ludgershall, 11 from Amesbury—on the road from Marlborough to Amesbury.

Marden, 6 miles from Devizes, $10\frac{1}{2}$ from Marlborough, $11\frac{1}{2}$ from Amesbury—over the Downs.

Netheravon, 5 miles from Amesbury, 8 from Ludgershall, 14 from Marlborough—between Amesbury and Marlborough.

New Mill, 5 miles from Marlborough, 10 from Ludgershall — cross road.

Norman Court, 5 miles from Stockbridge, 9 from Salisbury —left of the road.

Oare Hill, $3\frac{1}{2}$ miles from Marlborough, 11 from Devizes, $11\frac{1}{2}$ from Ludgershall—cross road.

Park House, 5 miles from Amesbury, 6 from Ludgershall, 9 from Andover, 11 from Salisbury—on the road.

Penton, $2\frac{1}{2}$ miles from Andover, 5 from Ludgershall—right of the road.

Pill Heath or Down, 5 miles from Andover, 8 from Whitchurch, 11 from Newbury—on the left of the road from Andover to Newbury. Porton Firs, 2 miles from Amesbury, 6 from Salisburynear the Roman road to Silchester.

Quarley Hill, $5\frac{1}{2}$ miles from Ludgershall, $6\frac{1}{2}$ from Andover, 7 from Amesbury—over the Downs.

Redenham House, 2 miles from Ludgershall, $7\frac{1}{2}$ from Andover—left of the road.

Red Rice, 3 miles from Andover, 5 from Stockbridge-cross road.

Roche Court, 1 mile from Winterslow Hut, near Normanton Court—on the road.

Rose Hill, 4 miles from Stockbridge, 7 from Romsey, 11 from Salisbury—on the right of the road from Stockbridge to Romsey.

Shercot, $6\frac{1}{2}$ miles from Marlborough, 11 from Ludgershall, 12 from Amesbury—cross road.

Shipton, $4\frac{1}{2}$ miles from Ludgershall, $6\frac{1}{2}$ from Amesbury, 9 from Andover—cross road.

Shoddesdon or Shods-down Gate, 2 miles from Ludgershall, 6 from Andover—over the Downs.

South Grove, 6 miles from Ludgershall, $7\frac{1}{2}$ from Marlborough, 11 from Hungerford—on the road from Ludgershall to Marlborough.

Spirewell or Speerywell, 6 miles from Stockbridge, 6 from Romsey, $11\frac{1}{2}$ from Salisbury—cross road.

Stockbridge (Town End), $8\frac{1}{2}$ miles from Winchester, $9\frac{1}{2}$ from Romsey, 21 from Basingstoke, $14\frac{1}{2}$ from Salisbury-market town.

Stratford Sub Castle, 1 mile from Salisbury—on the road to Amesbury.

Tidworth House or The Kennels, 3 miles from Ludgershall, 9 from Amesbury, 9 from Andover—over the Downs.

Uparon, $9\frac{1}{2}$ miles from Amesbury, $9\frac{1}{2}$ from Marlborough on the road.

Vernham Dean, 8 miles from Andover, $11\frac{1}{2}$ from Newbury, $12\frac{1}{2}$ from Marlborough—cross road.

West Tytherley, $\overline{6}_{\frac{1}{2}}$ miles from Stockbridge, S from Romsey, $8\frac{1}{2}$ from Salisbury—cross road.

Weyhill, $3\frac{1}{2}$ miles from Andover, 4 from Ludgershall—on the road.

Wherwell Wood, 2 miles from Andover, 5 from Whitchurch, 7 from Stockbridge—right of the road from Andover to Whitchurch.

Wilbury Park, $4\frac{1}{2}$ miles from Amesbury, $7\frac{1}{2}$ from Ludgersshall, $9\frac{1}{3}$ from Andover—over the Downs.

Wilcot, 6 miles from Marlborough, 9 from Devizes, $10\frac{1}{2}$ from Ludgershall—cross road.

Wilster Wood, 6 miles from Ludgershall, 7 from Andover, 12 from Newbury, 13¹/₃ from Marlborough—cross road.

Winterslow, 6 miles from Salisbury, 8 from Stockbridge, 12 from Andover—on the right of the road from Salisbury to Stockbridge.

Wood Bridge, S_2^{\perp} miles from Marlborough, $10\frac{1}{2}$ from Amesbury—on the road.

Railway Stations on the Great Western Line: Newbury and Hungerford.

Railway Stations on the South Western Line: Andover Road, Romsey, Dean, and Salisbury.

Miles.

Andover is $\begin{cases} 7 \text{ from Whitchurch.} \\ 7\frac{1}{2} \text{ from Ludgershall.} \\ 13 \text{ from Winchester.} \\ 14\frac{1}{2} \text{ from Amesbury.} \\ 15\frac{1}{2} \text{ from Newbury.} \\ 17\frac{1}{2} \text{ from Salisbury.} \end{cases}$

Proper Accommodation for Hunters and Race Horses will be found at the Inns at the following Places :---

Andover, The Star and Garter, The Catherine Wheel. Amesbury, The George, The New Inn. Stockbridge, The Grosvenor Arms, Young King's Training Stables. Whitchurch, The White Hart. Marlborough, The Marlborough Arms, The Bear. Salisbury, The White Hart, The Black Horse, The Red Lion. North Tidworth. Park House. Everley, The Crown.

WEST SOMERSET SUBSCRIPTION HUNT.

KENNELS AT KILOE, 12 MILES FROM BRIDGEWATER.

Asholt Wood, 8 miles North of Taunton, 8 South of Bridgewater.

Black Down, at Williton, 17 miles West of Bridgewater.

Brompton Ralph, 3 miles North of Wivelscombe, 12 West of Taunton.

Buncombe Hill, 6 miles North of Taunton, 6 West of Bridgewater.

Cleve Hill, 3 miles East of Dunster, 2 North of Williton.

Coombe Down, 5 miles West of Taunton.

Cothelstone, 6 miles North of Taunton, 8 West of Bridgewater.

Daneborough, 10 miles West of Bridgewater, 7 East of Williton.

Dunster Park, at Dunster, 6 miles West of Williton.

East Quantoxhead, 15 miles West of Bridgewater, 5 East of Williton-close to the Sea.

Fair Shield, 10 miles North of Bridgewater, 10 East of Williton.

Grabbis near Dunster, 1 mile West of Dunster, 7 West of Williton.

Heddon, near Crowcombe, 12 miles West of Taunton, 6 South of Williton.

Nettlecombe, 3 miles South of Williton, 16 West of Taunton.

Raleigh's Castle, 5 miles North of Wivelscombe, 4 South of Williton.

Rook's Castle, 5 miles South of Bridgewater, 5 East of Taunton.

Slowly Wood, 4 miles South of Dunster, 5 West of Williton.

St. Andries, 15 miles North of Taunton, 3 East of Williton.

Wick Park, 9 miles North of Bridgewater.

Willet Hall, 10 miles West of Taunton.

Withycombe Wood, 3 miles East of Dunster, 3 West of Williton.

Proper Accommodation for Hunters and Race Horses will be found at the Inns at the following Places :--

Taunton, Pattison's Hotel.—Bridgewater, Clarence Hotel.—Nether Stowey, The Rose and Crown.—Willington, The Egremont Hotel.—Dunster, The Luttrel Arms. —Wivelscombe, The Lion Hotel.—Crowcombe, The Carew Arms.

LORD SOUTHAMPTON'S HUNT.

KENNELS AT POTTERSPURY, 3 MILES FROM STONEY STRATFORD.

Adston, 4 miles from Towcester, 5 from Weedon Station, 6¹/₁ from Daventry—cross country.

² Akeley Wood, 3 miles from Buckingham, 5 from Stoney Stratford, $S_{\frac{1}{2}}^{\frac{1}{2}}$ from Towcester—road from Buckingham to Towcester.

Artwell Mill, 6 miles from Brackley, 7 from Towcestercross road.

Ashleys, $3\frac{1}{2}$ miles from Blisworth Station, 6 from Northampton, 6 from Newport Pagnel—cross country.

Badby, 21 miles from Daventry, 4 from Weedon Station, 14 from Banbury—left of the road.

U

Biddleston Park, 3 miles from Brackley, 7 from Towcester, 11 from Wolverton Station—right of the road.

Braddon, $3\frac{1}{2}$ miles from Towcester, 9 from Brackley eross road.

Bradwell Abbey, $1\frac{1}{2}$ mile from Stoney Stratford, $6\frac{1}{2}$ from Fenny Stratford, 1 from Wolverton Station—left of the road.

Brayfield Furze, $3\frac{1}{2}$ miles from Northampton, $6\frac{1}{2}$ from Blisworth, 6 from Wellingborough—left of the road from Northampton to Bedford.

Burcot Toll Gate, 3 miles from Towcester, 6 from Stoney Stratford—on the road from Towcester to Buckingham.

Castle Thorpe, 2 miles from Wolverton Station, $3\frac{1}{2}$ from Newport Pagnel, 6 from Towcester—cross country.

Cold Higham, $3\frac{1}{2}$ miles from 'Towcester, $4\frac{1}{2}$ from Weedon Station—left of the road.

Cowper's Oak, 3 miles from Olney, 7 from Northampton, $4\frac{1}{2}$ from Blisworth—cross road.—This Fixture is neutral with the Oakley.

Cross Woods, Woodford Hill, 7 miles from Daventry, $11\frac{1}{2}$ from Brackley—cross road.

Everdon, $3\frac{1}{2}$ miles from Daventry, $3\frac{1}{2}$ from Weedon Station — cross road.

Fawsley Wood, 3 miles from Daventry, $3\frac{1}{2}$ from Weedon Station, 13 from Banbury—left of the road.

Forster's Booth, 4 miles from Towcester, 4 from Weedon Station—on the road.

Foxcole Wood, 2 miles from Buckingham, 5 from Stoney Stratford, 7 from Wolverton Station—left of the road.

Foxley, 3 miles from Towcester, $5\frac{1}{2}$ from Weedon Station — cross country.

Gayton, $1\frac{1}{2}$ mile from Blisworth Station, $4\frac{1}{2}$ from Weedon Station, 4 from Northampton—by the Railroad.

Hanslope Green, $3\frac{1}{2}$ miles from Wolverton Station, $4\frac{1}{2}$ from Olney, 5 from Stoney Stratford—cross country.

Haversham Wood, $1\frac{1}{2}$ mile from Wolverton Station, $2\frac{1}{2}$ from Newport Pagnel, $3\frac{1}{2}$ from Stoney Stratford—right of the road.

Horton Inn, $7\frac{1}{2}$ miles from Northampton, $8\frac{1}{2}$ from Newport Pagnel—on the road.

Linford Wood, 1 mile from Wolverton Station, 3 from Stoney Stratford, 3 from Newport Pagnel—right of the road.

Plumpton Road, 6 miles from Towcester, 8 from Brackley, $9\frac{1}{3}$ from Daventry—cross road.

Preston Capes, 5 miles from Daventry, 5 from Weedon Station, 9 from Towcester-cross road.

Preston Park, 41 miles from Northampton, 41 from Olney, 3 from Blisworth Station-left of the road from Northampton to Newport Pagnel.

Salcey Lawn, $7\frac{1}{2}$ miles from Newport Pagnel, $8\frac{1}{2}$ from Northampton-left of the road.

Sewardsly or Showsley Ground, 2 miles from Blisworth, 2 from Towcester-left of the road.

Shalston Spinnies, 4 miles from Buckingham, 4 from Brackley-right of the road.

Sholbrook Lawn, Burcott Toll Gate, 3 miles from Towcester, 6 from Stoney Stratford-on the road from Towcester to Buckingham.

Silverstone or Silstone Mill, 4 miles from Towcester, 7 from Brackley-right of the road.

Stoke Plain, 3 miles from Blisworth Station, 3 from Towcester, 6 from Northampton-on the left of the road from Northampton to Stoney Stratford.

Stowe Nine Churches, 1 mile from Weedon Station, 7 from Towcester-right of the road.

Syresham Hatch, 4 miles from Brackley, 7 from Towcester -on the road.

Tiffield Toll Gate, 2 miles from Towcester, 7 from Northampton-on the road.

Tile House, 4 miles from Buckingham, 61 from Towcester, 7 from Stoney Stratford-cross road.

Wappenham, 4 miles from Towcester, 7 from Brackley, 8 from Blisworth—cross country.

Whistley Wood, 5 miles from Brackley, 6 from Towcester, 10 from Blisworth-left of the road.

Wicken Park, 31 miles from Stoney Stratford, 6 from Buckingham-left of the road. Williams Bridge, 2 miles from Towcester, 6 from Weedon

l

Station-left of the road.

Wood End Green, 4 miles from Towcester, 8 from Weedon Station-cross country.

The Railway Stations are Wolverton, Blisworth, and Weedon, on the London and Birmingham Railway,

i - 221 - - - 200 - cont

 $\begin{array}{c} \mbox{Miles.} \\ \mbox{Towcester is} \\ \begin{cases} 12 & \mbox{from Daventry.} \\ 9 & \mbox{from Northampton.} \\ \hline 7\frac{1}{2} & \mbox{from Stoney Stratford.} \\ 7 & \mbox{from Fenny Stratford.} \\ \hline 11\frac{1}{2} & \mbox{from Buckingham.} \\ 11\frac{1}{2} & \mbox{from Brackley.} \end{cases}$

Northampton to Market Harborough 17 miles. Bedford to Olney $11\frac{1}{2}$ miles. Bedford to Newport Pagnel $16\frac{1}{2}$ miles. Dunstable to Fenny Stratford 12 miles. Aylesbury to Buckingham 17 miles.

Proper Accommodation for Hunters and Race Horses will be found at the Inns at the following Places :---

Daventry, The Wheatsheaf.—Northampton, The George. —Olney, The Bull.—Towcester, The Saracen's Head.— Newport Pagnel, The Swan, The Lathbury Inn.—Stoney Stratford, The Cock.—Brackley, The Red Lion.— Buckingham, The Cobham Arms.

SOUTH WOLD HUNT.

KENNELS AT SPILSBY AND LOUTH.

Allenbys' Furze or Walk, 2 miles from Louth, 11 from Market Rasen, 12 from Horncastle—cross country.

Belchford Wood, 5 miles from Horncastle, $9\frac{1}{2}$ from Louth--right of the road.

Brackenborough Lane, $2\frac{1}{2}$ miles from Louth.

Brough-on-Bain, 6 miles from Louth, 8 from Wragby-on the road.

Bucknall Wood, $4\frac{1}{2}$ miles from Horncastle, 8 from Tattershall—cross country.

Burwell Village, $5\frac{1}{2}$ miles from Louth, 10 from Horncastle, $9\frac{1}{2}$ from Spilsby—on the road from Louth to Spilsby.

Castle Carlton, $5\frac{1}{2}$ miles from Louth, $7\frac{1}{2}$ from Alford—on the road.

Cawkwell, 8 miles from Louth, 6 from Horncastle-on the road.

Dalby Bar, 4 miles from Spilsby, 5 from Alford-on the road.

Dovendale, 3 miles from Louth, 10 from Horncastle—cross road.

Edlington Grove or Hall, 2 miles from Horncastle, 8 from Wragby—left of the road.

Elkington Pasture, 1 mile from Louth, $14\frac{1}{2}$ from Market Rasen.

Fotherby Village, $4\frac{1}{2}$ miles from Louth, 15 from Grimsby —by-road.

Fulletby Mill, 4 miles from Horncastle, $9\frac{1}{2}$ from Louth cross road.

Girsby, 6 miles from Louth, 7 from Market Rasen, $8\frac{1}{2}$ from Wragby—right of the road from Louth to Market Rasen.

Hainton, 5 miles from Wragby, 6 from Market Rasen, 9 from Louth—on the road from Wragby to Louth.

Haltham Village, 4 miles from Horncastle, 5 from Tattershall—on the road.

Harrington Hall, 7 miles from Horncastle, 7 from Alford-cross road.

Hatton, $2\frac{1}{2}$ miles from Wragby, 8 from Horncastle—left of the road.

Haugham Pasture, $3\frac{1}{2}$ miles from Louth, 11 from Horncastle, 12 from Spilsby—left of the road from Louth to Spilsby.

Hawstead Wood, $3\frac{1}{2}$ miles from Horncastle, 7 from Tattershall—cross country.

Horsington, $3\frac{1}{2}$ miles from Horncastle, 7 from Tattershall — cross country.

Keal Hall, $3\frac{1}{2}$ miles from Spilsby, 10 from Tattershall right of the road.

Ketsby Mill, 7 miles from Alford, 8 from Louth—left of the road.

Langton Hall, 4 miles from Spilsby, 5 from Alford, 9 from Horncastle—on the road from Spilsby to Alford. Legsby, $3\frac{1}{2}$ miles from Market Rasen, $5\frac{1}{2}$ from Wragby-cross road.

Marcham-on-the-Hill, 2 miles from Horncastle-by-road. Market Stainton, 5 miles from Wragby, 6 from Horncastle -cross country.

4th Mile Stone Louth Road, 4 miles from Horncastle, 10 from Louth—on the road.

Mr. King's, North Ormsby, 6 miles from Louth, 14 from Grimsby—right of the road.

Muckton Village, 5 miles from Louth, 10 from Spilsbyleft of the road.

North Reston, $4\frac{1}{2}$ miles from Louth, $8\frac{1}{2}$ from Alford—on the road.

North Willingham, $3\frac{1}{2}$ miles from Market Rasen, $11\frac{1}{2}$ from Louth—on the road.

North Wood, 2 miles from Market Rasen, $4\frac{1}{2}$ from Wragby —by-road.

Panton House, 3 miles from Wragby, 12 from Louth right of the road.

Revesby, $6\frac{1}{2}$ miles from Tattershall, 7 from Horncastle-cross country.

Roughton Hall, 4 miles from Horncastle, 5 from Tattershall—right of the road.

Scrivelsby Court, 3 miles from Horncastle, $6\frac{1}{2}$ from Tattershall—right of the road.

Shirewood, $6\frac{1}{2}$ miles from Horncastle, 7 from Tattershall cross country.

South Reston, $5\frac{1}{2}$ miles from Louth, $7\frac{1}{2}$ from Alford—on the road.

South Willingham, 5 miles from Wragby, 9 from Louth—right of the road.

Spilsby-market town.

Tathwell, 3 miles from Louth, 11 from Horncastle-left of the road.

Tattershall Corner or Thorpe, 1 mile from the town-

Tetford Mill, 6 miles from Horncastle, 8 from Louthcross country.

Thornton Village, 2 miles from Horncastle, 7 from Tattershall—cross country, right of the road from Tattershall to Horncastle.

Tothill Wood, 4 miles from Alford, 6 from Louth-left of the road.

Tower on the Moor, 5 miles from Horncastle, 5 from Tattershall-cross country, right of the road from Tattershall to Horncastle.

Tumby Wood, 3 miles from Tattershall, $6\frac{1}{2}$ from Horncastle -right of the road.

Walmsgate House, 61 miles from Louth, 8 from Spilsbyright of the road.

Well, 2 miles from Alford, 61 from Burgh, 13 from Horncastle-left of the road from Alford to Spilsby.

Welton Mill, 3 miles from Burgh, 5 from Alford, 6 from Spilsby-cross road between Burgh and Alford.

West Ashby, 2 miles from Horncastle, 12 from Louth -on the road.

West Barkwith, 21 miles from Wragby, 12 from Louthon the road.

West Enderby, 6 miles from Tattershall, 9 from Spilsbycross road.

Wilkesby, 51 miles from Tattershall, 9 from Spilsby-cross road.

Withcall Brackens, 21 miles from Louth, 11 from Horncastle, 11¹/₅ from Market Rasen—cross country.

Railway Stations on the Lincoln Line : Market Rasen, 'Tattershall, Alford, Louth.

Miles.

Horncastle is Horncastle is Horncastle is $\begin{cases}
11 & \text{from Spilsby (about) by cross-road.} \\
14 & \text{from Louth.} \\
16 & \text{from Alford (about) by cross-road.} \\
9 & \text{from Tattershall.} \\
10\frac{1}{2} & \text{from Wragby.} \\
19 & \text{from Market Rasen (about) by cross-road from Wragby.} \\
\end{cases}$

14 miles from Spilsby to Louth.

Proper Accommodation for Hunters and Race Horses will be found at the Inns at the following Places :-

Louth, The King's Head.—Horncastle, The Bull, The Red Lion, The Fighting Cocks.—Alford, The George and Dragon. ---- Wragby, The Turners' Arms.

NORTH STAFFORDSHIRE HUNT.

KENNELS AT WOLSTANTON, 1 MILE FROM NEWCASTLE UNDER LYME.

Adderley, $2\frac{1}{2}$ miles from Audlem, 4 from Market Draytonright of the road.

Alsager, 5 miles from Sandbach, S from Newcastle-cross road.

Apedales, 3 miles from Newcastle, 12 from Nantwich-cross road.

Betley, 7 miles from Newcastle, $7\frac{1}{2}$ from Nantwich—on the road.

Black Brook, $3\frac{1}{2}$ miles from Woore, $10\frac{1}{2}$ from Stow—on the road.

Bowsey Wood, 1 mile from Betley, 2 from Madley-cross road.

Chipnal Wood, 3 miles from Market Drayton, 9 from Newport-cross road.

 $\hat{D}ilhorn$, 2 miles from Cheadle, $4\frac{1}{2}$ from Lane End—cross road.

Draycot, 5 miles from Lane End, 9 from Uttoxeter—on the road.

Ercal Heath, 4 miles from Newport, 7 from Market Drayton—on the road.

Haslington Hall, 2 miles from Crewe Station-cross road.

Hilcot Hall, 2 miles from Ecclesfield, 5 from Stone-

Hinstock, $5\frac{1}{2}$ miles from Market Drayton, 6 from Newport —on the road.

Loggerheads, 4 miles from Market Drayton, $10\frac{1}{2}$ from Newcastle—on the road.

Moor Cap, 5 miles from Congleton, 6 from Burslem—cross road.

Persall, 1 mile from Eccleshall, 10 from Market Drayton-

1

Sandon, 4 miles from Heywood, 6 from Stone—on the road. Seighford, $3\frac{1}{2}$ miles from Stafford, 4 from Eccleshall—left of the road.

Siddington Toll Bar, 5 miles from Congleton, 10 from Knutsford—on the road.

Stableford Bridge, 7 miles from Stone, 7 from Woore-on the road.

Stallington, $4\frac{1}{2}$ miles from Lane End, 12 from Uttoxeter cross road.

Stoke Heath, 2 miles from Market Drayton, 9 from Newport—on the road from Newport to Fernhill.

Sugnal Hall, $2\frac{1}{2}$ miles from Ecclesfield, 9 from Market Drayton—left of the road.

Swinnerton, 3 miles from Stone, 7 from Newcastle—left of the road.

Three Crowns, Stoke, near Stone, 1 mile from Stone, $11\frac{1}{2}$ from Wellesley Bridge—on the road.

Trentham, 4 miles from Newcastle, $6\frac{1}{2}$ from Stone—on the road.

Tunstal, 1 mile from Market Drayton, 12 from Newcastle —on the road.

Walgherton Lodge, Doddington, $4\frac{1}{2}$ miles from Nantwich, 13 from Newcastle—on the road.

Weston Coyney, 3 miles from Lane End, 3 from Cheadle-cross road.

Whitmore Station, 5 miles from Newcastle, $9\frac{1}{2}$ from Market Drayton.

Whitmore Village, $4\frac{1}{2}$ miles from Newcastle, 10 from Market Drayton—on the road.

Woore, $S_{\frac{1}{2}}$ miles from Newcastle, 9 from Nantwich—on the road.

Wybunbury, $3\frac{1}{2}$ miles from Nantwich, $11\frac{1}{2}$ from Newcastle — cross road.

Proper Accommodation for Hunters and Race Horses will be found at the Inns at the following Places :---

Market Drayton, The Corbet Arms.—Newcastle, The Castle Hotel.—Woore, The Swan.—Whitmore Station, The Anchor. —Stone, The Crown.—Stafford, The Swan, The Maid's Head, The Junction.—Newport, The Victoria, The Crown.

SUFFOLK HUNT.

KENNELS AT ST. EDMUNDS HILL, 1 MILE FROM BURY ST. EDMUNDS.

Ashley Village, 4 miles from Newmarket, 11 from Burycross road.

Balsham Wood, 3 miles from Linton, 9 from Newmarket — cross road.

Barrow Green, 6 miles from Bury, $8\frac{1}{2}$ from Newmarket cross road.

Bartlow, 2 miles from Linton, 6 from Haverhill—cross road.

Bradley Fox, 5 miles from Haverhill, 8 from Newmarket—cross road.

Brockley Green, $6\frac{1}{2}$ miles from Melford, 7 from Bury-cross road.

Bunbury Arms, Barton, $2\frac{1}{2}$ miles from Bury, $4\frac{1}{2}$ from Ixworth—right of the road.

Chippenham Park, $3\frac{1}{2}$ miles from Newmarket, 5 from Mildenhall—left of the road.

Dalham Hall, $5\frac{1}{2}$ miles from Newmarket, $9\frac{1}{2}$ from Buryright of the road.

Depden Green, 7 miles from Bury, $8\frac{1}{2}$ from Clare—cross road.

Chedburgh Hall, 7 miles from Bury, 9 from Newmarket-cross road.

Euston Hall, 4 miles from Thetford, $6\frac{1}{2}$ from Ixworth right of the road.

Felsham Green, $5\frac{1}{2}$ miles from Stowmarket, $9\frac{1}{2}$ from Bury—cross road.

Fernborough Hall, $2\frac{1}{2}$ miles from Stowmarket, 12 from Bury—cross road.

Greyhound, Cockfield, 7 miles from Bury, 6 from Melford on the road.

Harding Green, 9 miles from Bury, 6 from Clare-cross road.

Hawstead Green, 3 miles from Bury, 12 from Sudbury-cross road.

Helchworth Park, 3 miles from Newmarket, 10 from Cambridge—left of the road.

Hepworth Marlborough, 11 miles from Bury, 4 from Botesdale—on the road.

Horse Heath Mill, 3 miles from Linton, 5 from Haverhill—cross road.

Inworth Toll Bar, $6\frac{1}{2}$ miles from Bury, 9 from Botesdale on the road.

Kentfard, 5 miles from Newmarket, 9 from Bury-on the road.

Kirtling Tower, 5 miles from Newmarket, 8 from Haverhill —cross road.

Lidgate, $6\frac{1}{2}$ miles from Newmarket, 9 from Haverhill cross road.

Lion, Alpheton, $7\frac{1}{2}$ miles from Sudbury, 9 from Bury on the road.

Norton Dog, $3\frac{1}{2}$ miles from Ixworth, S from Stowmarket on the road.

Onsden Hall, 6 miles from Newmarket, 10 from Bury-cross road.

Pakenham Street, $1\frac{1}{2}$ mile from Ixworth, 6 from Bury left of the road.

Plumber's Arms, Denstown, $5\frac{1}{2}$ miles from Clare, 10 from Bury—cross road.

Risby Toll Gate, 3 miles from Bury, 11 from Newmarket on the road.

Rose and Crown, Stanton, 3 miles from Ixworth, $5\frac{1}{2}$ from Bottesdale—on the road.

Rougham Hall, $2\frac{1}{2}$ miles from Bury, 11 from Stowmarket —left of the road.

Rushbrook Hall, 3 miles from Bury, 13 from Sudbury left of the road.

Sapiston, George, 6 miles from Thetford, 10 from Bury-cross road.

Saxham Hall, 5 miles from Bury, 10 from Newmarket—right of the road.

Shadwell Park, 5 miles from Thetford, 5 from East Harling —left of the road.

Shimpling Mill, 8 miles from Sudbury, $9\frac{1}{2}$ from Burycross road.

Silverley Tower, 5 miles from Newmarket, 11 from Bury-

Stowlangioft Spinney, 2 miles from Ixworth, $9\frac{1}{2}$ from Stowmarket—on the road.

Thurlow Town, 4 miles from Haverhill, 10 from New-market-cross road.

Trundley Wood, $4\frac{1}{2}$ miles from Haverhill, 10 from New-market—cross road.

Westley New Mill, $5\frac{1}{2}$ miles from Newmarket—on the road.

Woolpit Heath, 6 miles from Stowmarket, 8 from Buryleft of the road.

Proper Accommodation for Hunters and Race Horses will be found at the Inns at the following Places :---

Botesdale, The Crown. — Thurlow, The Rose and Crown. — Melford, The Bull. — Alpheton, The Lion. — Newmarket, The Rutland Arms. — Euston, The Fox.

SURREY UNION HUNT.

KENNELS AT FETCHAM, $1\frac{1}{2}$ MILE FROM LEATHERHEAD.

Abinger Hatch, 5 miles from Dorking, 7 from Guildford-

Bear Green, 4 miles from Dorking, 9 from Horsham—on the road.

Boxhall, $1\frac{1}{2}$ mile from Dorking, 4 from Leatherhead—right of the road.

Burford Lodge, 2 miles from Dorking, 3 from Leatherhead ---on the road.

Bury Hill, 1 mile from Dorking, 11 from Guildford—on the road.

Chesslington Church, 4 miles from Leatherhead, 4 from Kingston-right of the road.

East Clandon, 4 miles from Guildford, 8 from Leatherhead ----on the road.

Effingham Gate or Village, 4 miles from Leatherhead, $8\frac{1}{2}$ from Guildford—on the road.

Ewhurst, 8 miles from Dorking, 9 from Godalming-cross road.

Farleigh Heath, $4\frac{1}{2}$ miles from Guildford, $5\frac{1}{2}$ from Godalming—cross road.

Fetcham Downs, $2\frac{1}{2}$ miles from Leatherhead, 11 from Guildford—right of the road.

Godalming, 31 miles from Loudon-a market town.

Hazel Hall, 7 miles from Dorking, 8 from Godalming-left of the road.

Henley Park, 5 miles from Farnborough Station, 5 from Guildford—cross road.

Langley Downs, on Epsom Downs.

Leatherhead Downs, 2 miles from Leatherhead, 4 from Epsom—left of the road.

Leith Hill Tower, $4\frac{1}{2}$ miles from Dorking, $13\frac{1}{2}$ from Horsham—cross road.

Newland Corner, $3\frac{1}{2}$ miles from Guildford, $8\frac{1}{2}$ from Dorking —on the road.

Oakshot Flat, $2\frac{1}{2}$ miles from Leatherhead, $3\frac{1}{2}$ from Esher —on the road.

Polesdon, 3 miles from Dorking, $3\frac{1}{2}$ from Leatherhead—cross road.

Rookery, 2 miles from Dorking, 10 from Guildford—on the road.

West Horsley Place, $5\frac{1}{2}$ miles from Leatherhead, $6\frac{1}{2}$ from Guildford—on the road.

Proper Accommodation for Hunters and Race Horses will be found at Farnham, Dorking, Guildford, Godalming, and Epsom.

TIVERTON HUNT.

KENNELS AT COLLIPRIEST, $\frac{1}{2}$ MILE FROM TIVERTON; AT SPRING GROVE PARK, 2 MILES FROM WIVELISCOMBE; AND ALSO AT DULVERTON.

Anstey Barrows, 5 miles from Dulverton, 7 from North Molton—on the road.

Anstey Kennels, 4 miles from Dulverton, 12 from Tiverton.

Backswood, $2\frac{1}{2}$ miles from Tiverton, 4 from Silverton cross road.

Beechcombe Skillgate, 6 miles from Wiveliscombe, 6 from Dulverton—cross road.

Bickleigh Bridge, 4 miles from Tiverton, 10 from Exeter —on the road.

Bradford, 3 miles from Witheridge, 12 from Tiverton-cross road.

Bradley Hams, 2 miles from Withypool, 8 from Dulverton.

Bradminch Town, $2\frac{1}{2}$ miles from Collumpton, 9 from Exeter —on the road.

Broad Clist Village, 4 miles from Exeter, $6\frac{1}{2}$ from Collumpton—right of the road.

Butterleigh Village, 3 miles from Tiverton, 4 from Silverton —on the old road to Exeter.

Cadbury Mount, 5 miles from Tiverton, 6 from Crediton-

Cadeleigh Village, 5 miles from Tiverton, 9 from Exeter. Calverleigh Copse, 2 miles from Tiverton.

Cheriton Mills, 6 miles from Crediton, 8 from Tivertoncross road.

Coombe Sydenham, 2 miles from Dulverton, 10 from Tiverton.

Cove Bridge, 3 miles from Bampton, 5 from Tiverton.

Cruwys Morchard Mill, 4 miles from Tiverton, 14 from Chulmleigh—cross road.

158

Custon Wood, Bickleigh, 3 miles from Tiverton, 11 from Exeter—on the road.

Drayford Bridge, 2 miles from Witheridge, 7 from Chulmleigh.

Dulverton (Market Town), 12 from Wiveliscombe, 13 from South Molton—on the road.

Dunkerry Hill Gate, 5 miles from Winsford, 5 from Porlock.

Gogland Plantation, 4 miles from Witheridge, 7 from Tiverton—cross road.

Hatherland Mills, 4 miles from Tiverton, 8 from Dulverton.

Hawkridge, $4\frac{1}{2}$ miles from Dulverton, 5 from Witheridgecross road.

Hayne Moors, 3 miles from Bampton, 8 from 'Tiverton-on the old road.

Hele Bridge, 1 mile from Dulverton, 5 from Winsford—on the road to Bridgewater.

Hele Station, near Bradninch-on the Exeter Railway.

Hillersdon, 2 miles from Collumpton, 4 from Tiverton-left of the road.

Holcombe Court, $4\frac{1}{2}$ miles from Wellington, $10\frac{1}{2}$ from Tiverton—right of the road.

Huntsham Castle, 4 miles from Bampton, 5 from Tiverton —left of the road.

Huxham Wood, near Poltimore, 3 miles from Exeter, $6\frac{1}{2}$ from Bradninch—left of the road.

Killerton Park, $2\frac{1}{2}$ miles from Bradninch, $6\frac{1}{2}$ from Exeter on the road.

King's Brompton, 3 miles from Dulverton-on the road to Dunster.

Lanacre Bridge, 4 miles from Exford, 10 from North Molton.

Langford, Heathfield, 3 miles from Wellington, 3 from Wiveliscombe.

Marsh Bridge, 1 mile from Dulverton—towards the Moor. Maun Down, 1 mile from Wiveliscombe, 7 from Bampton —on the road.

3rd Mile Stone, Bampton New Road, 3 miles from Tiverton, 5 from Bampton—on the road.

No Man's Land, near Witheridge, 8 miles from Tiverton, 12 from Chulmleigh—cross road.

North Moor, 1 mile from Dulverton, 11 from North Molton—on the road.

Oakford Bridge, $2\frac{1}{2}$ miles from Bampton, 12 from South Molton—on the road.

Oakford Village, $2\frac{1}{2}$ miles from Bampton, 12 from South Molton—on the road.

Pinkworthy Farm, Oakford, or Spurway Mill, 4 miles from Bampton, 8 from Tiverton—cross road.

Plantation, Hawkridge Common, 5 miles from Dulverton, 9 from South Molton.

Puddington, 8 miles from Tiverton, 11 from Chulmleigh-cross road.

Quirk Hill, 4 miles from Tiverton, 7 from Witheridgenew road.

Redington Village, $4\frac{1}{2}$ miles from Bampton, $4\frac{1}{2}$ from Wiveliscombe—left of the road.

Rock Inn, Exton, 3 miles from Winsford, $4\frac{1}{2}$ from Dulverton — cross road.

Seven Crosses, 2 miles from Tiverton, S from Witheridge.

Silverton, 7 miles from Tiverton, $9\frac{1}{2}$ from Exeter—on the road. Skilgate Village, 5 miles from Dulverton, $6\frac{1}{2}$ from Wiveliscombe—cross road.

Spring Grove Park, 2 miles from Milverton, 3 from Wiveliscombe-left of the road.

Stoke Wood, 3 miles from Exeter, 13 from Tiverton—right of the road.

Stoodleigh, 5 miles from Bampton, 6 from Tiverton-cross road.

Tarr Steps, 3 miles from Winsford, $5\frac{1}{2}$ from Dulverton cross road.

Thelbridge Cross, 2 miles from Witheridge, 8 from Chulmleigh.

Tucker's Moor, Oakford, 5 miles from Dulverton, 11 from Tiverton—on the Tiverton and South Molton road.

Two Gates, Winsford Hill, 3 miles from Winsford, 4 from Dulverton—cross road.

Washfield Weir, 3 miles from Tiverton, 9 from Dulverton.

Waterow Bridge, 3 miles from Wiveliscombe, 6 from Bampton.

Winsford, $5\frac{1}{2}$ miles from Dulverton-due North.

Witheridge Moor, 5 miles from Witheridge, 6 from Tiverton—on the road.

TIVYSIDE HUNT.

161

KENNELS AT CLYNFIE, 5 MILES FROM NEWCASTLE EMLYN, AND 7 FROM CARDIGAN.

Abereifed, 4 miles from Cardigan, 6 from Newcastle.

Aberhalen, $2\frac{1}{2}$ miles from Newcastle Emlyn—on the Carmarthen road.

Boncath, 9 miles from Newcastle-on the Haverfordwes road.

Bronwydd, 5 miles East of Newcastle Emlyn.

Cenarth Bridge, 3 miles from Newcastle Emlyn, 7 from Cardigan—on the road.

Coedmore Lodge Gate, 1 mile from Cardigan-on the Newcastle road.

Dolehaidd, 3 miles from Newcastle Emlyn-on the Car marthen road.

Eghvyserw Village, 6 miles from Cardigan, 6 from Newport, 12 from Newcastle Emlyn—cross road.

Fynone, 5 miles South West of Newcastle Emlyn, 7 from Cardigan.

Glaspant, 4 miles South of Newcastle Emlyn.

Heullon Bridge, 4 miles from Newcastle Emlyn-on the Carmarthen road.

Kerry Bridge, 1 mile from Newcastle Emlyn-on the old road.

Kildwendoeg Lodge Gale, 6 miles from Cardigan, 6 from Newcastle.

Lechryd Bridge, 3 miles from Cardigan, 7 from Newcastle Emlyn—on the road.

Parkyprat, 1 mile from Cardigan—on the Haverfordwest road.

Pentre, 6 miles from Newcastle Emlyn, 6 from Cardigan.

Penybrin, 2 miles from Cardigan-on the Narbeth road.

Pontarselly Bridge, $4\frac{1}{2}$ miles from Newcastle Emlyn, 6 from Cardigan.

Pontcych, 5 miles from Newcastle Emlyn.

Ponteunnon Bridge, 7 miles from Cardigan-on the Haverfordwest Road.

Rhyd Arbeth Bridge, $2\frac{1}{2}$ miles from Cardigan—on the old road to Newcastle Emlyn.

Stradmore, 5 miles from Cardigan, 5 from Newcastle Emlyn-on the road.

Troedyrawr House, 4 miles North of Newcastle Emlyn.

Proper Accommodation for Hunters and Race Horses will be found at the Inns at the following Places :---

Newcastle Emlyn, The Salutation Hotel.——Cardigan, The Black Lion Holel.

VALE OF WHITE HORSE HUNT.

Abbey Lodge or Hare Bushes, $1\frac{1}{2}$ mile from Circnester, $9\frac{1}{2}$ from Northleach, 16 from Burford—on the road.

Aldsworth, 4 miles from Northleach, $6\frac{1}{2}$ from Burford, $10\frac{1}{2}$ from Cirencester—on the road from Burford to Cirencester.

Ampney Park, 3 miles from Cirencester, $5\frac{1}{2}$ from Fairford, 8 from Northleach—on the road from Cirencester to Fairford.

Ashton Keynes, $2\frac{1}{2}$ miles from Minety Station, $5\frac{1}{2}$ from Cirencester, 8 from Wootton Bassett—on the road.

Barnesley, 4 miles from Cirencester, 6 from Northleach, 13 from Burford—on the road from Burford to Cirencester.

Barrow Elm, $S_{\frac{1}{2}}$ miles from Burford, 9 from Circncester, $9_{\frac{1}{2}}$ from Northleach—cross road.

163

Bibury, 6 miles from Northleach, 7 from Cirencester, 10 from Burford—on the road from Burford to Cirencester.

 \neq Burdrop, 3 miles from Swindon, 8 from Marlborough-

Buscot House, $2\frac{1}{2}$ miles from Lechlade, 4 from Faringdon, 15 from Circneester—right of the road from Lechlade to Faringdon.

Charlton Park, $1\frac{1}{2}$ mile from Malmesbury, 10 from Cirencester—left of the road.

Charlton Turnpike, $2\frac{1}{2}$ miles from Malmesbury, $4\frac{1}{2}$ from Minety Station, 10 from Circucester—on the road from Malmesbury to Cricklade.

Cold Harbor, 3 miles from Swindon Station, 4 from Cricklade, 11 from Circncester—on the road from Cricklade to Swindon.

X Coleshill, 4 miles from Faringdon, 10 from Cricklade, 15 from Circnecester—on the road from Cricklade to Faringdon.

Cricklade, 7 miles from Circncester, $8\frac{1}{2}$ from Swindon—on the road.

Crudwell, 4 miles from Malmesbury, $5\frac{1}{2}$ from Minety Station, $7\frac{1}{2}$ from Circacester—on the road from Circacester to Malmesbury.

Duffield Village, 4 miles from Circneester, $5\frac{1}{2}$ from Fairford—right of the road.

Eastcourt, 4 miles from Minety Station, 5 from Mahnesbury, 9 from Cirencester—cross road.

Fairford, $4\frac{1}{2}$ miles from Lechlade, S from Cirencester, 10 from Northleach—Post town.

Hailey Wood Gate, 4 miles from Cirencester, 6 from Minchinhampton—on the road.

Highworth, $6\frac{1}{2}$ miles from Faringdon, $7\frac{1}{2}$ from Cricklade, 14 from Cirencester—on the road from Lechlade to Swindon.

Jackament Bottom, $4\frac{1}{2}$ miles from Circneester, 6 from Tetbury—on the road.

Kelmscott, 2 miles from Lechlade, 9 from Burford, 15 from Cirencester—cross country road.

Kemble Gate, 3 miles from Circncester, $7\frac{1}{2}$ from Tetbury —on the road.

Lechlade, 10 miles from Swindon Station, 13 from Circncester—Post town.

Lydiard Park, 3 miles from Wootton Bassett, 6 from Cricklade, 13 from Cirencester—right of the road from Cricklade to Wootton Bassett. Lydiard Plain, $2\frac{1}{2}$ miles from Wootton Bassett, $3\frac{1}{2}$ from Minety Station, 11 from Cirencester—on the road from Wootton Bassett to Cirencester.

Minety Pound, 1 mile from the Railway Station, $6\frac{1}{2}$ from Malmesbury, 9 from Cirencester—cross road.

Poulton, $3\frac{1}{2}$ miles from Fairford, 5 from Cirencester—on the road.

Preston Bar, $1\frac{1}{2}$ mile from Cirencester, $5\frac{1}{2}$ from Cricklade —on the road.

Ready Token, 6 miles from Cirencester, 7 from Northleach, 11 from Burford — left of the road from Burford to Cirencester.

Red Lodge, $4\frac{1}{2}$ miles from Cricklade, 6 from Swindon Station, $9\frac{1}{2}$ from Cirencester—cross road.

Seven Bridges, $1\frac{1}{2}$ mile from Cricklade, 6 from Swindon Station, $8\frac{1}{2}$ from Circnester—on the road.

Seven Hampton, 1 mile from Highworth, $5\frac{1}{2}$ from Swindon —left of the road.

Х

Shrivenham, 1 mile from Railway Station, 5 from Faringdon, 18 from Cirencester—on the road from Swindon to Faringdon.

Southrop, $2\frac{1}{2}$ miles from Lechlade, 10 from Northleach, 12 from Cirencester—on the road from Burford to Fairford.

 χ Stanton House, 2 miles from Highworth, $4\frac{1}{2}$ from Swindon —right of the road.

 \times St. John's Bridge, 1 mile from Lechlade, 5 from Faringdon —on the road.

Stone Hill Gate, 2 miles from Minety Station, 5 from Malmesbury—on the road.

Strattm, $2\frac{1}{2}$ miles from Swindon, 4 from Highworth, 14 from Cirencester—on the road from Swindon to Highworth.

Swindon, $1\frac{1}{2}$ miles from the Station, 6 from Highworth, 15 from Cirencester—Post town.

Three Horse Shoes, 5 miles from Wootton Bassett, $8\frac{1}{2}$ from Cirencester—on the road.

Three Magpies, $1\frac{1}{2}$ mile from Fairford, 7 from Cirencester —on the road.

Williamstrip, $7\frac{1}{2}$ miles from Burford, S from Northleach, 9 from Cirencester—left of the road from Burford to Cirencester.

Wharnford Court, $1\frac{1}{2}$ mile from Highworth, 6 from Swindon —cross road from Highworth to Shrivenham.

 χ Wroughtor, $2\frac{1}{2}$ miles from Swindon, $8\frac{1}{2}$ from Marlborough —on the road.

Railway Stations.—On the Great Western Line: Shrivenham, Swindon, and Wootton Bassett.—On the Cheltenham and Great Western Junction: Brimscomb, Tetbury Road, Cirencester, Minety, and Purton.

| Cirencester is | Miles.
17 from Gloucester,
$20\frac{1}{4}$ from Cheltenham.
$9\frac{1}{2}$ from Northleach.
17 from Burford.
$8\frac{3}{4}$ from Fairford.
13 from Lechlade.
19 from Faringdon.
7 from Cricklade.
15 from Swindon. |
|----------------|---|
| | |

 $12\frac{1}{2}$ miles from Farringdon to Swindon. 8 miles from Burford to Lechlade.

Proper Accommodation for Hunters and Race Horses will be found at the Inns at the following Places :---

Northleach, The King's Head, The Sherborne Arms. New Barn Inn. — Foss Bridge (on the Cirencester Road). Burford, The Bull. — Bird in Hand (one mile from Burford). — Cirencester, The Ram, The White Hart. — Fairford, The George. — Lechlade, 'The New Inn, 'The Bell. — Faringdon, 'The Bell, The Crown. — Cricklade, The White Horse, The White Hart. — Highworth, The King and Queen. — Malmesbury, The Lion. — Tetbury, The White Hart, The Talbot, The Three Cups. — Swindon, 'The Goddard Arms, 'The Bell. — Buckland, The Lamb.

VINE HUNT.

KENNELS AT OVERTON, 4 MILES FROM WHITCHURCH.

~~~~~

Ash Park,  $5\frac{1}{2}$  miles from Basingstoke,  $5\frac{1}{2}$  from Whitehurch, 12 from Alresford—on the road from Basingstoke to Whitehurch.

Ash Warren, 5 miles from Kingselere,  $5\frac{1}{2}$  from Whitehurch,  $6\frac{1}{2}$  from Basingstoke—right of the road from Basingstoke to Whitehurch.

Beaurepaire House,  $4\frac{1}{2}$  miles from Basingstoke,  $12\frac{1}{2}$  from Reading—left of the road from Basingstoke to Reading.

Bradley Wood, 3 miles from Whitchurch, 11 from Newbury —left of the road.

Bramley Church, 5 miles from Basingstoke, 12 from Reading—left of the road from Basingstoke to Reading.

Chinham,  $1\frac{1}{2}$  mile from Basingstoke,  $14\frac{1}{2}$  from Reading on the road.

Clarken Green,  $4\frac{1}{2}$  miles from Basingstoke,  $6\frac{1}{2}$  from Whitchurch—on the road.

Clarken Green Gate, 4 miles from Basingstoke, 7 from Whitchurch—on the road.

Ewhurst Park, 3 miles from Kingsclere, 5 from Basingstoke,  $12\frac{1}{2}$  from Reading—cross road.

Pot Bottom Farm,  $2\frac{1}{2}$  miles from Andover Road Station, 3 from Whitchurch, 9 from Basingstoke—cross road.

Freefolk House, 2 miles from Whitchurch, 9 from Basingstoke-left of the road.

Freefolk Wood,  $1\frac{1}{2}$  mile from Andover Road Station, 3 from Whitchurch—cross road.

Fro Park,  $1\frac{1}{2}$  mile from Kingsclere,  $6\frac{1}{2}$  from Newbury left of the road.

Hannington, 3 miles from Kingselere, 5 from Basingstoke —left of the road from Basingstoke to Kingselere.

166

Kingsclere, 8 miles from Basingstoke, 8 from Whitchurch, 8 from Newbury-on the road from Newbury to Whitchurch.

Malshanger,  $4\frac{1}{2}$  miles from Basingstoke, 5 from Kingsclere, 8 from Whitchurch—right of the road from Basingstoke to Whitchurch.

**Manydown** Park,  $3\frac{1}{2}$  miles from Basingstoke,  $6\frac{1}{2}$  from Kingsclere,  $9\frac{1}{2}$  from Whitchurch—right of the road from Basingstoke to Whitchurch.

Mapledurwell Hatch,  $2\frac{1}{2}$  miles from Basingstoke,  $7\frac{1}{2}$  from Hartford Bridge,  $4\frac{1}{2}$  from Odiham—on the road.

New Inn, Baughurst,  $5\frac{1}{2}$  miles from Basingstoke, 12 from Reading, 11 from Newbury—on the right of the road from Basingstoke to Newbury.

Oakley Hall, 4 miles from Basingstoke, 7 from Whitehurch —left of the road.

Overton (the Kennels), 4 miles from Whitchurch, 7 from Kingsclere,  $7\frac{1}{2}$  from Basingstoke—right of the road from Basingstoke to Whitchurch.

**Pamber End**, 5 miles from Basingstoke, 12 from Reading,  $5\frac{1}{2}$  from Kingsclere—left of the road from Basingstoke to Reading.

**Popham Beacon**,  $9\frac{1}{2}$  miles from Basingstoke,  $11\frac{1}{2}$  from Stockbridge—on the road close by the Andover Road Station.

Popham Lane,  $3\frac{1}{2}$  miles from Andover Road Station, 6 from Basingstoke,  $12\frac{1}{2}$  from Winchester—on the road.

Round Oak, 9 miles from Basingstoke, 9 from Reading, 9 from Newbury-cross road.

Sherfield Gate, 3 miles from Basingstoke, 13 from Reading, 7 from Odiham—on the road from Basingstoke to Reading.

Silchester,  $7\frac{1}{2}$  miles from Basingstoke, 10 from Reading, 11 from Newbury—cross road.

St. Paul's Wood, 4 miles from Whitchurch, 7 from Newbury-right of the road.

The Pine Apple, Brimpton,  $5\frac{1}{2}$  miles from Newbury, 10 from Basingstoke, 13 from Reading—on the road from Basingstoke to Reading.

The Grotto,  $5\frac{1}{2}$  miles from Newbury,  $S\frac{1}{2}$  from Whitchurch,  $3\frac{1}{2}$  from Kingsclere—on the road from Newbury to Andover.

The Vine, 3 miles from Basingstoke, 13 from Reading left of the road from Basingstoke.

West or Monks Sherbourne Church, 3 miles from Basing-

stoke, 5 from Kingsclere, 13 from Reading-left of the road from Basingstoke to Reading.

Whitchurch Lodge, Hurstbourne Park, 1 mile from Whitchurch, 6 from Andover-on the road.

Woolverton Park,  $2\frac{1}{2}$  miles from Kingsclere,  $5\frac{1}{5}$  from Basingstoke, 91 from Newbury-right of the road from Basingstoke to Newbury.

Miles.

(16 from Reading by the road.

16 from Newbury by the road.

17 from Winchester by the road.

19 from Winchester by the rail.

14 from Farnborough by the road.

15 from Farnborough by the rail.

Basingstoke is  $\langle 11$  from Whitchurch by the road.

- 11 from Alton by the road. 7 from Odiham by the road.
- 21 from Stockbridge by the road.
- | 45 from London by the road.
- 46 from London by the rail.

[ 10 from Andover Road Station by rail.

### Proper Accommodation for Hunters and Race Horses will be found at the Inns at the following Places :---

Basingstoke, The Angel, The Lion.—Overton, The Poyntz Arms.—Reading, The Bear, The George.— Speenhamland, near Newbury.—Alton, The White Hart.— New Alresford, The Swan.—Ropley, The Anchor.— Andover, The Star .---- Winchester, The White Hart, The George. ---- Farnborough, The Tumbledown Dick.

## WARWICKSHIRE HUNT.

# KENNELS AT KINETON.

Alveston Pasture, 2 miles from Stratford,  $9\frac{1}{2}$  from Leamington, 18 from Banbury—left of the road.

Aston Cantlow, 4 miles from Alcester, 4 from Henley, 11 from Learnington-right of the road.

Austy Wood, 3 miles from Henley,  $4\frac{1}{2}$  from Stratford, 10 from Learnington—on the road side by Edstone House.

Avon Dasset, 4 miles from Kineton, 7 from Banbury, 12 from Learnington—cross country.

Bierley Common, 4 miles from Henley, 4 from Stratford,  $9\frac{1}{2}$  from Learnington—right of the road.

Billesley Hall, 4 miles from Stratford, 4 from Alcester, 14 from Learnington-on the road.

Bishops Itchington or Itchington Heath, 4 miles from Southam, 5 from Kineton, S from Leamington—cross country.

Bourton Village, 3 miles from Dunchurch, 9 from Learnington-right of the road.

Brailes, 5 miles from Shipston, 9 from Banbury, 18 from Leamington—on the road.

Brick Kiln Gorse, 9 miles from Banbury, 11 from Stratford, 13 from Learnington—right of the road.

Burton Dassett, 3 miles from Kineton,  $8\frac{1}{2}$  from Banbury,  $10\frac{1}{2}$  from Learnington—right of the road from Banbury to Warwick.

Butler's Marston,  $1\frac{1}{2}$  mile from Kineton, 8 from Stratford,  $10\frac{1}{2}$  from Learnington—cross country.

Charlecote, 3 miles from Stratford,  $5\frac{1}{2}$  from Kineton,  $7\frac{1}{2}$  from Leamington—left of the road.

Chesterton Wood, 6 miles from Warwick, 6 from Learnington, 15 from Banbury—left of the road.

Church Tysoe, 4 miles from Kineton, 5 from Shipston, 11 from Stratford—cross road.

Clifford's Chambers, 3 miles from Stratford,  $10\frac{1}{2}$  from Campden, 13 from Learnington—on the road.

Z

Clopton House, 1 mile from Stratford,  $6\frac{1}{2}$  from Henley, 9 from Learnington—right of the road.

Compton Verney,  $2\frac{1}{2}$  miles from Kineton, 8 from Learnington,  $8\frac{1}{2}$  from Warwick—on the road.

Eatington, 5 miles from Shipston,  $5\frac{1}{2}$  from Stratford, 12 from Learnington—right of the road.

Eatington Lodge,  $4\frac{1}{2}$  miles from Shipston, 6 from Stratford, 12 from Learnington—right of the road.

Edge Hill Tower, 8 miles from Banbury, 13 from Stratford, 14 from Learnington—on the road from Banbury to Kineton.

Epwell White House, 6 miles from Shipston,  $7\frac{1}{2}$  from Banbury, 18 from Learnington—cross country.

Farnborough, 7 miles from Banbury, 12 from Daventry,  $13\frac{1}{2}$  from Learnington—on the road from Banbury to Learnington.

Forse Farm, 3 miles from Learnington,  $4\frac{1}{2}$  from Southam, 9 from Coventry—cross country.

Gaydon Inn, 9 miles from Warwick, 9 from Learnington, 10 from Banbury—on the road.

Goldicote,  $3\frac{1}{2}$  miles from Stratford,  $11\frac{1}{2}$  from Learnington,  $16\frac{1}{2}$  from Banbury—left of the road.

Grove Park, 3 miles from Warwick, 5 from Learnington, 6 from Henley—cross country.

Halford Bridge,  $3\frac{1}{2}$  miles from Shipston, 7 from Stratford, 15 from Learnington—right of the road.

Hampton Lucy,  $3\frac{1}{2}$  miles from Stratford, 6 from Kineton, 7 from Learnington—cross country.

Hampton Wood, 2 miles from Warwick, 6 from Henley, 5 from Learnington—cross country.

Honington Toll Bar, 1 mile from Shipston,  $6\frac{1}{2}$  from Stratford, 19 from Learnington—right of the road.

Houndshill, 5 miles from Stratford,  $5\frac{1}{2}$  from Shipston, 13 from Learnington—right of the road.

Idlicote,  $2\frac{1}{2}$  miles from Shipston, 8 from Stratford, 16 from Learnington—cross country.

Ilmington, 3 miles from Shipston, 8 from Stratford, 18 from Learnington—cross country.

Kites Hardwicke,  $2\frac{1}{2}$  miles from Dunchurch,  $5\frac{1}{2}$  from Southam,  $8\frac{1}{2}$  from Learnington—on the road.

Ladbroke, 2 miles from Southam, 9 from Learnington,  $12\frac{1}{2}$  from Banbury—on the road.

Lighthorne, 7 miles from Warwick, 7 from Learnington, 13 from Banbury-left of the road.

Little Alne,  $3\frac{1}{2}$  miles from Henley,  $4\frac{1}{2}$  from Stratford, 11 from Warwick—on the road from Henley to Stratford

Liveridge Hill, 2 miles from Henley, 13 from Birmingham —on the road.

Long Itchington,  $2\frac{1}{2}$  miles from Southam, 6 from Learnington, 9 from Rugby—on the road from Southam to Coventry.

Lower Shuckborough, 5 miles from Southam, 5 from Daventry,  $11\frac{1}{2}$  from Learnington—left of the road from Southam to Daventry.

Marton Village,  $4\frac{1}{2}$  miles from Southam, 6 from Learnington, 8 from Coventry—on the road.

Mitford Bridge, 2 miles from Shipston, 9 from Chipping Norton, 21 from Learnington-on the road.

Newbold Pacey, 5 miles from Stratford, 5 from Kineton,  $6\frac{1}{2}$  from Learnington—cross country.

Oakley Wood, 3 miles from Warwick, 4 from Leamington, 15 from Banbury—on the Banbury road.

Offchurch, 3 miles from Learnington, 4 from Southam,  $9\frac{1}{2}$  from Coventry—cross country.

Old Lodge, Welcombe, 1 mile from Stratford,  $9\frac{1}{2}$  from Learnington—left of the road.

Oversley Wood,  $2\frac{1}{2}$  miles from Alcester, 5 from Stratford, 15 from Learnington—on the road from Alcester to Stratford.

 $Oxhill, 4\frac{1}{2}$  miles from Kineton, 9 from Stratford,  $13\frac{1}{2}$  from Learnington—cross country.

**Pillerton Toll Bar**,  $7\frac{1}{2}$  miles from Stratford,  $12\frac{1}{2}$  from Banbury, 13 from Learnington—on the road.

**Print Hill**, 4 miles from Southam, 4 from Learnington, 10 from Coventry—cross country.

Radborne Gorse, 3 miles from Southam,  $11\frac{1}{2}$  from Banbury, 12 from Learnington—cross country.

Redhill, 4 miles from Stratford, 4 from Alcester, 14 from Leamington—on the road.

Rising Sun, 8 miles from Banbury, 12 from Stratford, 14 from Learnington-on the road.

Shenington, 6 miles from Banbury,  $7\frac{1}{2}$  from Shipston,  $16\frac{1}{2}$  from Leamington—cross country.

Sherbourn, 2 miles from Warwick, 4 from Learnington,  $8\frac{1}{2}$  from Kineton—left of the road.

Snitterfield, 3 miles from Stratford, 5 from Warwick, 7 from Learnington-right of the road.

Snowford Bridge,  $3\frac{1}{2}$  miles from Southam,  $4\frac{1}{2}$  from Leamington, 9 from Rugby—left of the road from Southam to Coventry.

Spernal Park, 4 miles from Alcester, 5 from Henley, 16 from Leamington-cross country.

Swacliffe, 5 miles from Banbury, 8 from Shipston, 21 from Leamington-left of the road.

Talton House, 1 mile from Halford Bridge.

Traitor's Ford, 6 miles from Chipping Norton, 9 from Kineton—on the road.

Ufton Wood, 3 miles from Southam  $4\frac{1}{2}$  from Learnington -on the road.

Upton House,  $7\frac{1}{2}$  miles from Banbury,  $12\frac{1}{2}$  from Stratford, 15 from Learnington-left of the road.

Walton,  $2\frac{1}{2}$  miles from Kineton, 5 from Stratford,  $8\frac{1}{2}$  from Leamington-cross country.

Watergall, 4 miles from Southam, 10 from Banbury, 10 from Leamington-right of the road.

Wellesbourn Hastings, 4 miles from Stratford, 4 from Kineton, 71 from Leamington-on the road.

Weston Lodge, 4 miles from Shipston, 10 from Banbury, 22 from Leamington-on the road.

Whatcote, 3 miles from Shipston,  $4\frac{1}{4}$  from Kineton—crossroad.

Wichford Wood, 4 miles from Shipston, 10 from Banbury, 21 from Learnington-cross country.

Wimpston Bridge, 3 miles from Stratford, 71 from Shipston, 13 from Leamington-right of the road.

Woolford Bridge, 4 miles from Shipston, 101 from Enstone, 23 from Leamington-cross country.

Wroxton Abbey,  $2\frac{1}{2}$  miles from Banbury,  $17\frac{1}{2}$  from Warwick, 19 from Leamington-left of the road.

Miles.

- 2 from Warwick.

- Leamington is 2 trom Warwick. 7 from Southam. 9 from Coventry. 10 from Stratford. 11 from Henley. 11 from Kineton. 14 from Rugby. 17 from Shipston. 17<sup>‡</sup> from Daventry.

  - 17 from Empton.
    17<sup>1</sup>/<sub>4</sub> from Daventry.
    17<sup>1</sup>/<sub>2</sub> from Alcester.
    20 from Banbury.
    22 from Birmingham.
    23 from Moreton-in-the-Marsh.
  - 30 from Northampton.

172

Railway Stations: Rugby, Coventry, Learnington, and Birmingham.

### Proper Accommodation for Hunters and Race Horses will be found at the Inns at the following Places :--

Stratford, The Red Horse, The White Hart. — Learnington, The Regent, The Bedford; Coate's Livery Stables. — Southam, The Denbigh Arms. — Coventry, The King's Head, The White Lion, The Pitt's Head. — Birmingham, The Hen and Chickens, The Royal Hotel, The White Hart; Bretherton's Repository. — Alcester, The Angel. — Shipston, The Bull, The George. — Halford Bridge Inn. — Mortonin-the-Marsh, The Unicorn, The White Hart. — Daventry, The Wheatsheaf. — Rugby, The Spread Eagle. — Dunchurch, The Dun Cow,

# WORCESTERSHIRE HUNT.

-----

KENNELS 1 MILE FROM WORCESTER.

Alfrick Pound,  $5\frac{1}{2}$  miles from Malvern,  $7\frac{1}{2}$  from Worcester — cross road.

Bishop's Wood, 5 miles from Kidderminster, 9 from Worcester—on the right of the road.

Bransford Bridge,  $3\frac{1}{2}$  miles from Worcester, 10 from Stourport—on the Hereford road.

Bredon Hill, 4 miles from Pershore, 6 from Tewkesbury, 3 from Bredon Station—left of the road.

Brockeridge Common,  $4\frac{1}{2}$  miles from Tewkesbury,  $11\frac{1}{2}$  from Worcester—on the road.

Bromesgrove Lickey, 4 miles from Bromesgrove, 9 from Birmingham—on the old road.

Copcut or Copcote Elm, 5 miles from Worcester, 2 from Droitwich—on the road.

Croome Perry Wood,  $4\frac{1}{2}$  miles from Pershore,  $6\frac{1}{2}$  from Worcester, 3 from Defford Station—cross road.

Crowle, 2 miles from Spetchley Station,  $5\frac{1}{2}$  from Worcester, 13 from Alcester—left of the road.

Crow's Nest, 3 miles from Worcester, 11 from Bromyard—left of the road.

Goosehill, 3 miles from Droitwich, 7 from Worcester-

Grafton Mill, S miles from Worcester, 9 from Alcester,  $7\frac{1}{2}$  from Droitwich Station—on the road from Worcester to Alcester.

Ham Bridge, 9 miles from Worcester, 9 from Stourport, 11 from Tenbury—on the Tenbury road.

Hanbury Hall, 2 miles from Droitwich,  $S_{\frac{1}{2}}$  from Worcester —near the Railway.

Hanley, Swan, 2 miles from Upton-on-Severn.

Hartlebury,  $4\frac{1}{2}$  miles from Kidderminster, 10 from Worcester —on the road.

Hewell, 2 miles from Bromesgrove Station, 3 from Bromesgrove, 10 from Alcester—left of the road.

*Himbleton*,  $5\frac{1}{2}$  miles from Droitwich Station,  $7\frac{1}{2}$  from Worcester, 11 from Alcester—cross road.

Hopton Court,  $5\frac{1}{2}$  miles from Malvern,  $6\frac{1}{2}$  from Worcester, 8 from Bromyard—left of the road.

Knightsford Bridge,  $5\frac{1}{2}$  from Bromyard,  $8\frac{1}{2}$  from Worcester —on the road.

Monk Wood,  $4\frac{1}{2}$  miles from Worcester, 7 from Stourport —cross road.

Old Hills,  $4\frac{1}{2}$  miles from Worcester,  $5\frac{1}{2}$  from Upton—on the road.

Oldington Common,  $1\frac{1}{2}$  mile from Stourport,  $2\frac{1}{2}$  from Kidderminster—on the road.

Ombersley,  $5\frac{1}{2}$  miles from Worcester, 9 from Kidderminster —on the road.

Pensax, 5 miles from Stourport, 7 from Bewdley, 13 from Worcester—left of the road to Cleobury.

**Radford Gate**,  $6\frac{1}{2}$  miles from Spetchley Station,  $7\frac{1}{2}$  from Alcester,  $9\frac{1}{2}$  from Worcester—on the road.

Roundhill, 8 miles from Worcester, 10 from Alcestercross road.

Severn Stoke, 4 miles from Defford Station, 7 from Worcester, 9 from Tewkesbury—on the road.

Shakenhurst, 2 miles from Cleobury, 6 from Tenbury, 18 from Worcester—cross road.

Shatterford Gate, 4 miles from Kidderminster, 10 from Bridgnorth-on the road.-Neutral with the Albrighton. Shrawley Wood, 4 miles from Stourport, 81 from Worcester -right of the road.  $\breve{S}$  petchley,  $3\frac{1}{2}$  miles from Worcester. Stonebow Turnpike, 21 miles from Pershore, 7 from Worcester-cross road. The Kennels, 1 mile from Worcester. Tiddesley Wood, 2 miles from Pershore, 21 from Defford Station, 6 from Upton-on the road from Worcester. Upton Snodsbury, 6 miles from Worcester, 11 from Alcester -on the road. Wassal Top, 21 miles from Kidderminster, 3 from Bewdley, 12 from Bridgnorth-cross road.-Neutral with the Albrighton. Westwood Park, 4 miles from Droitwich Station, 7 from Worcester, S from Kidderminster-right of the road. Wire Piddle,  $1\frac{1}{2}$  mile from Pershore,  $6\frac{1}{2}$  from Evesham—on the road from Evesham to Worcester. Witley Court, 6 miles from Stourport, 10 from Worcester, 12 from Tenbury-left of the road. Woodcote Green, 4 miles from Bromesgrove, 6 from Kidderminster-on the road.-Neutral with the Albrighton. Worcester Woods or Perry Woods, 2 miles from Worcester by the Railway Station.

Railway Stations on the Gloster and Birmingham Line: Bredon, Defford, Spetchley, Droitwich, and Bromesgrove.

Miles.

Worcester is  $\begin{cases} 9 \text{ from Pershore.} \\ 11\frac{1}{2} \text{ from Stourport.} \\ 13 \text{ from Bromesgrove.} \\ 14 \text{ from Kidderminster.} \\ 14 \text{ from Bromyard.} \\ 16 \text{ from Tewkesbury.} \\ 17 \text{ from Alcester.} \\ 25 \text{ from Cheltenham.} \end{cases}$ 

Proper Accommodation for Hunters and Race Horses will be found at the Inns at the following Places :-

Kidderminster, The Lion, The Black Horse.-Bewdley, The George, The Black Boy. -Bromesgrove, The Crown, The Golden Cross.—Ombersley, The Rose and Crown, or Sandy's Arms.—Hundred House, near Witley.—Worcester, The Star and Garter, The Crown, The Angel; The Livery Stables Salt Lane, Bloxsidge's Livery Stables.—Malvern, The Belle Vue, The Foley Arms.—Ledbury, The Feathers. —Pershore, The Angel.—Tewkesbury, The Swan, The Hop Pole.

-----

## COLONEL WYNDHAM'S HUNT.

KENNELS AT PETWORTH, 12 MILES FROM ARUNDEL; AND AT DROVE, 4 MILES FROM MIDHURST, 8 FROM CHICHESTER.

Aldsworth Bridge, 4 miles from Havant, 9 from Chichester —left of the road.

Arundel Park, the Wideway Lodge, 3 miles from Arundel,  $S_{3}^{\perp}$  from Petworth—on the road.

".*Avisford Hill*, 3 miles from Arundel, 8 from Chichester on the road.

Balls Hut,  $4\frac{1}{2}$  miles from Arundel,  $6\frac{1}{2}$  from Chichester on the road.

Burton Park,  $3\frac{1}{2}$  miles from Petworth,  $11\frac{1}{2}$  from Chichester —left of the road.

Bury Hill, 4 miles from Arundel,  $7\frac{1}{2}$  from Petworth—left of the road.

Cocking Hill, 3 miles from Midhurst, 10 from Chichesterright of the road.

Coleworth Down, 5 miles from Chichester, 7 from Midhurst-left of the road.

Costars Mill, 1 mile from Midhurst, 5 from Petworth right of the road.

Ditcham House, 4 miles from Petersfield, 8 from Havantcross road.

Duncton,  $4\frac{1}{2}$  miles from Petworth,  $10\frac{1}{2}$  from Chichester on the road.

# APPENDIX.

### ALBRIGHTON HUNT.

man

Boscobel, 3 miles from Brewood, 6 from Shiffnal—cross road. Lilleshall, 3 miles from Newport, 5 from Wellington—on the road.

Railway Stations on the Shrewsbury Line: Codsal, Albrighton, Shiffnal, Oaken Gates.



ATHERSTONE HUNT.

Appleby or Red Lion, 6 miles from Ashby, 8 from Tamworth-left of the road.

Bentley Gate,  $3\frac{1}{2}$  miles from Atherstone,  $6\frac{1}{2}$  from Coleshill-on the road.

Cliff House, Kingsbury,  $4\frac{1}{2}$  miles from Tamworth, 6 from Coleshill,  $7\frac{1}{2}$  from Atherstone—right of the road.

Gluscote, 1 mile from Tamworth, 7 from Atherstone,  $12\frac{1}{2}$  from Ashbyright of the road from Tamworth to Ashby.

Hampton Coppice, 2½ miles from Hampton Station, 8 from Birmingham, 11½ from Coventry—cross road—in the North Warwickshire country.

Harris Bridge, 5 miles from Atherstone, 8 from Tamworth,  $9\frac{1}{2}$  from Ashby —right of the road.

Oldbury Hall, 4 miles from Atherstone, 4 from Nuneaton-cross road.

Packington, near Meriden-see North Warwickshire.

Shustock, 3 miles from Coleshill, 7 from Atherstone, 9 from Tamworth, 10 from Coventry—on the road.

Stone Bridge-see North Warwickshire.

Railway Stations on the Trent Valley Line: Polesworth, Atherstone, Nuneaton, Bulkington, Shilton, and Stretton.

These hounds hunt part of the country formerly hunted by the North Warwickshire; the Reader is therefore referred to that Hunt for places of meeting that may not be found here.

a

181

### BADSWORTH HUNT.

Acton Hall, 21 miles from Pontefract, 6 from Wakefield-cross road.

Brampton Bull's Head,  $3\frac{1}{2}$  miles from Swinton Station,  $6\frac{1}{2}$  from Barnesley—on the road.

Cudworth, 3 miles from Barnesley, 10 from Pontefract-on the road.

Ringstone Hill, 7 miles from Barnesley, 8 from Pontefract-cross road.

Scawsby, 3 miles from Doncaster, 122 from Barnesley-right of the road.

Shafton Two Gates, 5 miles from Barnesley, 8½ from Pontefract-on the road.

Woolley Edge, 6 miles from Wakefield, 61 from Barneslev-cross road.

 $Barnesley is \begin{cases} Miles. \\ 2 & from Ferrybridge. \\ 9\frac{1}{2} & from Wakefield. \\ 11 & from Leeds. \\ 2\frac{1}{2} & from Snaith. \\ 14 & from Doncaster. \\ 13\frac{1}{2} & from Rotherham. \\ 13\frac{1}{2} & from Sheffield. \\ 15\frac{1}{2} & from Hudersfield. \end{cases}$ 

DUKE OF BEAUFORT'S HUNT.

Wans House,  $5\frac{1}{2}$  miles from Devizes,  $5\frac{1}{2}$  from Chippenham, 16 from Badminton-left of the road.

Railway Stations: Wootton Bassett, Chippenham, and Corsham.

Dursley is  $7\frac{1}{2}$  miles from Stonehouse Station. Tetbury is 7 miles from Tetbury Road Station. Malmesbury is 7 miles from Minety Station. Marshfield is 8 miles from Bath Station. Wootton Underedge is 5 miles from Berkeley Road Station. Minchin Hampton is 3 miles from Brinescombe Station. Calne is 6 miles from Chippenham Station. Devizes is  $7\frac{1}{2}$  miles from Melksham Station.

### OLD BERKSHIRE HUNT.

...

... 0 \*\*\*

| Ardington Village, 2 miles from Wantage, 14 from Oxford-right of the                                                                           |
|------------------------------------------------------------------------------------------------------------------------------------------------|
| road.<br>Ameletan Common 51 miles from Abingdon 6 from Onford 10 f                                                                             |
| Appleton Common, 5 <sup>1</sup> / <sub>2</sub> miles from Abingdon, 6 from Oxford, 10 from Faringdon—cross road.                               |
| Bablock Hythe, $5\frac{1}{2}$ miles from Oxford, 7 from Witney-cross road.                                                                     |
| Bagley or Blake's Oaks, 3 miles from Oxford—on the Abingdon Road.                                                                              |
| Barley Park, 2 miles from Witney, 31 from Bampton, 12 from Oxford-                                                                             |
| cross road.                                                                                                                                    |
| × Ben or Ven Mill, 5 miles from Wantage, 9 from Oxford—cross road.                                                                             |
| Britwell or Brightwell Hill, 11 mile from Dorchester, 21 from Wallingford,                                                                     |
| 12 from Oxford—cross road.                                                                                                                     |
| Brize Norton, $2\frac{1}{2}$ miles from Bampton, 4 from Burford—on the road.                                                                   |
| ★ Charney, 3½ miles from Faringdon Road Station, 6 from Faringdon, 13 from<br>Oxford—cross road.                                               |
| Culham, 1 mile from Abingdon, 8 from Oxford-between Abingdon and                                                                               |
| Abingdon Road Station.                                                                                                                         |
| Cumner Hurst, 2 miles from Oxford, 5 <sup>1</sup> / <sub>2</sub> from Abingdon-cross road.                                                     |
| Eaton Heath, 5 miles from Oxford, 6 from Abingdon-cross road.                                                                                  |
| Fearnham Village, 3 miles from Faringdon, 5 from Shrivenham Station-                                                                           |
| Cross road.                                                                                                                                    |
| Garsington, 51 miles from Oxford, 91 from Wallingford-cross road-see                                                                           |
| also Mr. Phillips' Hunt.                                                                                                                       |
| <i>Goosey</i> , 4 <sup>1</sup> / <sub>2</sub> miles from Wantage, 5 from Faringdon, 16 from Oxford—cross road.                                 |
| Hardwell or Compton, 3 miles from Shrivenham Station, 8 from Wantage-                                                                          |
| cross road.                                                                                                                                    |
| Kingston Lyle or Blowing Stone, 5 miles from Wantage, 51 from Shrivenham                                                                       |
| Station—cross road.                                                                                                                            |
| Lew Heath, 2 miles from Bampton, 3 <sup>1</sup> / <sub>2</sub> from Witney, 14 from Oxfordon                                                   |
| the road.                                                                                                                                      |
| Littleworth, 2 miles from Faringdon, 15 from Oxford—on the road.                                                                               |
| Long Wittenham, 3 <sup>1</sup> / <sub>2</sub> miles from Didcot Junction, 4 from Wallingford, 9 from Oxford—cross road.                        |
| Lucand Al miles from Wanters Cl from Protocial 10 from O f 1                                                                                   |
| cross road.                                                                                                                                    |
| Newbridge, 6 miles from Bampton, 10 from Oxford-cross road.                                                                                    |
| $\geq$ Noah's Ark, $5\frac{1}{2}$ miles from Wantage, 8 from Oxford—on the road.                                                               |
| Oakley House, 3 miles from Abingdon, 7 from Oxford, 12 from Faringdon-                                                                         |
| on the road.                                                                                                                                   |
| Sandford Brake, 4 miles from Oxford, 9 <sup>1</sup> / <sub>2</sub> from Wallingford—cross road.                                                |
| Shellingford, 2 miles from Wallingford, 16 from Oxford—cross road.<br>Sparsholt, 2 miles from Faringdon Road Station, 3½ from Wantage, 18 from |
| <b>Oxford</b> —cross road.                                                                                                                     |
| Stanford, 2 miles from Faringdon Road Station, 4 from Faringdon, 15 from                                                                       |
| Oxford-on the road from Faringdon to the Station.                                                                                              |
| Stanton Harcourt, 5 miles from Witney, 7 from Oxford—cross road.                                                                               |
| Whitley Brake, 3 miles from Ensham, 4 from Oxford, 6 from Abingdon-                                                                            |
| on the Abingdon and Ensham road.                                                                                                               |
| Wiles                                                                                                                                          |
| Miles. $\int 6\frac{1}{2}$ from Oxford.                                                                                                        |
|                                                                                                                                                |
| Abingdon is 1 by from Dorchester.                                                                                                              |
| (15 <sup>1</sup> / <sub>2</sub> from Faringdon.                                                                                                |
|                                                                                                                                                |

### MR. BRAND'S HUNT.

### BROCKLESBY HUNT.

Audieby Villa, 2 miles from Castor, 8 from Brigg-right of the road.

 $\begin{array}{c} \text{Miles.} \\ \text{Caistor is} \left\{ \begin{array}{l} 8\frac{1}{2} \text{ from Market Rasen.} \\ 9\frac{1}{2} \text{ from Great Grimsby.} \\ 9\frac{1}{2} \text{ from Brigg.} \end{array} \right. \\ \text{Great Grimsby is } 15\frac{1}{2} \text{ from Louth.} \\ \text{Gainsborough is} \left\{ \begin{array}{l} 9 \text{ from East Retford.} \\ 13\frac{1}{2} \text{ from Bawtry.} \\ 17\frac{1}{2} \text{ from Worksop.} \end{array} \right. \\ \end{array}$ 

### BURTON HUNT.

Brant Broughton Village, 71 miles from Newark, 12 from Sleaford-left of the road.

Newbold Common, 4 miles from Wragby, 7½ from Lincoln—cross road. Potter Hill Bar, 6 miles from Newark, 10 from Lincoln—on the road.

Railway Stations: Saxelby, Bardney, Stixwould, Tattershall, Marten, Lea, and Gainsborough.

184

### CARMARTHENSHIRE HUNT.

#### KENNELS AT MAESGWYNNE, 1 MILE FROM LLANBOIDY, 14 FROM CARMARTHEN; AND AT LLANLWCH, 1 MILE FROM CARMARTHEN.

Castlegorvod Gate, 3 miles from St. Clare's, 9 from Carmarthen—on the road from Carmarthen to Llanboidy.

Commercial Inn, 3 miles from Narberth, 5 from St. Clare's-on the road.

Dolewillim, 3 miles from Llauboidy, 9 from Narberth, 16 from Carmarthencross road.

Evelwen near Landissilio, 6 miles from Narberth, 6 from Llanboidy—on the road from Narberth to Newcastle Emlyn.

Lamalteg Bridge,  $4\frac{1}{2}$  miles from Narberth, 5 from Llanboidy—on the road.

Landowror, 2 miles from St. Clare's, 11 from Carmarthen-on the road from Carmarthen to Pembroke.

Langolman Temple Druid, 8 miles from Narberth, 8 from Llanboidy-cross road.

Lanvalteg Bridge, 41 miles from Narberth, 5 from Llanboidy-on the road.

Llanboidy Village, 6 miles from St. Clare's, 10 from Narberth, 13 from Carmarthen-through Mydrim.

Llaugharne, 3 miles from St. Clare's, 12 from Carmarthen-near the Sea Coast.

Login, 3 miles from Llanboidy, 7 from Narberth-left of the road.

Penycoed, 1 mile from St. Clare's, 9 from Carmarthen-on the road from St. Clare's to Llanboidy.

Plas Panthowell, 31 miles from Mydrim, 11 from Carmarthen-right of Mydrim.

Rhydgoch Gate, 6 miles from Llanboidy, 71 from Newcastle Emlyn-cross road.

Treascell, 2 miles from St. Clare's, 8 from Carmarthen-near Mydrim.

Trevaughan Bridge,  $4\frac{1}{2}$  miles from St. Clare's,  $5\frac{1}{2}$  from Narberth, 13 from Carmarthen—on the road from Tavernspile to Wetland.

Wenalt Lodge-see Bank y Felin.

Whitland Abbey, 4 miles from St. Clare's, 13 from Carmarthen-right of the road from St. Clare's to Narberth.

Proper Accommodation for Hunters and Race Horses will be found at Llanboidy, Landowror, and St. Clare's.

### CHESHIRE HUNT.

Broomland, 3 miles from Audlem, 4<sup>1</sup>/<sub>2</sub> from Nantwich-on the road.

Norley Hall,  $4\frac{1}{2}$  miles from Frodsham,  $7\frac{1}{2}$  from Northwich-left of the road.

Tilstone, 12 mile from Tarporley, 8 from Nantwich-right of the road.

### COTTESMORE HUNT.

Barrow, 51 miles from Oakham, 91 from Melton-cross road. Cold Overton, 31 miles from Oakham, 71 from Melton-left of the road. Gunthorpe, 2 miles from Oakham, 31 from Uppingham-right of the road. Little Bytham, 5 miles from Corby, 8 from Stamford-on the road. Witham-on-the-Hill, 4 miles from Bourne, 7 from Stamford, 71 from Corbycross road.



### CRAVEN HUNT.

KENNELS AT BENHAM PARK, 2 MILES FROM NEWBURY.

Anville's Farm, 2 miles from Kintbury, 8 from Newbury-cross road.

Cake Wood, 2 miles from Hungerford, 8 from Marlborough-left of the road. Ham Ashley, 6 miles from Hungerford, 11 from Newbury-on the Hampshire Hills.

Hamstead Mill, 3 miles from Newbury, 7 from Hungerford-left of the road. Liley, 7 miles from Wantage, 8 from Newbury-cross road.

Minal Borders, 4 miles from Marlborough, 5 from Ramsbury-cross road. Stipe, 2 miles from Hungerford—on the road to Salisbury. Thrup, 3 miles from Hungerford, 10 from Newbury—cross road.

White Hill, 4 miles from Hungerford, 9 from Newbury-cross road.

Railway Stations: Newbury, Hungerford, and Swindon.

Miles. (17 from Reading. Newbury is 8 from Hungerford. 7 from Kingsclere. 9 from East Ilsley. 12 from Whitchurch. Kingsclere is 8 from Woolhampton Station. East Ilsley is 7 from Steventon Station.



Burrell Arms, West Grinstead, 5 miles from Horsham, 8 from Steyning-on the road.

Hand Cross,  $4\frac{1}{2}$  miles from Crawley,  $4\frac{1}{2}$  from Cuckfield—on the road. Hyde House, 5 miles from Crawley, 5 from Cuckfield—right of the road. Lyne House, 6 miles from Horsham, 8 from Dorking-left of the road. Monk's Gate, 3 miles from Horsham, 10 from Cuckfield-on the road. Slate House near Warninglid, & mile from Warninglid.

Wakehurst Lodge or House, 4 miles from Three Bridges Station, 7 from Cuckfield-cross road.

Miles. Horsham is Horsh H

### CRESSELLY HUNT.

KENNELS AT PEMBROKE.

Cattershook Gate, 5 miles from Tenby, 6 from Narberth—on the road. Coldblow, 2 miles from Narberth—on the Carmarthen road. Freshwater East, 3 miles from Pembroke, 9 from Tenby. Knowle Farm House, 5 miles from Pembroke—over Lawrenny Ferry. Landbeeth, 4 miles West of Pembroke. Milton Bridge, 4 miles from Pembroke, 6 from Tenby, 9 from Narberth. Pinchestown Quarries, 5 miles from Tenby, 5 from Pembroke. Place Bridge, 1 mile from Narberth. Yerbeston Gate, 5 miles from Narberth, 7 from Tenby, 7½ from Pembroke.

Proper Accommodation for Hunters and Race Horses will be found at the Inns at the following Places :--

Pembroke, The Green Dragon, The Golden Lion.—— Tenby, The Coburg, The White Lion.—— Narberth, The Rutzen Arms.

### NORTH DEVON HUNT.

RENNELS AT BUSHTON, IN THE PARISH OF WEST BUCKLAND, 7 MILES FROM BARNSTAPLE, 6 FROM SOUTH MOLTON.

Bratton Village, 8 miles from Barnstaple,  $10\frac{1}{2}$  from South Molton-cross road.

Chilpham Bridge, 6 miles from Barnstaple-cross road.

Codden Hill, 3 miles from Barnstaple-cross road.

Flitten Mill, 2½ miles from North Molton, 3½ from South Molton-on the road to Exmoor.

Fullaver Down, 7 miles from South Molton, 11 from Barnstaple-adjoining Exmoor.

Goodleigh Village, 3 miles from Barnstaple, 10 from South Molton-cross road.

Great Hele (a Farm-house), 1 mile from South Molton-on the road to Exeter.

Hacche, 1 mile from South Molton-on the road to Exmoor.

High Bickington, 8 miles from Chumleigh, 9 from Barnstaple-on the road. Hill Town Cross, 4 miles from South Molton.

Hole Water, 6 miles from South Molton, 12 from Barnstaple-cross road, on the road to Exmoor.

Huish Down, 6 miles from Barnstaple, 6 from Ilfracombe.

Kempland Cross, 8 miles from Barnstaple on the road to Exmoor, 8 from South Molton.

Kensford Water (on Exmoor), 8 from South Molton, 13 from Barustaple. Kingsnympton Park, 5 miles from South Molton, 5 from for add. gh.

Knowle Water, 4 miles from Barnstaple, 8 from Ilfracembe.

Mervyn Arms, 4 miles from Barnstaple-on the road to meacombe.

Newton Cross, Horwood, 4 miles from Barnstaple, 6 from Torrington-cross road.

North Molton Village, 3 miles from South Molton, 12 from Barnstaple-cross road.

Sharland Brake, 2½ miles from Bratton Village, 10 from Barnstaple, 13 from South Molton—on the road to Lymouth.

Simonsbath (on Exmoor), the Hunting Box of F. W. Knight, Esq., M.P.

Stoke Village, 7 miles from Barnstaple, 9 from South Molton-cross road.

Stone Cross,  $2\frac{1}{2}$  miles from the Kennel,  $5\frac{1}{2}$  from Barnstaple, on the road to Exmoor.

Twitchen Village, 5 miles from South Molton, 9 from Dulverton, 15 from Barnstaple.

Umberleigh Bridge, 7 miles from South Molton,  $7\frac{1}{2}$  from Barnstaple,  $8\frac{1}{2}$  from Chamleigh—on the road to Exeter.

Warkleigh Hotel, 6 miles from South Molton on the New Road to Exeter, 14 from Barnstaple—cross road.

Weir Marsh, 6 miles from Chumleigh, 10 from Barnstaple—on the road.

West Buckland, 6 miles from South Molton, 7 from Barnstaple.

Winter's Bridge,  $4\frac{1}{2}$  miles from Barnstaple-on the road to Exeter.

Yard Down, 6 miles from South Molton, 12 from Barnstaple-adjoining Exmoor.

There are many other places of meeting on Exmoor, but Simonsbath is the general rendezvous.

The nearest Railway Station available is Tiverton, 21 miles from South Molton.

Miles. 16 from Chumleigh by Atherington. Barnstaple is { 8 from South Molton. 10 from Ilfracombe.

Proper Accommodation for Hunters and Race Horses will be found at the Inns at the following Places :--

South Molton, The George.—Barnstaple, The Fortescue Arms, The Golden Lion, The King's Arms.

Eastdean Wood,  $7\frac{1}{2}$  miles from Petworth, 9 from Chichester — cross road.

Fair Oak, near Hastings, 3 miles from Petersfield, 6 from Midhurst—cross road.

Fittleworth Woods, 3 miles from Petworth,  $8\frac{1}{2}$  from Arundel —left of the road.

Fitzhall, 3 miles from Midhurst-cross road.

Fundington Lane End, 5 miles from Chichester, 5 from Havant—right of the road.

Goodwood Kennel, 3 miles from Chichester, 9 from Midhurst-right of the road.

Graff ham,  $6\frac{1}{2}$  miles from Petworth,  $10\frac{1}{2}$  from Chichester cross road.

Gumber Corner, 6 miles from Petworth, 8 from Chichester —left of the road.

Ides Common, 7 miles from Petworth, 7 from Chichester on the road.

Jayes Furys, 4 miles from Petworth, 10 from Chichestercross road near Graffham.

Last Lodge, London Road, 3 miles from Petworth,  $13\frac{1}{2}$  from Godalming—on the road.

Lisgate Common, 3 miles from Petworth,  $S_{\frac{1}{2}}$  from Arundel on the road.

Old Park, 4 miles from Chichester-near Fishbourne.

Pilley Green Lodges, 6 miles from Chichester, 7 from Midhurst-entrance to Goodwood.

Pipers, 4 miles from Petworth-near North Chapel.

Rewell Hill,  $1\frac{1}{2}$  mile from Arundel.

Salmon Bridge,  $2\frac{1}{2}$  miles from Petworth, 4 from Midhurst —right of the road.

Salt Box Common, 1 mile from Chichester.

Sellers Park,  $6\frac{1}{2}$  miles from Chichester,  $7\frac{1}{2}$  from Petworth left of the road.

Snaplings, near Lodworth, 3 miles from Petworth, 4 from Midhurst—right of the road.

Teglease Gate, 5 miles from Petworth, 10 from Chichester -- cross road.

The Marlows, 4 miles from Midhurst, 9 from Chichester on the road. Tortington Lodges, 1 mile from Arundel.

Tortington Common, 1 mile from Arundel.

Up Park Lodge, 5 miles from Petersfield, 10 from Chichester—on the road.

Valdoe-the Coppice opposite the Goodwood Kennel.

Waltham Park, 4 miles from Petworth, 7 from Arundel-

Westdean Park,  $6\frac{1}{2}$  miles from Midhurst,  $6\frac{1}{2}$  from Chichester—on the road.

William Wood, 6 miles from Chichester,  $7\frac{1}{2}$  from Midhurst — cross road.

Proper Accommodation for Hunters and Race Horses will be found at the Inns at the following Places :---

Chichester, The Dolphin, The Swan.——Midhurst, The Angel.——Petworth, The Swan, The Half Moon.——Arundel, The Crown, The Norfolk Arms.

-----

## SIR W. W. WYNNE'S HUNT.

KENNELS AT WYNNSTAY, 7 MILES FROM WREXHAM, 7 FROM LLANGOLLEN.

-----

Acton Smithy,  $1\frac{1}{2}$  mile from Wrexham,  $10\frac{1}{2}$  from Mold on the road.

Aldersey, 10 miles from Chester, 12 from Whitchurch—right of the road.

Bangor, 5 miles from Wrexham, 11 from Whitchurch—on the road.

Brynypys,  $5\frac{1}{2}$  miles from Ellesmere,  $7\frac{1}{2}$  from Wrexhamright of the road.

Carden, 10 miles from Whitchurch, 12 from Chester-left of the road.

Cefn Park,  $1\frac{1}{2}$  mile from Wrexham, 5 from Holt—right of the road.

Chirk Castle, 7 miles from Oswestry, 7 from Llangollenleft of the road.

Chorlton Hall,  $2\frac{1}{2}$  miles from Malpas, 6 from Holt—cross road.

Cloverley,  $4\frac{1}{2}$  miles from Market Drayton, 6 from Whitchurch—cross road.

Cock Bank Gate,  $3\frac{1}{2}$  miles from Wrexham, 9 from Ellesmere —on the road.

Cockshut,  $4\frac{1}{2}$  miles from Ellesmere, 12 from Shrewsburyon the road.

Cuddington Green, 1 mile from Malpas.

Dudleston Chapel, 5 miles from Ellesmere,  $10\frac{1}{2}$  from Wrexham—cross road.

Erddig,  $1\frac{1}{2}$  mile from Wrexham.

Fitzbridge, 4 miles from Baschurch, 6 from Shrewsbury-cross road.

Greddington,  $4\frac{1}{2}$  miles from Ellesmere, 7 from Malpascross road.

Green Dragon, 5 miles from Whitchurch,  $6\frac{1}{2}$  from Ellesmere—on the road.

Gresford, 3 miles from Wrexham, 8 from Chester—left of the road.

Halston,  $3\frac{1}{2}$  miles from Oswestry,  $4\frac{1}{2}$  from Ellesmere—right of the road.

Hanmer, 5 miles from Ellesmere, 6 from Malpas-cross road.

Hawkestone, 4 miles from Ternhill,  $4\frac{1}{2}$  from Wem—left of the road.

Holt, 6 miles from Wrexham, 8 from Chester—on the by-road.

Iscoyd, 3 miles from Whitchurch, 9 from Ellesmere—cross road.

Malpas, 5 miles from Whitchurch,  $15\frac{1}{2}$  from Chester—Market Town.

*Marchwiel*,  $2\frac{1}{2}$  miles from Wrexham, 10 from Ellesmere on the road.

Nesscliffe,  $S_2^1$  miles from Shrewsbury,  $9\frac{1}{2}$  from Oswestry—on the road.

New Bridge,  $2\frac{1}{2}$  miles from Wrexham,  $8\frac{1}{2}$  from Oswestry on the road. Oteley Park,  $\frac{1}{2}$  mile from Ellesmere.

Overion Bridge, 6 miles from Ellesmere,  $6\frac{1}{2}$  from Wrexham —on the road.

Penley Hall, 4 miles from Ellesmere, 7 from Malpascross road.

Plas Teg, 4 miles from Mold, 8 from Wrexham—on the road.

Pleasant Groves,  $3\frac{1}{2}$  miles from Wrexham, 10 from Ellesmere—cross road.

Pradhoe, 5 miles from Oswestry, 13 from Shrewsbury-left of the road.

Prees, 5 miles from Whitchurch, 5 from Wem-cross road.

Sandford, near Prees, 6 miles from Wem, 6 from Whitchurch—cross road.

Shocklach, 4 miles from Malpas, 4 from Holt-cross road.

St. Martin's, 6 miles from Ellesmere, 10 from Llangollen on the road.

Styche,  $2\frac{1}{2}$  miles from Market Drayton, 8 from Whitchurch — cross road.

The Twewlows, 3 miles from Whitchurch, 6 from Ternhill left of the road.

Wem, 9 miles from Whitchurch, 10 from Shrewsbury-Market Town, on the road.

Whittington,  $2\frac{1}{2}$  miles from Oswestry,  $5\frac{1}{2}$  from Ellesmere on the road.

Worthenbury, 5 miles from Malpas, 7 from Wrexham—on the road.

Woodhouse, 5 miles from Ellesmere,  $5\frac{1}{2}$  from Oswestry—cross road.

Proper Accommodation for Hunters and Race Horses will be found at the Inns at the following Places :--

Shrewsbury, The Lion, The Raven, The Unicorn, The Raven and Ball; Weeks' Livery Stables.——Wrexham, The Eagle, The Lion.——Ellesmere, The Oak.——Wem, The White Horse.——Oswestry, The Cross Keys.——Chester, The Royal Hotel, The Hop Pole.

### SOUTH DEVON HUNT

 $\label{eq:constraint} \begin{array}{c} {\rm Miles.} \\ 12 \ {\rm from \ Launceston.} \\ 14 \ {\rm from \ Plymouth.} \\ 16\frac{1}{2} \ {\rm from \ Oakhampton.} \\ 16\frac{1}{2} \ {\rm from \ Oakhampton.} \\ {\rm Callington \ is} \left\{ \begin{array}{c} 8 \ {\rm from \ Liskeard.} \\ 9 \ {\rm from \ Tavistock.} \\ 13 \ {\rm from \ Plymouth.} \end{array} \right. \end{array} \right.$ 

### SOUTH DOWN HUNT.

East Hoathley, 8 miles from Lewes, N. E. Friston Mill, 4 miles from Eastbourne, 5 from Scaford—on the road. King's Head, Horsbridge,  $1\frac{1}{2}$  mile from Hailsham. Ram Inn, Firle, 4 miles from Lewes,  $5\frac{1}{2}$  from Scaford—cross road. The Links, close to Eastbourne.

### MR. DRAKE'S HUNT.

Bucknell Cow Common, 2 miles from Bicester, 8 from Brackley—cross road. Marston St. Lawrence, 5 miles from Banbury, 6 from Brackley—cross road. Stanton St. John's,  $4\frac{1}{2}$  miles from Oxford, 10 from Bicester—right of the road.

Thorpe Mandeville, 5 miles from Banbury, 13 from Towcester-cross road.

EGGESFORD HUNT.

Miles. Chumleigh is Chumleigh is Miles. 6 from Newton Bushel Station. 8 from South Molton. 14 from Crediton. 16 from Barnstaple. South Molton is 11 from Barnstaple. 13 from Dulverton. 19 from Tiverton. Dulverton is 12 from Wivelscombe. 13 from Tiverton Station.

#### EAST ESSEX HUNT.

Bocking Church Street, 1 mile from Braintree, 5 from Halstead-left of the road.

Colemans, 1 mile from Witham, 31 from Kelvedon Station-cross road.

Countess Cross,  $3\frac{1}{2}$  miles from Halstead, 10 from Colchester-cross road.

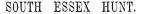
Gestingthorpe Compasses, 4 miles from Halstead, 5 from Sudbury-cross road.

Toppinghoe Hall,  $3\frac{1}{2}$  miles from Witham,  $4\frac{1}{2}$  from Chelmsford-right of the road.

 $\begin{array}{c} \mbox{Miles.} \\ \mbox{Braintree is} & \begin{cases} 6 & \mbox{from Coggesball.} \\ 7 & \mbox{from Witham.} \\ 8\frac{1}{2} & \mbox{from Witham.} \\ 11\frac{1}{2} & \mbox{from Chelmsford.} \\ \mbox{Sudbury is} & \begin{cases} 8 & \mbox{from Halstead.} \\ 13 & \mbox{from Halstead.} \\ 15\frac{1}{2} & \mbox{from Colchester.} \\ \mbox{Halstead is} & 6 & \mbox{from Braintree Station.} \end{cases}$ 

Proper Accommodation for Hunters and Race Horses will be found at the Inns at the following Places:-

Halstead, The George, The Bull. — Witham, The White Hart. — Colchester, The Three Cups. — Chelmsford, The Black Boy, The Saracen's Head, The White Hart. — Braintree, The White Hart, The Horn. — Thaxted, The Cock, The Sun. — Maldon, The King's Head, The White Horse, The Blue Boar. — Haverhill, The Bull, The Weaver's Arms.



**KENNELS AT MUCKING.** 

Bowers Gun, 4 miles from Langdon Hill, 9 from South End—on the road from London to South End.

Little Burstead Common, 2 miles from Billericay, 4 from Langdon Hillcross road.

Belmont Castle Gate, 1 mile from Gray's Thurrock,  $12\frac{1}{2}$  from Barking—on the road.

Wennington,  $1\frac{1}{2}$  mile from Purfleet, 7 from Barking-on the road.

Railway Station: Romford.—Billericay is 6 and Rayleigh is 12 miles from Brentwood Station.

Proper Accommodation for Hunters and Race Horses will be found at the Inns at the following Places :--

Romford, The White Hart, The King's Head, The Dolphin.—Rochford, The Crown, The King's Head.—Brentwood, The White Hart, The Lion and Lamb.—Rayleigh, The Crown.—Billericay, The Crown.

### ESSEX & SUFFOLK HUNT.

Assington Hall Gate, 51 miles from Sudbury, 10 from Colchester-on the road. Notley Wood,  $3\frac{1}{2}$  miles from Hadleigh,  $5\frac{1}{2}$  from Manningtree—cross road.

> $\begin{array}{c} \mbox{Miles.} \\ \mbox{Manningtree is} & \begin{cases} 9 \ \mbox{from Colchester.} \\ 11 \ \mbox{from Ipswich.} \\ 11_{\frac{1}{2}} \ \mbox{from Marwich.} \\ 11_{\frac{1}{2}} \ \mbox{from Marwich.} \\ 13 \ \mbox{from Witham.} \\ 13 \ \mbox{from Witham.} \\ 14 \ \mbox{from Witham.} \\ 15_{\frac{1}{2}} \ \mbox{from Sudbury.} \\ 15_{\frac{1}{2}} \ \mbox{from Needham.} \\ 9 \ \mbox{from Madleigh.} \\ 19 \ \mbox{from Medham.} \\ 14 \ \mbox{from Medham.} \\ 14$ Miles.

### ESSEX UNION HUNT.

### KKNNELS AT DANBURY, 4 MILES FROM CHELMSFORD, 5 FROM MALDON.

Ashington Wants, 2<sup>1</sup>/<sub>2</sub> miles from Rochford, 9 from Maldon-on the road. Danbury Griffin,  $5\frac{1}{2}$  miles from Maldon, 6 from Chlemsford-left of the

East Hanningfield Tye,  $5\frac{1}{2}$  miles from Chelmsford, 8 from Rayleigh-cross road. road.

Munden Wash, 3 miles from Maldon, 812 from Rochford—on the road.

Thrift Wood, 7 miles from Chelmsford, 10 from Rochford-cross road.

Tilmingham, 2 miles from Asheldham.

West Hanningfield Common, 5 miles from Chelmsford, 5 from Billericaycross road.

Woodham Street, 6 miles from Maldon, 6 from Rayleigh, 81 from Chelmsford-cross road.

Railway Stations: Maldon, Chelmsford, Kelvedon, Witham, and Colchester.

> $\begin{array}{c} \text{Milles.} \\ \text{Maldon is} & \begin{cases} 6\frac{1}{2} \text{ from Witham.} \\ 11 \text{ from Rochford.} \\ \\ 5\frac{1}{2} \text{ from Brentwood Station.} \\ 8\frac{1}{2} \text{ from Chelmsford.} \\ 14\frac{1}{2} \text{ from Gravesend.} \\ 16\frac{1}{2} \text{ from Rochford.} \end{cases}$ Miles.

Proper Accommodation for Hunters and Race Horses will be found at the Inns at

Chelmsford, The Black Boy, The Saracen's Head, The White Hart.— Chelmsford, The Black Boy, The Saracen's Head, The White Hart.— Colchester, The Three Cups.—Maldon, The King's Head, The White Hart.— The Blue Boar.—Rayleigh, The Crown.—Witham, The White Hart.— Rochford, The Crown, The King's Head.—Billericay, The Crown.— Kelvedon, The Swan.

### MR. FARQUHARSON'S HUNT.

Coombe Coppice, 7 miles from Warcham,  $10\frac{1}{2}$  from Dorchester—left of the road. Plush,  $3\frac{1}{2}$  miles from Cerne, 9 from Dorchester—cross road.

> Railway Stations: Dorchester, Wareham. Blandford is 10 miles from Wimborne Station. Cerne is 7 miles from Dorchester. Bere is 8 miles from Wareham. Cranborne is 12 miles from Salisbury. Bridgort is 15 miles from Dorchester. Shaftesbury is 20 miles from Solisbury. Beaminster is 20 miles from Dorchester. Crewkerne is 20 miles from Dorchester.

### EARL FITZWILLIAM'S HUNT.

KENNELS AT MILTON PARK, 3 MILES FROM PETERBOROUGH, 7 FROM MARKET DEEPING, 11 FROM STAMFORD.

Abbott's Ripton, 3<sup>1</sup>/<sub>2</sub> miles from Alconbury Hill, 5 from Huntingdon-cross road.

Ashton Wolds, 3½ miles from Oundle, 9 from Alconbury Hill—cross road. Aversley Wood, 2½ miles from Alconbury Hill, 9½ from Oundle—cross road. Barnwell Castle, 2 miles from Oundle, 6 from Thrapston—left of the road. Barnwell Wolds, 5½ miles from Oundle, 5½ from Thrapston—cross road. Buckworth, 2½ miles from Alconbury Hill, 11 from Oundle—cross road. Bulwick, 8 miles from Uppingham, 10 from Stamford, 12 from Kettering on the road.—This Fixture is neutral with the Pytchley.

on the road.—This Fixture is neutral with the Pytchley. Bythorn Toll Bar, 4 miles from Thrapston, 12<sup>1</sup>/<sub>2</sub> from Huntingdon—on the road.

Castor Hanglands, 4 miles from Wansford, 5 from Peterborough-left of the read.

Catworth Guide Post,  $6\frac{1}{2}$  miles from Thrapston, 10 from Huntingdon-cross road.

Elton Furze,  $6\frac{1}{2}$  miles from Oundle,  $6\frac{1}{2}$  from Peterborough—left of the road. Elton Toll Bar, 5 miles from Oundle, 8 from Peterborough—on the road. Gidding Windmill,  $2\frac{1}{2}$  miles from Alconbury Hill, 7 from Oundle–cross

road.

Holme Wood, 31 miles from Yaxley, 6 from Alconbury Hill-cross road.

Leighton Village, 82 miles from Huntingdon, 9 from Thrapston-right of the road.

Lilford Cross Roads, 4 miles from Thrapston, 4 from Oundle-on the road.

Long Orton or Overton Longville,  $2\frac{1}{2}$  miles from Peterborough,  $10\frac{1}{2}$  from Oundle-on the road.

Molesworth Village, 6 miles from Thrapston,  $11\frac{1}{2}$  from Huntingdon—left of the road.

Monk's Wood, 2 miles from Alconbury Hill, 7 from Yaxley-right of the road.

Nassington Lodge, 21 miles from Wansford, 7 from Oundle-cross road.

Norwood, 4 miles from Peterborough, 7 from Market Deeping-cross road.

Old Weston Mill, 6 miles from Alconbury Hill, 75 from Oundle-cross road. Oundle Wood, 13 mile from Oundle, 8 from Thrapton-cross road.

Papley Gorse, 5 miles from Oundle, 6<sup>1</sup>/<sub>5</sub> from Yaxley-cross road.

Sawtry Gorse, 4<sup>1</sup>/<sub>2</sub> miles from Alconbury Hill, 12 from Wansford-left of the road.

Stanwick Pasture, 3 miles from Higham Ferrars, 61 from Kimbolton-cross road.

Sutton Wood, 2 miles from Wansford, 61 from Stamford, 71 from Peterborough—cross road.

Thornhaugh, 1 mile from Wansford, 41 from Stamford-on the road.

Titchmarsh Village, 2 miles from Thrapston,  $6\frac{1}{2}$  from Oundle-right of the road.

Walcot Park, 3 miles from Wansford, 31 from Stamford-left of the road.

Washingley, 31 miles from Yaxley, 7 from Oundle-cross road.

Water Newton,  $2\frac{1}{2}$  miles from Wansford,  $13\frac{1}{2}$  from Alconbury Hill-on the road.

Weybridge Wood, 4 miles from Alconbury Hill, 5 from Huntingdon-cross road.

Railway Stations: Peterborough, Overton, Castor, Stamford, Wansford-Elton, Oundle, Barnwell, Thorpe, and Thrapton.

Miles.

Peterborough is  $\begin{cases} 4 & \text{from Yaxley,} \\ 8 & \text{from Market Deeping,} \\ 12\frac{1}{2} & \text{from Oundle,} \\ 0 & \text{Undle is} \end{cases}$ 

Huntingdon is  $\begin{cases} 15\frac{1}{2} \text{ from Cambridge.} \\ 16\frac{1}{2} \text{ from Thrapston.} \end{cases}$ 

Proper Accommodation for Hunters and Race Horses will be found at the Inns at the following Places :---

Stamford, The Royal Hotel, The Bull and Swan.—Huntingdon, The Fountain, The George.—Peterborough, The Angel, The Talbot.— Wansford, The Haycock.—Alconbury, The Wheat Sheaf.



#### FOUR BARROW HUNT.

Anbron Gate, 11 mile from Penrhyn, 8 from Truro-on the road. Bishop's Wood, 2 miles North of Truro. Bochim, 5 miles from Helston, 20 from Truro. Bonithan, 5 miles South of Helston, 20 from Truro. Carnanton, 22 miles West of St. Columb, 15 from Truro. Constantine, 7 miles from Helston, 15 from Truro. Croft West, 3 miles West of Truro. Deer Park near Newlyn, 8 miles from Truro- North East of Newlyn. Freewater Hill, 11 mile from Tregoney, 61 from Truro. Golden Mill, 11 mile from Probus, 7 from Truro. Half Moon Inn, Stithians, 9 miles from Truro-on the Old Road to Helston,

Halfway House, Helston Road, Billeguen Hill, 6 miles from Helston,  $10\frac{1}{2}$  from Truro.

Kiggon Bridge, 2 miles from Truro, 6 from Grampound-on the road.

Killigrew Hill, 5 miles from Truro-Old Road to Bodmin.

Ladock, 7 miles from Truro—on the Bodmin Road.

Parkellis-in Wendon, 41 miles from Helston, 13 from Truro.

Pelean Cross, 7 miles from Truro-Old Helston Road.

Pendarves Lodge, 15 miles from Truro-West of Lambourne.

Perran Wharf. 5 miles from Truro-on the Falmouth Road.

Joserow, 1 mile from Penrhyn, 8 from Truro—left of the road. Roskeymer Bridge, 3<sup>1</sup>/<sub>2</sub> miles from Helston, 21 from Truro.

Stithian's Church, 9 miles from Truro-on the Old Road to Helston.

Stone Mason's Arms, 8 miles from Helston, 9 from Truro.

Tresilian Bridge, 3 miles from Truro,  $4\frac{1}{2}$  from Grampound-on the road. Trevesky in St. Stephen's, 11 miles from Truro-East End of St. Austle.

Truck Hill, 41 miles from Truro-on the Bodmin Road,

#### MR. FURSE'S HUNT.

Burrington Moor, 31 miles from Chumleigh, 12 from Torrington, 13 from Barnstaple-right of the road.

Hollowcombe,  $1\frac{1}{2}$  mile from Torrington,  $4\frac{1}{2}$  from Chumleigh,  $8\frac{1}{2}$  from Hatherleigh-cross road.

Winscott Moor Gate, 41 miles from Torrington, 51 from Hatherleigh-left of the road.

> Miles. Torrington is  $\begin{cases} 6\frac{1}{2} \text{ from Biddeford.} \\ 11 \text{ from Hatherleigh.} \\ 11 \text{ from Barnstaple.} \\ 15\frac{1}{2} \text{ from South Molton.} \end{cases}$ Oakhampton is  $\begin{cases} 7 \text{ from Hatherleigh.} \\ 16\frac{1}{2} \text{ from Tavistock.} \end{cases}$ Bideford is  $\begin{cases} 8\frac{1}{2} \text{ from Barnstaple.}\\ 16\frac{1}{2} \text{ from Chumleigh.} \end{cases}$ Oakhampton is 22 from Exeter Railway Station. South Molton is 21 from Tiverton Railway Station. Chumleigh is 22 from Exeter Railway Station.

### GRINDON HUNT.

Bonvilstone, 41 miles from Cowbridge, 8 from Cardiff-on the road. Boville or Beauville Wood, near Court-y-alla, 4 miles from Cardiff, 11 from Cowbridge—cross road.

Eyelight Wood, 8 miles from Cowbridge, 8 from Cardiff-cross road. Merthyr Dovan, 7 miles from Cardiff, 9 from Cowbridge-cross road.

Molton Cross Road, 7 miles from Cowbridge, 9 from Cardiff-cross road. North Cliff, 7 miles from Cardiff, 9 from Cowbridge-cross road. Old Post Inn, Bonvilstone, 4 miles from Cowbridge, 8<sup>1</sup>/<sub>2</sub> from Cardiff-on

the road. Porth Kerry, 8 miles from Cowbridge, 8 from Cardiff—cross road. Porth Kerry Lodge, 8 miles from Cardiff, 10 from Cowbridge—cross road. St. Audrew's, 4) miles from Cardiff, 11 from Cowbridge—cross road.

Swan Bridge, Sulby, 8 miles from Cardiff, 12 from Cowbridge-cross road.

Wenvoe Coverts or Penesed Large Wood, near Wenvoe Castle, 5<sup>1</sup>/<sub>2</sub> miles from Cardiff, 10 from Cowbridge—cross road.

Proper Accommodation for Hunters and Race Horses will be found at the Inns at the following Places .--

Cardiff, The Angel, The Cardiff Arms. --- Cowbridge, The Bear.

#### HAMBLEDON HUNT.

Blacksmith's Shop, Colemore Common, 7 miles from Petersfield, 7 from Alton, 11 from Bishop's Waltham—on the road from Alton to Bishop's Waltham.

Fair Oak,  $2\frac{1}{2}$  miles from Bishopstoke Station,  $4\frac{1}{2}$  from Bishop's Walthamcross road.

Marwell Hall, 5 miles from Bishop's Waltham,  $5\frac{1}{2}$  from Winchester—cross road.

Snake Moor Farm, 2 miles from Botley Station, 4 from Bishop's Waltham, 4<sup>1</sup>/<sub>2</sub> from Bishopstoke Station, 6 from Southampton—cross road.

<sup>2</sup> West End Mill,  $2\frac{1}{2}$  miles from Bishopstoke Station,  $3\frac{1}{2}$  from Southampton,  $7\frac{1}{2}$  from Bishop's Waltham—cross road.

|                   | Mile                                                                        |                                                                                                            |
|-------------------|-----------------------------------------------------------------------------|------------------------------------------------------------------------------------------------------------|
| ishop's Waltham i | $ \begin{bmatrix} 10 \\ 8 \\ 3\frac{1}{2} \\ 10 \\ 10 \\ 18 \end{bmatrix} $ | from Southampton.<br>from Fareham,<br>from Droxford,<br>from Alresford,<br>from Winchester.<br>from Alton. |
| Fareham i         | $\begin{cases} 9\\5\frac{1}{2}\\9\frac{1}{2}\\10\\12 \end{cases}$           | from Droxford.<br>from Gosport.<br>from Havant.<br>from Portsmouth.<br>from Southampton.                   |
| Petersfield i     |                                                                             | from Alton.<br>from Havant Station.<br>from Chichester.<br>from Alresford.<br>from Winchester.             |
|                   |                                                                             | C                                                                                                          |

в

Alton is 11 from Basingstoke Station.

### HAMPSHIRE HUNT.

Binsted Church, 4 miles from Alton, 6 from Farnham—cross road. Chilton Wood, 5<sup>1</sup>/<sub>2</sub> miles from Alresford, 7 from Basingstoke—cross road. Northington Down, 3<sup>1</sup>/<sub>2</sub> miles from Alresford, 7<sup>1</sup>/<sub>2</sub> from Winchester, 10<sup>1</sup>/<sub>2</sub> from Basingstoke—cross road.

### HEREFORD HUNT.

**KENNELS AT HEREFORD.** 

HOAR CROSS HUNT.

*Yoxal Lodge*, 7 miles from Sudbury,  $9\frac{1}{2}$  from Lichfield-left of the road.

Railway Stations: Derby, Willington, Tutbury, Sudbury, and Uttoxeter.

### HURSLEY HUNT.

Baddesley Church, 3<sup>1</sup><sub>2</sub> miles from Romsey, 8<sup>1</sup><sub>2</sub> from Winchester—cross road. Farley Church, 6 miles from Winchester, 6 from Romsey, 6<sup>1</sup><sub>2</sub> from Stockbridge—cross road.

|                | Miles.                 |                                                                            |
|----------------|------------------------|----------------------------------------------------------------------------|
|                | ( 8 from               | Alresford,<br>Southampton.<br>Bishops Waltham.<br>Andover.<br>Basingstoke. |
|                | 12 from                | Southampton.                                                               |
| Winchester is  | $\{10 \text{ from}\}$  | Bishops Waltham.                                                           |
|                | ] 131 from             | Andover.                                                                   |
|                | $17\frac{1}{5}$ from   | Basingstoke.                                                               |
| Stockbridge is | $10\frac{1}{2}$ from   | Romsey.                                                                    |
| Stockbridge is | $\frac{145}{145}$ from | Salisbury.                                                                 |
| -              | (21 <sup>°</sup> from  | Basingstoke.                                                               |
| Pomaon in      | (11 from               | Winchester.                                                                |
| Romsey is      | 116 from               | Winchester.<br>Salisbury.                                                  |
|                |                        |                                                                            |

### EAST KENT HUNT.

Betshanger Gorse,  $4\frac{1}{2}$  miles from Deal,  $10\frac{1}{2}$  from Canterbury—cross road. Gorzley, 5 miles from Canterbury, 12 from Folkestone—right of the road. St. Alban's Down, 9 miles from Canterbury, 9 from Deal—right of the road.

 $\begin{array}{c} \mbox{Miles.} \\ \mbox{Ashford is} & \begin{cases} 9\frac{1}{2} \mbox{ from Lenham.} \\ 12 \mbox{ from Hythe.} \\ 14\frac{1}{2} \mbox{ from Canterbury.} \\ 14\frac{1}{2} \mbox{ from Folkestone.} \end{cases}$ 

LEDBURY HUNT.

The Wytche, 1 mile from Malvern-on the Ledbury Road.

Newent is 9 miles from Gloucester Station.

Bromyard is 17 miles from Spetchley Station on the Bristol and Birmingham Line.

 Miles.

 8 from Newent.

 13 from Bromyard.

 16 from Worcester.

 16 from Hereford.

 16<sup>1</sup>/<sub>2</sub> from Ghoucester.

 18<sup>1</sup>/<sub>2</sub> from Cheltenham.

### MR. SELBY LOWNDES' HUNT.

London Entrance Woburn Park, 8 miles from Dunstable, 10 from Newport Pagnel—on the road.

Mr. Duncombe's Lodge, Brickhill, 3 miles from Fenny Stratford, 11 from Dunstable-right of the road.

Steppingly Cross Roads, 4 miles from Woburn, 4 from Ampthill, 14 from Bedford-cross country.

Tebworth, 4 miles from Leighton Buzzard,  $4\frac{1}{2}$  from Dunstable, 5 from Woburn-right of the road.

> Railway Stations: Woburn Sands, Fenny Stratford. Miles. Stoney Stratford is 2Newport Pagnel is 4 from Wolverton Station. Buckingham is 10

### LUDLOW HUNT.

Miles.

Ludlow is { 161 from Tenbury. 10 from Leominster. 13 from Cleobury Mortimer. 10 log from Presteign.

19<sup>1</sup>/<sub>2</sub> from Bridgnorth. 20 from Wenlock. 17 from Knighton.

### MR. LUMLEY'S HUNT.

Finningley Village, 4 miles from Bawtry, 7 from Doncaster, 91 from Thorne -on the road.

Hooton Roberts, 41 miles from Rotherham, 7 from Doncaster-on the road. Park Lane, 4 miles from Doncaster, 6 from Thorne-on the road. Welbeck,  $3\frac{1}{2}$  miles from Worksop, 9 from Mansfield-on the road.

Railway Stations: Doncaster, East Retford, Gainsborough, Worksop. Tuxford is 13 miles from Newark Station. Bawtry is 16 miles from Masborough. Miles. East Retford is  $\begin{cases} 7\frac{1}{2} \text{ from Tuxford.} \\ 8 \text{ from Worksop.} \\ 8\frac{1}{2} \text{ from Bawtry.} \\ 10 \text{ from Gainsborough.} \\ 9 \text{ from Bawtry.} \\ 11\frac{1}{2} \text{ from Rotherham.} \\ 16\frac{1}{2} \text{ from Worksop.} \end{cases}$ 

### RIGHT HON. S. R. LUSHINGTON'S HUNT.

Castle Park, 11 mile from Syndal.

Lynsted Park, 32 miles from Sittingbourne, 6 from Faversham-right of the road.

Lynsted Street, 3 miles from Sittingbourne, 51/2 from Faversham-right of the road.

Sharsted Park, 41 miles from Faversham, 7 from Charing-cross road.

Torrey Hill,  $3\frac{1}{2}$  miles from Lenham,  $4\frac{1}{2}$  from Sittingbourne-cross road.

Faversham is 9 miles from Canterbury Station. Lenham is 9 miles from Maidstone Station. Charing is 6 miles from Pluckley Station.

Miles.

Faversham is  $\begin{cases} 7 & \text{from Sittingbourne.} \\ 8\frac{1}{2} & \text{from Canterbury.} \\ 13 & \text{from Ashford.} \\ 13 & \text{from Rochester.} \\ 9\frac{1}{2} & \text{from Lenham.} \end{cases}$ 

### LYNEHAM HUNT.

Kingsbridge Road Station, 2 miles from South Bent, 31 from Ivybridge. Langdon Hall, 41 miles from Plymouth, 10 from Modbury-near the Sea coast.

Sacquers Bridge, 2 miles from Modbury, 101 from Plymouth-on the road.

Railway Stations: Ivybridge, Plymouth, South Brent, Totnes.

Ashburton is 7 miles from Newton Bushel Station.

Buckfastleigh is 5 miles from South Brent Station.

Miles.

Tavistock is  $\begin{cases}
14 & \text{from Plymouth.} \\
161 & \text{from Oakhampton.} \\
162 & \text{from Newton Bushel.} \\
12 & \text{from Modbury.} \\
Ashburton is \\
\begin{cases}
72 & \text{from South Brent.} \\
92 & \text{from Chudleigh.} \\
\end{cases}$ 

#### HUNT. MONMOUTHSHIRE

Clytha Lodge, 6 miles from Abergavenny, 10 from Monmouth-on the road. Pentre, 11 mile from Abergavenny, 4 from Crickhowel-on the road.

> Miles. Abergavenny is  $\begin{cases} 6\frac{1}{2} \text{ from Crickhowel.} \\ 11 \text{ from Uske.} \\ 16\frac{1}{2} \text{ from Monmouth.} \end{cases}$

### MR. NAPPER'S HUNT.

Miles.

Haslemere is  $\begin{cases} 8 & \text{from Midhurst.} \\ 8\frac{1}{2} & \text{from Godalming.} \end{cases}$ 

Horsham is  $\begin{cases} 6\frac{1}{2} \text{ from West Grinstead.} \\ 13 \text{ from Dorking.} \end{cases}$ 

Petworth is  $\begin{cases} 6\frac{1}{2} \text{ from Midhurst.} \\ 11\frac{1}{2} \text{ from Arundel.} \\ 15\frac{1}{2} \text{ from Godalming.} \end{cases}$ 

NEW FOREST HUNT.

Awbridge Gate, 3 miles from Romsey, 8 from Stockbridge-left of the road. Bartley Green, 3 miles from Lyndhurst, 71 from Romsey-right of the road. Bramshaw Wood, 61 miles from Lyndhurst, 7 from Romsey-cross road. Burley Village-see Queen's Head.

*Exbury*, 7 miles from Hythe—near the Coast. *Eyeworth*,  $5\frac{1}{2}$  miles from Fordingbridge,  $6\frac{1}{2}$  from Lyndhurst, 10 from Romsey-cross road.

Forest Gate, Hale-see Hale House.

Hare and Hounds, Sway, 4 miles from Lymington, 71 from Lyndhurstcross road.

Ipley Farm House, 31 miles from Hythe, 51 from Lyndhurst-cross road. Moyles Court, 21 miles from Ringwood, 4 from Fordingbridge-right of the road.

New Park, 2<sup>1</sup>/<sub>2</sub> miles from Lyndhurst, 6<sup>1</sup>/<sub>2</sub> from Lymington-left of the road. Norley Old Inclosure, 3 miles from Lymington, 8 from Hythe-cross road. Sandford Lodge, 4 miles from Ringwood,  $10\frac{1}{2}$  from Lymington-cross road. The Bell, Brook,  $5\frac{1}{2}$  miles from Lyndhurst, 7 from Romsey-left of the road. The Earldoms, 7 miles from Romsey, 10 from Salisbury-cross road.

The Fighting Cocks, Godshill, 2 miles from Fordingbridge, 101 from Salisbury-cross road.

The Shoe, Platford, 91 miles from Lyndhurst, 11 from Salisbury, 11 from Southampton-on the road.

Railway Stations: Brockenhurst, Ringwood, Lyndhurst Road, Beaulieu Road, Christchurch Road.

> Miles. Lyndhurst is  $\begin{cases} 8\frac{1}{2} \text{ from Lymington.} \\ 9\frac{1}{2} \text{ from Southampton.} \\ 13\frac{1}{2} \text{ from Christchurch.} \end{cases}$ Ringwood is  $\begin{cases} 6 & \text{from Fordingbridge.} \\ 9\frac{1}{2} & \text{from Wimborne.} \\ 9 & \text{from Christchurch.} \\ 12\frac{1}{2} & \text{from Poole.} \end{cases}$ Romsey is  $\begin{cases} 11 & \text{from Winchester,} \\ 16 & \text{from Salisbury.} \end{cases}$

200

### OAKLEY HUNT.

Perthenhall Turnpike, 2 miles from Kimbolton, 12 from Bedford-on the road.

Yardley Chase Park-see Cowper's Oak.

Railway Stations: Bedford, Ampthill, Highham Ferrars, Woburn Sands. Olney is 8 miles from Wolverton Station. Newport Pagnel is 4 miles from Wolverton Station.

MR. PHILLIPS' HUNT.

Braziers, 31 miles from Goring Station, 9 from Henley-cross road. Checquer's Court, 7 miles from Marlow, 8 from Tetsworth-on the road. Combe Wood, 51 miles from Oxford, 8 from Thame-cross road. Leather Bottle, Bledloe Ridge,  $3\frac{1}{2}$  miles from Princes Risborough, 6 from High Wycombe-cross road.

Miles.

Abingdon is  $\begin{cases} 6\frac{1}{2} \text{ from Oxford.} \\ 10 \text{ from Wantage.} \\ 15\frac{1}{2} \text{ from Faringdon.} \end{cases}$ 

Abingdon is 3 miles from Abingdon Road Station. Wantage is  $2\frac{1}{2}$  miles from Wantage Road Station. Watlington is 10 miles from Wallingford Road Station. Thame is 19 miles from Wallingford Road Station. Henley is 5 miles from Twyford Station. Bicester is 12 miles from Oxford Station. Benson is 5 miles from Wallingford Road Station.



. 4

### PUCKERIDGE HUNT.

Aston Bury, 4 miles from Stevenage, 9 from Hertford-left of the road. Barkway, 4 miles from Royston, 4 from Buntingford-left of the road. Elmdon Lee, 5<sup>1</sup>/<sub>2</sub> miles from Saffron Walden, 7 from Royston-cross road. Furneaux Pelham, 51 miles trom Bishop Stortford, 6 from Buntingford, 7 from Newport Station—cross road.



PYTCHLEY HUNT.

Ashby St. Leger, 11 mile from Crick Station, 4 from Daventry, 8 from Rugby, 12 from Lutterworth—on the road from Daventry to Lutterworth. Brigstock, 5 miles from Thrapston, 121 from Uppingham-cross road.

Lilburne, 3 miles from Rugby, 5 from Lutterworth, 15 from Northampton -cross road.

Rushden,  $1\frac{1}{2}$  mile from Higham Ferrars,  $13\frac{1}{2}$  from Bedford-on the road.

Sudborough, 3 miles from Thrapston,  $4\frac{1}{2}$  from Kettering—cross road. Walgrove,  $6\frac{1}{2}$  miles from Kettering,  $7\frac{1}{2}$  from Northampton—right of the road.



### QUORN HUNT.

Baggrave Hall, 6 miles from Syston Station, 8 from Melton,  $8\frac{1}{2}$  from Leicester-cross road.

Charley Mill, 8 miles from Mount Sorrel, 9 from Ashby, 10 from Leicester -cross road.

Copt Oak,  $5\frac{1}{2}$  miles from Leicester,  $8\frac{1}{2}$  from Hinckley-cross road. Cotes Toll Bar-see Donnington Hunt.

Glenfield,  $2\frac{1}{2}$  miles from Leicester, 16 from Ashby-left of the road.

Lodge-on-the-Wold, 6 miles from Bingham, 11 from Melton-on the road. Queniborough, 2 miles from Syston Station,  $6\frac{1}{2}$  from Leicester,  $9\frac{1}{2}$  from Melton-right of the road.

The dding worth Hall,  $5\frac{1}{2}$  miles from Market Harborough, 11 from Lutterworth-right of the road.

Railway Stations: Melton, Oakham, and Manton.



### RUFFORD HUNT.

Blidworth Dale, 5t miles from Mansfield, 11 from Nottingham -cross road. Pleasley Village, 3 miles from Mansfield, 91 from Chesterfield-on the road.

> Ollerton is  $\begin{cases} Miles. \\ 9 \text{ from Worksop.} \\ 13 \text{ from Newark.} \end{cases}$ Nottingham is  $\begin{cases} 14 & \text{from Mansfield.} \\ 16 & \text{from Alfreton.} \end{cases}$



Berry, Glaze Gate, 3 miles from Totnes, 8 from Newton Bushel-right of the road.

Black Down, near Loddiswell, 4 miles from Modbury, 5 from Kingsbridge cross road.

Bow Bridge, 3 miles from Totnes, 7 from Dartmouth-on the road. Bradley-near Newton Bushel.

Capton, 4 miles from Dartmouth, 61 from Totnes-cross road.

Coleridge, Slapton, 4 miles from Kingsbridge, 8 from Dartmouth-cross road.

Cott Village, 1 mile from Totnes.

Fallowpit, 4 miles from Kingsbridge, 81 from Totnes-right of the road.

Forcher's or Forger's Cross, 2 miles from Newton Bushel.

Furzeley,  $1\frac{1}{2}$  mile from Ashburton, 6 from South Brent-on the road.

Gara or Gerah Bridge, 5 miles from Modbury, 11 from Dartmouth-on the road.

Glaize Bridge, 5 miles from Totnes, 7 from Modbury-cross road.

Harberton Ford, 3 miles from Totnes, 9 from Kingsbridge-on the road.

Hembury Clump, 25 miles from Ashburton—on the Borders of Dartmoor Forest.

Holne Cot, 3 miles from Ashburton-on the Borders of Dartmoor Forest. Morleigh Toll Bar, 6 miles from Totnes,  $6\frac{1}{2}$  from Kingsbridge, 7 from

Modbury, 81 from Dartmouth-on the road from Modbury to Dartmouth. New Bridge, 11 mile from Ashburton.

New Inn, Ilsington, 5 miles from Ashburton, 6 from Newton Bushel, 7 from Chudleigh-eross road.

Norton Daney,  $1\frac{1}{2}$  mile from Dartmouth.

Ogwell, 2 miles from Newton Bushel, 5 from Ashburton-cross road.

Rulster or Roster Bridge, 3<sup>1</sup>/<sub>2</sub> miles from Totnes, 9 from Kingsbridge-right of the road.

Slapton Green, 61 miles from Dartmouth, 61 from Kingsbridge-cross road. Spitchwick, 4 miles from Ashburton-on the Borders of Dartmoor Forest. Stanborow, h. Hinto Lor Dartmouth,  $7\frac{1}{2}$  from Modbury—on the road. Stanborow,  $7\frac{1}{2}$  miles from Dartmouth,  $7\frac{1}{2}$  from Modbury—on the road. Staverton Bridge, 3 miles from Totnes,  $4\frac{1}{2}$  from Ashburton—on the road. Tor-bryan, 4 miles from Newton Bushel, 5 from Totnes—right of the road. Whiddon,  $2\frac{1}{2}$  miles from Newton Bushel, 6 from Totnes—cross road.

Railway Stations: Totnes, Newton Bushel.

Miles.

Ashburton is  $\begin{cases} 7\frac{1}{2} \text{ from South Brent.} \\ 8 \text{ from Totues.} \\ 9\frac{1}{2} \text{ from Chudleigh.} \\ 8 \text{ from Newton Bushel.} \\ 10\frac{1}{2} \text{ from Modbury.} \\ 12 \text{ from Kingsbridge.} \end{cases}$ 

Proper Accommodation for Hunters and Race Horses will be found at the Inns at the following Places :---

Ashburton, The Golden Lion, The London Inn .--- Newton Bushel, The Globe.——Totnes, The Seven Stars.——Kingsbridge, The King's Arms.

### SHROPSHIRE & WHEATLAND HUNTS.

SHROPSHIRE KENNELS AT DORRINGTON,  $6\frac{1}{2}$  MILES FROM CHURCH STRETTON, 7 FROM SHREWSBURY.

Cardeston,  $6\frac{1}{2}$  miles from Shrewsbury, 12 from Welshpool—on the road. Cross Houses-see Harpsford.

Cruckton, 4 miles from Shrewsbury, 171 from Montgomery-on the road. Lebotwood, 4 miles from Church Stretton, 91 from Shrewsbury-on the road.

Lutwyche Hall, 6 miles from Wenlock, 8 from Church Stretton-cross road. Montford Bridge, 41 miles from Shrewsbury, 131 from Oswestry-on the road.

Shelton Turnpike, 2 miles from Shrewsbury-on the road to Montford Bridge.

Walcot Mill, 4 miles from Wellington, 7 from Shrewsbury-cross road. Windmill on the Pool Road-see Rowton. Wrekin, 8<sup>1</sup>/<sub>2</sub> miles from Shiffnal, 11 from Shrewsbury-left of the road.

This country is again divided and hunted by two distinct Packs of Hounds, but the Fixtures will be found under the respective divisions. The above are all in the Shropshire Hunt, except Cross Houses, which is in the Wheatland.

Railway Stations: Shrewsbury, Shiffnal, Wellington, Leaton, and Baschurch.

MR. T. A. SMITH'S HUNT.

Lower Wallop,  $3\frac{1}{2}$  miles from Stockbridge,  $11\frac{1}{2}$  from Salisbury-right of the road.



KENNELS AT KILVE, 12 MILES FROM BRIDGWATER.

Holford Village, 2 miles from the Kennels, 10 from Bridgwater-on the road.

King's Wood, Nettlecombe, 3 miles from Williton, 7 from Wiveliscombecross road.

Langham Brake (Luxborough),  $5\frac{1}{2}$  miles from Dunster,  $7\frac{1}{2}$  from Dulverton—cross road.

# LORD SOUTHAMPTON'S HUNT.

Gayhurst, 3 miles from Newport Pagnel, 41 from Olney, 13 from Northampton-left of the road from Newport Pagnel to Northampton.

Shrob Lodge, 12 mile from Stoney Stratford, 7 from Towcester-left of the road.

Two Mile Ash, 2 miles from Stoney Stratford,  $2\frac{1}{2}$  from Wolverton Station, 5 from Fenny Stratford—on the road from Stoney to Fenny Stratford—see also Mr. Selby Lowndes' Hunt.

Wakefield Lawn, 4 miles from Stoney Stratford, 4 from Towcester-left of the road.

 Miles.
 6
 from Newport Pagnel.

 Stoney Stratford is
 6
 from Towcester.

 9
 from Buckingham.
 9

 9
 from Brickhill.
 2

 2
 from Wolverton Station.

 4
 from Brickhill.

 9
 from Northampton.

 11
 from Brackley.

 121
 from Daventry.

 Daventry is
 4
 from Weedon Station.

## SOUTH WOLD HUNT.

KENNELS REMOVED TO HARRINGTON HALL, 5 MILES FROM SPILSBY.

Cauthorpe, 31 miles from Louth, 10 from Alford-cross road.

Greenfield, 3 miles from Alford, 10 from Louth-cross road.

Hallington,  $1\frac{1}{2}$  mile from Louth, 13 from Wragby-cross road.

Hammeringham Cross Road, 4 miles from Horncastle, 6 from Spilsby-cross road.

Kenwick Toll Bar, 1<sup>1</sup>/<sub>2</sub> mile from Louth, 11<sup>1</sup>/<sub>2</sub> from Alford—on the road.

Raithby, 2 miles from Louth, 12 from Horncastle-right of the road.

Salmonby, 5 miles from Horncastle,  $9\frac{1}{2}$  from Louth-cross road.

Sausethorpe Cross Road, 3 miles from Spilsby, 3 from Alford,  $8\frac{1}{2}$  from Horn-castle—left of the road.

South Thoresby,  $3\frac{1}{2}$  miles from Alford, 7 from Spilsby, 8 from Louth--right of the road from Spilsby to Louth.

Winceby, 4 miles from Horncastle,  $5\frac{1}{2}$  from Spilsby—on the road.

Railway Stations: Spilsby, Burgh, Alford, Tattershall, and Bardney.



NORTH STAFFORDSHIRE HUNT.

Croxdon Abbey, 3 miles from Cheadle, 4 from Alton Towers-cross road. Hicket Hall-see Hilcot Hall.

Johnson Hall, 1 mile from Eccleshall, 8 from Newport—right of the road. Wrine Hill, 1 mile from Betley, 6 from Newcastle—on the road.

d

Railway Stations: Nantwich, Stafford, Uttoxeter, Stone, Crewe, Burslem, and Congleton.

Miles.

- 2 from Stoke Station.
- 3 from Burslem. 9 from Stone.
- 111 from Cheadle.

Newcastle is  $\begin{cases} 12\frac{1}{2} & \text{from Congleton.} \end{cases}$ 

- 12 from Leek.
- 14½ from Market Drayton. 15 from Nantwich. 18 from Uttoxeter.

Market Dravton is 10 miles from Whitmore Station. Cheadle is 10 miles from Stoke Station. Eccleshall is  $2\frac{1}{2}$  miles from Norton Bridge Station. Newport is 13 miles from Stafford Station. Lane End is 2 miles from Stoke Station.

SUFFOLK HUNT.

Brettenham Park Gate, 81 miles from Stowmarket, 111 from Sudbury-right of the road.

Gipping Hall, 2 miles from Mendlesham,  $4\frac{1}{2}$  from Stowmarket-on the road. Hinderclay Hall, 2 miles from Bottesdale, 13 from Bury-left of the road. Livermore Park, 51 miles from Bury, 9 from Thetford-right of the road. Walsham Street, 4 miles from Ixworth,  $4\frac{1}{2}$  from Bottesdale-cross road. West Hall Wood, 21 miles from Bottesdale, 6 from Ixworth-cross road.

Railway Stations: Bury St. Edmunds, Stowmarket, Needham, Haughley, \$waffham, Thetford, Newmarket.\_\_\_\_

Miles. Linton is 31 from Chesterford Station.

# SURREY UNION HUNT.

Abinger Hatch, 5 miles from Dorking, 81 from Guildford-cross road. Aldbury Heath, 5 miles from Guildford, 7 from Dorking-right of the road. Aldbury Park, 5 miles from Guildford, 7 from Dorking-on the road. Banyards, 8 miles from Horsham, 11 from Guildford-left of the road view Cranley,

Black Horse, Reigate Hill, 2 miles from Reigate, 10 from Croydon-on the road. Burrows Cross, 2 miles from Aldbury Heath, 7 from Guildford-cross road. Chantrey Downs, 1 mile West of Guildford.

Collyer Hangings or Hangers, 3 miles from Guildford-on the line to Aldbury Park.

Cranley Common, 8 miles from Guildford, 11 from Horsham-on the road.

East Horsley Park-near West Horsley Place, which see.

Epson Windmill, 1 mile from Epsom-on Epsom Common.

Fair Mile,  $2\frac{1}{2}$  miles from Esher,  $2\frac{1}{2}$  from Walton Station, 11 from Guildford -on the road.

Hatchland Park-close to East Clandon, which see.

Knowle, 81 miles from Guildford, 104 from Horsham, near Cranley-right of the road.

Little Bookham, 31 miles from Leatherhead, 81 from Guildford-on the road. 2nd Milestone, Leatherhead and Kingston Road, 2 miles from Leatherhead, 6 from Kingston.

Mogadore, 1 mile from Esher-on Ditton Marsh.

Punch Bowl,  $\frac{1}{2}$  mile from Dorking—on the road to Reigate.

Row Barns-near Effingham, which see.

Shackleford Heath, 3 miles from Godalming, 6 from Guildford, 7 from Farnham-cross road.

Shamley or Shimley Green, 41 miles from Godalming, 5 from Guildfordcross road.

Westwood, 6 miles from Guildford, 6 from Farnham-close by the Railroad. Woodhill, 5 miles from Godalming,  $5\frac{1}{2}$  from Guildford-cross road. Wotton, 3 miles from Dorking, 9 from Guildford-left of the road.

Railway Stations: Kingston, Esher, Walton, Weybridge, Woking, Guildford, Dorking, and Reigate.

Miles. 5 from Dorking. Leatherhead is 12 from Ewell. 8 from Kingston. 12 from Guildford. 13 from Chertsey. 18 from Horsham. 4 from Godalming. 12 from Dorking. Guildford is  $\begin{cases} 12 & \text{from Forman.} \\ 10\frac{1}{2} & \text{from Farnham.} \\ 14 & \text{from Chertsey.} \\ 16\frac{1}{2} & \text{from Epson.} \\ 19 & \text{from Horsham.} \end{cases}$ 

Proper Accommodation for Hunters and Race Horses will be found at the Inns at the following Places :-

Guildford, The White Hart, The Angel, the White Lion.—Godalming, The King's Arms, The Angel.—Farnham, The Bush, The Lion and Lamb, The Goat's Head. --- Epsom, The Spread Eagle, George Dockeray's Training Stables .-- Esher, The Bear.



#### TIVERTON HUNT.

Exebridge, 3 miles from Dulverton,  $2\frac{1}{2}$  from Bampton-on the road.

Rachenford Bell, 81 miles from Tiverton, 10 from South Molton-on the road.

Sampford Peverel Village, 5 miles from Tiverton, 11 from Wellington-on the road.

Spurway Mill, 31 miles from Bampton, 41 from Tiverton-cross road. Stone near Exton, 6 miles North of Dulverton. Templeton Common, 4 miles from Tiverton, 6<sup>1</sup>/<sub>2</sub> from Witheridge—cross road.

Warnecombe,  $1\frac{1}{2}$  mile from Tiverton, 5 from Collumpton-left of the road.

Railway Stations: Tiverton, Wellington, Collumpton, Hele, and Exeter.

Miles.

Tiverton is  $\begin{cases} 5\frac{1}{2} \text{ from Collumpton.} \\ 7 \text{ from Bampton.} \\ 12 \text{ from Crediton.} \\ 16\frac{1}{2} \text{ from Exeter.} \\ \text{Chumleigh is } \begin{cases} 8 \text{ from South Molton.} \\ 14 \text{ from Crediton.} \\ 14 \text{ from Crediton.} \end{cases}$ 

Dulverton is 13 miles from Tiverton Station.

Wiveliscombe is 6 miles from Wellington Station.

Silverton is 3 miles from Hele Station.

Milverton is  $3\frac{1}{2}$  miles from Wellington Station.

VALE OF WHITE HORSE HUNT.

Elm Green, 2 miles from Fairford, 6 from Cricklade, 81 from Cirencestercross road.

Foss Cross, 5 miles from Northleach, 51 from Cirencester—on the road.

Hannington Hall, 1 mile from Highworth.

Kempsford, 4 miles from Lechlade, 4 from Highworth, 4 from Fairfordcross road.

Cricklade is 33 miles from Purton Station.

Faringdon is 6 miles from Faringdon Road Station.

Malmesbury is 7 miles from Minety Station.

Tetbury is 7 miles from Tetbury Road Station.



## WARWICKSHIRE HUNT.

Alscot Park, 2 miles from Stratford, 81 from Shipston-right of the road.

Baddesley Cliaton-see North Warwickshire.

Boot Inn, Honily-see North Warwickshire. Cubbington Gate-see North Warwickshire.

Dunchurch-see North Warwickshire.

Edstone House,  $3\frac{1}{2}$  miles from Henley,  $4\frac{1}{2}$  from Stratford,  $9\frac{1}{2}$  from Learnington -left of the road.

Harewoods House, 4 miles from Warwick, 14 from Banbury-on the road. Hatton-see North Warwickshire.

Horley, 3 miles from Banbury, 91 from Kineton-left of the road.

Kenilkorth-see North Warwickshire. Lower Shuckborough Village, 5 miles from Daventry, 5 from Southam, 113 from Leamington-left of the road-see also Mr. Drake's Hunt.

Napton-on-the-Hill, 3 miles from Southam, 7 from Daventry, 10 from Learnington-right of the road.

Stoneleigh Abbey-see North Warwickshire.

The Grange, Dunchurch-see Bilton Grange, North Warwickshire.

Tile Hill-see North Warwickshire.

These hounds hunt part of the country formerly hunted by the North Warwickshire; the Reader is therefore referred to that Hunt for places of meeting that may not be found here.

Proper Accommodation for Hunters and Race Horses will be found at the Clarendon Repository, Learnington.

### NORTH WARWICKSHIRE HUNT.

Bacons End or Inn,  $1\frac{1}{2}$  mile from Coleshill,  $11\frac{1}{2}$  from Coventry, 18 from Learnington—cross road.

Baddesly Clinton, 5 miles from Henley, 10 from Learnington, 12 from Birmingham-left of Birmingham road.

Baggington, 3<sup>1</sup>/<sub>2</sub> miles from Coventry, 8 from Learnington, 8<sup>1</sup>/<sub>2</sub> from Southam —cross road.

Balsal Temple, 9 miles from Coventry, 10 from Birmingham, 11 from Leamington-cross road.

 $\vec{Barrels}$  House, 2 miles from Henley in Arden, 12 from Bromsgrove,  $13\frac{1}{2}$  from Learnington—cross road.

Berecote Wood, 3 miles from Learnington, 6 from Coventry-cross road.

Berkesscell,  $5\frac{1}{2}$  miles from Coventry,  $11\frac{1}{2}$  from Learnington, 13 from Birmingham—right of road from Warwick to Stone Bridge.

Bethelem or Bedlams End, 8 miles from Warwick, 12 from Birmingham, 20 from Leamington—on the road from Warwick to Birmingham.

Birdingbury, 5 miles from Southam,  $7\frac{1}{2}$  from Leamington, 8 from Coventryright of the road from Southam to Coventry.

Bilton Grange, 12 mile from Rugby, 22 from Dunchurch, 14 from Leamington-cross country.

Birchley Hayes, 5 miles from Coventry, 5 from Coleshill, 17 from Learnington -cross country road.

Black Dog, Dunsmore, 5 miles from Dunchurch, 6 from Coventry, 9 from Learnington-on the road.

Blue Boar, 2 miles from Dunchurch,  $4\frac{1}{2}$  from Rugby, 11 from Learnington on the road from Dunchurch to Coventry.

Boot Inn, Honily, 7 miles from Coventry, 8 from Learnington, 17 from Birmingham-right of the road.

 $Bubbenhall, 5\frac{1}{2}$  miles from Coventry,  $5\frac{1}{2}$  from Learnington,  $6\frac{1}{2}$  from Southam —cross road.

Castle Bromwich, 5 miles from Birmingham, 14 from Lichfield, 14<sup>1</sup>/<sub>2</sub> from Coventry.

Causton Spinney, 2 miles from Rugby, 10 from Southam, 13 from Leamington-between Rugby and Warwick.

Chelmesley Wood, 4 miles from Coleshill, 9 from Birmingham, 16 from Leamington-between Coleshill and Warwick.

Clock Bicken Hill, 9 miles from Coventry, 9 from Birmingham, 14 from Learnington-left of the road.

Corley, 4 miles from Coventry, 13 from Learnington-on the road from Coventry to Taniworth.

Cubbington Gate, 2<sup>1</sup>/<sub>2</sub> miles from Learnington, 11<sup>1</sup>/<sub>2</sub> from Rugby—on the road. Dunchurch, 2<sup>k</sup> miles from Rugby, 8 from Southam, 13 from Learnington—on

the road from Rugby to Southam. *Earlswood Common*, 4<sup>1</sup>/<sub>2</sub> miles from Henley, 10 from Birmingham, 15 from Learnington—cross country between Henley and Birmingham.

Fern Hill, 6 miles from Leamington, 7 from Coventry, 18<sup>1</sup>/<sub>2</sub> from Birmingham -cross road.

Forshaw Park, 10 miles from Birmingham, 10<sup>1</sup>/<sub>2</sub> from Alcester, 16 from Leamington—left of road from Birmingham to Alcester.

George in the Tree, 5 miles from Coventry, 9 from Learnington, 13 from Birmingham—on the road from Coleshill to Learnington.

Gibbet Hill, 3<sup>1</sup>/<sub>2</sub> miles from Coventry, 7 from Learnington, 18 from Birmingham—cross country to Warwick.

Hampton in Ardén, 6 miles from Coleshill, 9 from Birmingham, 14 from Learnington-right of the road.

Hatton,  $3\frac{1}{2}$  miles from Warwick,  $5\frac{1}{4}$  from Leamington, 17 from Birmingham —on the road.

Healey in Arden,  $7\frac{1}{2}$  miles from Stratford, 12 from Leamington,  $15\frac{1}{2}$  from Birmingham—on the road.

*Hill Morton*, 2 miles from Rugby, 4 from Dunchurch,  $17\frac{1}{2}$  from Learnington —on the road from Rugby to Northampton.

Hockley House, 5 miles from Henley in Arden,  $10\frac{1}{2}$  from Birmingham, 12 from Learnington—on the road.

Ipsley, 5 miles from Henley, 7 from Alcester, 17 from Learnington-cross road.

Kenilworth, 5 miles from Coventry, 5 from Learnington,  $18\frac{1}{2}$  from Birmingham-left of the road.

King's Arms, Kenilworth,  $4\frac{1}{2}$  miles from Learnington,  $5\frac{1}{2}$  from Coventry, 19 from Birmingham—in the town.

Knowle, 9 miles from Birmingham, 11 from Warwick, 13 from Learnington - on the road.

Lapworth, 4 miles from Henley, 10<sup>1</sup>/<sub>2</sub> from Leamington, 12 from Birmingham —right of the road.

Lines Spinney,  $3\frac{1}{2}$  miles from Rugby, 8 from Coventry, 11 from Learnington —cross road.

Lion, Portway Road, 9 miles from Alcester, 10 from Birmingham, 17 from Leamington—on the road.

Meriden, 6 miles from Coventry, 6 from Coleshill, 12 from Leamington-on the road.

Milburn Bridge, 4 miles from Coventry, 6 from Learnington-left of the road. Monks Path Street, 8 miles from Birmingham, 8 from Henley, 15 from Learnington-on the road.

*Morton Bagot*,  $1\frac{1}{2}$  mile from Henley,  $5\frac{1}{2}$  from Alcester, 14 from Learnington — cross road.

Packington Park, 8 miles from Coventry, 10 from Birmingham, 15 from Leamington-left of the road.

Park Hall,  $1\frac{1}{2}$  mile from Castle Bromwich,  $3\frac{1}{2}$  from Coleshill, 20 from Leamington—cross road.

 $P_{reston \ Bagot, 1\frac{1}{2}}$  mile from Henley in Arden, 11 from Leamington, 15 from Birmingham—right of the road.

Princethorpe, 6 miles from Southam, 61 from Leamington, 7 from Coventry --left of the road.

Red Lane, 4 miles from Coventry, 7 from Leamington, 18 from Birmingham —on the road.

Ryton Toll Gate,  $3\frac{1}{2}$  miles from Coventry, 7 from Learnington, 9 from Southam—on the road.

Shirley Street, 6 miles from Birmingham, 10 from Henley in Arden, 17 from Leamington—on the road.

Solihul,  $6\frac{1}{2}$  miles from Birmingham,  $15\frac{1}{2}$  from Learnington-on the road.

Stoneleigh Abbey,  $3\frac{1}{2}$  miles from Learnington, 6 from Coventry—cross country from Coventry to Warwick.

Stone Bridge,  $8\frac{1}{2}$  miles from Coventry,  $9\frac{1}{2}$  from Birmingham, 14 from Leamington—on the road.

 $T\overline{i}$  Hill,  $3\frac{1}{2}$  miles from Coventry,  $8\frac{1}{2}$  from Learnington,  $15\frac{1}{2}$  from Birmingham—cross road.

Umberslade Park, 5 miles from Henley, 11 from Birmingham, 14 from Leamington-left of the road.

Waveley Wood, 4 miles from Learnington, 6 from Southam, 7 from Coventry --cross road.

Wappenbury, 5 miles from Southam, 5 from Learnington, 9 from Rugbyright of road from Learnington to Rugby.

Woodcote, 3 miles from Warwick,  $\frac{41}{2}$  from Learnington, 8 from Coventrycross road.

Wooton Wawen,  $l_2^1$  mile from Henley,  $6\frac{1}{2}$  from Stratford, 10 from Learnington —on the road.

Wroxhall Gate, 7 miles from Warwick, 9 from Learnington, 13 from Birningham—on the road from Warwick to Birmingham.

*Forks Wood*,  $1\frac{1}{2}$  mile from Coleshill,  $6\frac{1}{2}$  from Birmingham, 18 from Leamington—between Castle Bromwich and Coleshill.

|                 | Miles.                                                                                                                                 |
|-----------------|----------------------------------------------------------------------------------------------------------------------------------------|
| Leamington is ( | 2 from Warwick,                                                                                                                        |
|                 | 7 from Southam.                                                                                                                        |
|                 | 9 from Coventry.                                                                                                                       |
|                 | 10 from Stratford.                                                                                                                     |
|                 | 11 from Henley.                                                                                                                        |
|                 | 11 from Kineton.                                                                                                                       |
|                 | 14 from Rugby.                                                                                                                         |
| Leanington is   | 17 from Shipston.                                                                                                                      |
|                 | $17\frac{1}{2}$ from Daventry.                                                                                                         |
|                 | 175 from Alcester.                                                                                                                     |
|                 | 20 from Banbury.                                                                                                                       |
|                 | 22 from Birmingham.                                                                                                                    |
|                 | 23 from Moreton in the Marsh.                                                                                                          |
|                 | <ul> <li>20 from Banbury.</li> <li>22 from Birmingham.</li> <li>23 from Moreton in the Marsh.</li> <li>30 from Northampton.</li> </ul> |
|                 |                                                                                                                                        |

Proper Accommodution for Hunters and Race Horses will be found at the Inns at the following Places :--

Birmingham, The Hen and Chickens, The Royal Hotel, The White Hart, Bretherton's Stables, Worcester Street.—Coventry, The King's Head, The White Lion, The Pitt's Head.—Rugby, The Spread Eagle.—Dunchurch, The Dun Cow.—Alcester, The Angel.—Learnington, The Clarendon Repository, The Regent, The Bedford; Coates' Livery Stables.—Southam, The Denbigh Arms.—Daventry, The Wheatsheaf.—Stratford, The Red Horse, The White Hart.—Banbury, The Lion.

#### MR. WHEBLE'S HUNT.

(Late Sir J. Cope's and the South Berkshire Hunts, to which the Reader is referred.)

#### KENNELS AT BULL MARSH COURT.

Beech Hill,  $1\frac{1}{2}$  mile from Mortimer Station,  $6\frac{1}{2}$  from Reading, 11 from Basingstoke—right of the road from Reading to Basingstoke.

Finchampstead Ridges, 3 miles from Wokingham, 7 from Farnborough Station-cross road.

Miles. 7 from Wokingham. 8 from Henley. 13 from Maidenhead. 14 from Odiham. 14 from Basingstoke. 15 from Wallingford. 17 from Newbury.

## WORCESTERSHIRE HUNT.

Hundred House, 11 miles from Worcester,  $11\frac{1}{2}$  from Tenbury-on the road, Leigh Sinton,  $1\frac{1}{2}$  mile beyond Bransford Bridge from Worcester.

# COLONEL WYNDHAM'S HUNT.

Compton Down,  $\frac{1}{2}$  mile from Little Green.

Henley Hill, 3 miles from Midhurst, 5 from Haslemere-left of the road. Lickfold Common, 5 miles from Petworth, 5 from Haslemere-cross road. Monument, Petworth Park, 1 mile from Petworth.

Railway Stations: Littlehampton, Arundel, and Chichester.

Miles.

Petworth is  $\begin{cases} \frac{6\frac{1}{2}}{1} \text{ from Midhurst.} \\ 11\frac{1}{2} \text{ from Arundel.} \\ 14\frac{1}{2} \text{ from Chichester.} \end{cases}$ 

Midhurst is  $\begin{cases} 9\frac{1}{2} \text{ from Petersfield.} \\ 12\frac{1}{2} \text{ from Chichester.} \end{cases}$ 

SIR W. W. WYNNE'S HUNT.

Acton Reynold, 5 miles from Wem, 7 from Shrewsbury-on the road from Shrewsbury to Whitchurch.

Baschurch Station, 8 miles from Shrewsbury, 13 from Oswestry.

Boreatton, 2 miles from Baschurch.

Pentre Bychan, 21 miles from Wrexham, 9 from Llangollen-right of the road.

Sundorne,  $2\frac{1}{2}$  miles from Shrewsbury,  $10\frac{1}{2}$  from Wem-right of the road from Shrewsbury to Whitchurch.

Railway Stations: Shrewsbury, Baschurch, Whittington, Oswestry, Chirk, Llangollen Road.

| Miles.                                               |                                                     |  |  |
|------------------------------------------------------|-----------------------------------------------------|--|--|
| Shrewsbury is $\begin{cases} 11\\17\\18 \end{cases}$ | from Wem.<br>from Ellesmere.                        |  |  |
|                                                      |                                                     |  |  |
| Whitehurch is $\begin{cases} 16\\ 20 \end{cases}$    | from Wrexham.<br>from Chester.                      |  |  |
|                                                      | from Chester.<br>from Llangollen.<br>from Oswestry. |  |  |





