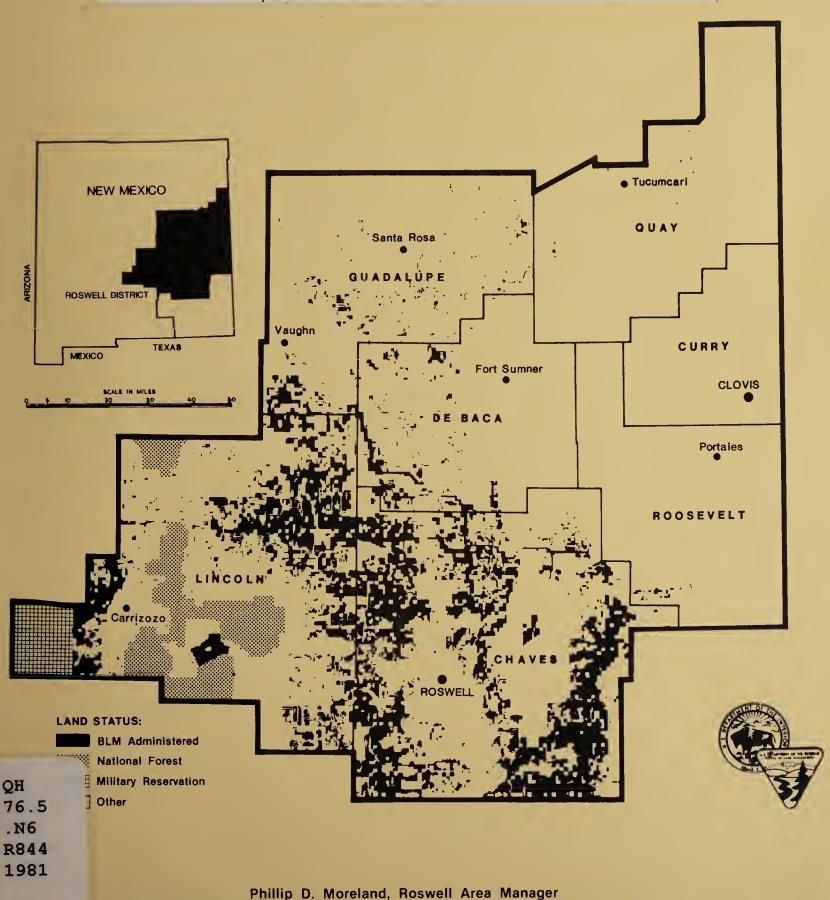



# ROSWELL

# RARY KESUUKCE MANAGEMENT PLAN

U.S. DEPARTMENT OF THE INTERIOR, BUREAU OF LAND MANAGEMENT ROSWELL DISTRICT, NEW MEXICO

ROSWELL RESOURCE AREA ISSUE IDENTIFICATION





9H 765 .NG R844 1981

# ROSWELL RESOURCE AREA ISSUE IDENTIFICATION

RECEIVED
Bur of Land Management

7:30 A. M. JUL 20 1981

> NEVADA STATE OFFICE RENO, NEVADA

> > BLM Library
> > Denver Federal Center
> > Bldg. 50, OC-521
> > P.O. Box 25047
> > Denver, CO 80225

Comment of the state of the sta

Francisco Contraction of A

William Strait

# WHAT IS THIS?

THIS IS AN INQUIRY ABOUT THE IDENTIFICATION OF PLANNING ISSUES IN THE ROSWELL RESOURCE AREA. IT IS BEING DISTRIBUTED TO YOU FOR YOUR ASSISTANCE AND HELP IN DETERMINING THE SCOPE OF THE RESOURCE MANAGEMENT PLAN FOR PUBLIC LANDS AND MINERALS

# WHAT'S IN THIS INQUIRY?

- A PUBLIC COMMENT GUIDE
- RESOURCE PROGRAM DESCRIPTIONS
- THE INFORMATION SECTION
- THE RESPONSE FORM
- A RETURN ENVELOPE

# PUBLIC COMMENT GUIDE

FOR YOUR COMMENT TO HAVE THE MOST IMPACT ON THE PLANNING PROCESS, YOU NEED TO.....

- ABOUT THE RESOURCE MANAGEMENT PROGRAM NOW OR IN THE FUTURE. DO YOU SEE ANY PROBLEMS? ANY CONFLICTS THAT NEED TO BE RESOLVED? WHAT DO YOU THINK SHOULD BE DIFFERENT? WHAT SHOULD BE CONTINUED INTO THE FUTURE.
- ....READ THE RESOURCE PROGRAM DESCRIPTION AND MAKE ANY COMMENT YOU FEEL APPROPRIATE.
- ....FILL OUT THE RESPONSE FORM LOCATED AT THE BACK OF THIS INQUIRY AND RETURN THE COMMENT TO US IN THE POSTAGE PAID ENVELOPE BY AUGUST 23, 1981.
- .... CHECK OVER THE INFORMATION SECTION TO SEE IF THE EX-PLANATIONS WILL BE OF HELP TO YOU IN MAKING COMMENTS.

# RESOURCE PROGRAM DESCRIPTIONS

THESE RESOURCE PROGRAMS ARE DESCRIBED

CULTURAL

LANDS

MINERALS

RANGE

RECREATION

WATERSHED

WILDLIFE

SUPPORT ACTIVITIES

YOU MAY COMMENT ON ANY OR ALL OF THESE AREAS.

YOU MAY ALSO COMMENT ON ANY COMBINATION OF

RESOURCE SUBJECTS OR YOU MAY COMMENT ON OTHER

TOPICS NOT LISTED.

USE THE RESPONSE FORM, PLEASE, MAIL IT BACK ON TIME! AUGUST 23, 1981

BLM WORK
ACTIVITIES

ARCHEOLOGICAL CLEARANCE

HISTORIC PLACE

INDIAN CULTURE

ARTIFACTS

THE CULTURAL RESOURCE PROGRAM CONCERNS ITSELF WITH THE ARCHEOLOGY OF THE PLANNING AREA. GENERAL FIELD SURVEYS AND SITE INVENTORIES ARE PERFORMED AS A PART OF THE PROGRAM. THIS ACTIVITY PROVIDES A GREATER KNOWLEDGE OF CULTURAL RESOURCES, THEIR LOCATION, CHARACTER, AND EXTENT. IT IS THE POLICY OF THE BUREAU OF LAND MANAGEMENT TO MANAGE AND PROTECT THESE RESOURCES. APPLICATION OF THIS POLICY IS EVIDENCED BY THE NOMINATION OF SPECIFIC SITES TO THE NATIONAL REGISTER OF HISTORIC PLACES AND THE OPERATION OF AN ARCHEOLOGICAL CLEARANCE PROCEDURE ON ALL SURFACE DISTURBING ACTIVITIES.

# ROSWELL RESOURCE AREA FEATURES

NUMEROUS HISTORIC AND PREHISTORIC SITES HAVE BEEN RECORDED ON PUBLIC LANDS IN THE ROSWELL RESOURCE AREA, HUMAN OCCUPATION OF THE AREA EXTENDS BACK APPROXIMATELY 12,000 YEARS. FOR THE MAJORITY OF THE AREA, THE PEOPLE SEEM TO HAVE REMAINED DEPENDENT ON THE HUNTING OF WILD GAME AND GATHERING OF WILD FOODSTUFFS. THERE IS NO EVIDENCE OF PERMANENT SETTLEMENT BASED ON AGRICULTURE.

#### CONCERNS EXPRESSED

- ILLEGAL HUNTING OF EARLY SETTLEMENT ARTIFACTS
- LITTLE OR NO LAW ENFORCEMENT TO PROTECT RESOURCES
- COMPREHENSIVE CULTURAL RESOURCE SURVEY NEEDED

MAKE YOUR COMMENT ON THE RESPONSE FORM. USE RESOURCE NUMBER 1 IDENTIFY - ISSUES

- PROBLEMS
- TRENDS
- CONFLICTS
- IMPROVEMENTS

BLM WORK
ACTIVITIES

THE LANDS RESOURCE PROGRAM IS CONCERNED WITH USES OF THE LANDS INITIATED BY THE BUREAU OF LAND MANAGEMENT OR BY USER GROUPS AND INDIVIDUAL CITIZENS.

BUREAU INITIATED ACTIONS RESULT FROM TECHNICAL IN-VESTIGATIONS AND ANALYSIS THAT RESULT IN USE AUTHORIZA-TIONS, LAND CLASSIFICATION, WITHDRAWALS, LAND USE PLAN-NING, LAND EXCHANGES AND SALES, TRESPASS INVESTIGATIONS, AND USE ABATEMENT,

USERS FROM BOTH THE PUBLIC AND PRIVATE SECTORS
OF THE ECONOMY APPLY FOR LAND USE THAT MAY RESULT IN
WITHDRAWAL ORDERS, TITLE TRANSFERS, LEASES, USE PERMITS,
EASEMENTS, OR COOPERATIVE AGREEMENTS.

ROSWELL RESOURCE AREA FEATURES

THE TOTAL AREA OF THE PLANNING UNIT IS 14,014,720 ACRES. OF THIS TOTAL, 1,486,942 ACRES ARE PUBLIC LANDS. THE PATTERN OF PUBLIC LAND OWNERSHIP SHOWS EXTENSIVE HOLDINGS IN CHAVES AND LINCOLN COUNTIES AND SCATTERED HOLDINGS IN GUADALUPE AND DEBACA COUNTIES.

THE DOMINATE LAND USE ACTIVITIES IN THE AREA ARE OIL AND GAS PRODUCTION, FARMING AND LIVESTOCK GRAZING. MOST DEMAND FOR PUBLIC LAND NEAR URBAN PLACES HAS BEEN FOR PUBLIC PURPOSES SUCH AS SANITARY LANDFILLS AND PUBLIC BUILDINGS. THERE HAS BEEN LITTLE DEMAND FOR COMMERCIAL OR RESIDENTIAL DEVELOPMENT OF PUBLIC LAND.

#### CONCERNS EXPRESSED

- LACK OF ACCESS TO PUBLIC LANDS
- DISPOSAL OF SCATTERED PUBLIC TRACTS
- LAND USE SURROUNDING FT. STANTON
- UTILITY AND ENERGY RIGHT-OF-WAY CORRIDORS
- MX MISSILE SYSTEM

MAKE YOUR COMMENT ON THE RESPONSE FORM. USE RESOURCE

NUMBER 2 IDEN

IDENTIFY - ISSUES

- PROBLEMS

- TRENDS

- CONFLICTS

- IMPROVEMENTS

LAND EXCHANGE AND SALES

WITHDRAWALS

RIGHT-OF-WAYS

TEMPORARY USE PERMITS

ACQUISITION

3

BLM WORK
ACTIVITIES

THE MINERALS PROGRAM CONSISTS OF THE DISPOSAL OF VALUABLE MINERALS BY LEASE, CONTRACT SALE, OR PERMIT; THE COORDINATION OF EXPLORATION AND DEVELOPMENT ACTIVITIES WITH OTHER RESOURCE PROGRAMS AND ENVIRONMENTAL PROTECTION REQUIREMENTS; THE INSPECTION OF PLANNED, ON-GOING AND RECENTLY ABANDONED MINERAL PRODUCTION AREAS AND THE CONTINUING INVENTORY OF MINERAL DEPOSITS.

OIL AMD GAS LEASING

MINERALS ON THE PUBLIC LANDS ARE MANAGED OR DISPOSED OF BY LEASE, SALE, OR MINING CLAIM. THE BUREAU AND THE PUBLIC DEAL WITH MINERAL RESOURCES THROUGH FEDERAL LAWS THAT INCLUDE THE MINERALS LEASING ACT OF 1920, THE ACQUIRED LANDS ACT OF 1947, THE MINERAL ACT OF 1947, THE COMMON VARIETIES ACT OF 1955, AND THE MINING LAW OF 1872.

DRILLING PERMITS

MINING

CLAIMS

# ROSWELL RESOURCE AREA FEATURES

THE PRODUCTION OF OIL AND GAS IS COMMON THROUGHOUT THE ROSWELL RESOURCE AREA. THE PERMIAN BASIN OF SOUTH-EASTERN NEW MEXICO PRODUCES 92 PERCENT OF THE STATE'S PETROLEUM AND 51 PERCENT OF ITS NATURAL GAS. APPROXIMATELY 30 PERCENT OF THIS PRODUCTION WAS FROM FEDERAL LEASES COVERING SOME 1.5 MILLION ACRES.

MATERIAL SALES

SAND, GRAVEL, CALICHE, AND OTHER MINERAL MATERIALS ARE QUITE COMMON IN THE ROSWELL AREA. MARY MATERIAL SALES AND FREE USE PERMITS ARE PROCESSED EACH YEAR, AND THE VOLUME OF USE IS INCREASING.

RIGHT-OF-WAYS

# CONCLRNS EXPRESSED

- LACK OF LEGAL ACCESS TO UNDEVELOPED AREAS

- ENVIRONMENTAL DAMAGE RESULTING FROM DEVELOPMENT

- ECONOMIC IMPACTS DUE TO "BUST OR BOOM" ECONOMY

. - CONFLICTS WITH WILDLIFE AND RANCHING INTERESTS

MAKE YOUR COMMENT ON THE RESPONSE FORM. USE RESOURCE

NUMBER 3

IDENTIFY -ISSUES

- PROBLEMS

-TRENDS

- CONFLICTS

-IMPROVEMENTS

ROAD ACCESS

4

BLM WORK
ACTIVITIES

THE RANGE MANAGEMENT PROGRAM INCLUDES INVENTORY, EVALUATION, AND MANAGEMENT OF THE VEGETATIVE RESOURCE ON PUBLIC LANDS, AS USED BY DOMESTIC LIVESTOCK AND OTHER GRAZING ANIMALS. THE RANGE PROGRAM INCLUDES THE GENERAL ADMINISTRATION OF LIVESTOCK GRAZING ACTIVITY.

THE PROGRAM IS CONCERNED WITH THE ADMINISTRATION OF GRAZING USE SYSTEMS, AUTHORIZED STOCKING RATES, ALLOTMENT MANAGEMENT PLANS AND RANGE IMPROVEMENT PROJECTS. THROUGH THE USE OF GRAZING SYSTEMS, PROPER STOCKING AND LAND TREATMENT, IT IS THE GOAL OF THIS PROGRAM TO IMPROVE THE RANGE CONDITION ON THE PUBLIC LANDS.

RANGE IMPROVEMENT

ROSWELL RESOURCE AREA FEATURES

THERE ARE 389 GRAZING ALLOTMENTS IN THE ROSWELL RESOURCE AREA. THESE LANDS ARE CLASSIFIED AS SUITABLE FOR GRAZING BY CATTLE, SHEEP, GOATS, AND/OR HORSES, ALL ALLOTMENTS ARE CLASSIFIED AS SUITABLE FOR YEARLONG GRAZING AND ARE PRESENTLY AUTHORIZED FOR SUCH USE.

BRUSH CONTROL

GRAZING PLANS

#### CONCERNS EXPRESSED

- ALLOCATION OF GRAZING LEVELS
- INSUFFICIENT DATA BASE
- BENEFIT/COST ANALYSIS OF RANGE IMPROVEMENTS
- BRUSH CONTROL ACREAGE INCREASE
- THREATENED AND ENDANGERED PLANTS
- RANGE IMPROVEMENT LIMITATIONS DUE TO ENVIRONMENTAL IMPACT FINDINGS
- SOCIO-ECONOMIC IMPACTS

FORAGE PRODUCTION

MON1 TORING

CARRYING CAPACITY

THREATENED AND ENDANGERED PLANTS

MAKE YOUR COMMENT ON THE RESPONSE FORM. USE RESOURCE NUMBER 4 IDENTIFY -ISSUES

- -PROBLEMS
- -TRENDS
- -CONFLICTS
- IMPROVEMENTS

RESOURCE PROGRAM: RECREATION

BLM WORK
ACTIVITIES

WILDERNESS

CAVE PROGRAM

ORV AREAS

HUNTING

FISHING

THE BUREAU RECREATION PROGRAM IS ORGANIZED AS SEVEN DISTINCT ELEMENTS THAT INVOLVE THE MANAGEMENT OF VISITORS AND RESOURCE VALUES INCLUDING; CULTURAL, SCENIC, NATURAL HISTORY, WILDERNESS, OFF-ROAD VEHICLES, AND RIVER OF TRAIL USES. THIS MANAGEMENT PROGRAM INCLUDES THE INVENTORY, PLANNING, PRESERVATION, USE, AND INTERPRETATION OF RESOURCE VALUES. RECREATIONAL FACILITIES MAY BE DEVELOPED AND MAINTAINED WHERE THEY FULFILL MANAGEMENT OBJECTIVES, ARE COST EFFECTIVE, AND ENABLE VISITORS TO ENJOY PUBLIC LAND RESOURCES.

# ROSWELL RESOURCE AREA FEATURES

RECREATIONAL OPPORTUNITIES WHICH OCCUR IN THE ROSWELL RESOURCE AREA INCLUDE HUNTING, CAVE EXPLORATION, OFF-ROAD VEHICLE USE, FISHING, WILDLIFE OBSERVATION, ROCK HOUNDING, AND SIGHTSEEING.

# CONCERNS EXPRESSED

- MORE RECREATIONAL OPPORTUNITIES CLOSE TO HOME
- MORE ACTIVE CAVE MANAGEMENT IS NEEDED
- OFF-ROAD VEHICLE DESIGNATIONS
- ACCESS TO AND IDENTIFICATION OF PUBLIC LANDS FOR RECREATION
- SPECIAL AREAS: MALPAIS LAVA FLOW, THE CAPROCK, PECOS RIVER ACCESS, FT. STANTON
- WILDERNESS STUDY PROGRAM LIMITATIONS

MAKE YOUR COMMENT ON THE RESPONSE FORM. USE RESOURCE

NUMBER 5 IDENTIFY - ISSUES

- -PROBLEMS
- -TRENDS
- -CONFLICTS
- IMPROVEMENTS

6

BLM WORK
ACTIVITIES

SOIL EROSION

THE WATERSHED PROGRAM IS CONCERNED WITH THE STABILIZATION AND ENCHANCEMENT OF THE SOIL BY MAINTAINING AND
IMPROVING VEGETATIVE GROUND COVER, REDUCTION OF FLOOD
AND SEDIMENT DAMAGES, AND IMPROVING WATER QUALITY BY
REDUCING SOIL EROSION.

# ROSWELL RESOURCE AREA FEATURES

MOST OF THE WATERSHEDS IN THE AREA DRAIN TO THE PECOS RIVER. THIS DRAINAGE IS FROM WESTERN CHAVES COUNTY, EASTERN LINCOLN COUNTY AND MOST AREAS OF DEBACA AND GUADA-LUPE COUNTY. THE WATERSHED AREA AROUND CARRIZOZO IN WESTERN LINCOLN COUNTY DRAINS TO THE TULAROSA BASIN.

NUMEROUS DEPRESSIONS (PLAYAS) OCCUR IN THE AREA WITH MOST HAVING BOTTOM AREAS OF 10 ACRES OR LESS. WATER OCCURS IN THESE INTERMITTENTLY.

OVERALL, OF THE FOUR WATER EROSION CLASSES (SLIGHT, MODERATE, CRITICAL AND STABLE), 90 PERCENT (1,260,000 AC.) OF THE PUBLIC LANDS ARE IN THE SLIGHT CONDITION CLASS AND 10% (140,000 AC.) ARE IN THE MODERATE CLASS.

#### CONCERNS EXPRESSED

- THERE IS EXTENSIVE SOIL EROSION IN SOME AREAS
- MORE EROSION CONTROL AND WATER RETENTION STRUCTURES ARE NEEDED .
- MORE DATA ON SOIL, AIR AND WATER IS NEEDED IN THE AREA

MAKE YOUR COMMENT ON THE RESPONSE FORM. USE RESOURCE NUMBER 6 DENTIFY -ISSUES

- -PROBLEMS
- -TRENDS
- -CONFLICTS
- IMPROVEMENTS

AIR QUALITY

SEDIMENT FIELD

VEGETATIVE LOSS

GROUNDWATER RECHARGE

WATER QUALITY

BLM WORK
ACTIVITIES

ANTELOPE STUDY

PRAIRIE CHICKENS

THREATENED AND ENDANGERED ANIMALS

BIG GAME MOVEMENTS

HABITAT MANAGEMENT

WILDLIFE WATERING

VARMENT (ANIMAL DAMAGE) CONTROL

THE BUREAU OF LAND MANAGEMENT IS RESPONSIBLE FOR MANAGING THE HABITAT OF ALL WILD ANIMALS, INCLUDING GAME, NON-GAME SPECIES, AND THREATENED AND ENDANGERED PLANTS AND ANIMALS. SPECIFIC MANAGEMENT PLANS HAVE BEEN AND WILL BE DIRECTED TOWARD MANAGING THESE SPECIES. AT PRESENT THE LESSER PRAIRIE CHICKEN AND SAND DUNE SAGEBRUSH LIZARD ARE UNDER MANAGEMENT PLANS.

WILDLIFE SPECIES OF THE ROSWELL RESOURCE AREA ARE DIVERSE DUE TO THE NATURE AND EXTENT OF THE AREA'S PHYSIO-GRAPHY. THE SEMI-ARID PLAINS AND MOUNTAINOUS AREAS TO THE WEST WILL PRESENT A GREAT CHALLENGE TO WILDLIFE CONSERVATION.

#### ROSWELL RESOURCE AREA FEATURES

AS THE USE OF PUBLIC LAND FOR GRAZING, ENERGY, AND RECREATION INCREASES MORE AND MORE PLANTS AND ANIMALS ARE AFFECTED. THOSE SPECIES THAT CANNOT ADAPT TO THE CHANGES EVENTUALLY BECOME LESS NUMEROUS AND POTENTIAL CANDIDATES FOR STATE AND/OR FEDERAL THREATENED OR ENDANGERED CLASSIFICATIONS.

SPECIES THAT PRESENT MANAGEMENT PROBLEMS IN THE RESOURCE AREA INCLUDE THE LESSER PRAIRIE CHICKEN, THE PRONGHORN ANTELOPE, AND A REMNANT HERD OF WHITETAILED DEER.

#### CONCERNS EXPRESSED

- A SUSTAINED VEGETATIVE ALLOCATION IS NEEDED FOR WILDLIFE
- A CONTINUED DEGRADATION OF RIPARIAN (WATER ORIENTED)
  HABITAT HAS OCCURRED
- BIG GAME MOVEMENT IS INHIBITED BY ELECTRIC AND NET WIRE FENCING
- LACK OF KNOWLEDGE ABOUT THREATENED AND ENDANGERED SPECIES, AND CRITICAL HABITAT

MAKE YOUR COMMENT ON THE RESPONSE FORM. USE RESOURCE

NUMBER 7

IDENTIFY -ISSUES

-PROBLEMS

-TRENDS

-CONFLICTS

- IMPROVEMENTS

8

BLM WORK
ACTIVITIES

SUPPORT ACTIVITIES INCLUDE IDENTIFYING AND MAPPING ROADS, FIRE PREVENTION AND SUPRESSION, ELIMINATION OF KNOWN HAZARDS ON PUBLIC LANDS AND THE CONSTRUCTION OF PHYSICAL IMPROVEMENTS FOR PUBLIC LANDS.

FIRE CONTROL

#### ROSWELL RESOURCE AREA FEATURES

THE RESOURCE AREA COVERS SEVEN COUNTIES AND POSES MANY PROBLEMS FOR COMPLIANCE AND LAW ENFORCEMENT. FIRE HAZARD IS ALWAYS PRESENT AND LAND IMPROVEMENTS MUST BE ALLOCATED WITH CARE.

UNAUTHOR-IZED USE

EASEMENT ACQUIZITION

#### CONCERNS EXPRESSED


- CONTROL OF UNAUTHORIZED DUMP SITES
- LACK OF LAW ENFORCEMENT ABILITIES
- DECREASED PHYSICAL IMPROVEMENTS DUE TO INCREASED COSTS
- HAZARD REDUCTION

- FIRE PROTECTION

MAKE YOUR COMMENTS ON THE RESPONSE FORM. USE RESOURCE

NUMBER 8 IDENTIFY - ISSUES

- -PROBLEMS
- -TRENDS
- -CONFLICTS
- IMPROVEMENTS



# THE INFORMATION SECTION

WITH ALL THE THINGS WE HAVE TO SEE AND DO TODAY, IT'S HARD
TO KEEP UP WITH EVERYTHING. THIS INFORMATION SECTION IS
HERE TO HELP YOU UNDERSTAND THE BUREAU OF LAND MANAGEMENT'S
PLANNING ACTIVITIES. SINCE THE AGENCY HAS DEVELOPED A NEW
PLANNING SYSTEM, YOU MAY FIND PARTS OF THIS SECTION USEFUL.
IF YOU HAVE ANY QUESTIONS ABOUT ANY OF THIS INFORMATION,
CONTACT THE PUBLIC INFORMATION SPECIALIST OF THE ROSWELL
DISTRICT.

WHAT ARE THE KEY FEATURES OF THE RESOURCE MANAGEMENT PLANNING

(RMP) PROCESS?

- A. THE RMP IS THE MAJOR MEANS OF COORDINATING AND MAKING DECISIONS ON THE MULTIPLE USE OF THE PUBLIC LANDS.
- B. THE RMP ALLOCATES AREAS FOR RESOURCE USES AND LEVELS OF USE, IN ACCORDANCE WITH NATIONAL, STATE AND LOCAL OBJECTIVES.
- C. THE RMP WILL BE PREPARED AND MAINTAINED ON A RESOURCE AREA LEVEL.
- D. THE RMP IS A RATIONAL (FACTUAL, LOGICAL) DECISION MAKING PROCESS.

# WHAT IS THE PURPOSE OF RMP PLANNING?

THE PURPOSE OF PLANNING IS TO IMPROVE MULTIPLE-USE DECISIONMAKING.

# WHAT ARE WE TRYING TO DO WITH THE RMP PROCESS?

MAKE PLANNING MORE USEFUL TO MANAGERS AND THE PUBLIC;

STREAMLINE PLANNING BY REDUCING PAPERWORK AND DELAYS;

MAKE PLANNING MORE EFFICIENT BY FOCUSING ON REAL ISSUES AND ALTERNATIVES, AND REDUCING UNNECESSARY BACKGROUND DATA;

MAKE PLANNING MORE RESPONSIVE THROUGH PUBLIC PARTICIPATION AND INTERGOVERNMENTAL COORDINATION.

#### HOW ARE WE GOING TO DO THAT?

WE ARE GOING TO FOCUS PLANNING ON ISSUES INSTEAD OF PROGRAM AREAS, AND DEVELOP CRITERIA FOR ANALYSIS THAT MAINTAIN THIS FOCUS.

WE ARE GOING TO EMPHASIZE THE ROLE OF PRE-PLANNING ANALYSIS IN ORGANIZING AN EFFICIENT PLANNING PROCESS FOR EACH RMP EFFORT.

WE ARE GOING TO STRESS COORDINATION AND SHARING OF IN-FORMATION WITH THE STATE AND OTHER AGENCIES, AND INSIST THAT INVENTORY FILES BE MAINTAINED IN EACH DISTRICT AND RESOURCE AREA.

WE ARE GOING TO BUILD INTERDISCIPLINARY THINKING INTO THE PROCESS, AND CLARIFY HOW STAFF SPECIALISTS WILL CONTRIBUTE.

WE ARE GOING TO DEVELOP BETTER WAYS OF INVOLVING THE PUBLIC AND COORDINATING WITH OTHER GOVERNMENTAL UNITS.

# DESCRIPTION OF THE RMP PROCESS "ACTIONS"

#### A. IDENTIFICATION OF ISSUES

THIS HAPPENS AT THE ONSET OF THE PLANNING PROCESS AND IS REPEATED AS NECESSARY DURING THE PROCESS. THE OBJECTIVE IS TO KEEP THE PLANNING PROCESS FOCUSED ON KEY ISSUES IDENTIFIED BY THE PUBLIC, OTHER FEDERAL AGENCIES, STATE AND LOCAL GOVERNMENT, INDIAN TRIBES AND BLM MANAGERS.

#### B. <u>DEVELOPMENT OF PLANNING CRITERIA</u>

BASED ON THE ISSUES, PLANNING CRITERIA ARE DEVELOPED AND UPDATED AS NECESSARY DURING THE PLANNING PROCESS. THE PLANNING CRITERIA GUIDES DEVELOPMENT OF THE PLAN BY SETTING STANDARDS FOR DATA COLLECTION, ESTABLISHING ALTERNATIVES TO BE EXAMINED, SETTING CRITERIA FOR EVALUATING ALTERNATIVES, AND SETTING PLANNING CRITERIA FOR SELECTION OF A PREFERRED ALTERNATIVE. THE PLANNING CRITERIA ARE GUIDED BY AND RESPONSIVE TO ALL RELEVANT LEGISLATION AND POLICY.

#### C. INVENTORY DATA AND INFORMATION COLLECTION

THIS INCLUDES THE ASSEMBLING OF RESOURCE, ENVIRONMENTAL, SOCIAL, ECONOMIC OR INSTITUTIONAL DATA NEEDED TO PREPARE THE PLAN, INCLUDING ORIGINAL COLLECTION AS NEEDED.

#### D. <u>MANAGEMENT SITUATION</u> ANALYSIS

THIS IS PRIMARILY A CAPABILITY ANALYSIS. IT IS TO EXAMINE THE CAPABILITY OF THE PUBLIC LANDS TO RESPOND TO THE NEEDS AND ISSUES IDENTIFIED EARLIER IN THE PROCESS. IT INCLUDES A DESCRIPTION OF THE AFFECTED ENVIRONMENT IN THE RESOURCE AREA (RESOURCE AREA PROFILE), A DESCRIPTION OF CURRENT MANAGEMENT PRACTICES, AND IDENTIFICATION AND ANALYSIS OF OPPORTUNITIES TO RESPOND TO PLANNING ISSUES. THE MANAGEMENT SITUATIONS ANALYSIS (MSA) CONSTITUTES THE BASIC REFERENCE DOCUMENT ON WHICH ALTERNATIVE FORMULATIONS AND ANALYSES ARE BASED.

#### E. FORMULATION OF ALTERNATIVES

SEVERAL COMPLETE, REASONABLE RESOURCE MANAGEMENT ALTERNATIVES ARE TO BE PREPARED. ONE WILL BE FOR NO ACTION, WHICH MEANS CONTINUATION OF PRESENT LEVELS OR SYSTEMS OF RESOURCE USE. OTHER ALTERNATIVES PROVIDE A RANGE OF CHOICES FROM THOSE FAVORING RESOURCE PROTECTION TO THOSE FAVORING RESOURCE PRODUCTION. THE SPAN OF ALTERNATIVES WILL BE RESPONSIVE TO THE ISSUES RAISED. THEY WILL BE LIMITED TO A MANAGEABLE NUMBER FOR PRESENTATION AND ANALYSIS BY TREATING ALL REASONABLE VARIATIONS AS SUBALTERNATIVES.

#### F. ESTIMATION OF EFFECTS OF ALTERNATIVES

THIS INCLUDES AN ESTIMATE AND DISPLAY OF THE PHYSICAL, BIOLOGICAL, ECONOMIC AND SOCIAL EFFECTS OF IMPLEMENTING EACH ALTERNATIVE, CONSISTENT WITH THE REQUIREMENTS OF THE NEW COUNCIL ON ENVIRONMENTAL QUALITY REGULATIONS FOR THE NATIONAL ENVIRONMENTAL POLICY ACT.

#### G. SELECTION OF PREFERRED ALTERNATIVE

THIS INCLUDES EVALUATION OF THE ALTERNATIVES AND THEIR EFFECTS, ACCORDING TO THE PLANNING CRITERIA AND THE DEVELOPMENT OF A PREFERRED ALTERNATIVE. AT THIS POINT AN INTEGRATED DRAFT PLAN AND ENVIRONMENTAL IMPACT STATEMENT WILL BE PUBLISHED FOR A 90-DAY COMMENT PERIOD.

#### H. SELECTION OF RESOURCE MANAGEMENT PLAN

AFTER EVALUATING COMMENTS ON THE DRAFT, A FINAL PLAN IS PREPARED, WHICH CAN DRAW ON ANY COMBINATION OF PARTS WHICH WERE SHOWN IN THE PROPOSED PLAN AND ALTERNATIVES. THIS IS INCORPORATED INTO THE INTEGRATED FINAL PLAN - EIS.

#### I. MONITORING AND EVALUATION

WHILE MONITORING AND EVALUATION OCCUR AFTER THE PLAN IS APPROVED, THEY ARE CONSIDERED TO BE PART OF THE PLANNING PROCESS. THE APPROVED PLAN WILL PRESCRIBE STANDARDS AND INTERVALS FOR MONITORING. THE INTERVALS CANNOT EXCEED 5 YEARS. THE STANDARDS AND INTERVALS ARE TO BE BASED ON THE SENSITIVITY OF THE RESOURCE TO THE DECISION INVOLVED.


MONITORING WILL DETERMINE, FOR EXAMPLE WHETHER ANY ESTABLISHED THRESHOLD LEVELS HAVE BEEN MET OR EXCEEDED, WHETHER THERE HAS BEEN A SIGNIFICANT CHANGE IN RELATED PLANS OF OTHER FEDERAL AGENCIES, STATE OR LOCAL GOVERNMENT OR INDIAN TRIBES, OR WHETHER THERE IS NEW DATA OF SIGNIFICANCE TO THE PLAN.

MFP/ES or RMP	FY '81	FY '82	FY '83	FY '84	FY '85	FY '86	FY '87	FY '88	FY '89	FY '90
Chaco-San Juan	PAA/MFP	Act Pla	n Sale							•
Southern Rio Grande	MFP/ES	MFP 3								
Divide (West Socorro)	MFP	ES	MFP 3							-
Las Cruces/Lordsburg 1/		RMP*							•	
Roswell 1/	Pre-Plan	* *	RMP*			·				
Taos <u>1</u> /	Pre-Plan	* *	RMP*				,			
Rio Puerco <u>1</u> /	Pre-Plan	ning Sta	ge**	RMP*			•			•
White Sands $1/$	Pre-Plan	ning Sta	ge**	RMP*						
Carlsbad 1/	Pre-	Planning	Stage*		RMP*					
Jornado 1/	Pre-	Planning	Stage*		RMP*					
Farmington $\underline{1}/$		P 1	e-Plann	ng Stage	**	RMP				
San Augustine			Pre-	Planning +	Stage**		RMP*			
Oklahoma				Pre-Pla	nning St	age**		RMP*		
				<u></u>						

<sup>1/</sup> RMP's scheduled to meet grazing ES schedule of completion by FY '88.

RMP\* - Includes Inventory, Planning and Environmental Statement.

Pre-Planning Stage\*\* - The last year of pre-planning includes Issue Identification and Development of Planning Criteria.



#### HOW TO USE THE RESPONSE FORM

USE THE ATTACHED RESPONSE FORM TO MAKE ANY COMMENT YOU WISH.

ADD ADDITIONAL SHEETS IF NEEDED. PLEASE IDENTIFY THE RESOURCE

YOUR COMMENT REFERS TO SO WE CAN UNDERSTAND YOUR RESPONSE

BETTER. USE THE RESOURCE REFERENCE NUMBER AND NAME. THE

RESOURCE SUBJECT.

EXAMPLE: RESOURCE REFERENCE NUMBER 1

RESOURCE PROGRAM NAME Cultural Resources

IF YOU HAVE ANY GENERAL COMMENTS THAT CONCERN SEVERAL OR ALL AGENCY PROGRAMS, USE THE "GENERAL COMMENT" SECTION AT THE END OF THE RESPONSE FORM.

TO HELP US TABULATE YOUR RESPONSE, PLEASE ANSWER AS MANY OF THE QUESTIONS IN THE BOX ON THE NEXT PAGE AS YOU WISH.

YOU ARE NOT REQUIRED TO GIVE YOUR NAME OR ADDRESS, HOWEVER, YOUR COMMENT WILL BE TABULATED AS AN ANONYMOUS RETURN IF NOT IDENTIFIED.

# RESPONSE FORM

1)	NAME (OPTIONAL)
2)	ADDRESS (OPTIONAL)
3)	DO YOU WISH TO BE ON OUR MAILING LIST FOR THIS ROSWELL  RMP? YES  NO
4)	DO YOU WISH TO RECEIVE A SUMMARY REPORT OF THIS INQUIRY?  YES  NO
5)	PLEASE CHECK THE MOST APPROPRIATE
	THESE ARE MY PERSONAL OPINIONS
	THESE ARE THE OPINIONS OF MY FAMILY
	THIS REPRESENTS AN INFORMAL GROUP (DESCRIBE GROUP)
	THIS REPRESENTS A FORMAL GROUP (NAME GROUP)
	THIS REPRESENTS A PROFIT MAKING ORGANIZATION (NAME COMPANY)
	THIS REPRESENTS A GOVERNMENTAL UNIT (NAME UNIT OR AGENCY)
6)	IF YOUR RESPONSE IS FOR A GROUP OR ORGANIZATION, PLEASE INDICATE SIZE OF THE GROUP BY FILLING IN THE APPROPRIATE BLANK.
	NUMBER OF MEMBERS
7)	IF NO ADDRESS IS SHOWN, PLEASE INDICATE YOUR GEOGRAPHIC AREA OF ORIGIN.
	ONE OR TWO COUNTIES IN SOUTHEASTERN NEW MEXICO- ROSWELL AREA
	ALL OF SOUTHEASTERN NEW MEXICO
	NEW MEXICO
	SOUTHWESTERN U.S.A. REGION
	THE NATION

# RESPONSE FORM CONTINUED

	REFERENCE NUMBER			
	PROGRAM NAME			
·	1			
	REFERENCE NUMBER			
	PROGRAM NAME			
RESOURCE	REFERENCE NUMBER			
	PROGRAM NAME			
COMMENT _				
	•			-
	REFERENCE NUMBER			
•	PROGRAM NAME			
			•	
		, , , , , , , , , , , , , , , , , , ,		
IF YOU NE	ED MORE SPACE TO V	WRITE YOUR CO	DMMENT, PLEAS	E ATTACH

ADDITIONAL SHEETS.

# RESPONSE FORM CONTINUED

RESOURCE COMMENT _			
RESOURCE	REFERENCE NUMBER PROGRAM NAME		
RESOURCE	REFERENCE NUMBER. PROGRAM NAME		
RESOURCE	REFERENCE NUMBER PROGRAM NAME		-
IF YOU N	EED MORE SPACE TO	WRITE YOUR COMMENT, PI	_EASE ATTACH

# RESPONSE FORM CONTINUED

RESOURCE COMMENT		
RESOURCE COMMENT	REFERENCE NUMBER PROGRAM NAME	
RESOURCE COMMENT _	REFERENCE NUMBER PROGRAM NAME	
RESOURCE RESOURCE COMMENT _	REFERENCE NUMBER PROGRAM NAME	
F YOU NE		VRITE YOUR COMMENT, PLEASE ATTACH

ADDITIONAL SHEETS.

# GENERAL COMMENTS

	NATURE.				
		_			
	•				
1	•				
				 	,
	-		 	 	
~~~				 	
•			 7		
· · · · · · · · · · · · · · · · · · ·					

# UNITED STATES

DEPARTMENT OF THE INTERIOR BUREAU OF LAND MANAGEMENT

Bureau of Land Management

PENALTY FOR PRIVATE USE, \$300 OFFICIAL BUSINESS

Planning Staff P. O. Box 1397

Bureau of Land Management

Roswell, NM 88201

Box 1397, Roswell, New Mexico - 88201

U. S. DEPARTMENT OF THE INTERIOR INT-415

POSTAGE AND FEES PAID

AN EQUAL OPPORTUNITY EMPLOYER

BLM Library
Denver Federal Center
Bldg. 50, OC-521
P.O. Box 25047
Denver, CO 80225

