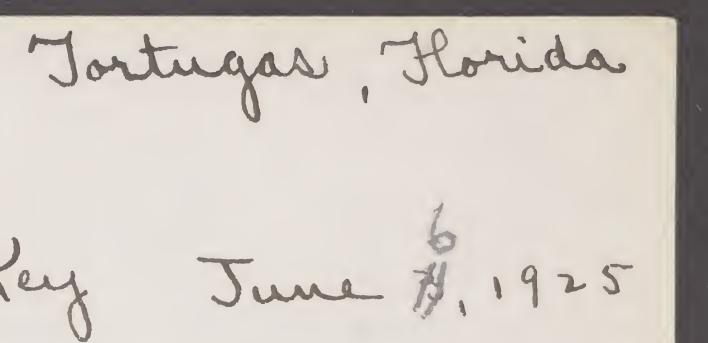
Station 25-25 Buch Key Reef near Jong Key June #, 1925 Acc. 88630



Tortugas, Fla.

Station 206. - 2.

10 mi. S. of No. 2 buoy, Tortugas, Fla.

June 10, 1925. 35-37 fms. Crs. S. bryozoa.

Acc. No. 88630.

Tortugas, Fla.

Haul Station 207. - 25

About 11 mi. S. of No. 2 buoy.

June 10, 1925. 37 fm. Shelly S. Dohrn. Acc. 88630.

Station Heal-No. 210 - 25

About 13 mi. S. of No. 2 Red Buoy.

June 10, 1925. Net up at 45 fm. end of haul. 27' otter trawl. acc. 886 30.

Tortugas, Fla.

end of haul. 27'

Tortugas, Florida

Station 211.

Boat dredge, 10 fm. Cross channel haul east of Loggerhead Key, from S1 to N2 buoy. June 11, 1925. Acc. 886 30.

Station 213-2-2

Across channel, E. side of Loggerhead

Key. June 11, 1925. 8-5 fm. at end of haul.

Bottom, rocky with Gracillaria. acc. 886 30.

Station 214 23

About 5-1/2 mi. S. of No. 2 red buoy.

June 11, 1925. Shelly S.For. 16 fm. Acc. 88630.

Tortugas, Fla.

.

and the second second Station 215. - 25

About 6 miles S. of No. 2 Red Buoy.

June 11, 1925. With boat dredge. 18 fm. arc 88630.

.

.

Tortugas, Fla.

Station 216. 25

About 7 mi. S. of No. 2 Red Buoy.

June 11, 1925. 20fm. Bottom, coarse gray sand,

Boat dredge. Acc. 88630.

Station 217. 25

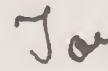
About 8 mi. S. No. 2 Red Buoy. June 11, 1925. 25 fm. Picked from coral rock. Acc. 88630.

Tortugas, Fla.

Station 218. - 2.5 Over 10 mi. S.W. of buoy. Sft. grey, cold ooze. 45 fm. June 11, 1925. Acc. 88630.

Station 220. -25


About 9 mi. S. of No. 2 Red Buoy. June 11, 1925. 30 fm. acc. 886 30.



June 17, 1925 East side Loggerhead Key. Crached rocks and twitte grass patches.

acc. no. 88630

Tortugas, Horida



June 25, 1925 Joggerhead Key. ace. no. 88630